RESOLUTION

WHEREAS, the 1989 Georgia General Assembly enacted House Bill 215, the Georgia Planning Act, requiring all local governments to prepare a comprehensive plan in accordance with the Minimum Planning Standards and Procedures promulgated by the Georgia Department of Community Affairs; and

WHEREAS, the Comprehensive Plan Update for the City of Walnut Grove Georgia, was prepared in accordance with the Minimum Planning Standards and Procedures; and


NOW THEREFORE, BE IT RESOLVED by the **City of Walnut Grove** that the Comprehensive Plan Update for the **City of Walnut Grove** Georgia dated 2022, as approved by the Georgia Department Community Affairs is hereby adopted, and furthermore, that the Northeast Georgia Regional Commission shall be notified of said adoption within seven (7) days of the adoption of this resolution.

Adopted this 19th day of July , 2022.

City of Walnut Grove

Steven M Moore, Mayor

Clerk



PREPARED BY THE NORTHEAST GEORGIA REGIONAL COMMISSION



Contents

INTRODUCTION	4
VISION, GOALS, AND POLICIES	7
NEEDS AND OPPORTUNITIES	9
TRANSPORTATION	17
BROADBAND SERVICES	22
LAND USE	24
COMMUNITY WORK PROGRAM	27
APPENDIX	32

Acknowledgements

STEERING COMMITTEE

David Thompson, Chairman, Walton County

Charna Parker, Director of Planning and Development, Walton County

Shane Short, Executive Director, Development Authority of Walton County

Robert Post, Mayor, Town of Between

Randy Garrett, Mayor, City of Good Hope

Randy Carithers, Mayor, Town of Jersey

Rey Martinez, Mayor, City of Loganville

Tim Prater, Planning Director, City of Loganville

Robbie Schwartz, Project Specialist, City of Loganville

John Howard, Mayor, City of Monroe

Pat Kelley, Planning Director, City of Monroe

Sadie Krawczyk, Economic Development Director, City of Monroe

David Keener, Mayor, City of Social Circle

Eric Taylor, Manager, City of Social Circle

Barbara Schlageter, Assistant Clerk, City of Social Circle

Mark Moore, Mayor, City of Walnut Grove

MAYOR AND COUNCIL

Mark Moore, Mayor

John Dial, Mayor Pro-Tem & Council Member

Stephanie Moncrief, Council Member

Linda Pilgrim, Council Member

NEGRC STAFF

Eva Kennedy, PGS Director

Mark Beatty, Senior Community Planner

Carol Flaute, Community Planner

Jon McBrayer, GIS Planner

Stephen Jacques, Project Specialist

Sara Kaminski, Intern

INTRODUCTION

A Comprehensive Plan is a community's guide for growth and improvement to public services, community resources, local policies, and the built environment. The Plan represents the preferred vision for the community's future and provides a tangible list of actions that the community is committed to undertaking to achieve that vision. It is intended to provide guidance to local elected officials on land use patterns, the existing needs of facilities and services, and the protection and enhancement of quality of life within the community.

The Plan seeks to establish the ground rules for how the community will develop and invest by asking three questions:

- Where are we now?
- Where do we want to be?
- How do we get there?

By considering current needs and existing opportunities, the plan provides a foundation for decision-making in support of achieving short- and long-term goals.

Process Overview

The Comprehensive Plan process follows the Rules of the Georgia Department of Community Affairs ("DCA"), O.C.G.A. Chapter 110-12-1, Minimum Standards and Procedures for Local Comprehensive Planning, effective October 1, 2018. The DCA rules require that the Comprehensive Plan of Walnut Grove consist of the following elements:

Needs and Opportunities

An analysis of the community's needs and opportunities helps to determine local conditions. Public engagement was used to identify existing issues, and opportunities on which the City can capitalize to address those issues.

Community Vision and Goals

Through public and steering committee engagement, the City's vision, goals, and policies are developed to determine the community's future direction. As a part of this component, policies are identified to assist in making decisions that are consistent with community goals.

Future Land Use

This section is required for any community that has a local zoning ordinance and assigns future land use categories by parcel. The map and narrative in this section will guide local elected officials on zoning and land use policy decisions. The intention is to influence growth and development throughout the community in consideration of existing development patterns, access to utilities and services, and community needs and goals.

Transportation

Since Walnut Grove is within the Atlanta Metropolitan Planning Organization (MPO) boundary, a transportation element is required to ensure alignment with the Regional Transportation Plan (RTP). This element includes regional and local objectives and identifies needs based on current conditions and transportation infrastructure.

Broadband Services

All communities require a broadband element to analyze available services and identify potential improvements. This element is an action plan with steps for promoting reasonable and cost-effective access to broadband.

Community Work Program

The final element of the comprehensive plan, the Community Work Program, outlines steps and strategies for achieving the community's goals and implementing its plans. The Work Program will include a Report of Accomplishments from a previous list of projects and a Short Term Work Program that identifies priority projects, timelines for implementation, responsible parties, and funding strategies for the next five years.

Public Involvement

Public Input and Steering Committee

Public Input & Steering Committee

The Comprehensive Plan update incorporated public involvement throughout. The planning process began with a public hearing and community input session on July 6, 2021, where the public was invited to discuss the assets and challenges found in the city and their hopes for its future. Following the initial public meeting, several publicly available work sessions were held with a Steering Committee, a group of citizens representing various communities and interests throughout the city. This Committee provided valuable feedback, guidance, and recommendations and served an integral role in developing a plan representative of the community's vision. In addition, an online public survey was available from September 14 through October 13, 2021. No survey responses were received from residents of Walnut Grove.

A final public hearing was held on May 12, 2022, before submittal of the plan to the



DCA for review.

NEGRC's Role

The Northeast Georgia Regional Commission (NEGRC) Planning & Government Services Division oversaw the development of this plan, including facilitating public involvement and input meetings.

Review Process

According to the DCA's rules for comprehensive planning, effective October 1, 2018, the City must transmit the plan to the NEGRC when all required components are complete. The transmittal must also include the community's certification that it has considered both the Regional Water Plan and the Rules for Environmental Planning Criteria. Once it completes its review, the NEGRC will forward the plan to the DCA for review.

Once the plan has been found by the DCA to be in compliance with Minimum Standards and Procedures, the approved Plan must be adopted in order to maintain Qualified Local Government status.

Data & Statistics

The facts, figures, and statistics used to develop the Plan were generated from data compiled throughout the planning process. The data and analyses were used to identify general trends, and provide a reliable quantitative context to describe existing conditions and assist in informing the recommendations and policies.



VISION STATEMENT

Walnut Grove envisions a quiet, "hometown" community with a welcoming downtown retail area for our residents and visitors. Where our neighborhoods are all interwoven by a strong network of beautiful golf cart friendly streets, sidewalks, and multi-use trails. Walnut Grove will host a large park with amenities which will attract visitors to our city and our downtown district.

Maintaining a strong sense of place while also taking advantage of the opportunities provided by major highway corridors is what the city strives to accomplish. Walnut Grove will continue to offer a high quality of life and safe environment for all residents and visitors.

Goals and Policies

The goals and policies below are designed to help Walnut Grove elected officials and staff in decision-making processes. They target identified needs and opportunities from the previous section.

- Develop a comprehensive town center master plan to facilitate commercial and residential growth
- Develop a comprehensive system of paths, trails, and public open space for safe, healthy walking, bicycling, golf cart use, and accessibility for all abilities and ages
- Preserve the community's small-town feel by concentrating employment in a traditional fashion within the central core of the city
- Meet resident needs and attract newcomers by providing quality housing, recreation, education, shopping, employment, and a strong sense of safety and code enforcement
- Anticipate and control impacts and opportunities associated with nearby growth, including traffic, development patterns and aesthetics, natural resources, and increased interest and attention
- Work with other local governments throughout Walton County to achieve the vision of this plan
- Target public investment to guide private development in the manner favored by the community
- Establish and maintain efficient and transparent local government policies and operations
- Work with the Georgia Department of Transportation to ensure appropriate transportation infrastructure and design is developed in support of local government initiatives
- Provide sanitary sewer service in a safe, clean, efficient, economical, and environmentally sound manner, concurrent with urban development
- Work with Walton County to create a 230-acre park consisting of nature trails, community building, variety of athletic fields, splash park, amphitheater, tennis and pickleball courts

C H A P T E R 3

NEEDS AND OPPORTUNITIES

The following list of needs and opportunities were identified during a series of input meetings and an online survey, including both the Steering Committee and the public, as well as a professional analysis of relevant data. The list is intended to capture the most prescient needs that the community will have over the next five to ten years, in order to establish a set of goals the community can work toward achieving. Unless otherwise noted, all data are sourced from Esri's Business Analyst Software, which is based on the U.S. Census American Community Survey. Items are categorized into the following topics:

• Population, Community, and Governance • Economic Development • Planning, Land Use, and Housing • Natural and Cultural Resources • Community Facilities and Services • Intergovernmental Coordination

Additional community statistics used in the local analysis to determine needs and opportunities and guide discussions during public input meetings can be found in the Appendix.

*High priorities within the community are italicized.

Population, Community, and Governance

Walnut Grove, population 1,322, is a small community located on the expanding edges of metropolitan Atlanta in Walton County. Walton County has grown by approximately 13,000 people every ten years since 2000, and a similar growth rate is expected over the next five years (Figure 1). Walnut Grove will likely see more growth, given its location in the suburbanizing western part of the county. In spite of this growth, the median age of the area continues to increase. The median age of Walton County is expected to grow from 37.3 in 2010 to 40 by 2026 (Figure 2). An aging population can present challenges for a community including inadequate housing, transportation, and social opportunities for seniors. It can also be a sign that the community struggles to retain young people. General strategies for addressing these challenges include permitting a wider variety of housing types, building walkable neighborhoods where people can travel without a personal car, and providing attractive places for people to gather.

The area's 2021 median income is 65,399, which is higher than the region and state median incomes (Figure 3). However, the organization United for ALICE

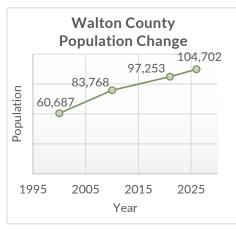


Figure 1. Walton County population over time, Census (2000 and 2010) and projected (2021 and 2016).

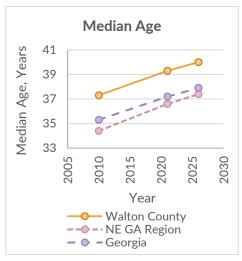


Figure 2. Median age of Walton County residents over time, compared with the Northeast Georgia Region and the state, Census (2010) and projected (2021 and 2026).

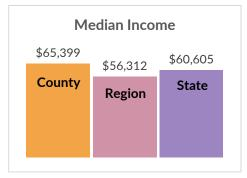


Figure 3. 2021 median income of Walton County, compared with the Northeast Georgia Region and the state.

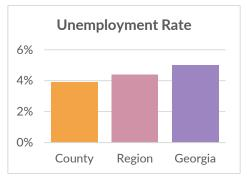


Figure 4. Unemployment rates for 2021 civilian population ages 16+ in Walton County, the Northeast Georgia Region, and the state.

calculates the area's poverty rate at 12% and the ALICE rate at 37% in 2018 (United for ALICE). This is in line with the state average. ALICE stands for households that are Asset Limited, Income Constrained, and Employed. These households, according to United for ALICE, "earn enough to be above the Federal Poverty Level, but not enough to afford a bare-bones household budget." People in these households often work in the service industry and many were classified as "essential workers" during the COVID-19 pandemic. Although employed, these households are still in financially precarious conditions. Stabilizing these households can have a significant impact on lowering poverty in the community.

Walnut Grove's government is led by a Mayor and four-member City Council. Local Government documents such as annual budgets, meeting notices, and city tax information are available on the City's website and at City Hall. The City provides services through the following departments and partners with Walton County to provide any additional services:

- Code Enforcement
- Public Works

Needs and opportunities identified through stakeholder input sessions and public surveys that relate to population, community, and governance are as follows:

Needs

- Walnut Grove has limited staff capacity for additional services. Therefore, continued partnership with Walton County will be needed to provide an array of services for residents.
- For the aging population, the City should analyze existing local services available for seniors and address accordingly.

Opportunities

- Involve youth in the community as a volunteer labor source and in local government as an educational tool
- Create programs that facilitate public engagement in civic initiatives.
- Invest in public infrastructure to ensure a high quality of life for residents to keep up with the needs of a growing population.
- Program events for community engagement and youth education at the Walnut Grove Public Library.

Economic Development

According to Esri's Business Analyst, area unemployment stands at 3.9%, which is lower than the regional and state average (Figure 4). The top industries in the area

are Services (39%), Retail (14%), and Manufacturing (12%, Figure 5). The workforce is primarily employed in jobs categorized as Professional (17%), Management/Business/Financial (16%), Administrative Support (14%), and Services (13%, Figure 6). About 56% of the workforce, over the age of 25, has a high school diploma, diploma equivalent, or some college credit, while 12% did not finish high school; 32% of the workforce population has a college degree (Figure 7). Generally, building a diverse local employment base helps people with a variety of credentials find work. Given that over half of the workforce does not have a college degree, the City should focus workforce training and economic development efforts on creating jobs that do not require a college degree. Also, the City should focus on improving skilled workforce training through resources such as the Athens Technical College campus in Monroe.

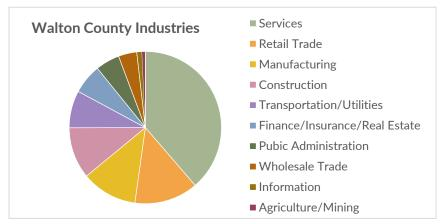


Figure 5. Walton County's 2021 employed population, ages 16+, by industry.



Figure 6. Walton County's 2021 employed population, ages 16+, by occupation.

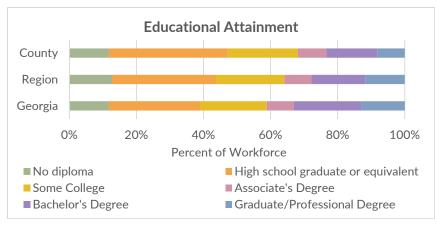


Figure 7. Workforce, ages 25+, by highest level of education attained, for Walton County, the Northeast Georgia Region, and the state, 2021.

Needs and opportunities identified through stakeholder input sessions and public surveys that relate to economic development are as follows:

Needs

- Walnut Grove retains a very low percentage of its employed population for jobs within city limits. To offer more local employment opportunities the limited presence of businesses need to be increased.
- Walnut Grove's development pattern has been solely built around car travel. A need for walkable urban development and outdoor recreation exists in the community.
- A strategy to attract economic development opportunities conducive to the community's vision is necessary.

Opportunities

- Create a master plan of the city center to incorporate a framework to guide future development and generate opportunity for local business growth.
- Invest in outdoor recreational spaces and trails to capitalize on the city's natural resources and undeveloped open space.
- Participate with the Development Authority of Walton County to identify the most appropriate businesses to attract for Walnut Grove.

Planning, Land Use, and Housing

Walnut Grove is a small, suburban city serving as the fourth largest municipality in Walton County. The general development pattern exhibits a single-use, commercial, along major arterial roads with historic residential buildings exhibiting the city's past. Single-family residential subdivisions flank local streets and the periphery of the

city. The city faces significant development pressure from the west, as Metropolitan Atlanta continues to expand. There are considerable development opportunities that remain in the city center that could accommodate the traditional, compact urban growth pattern that Walnut Grove leadership desires. City leadership has been actively engaged in discussions to determine what type of development will be most appropriate for the central city area. A downtown master plan is in progress that will determine a preferred street network, land use densities, and distribution of uses.

Walnut Grove's housing stock, like most communities in the region and state, is mostly comprised of single-family detached housing. According to ESRI's Business Analyst software, 85% of the surrounding county's housing stock is single-family houses, 8% is mobile homes, and 7% is "Missing Middle" housing (2–19 unit structures). Only 0.3% of the area's housing is in structures that have more than 20 units. The average household size is 2.82 people, and the median home value is \$236,000, higher than both the region and state (Figure 8).

From 2015–2019, median rent averaged \$744, which is higher than the median rent in the region, but lower than the state's median rent of \$804 (Figure 9). According to the Center for Neighborhood Technology's Housing + Transportation Index, the average Walnut Grove household spends 25% of their income on housing. This is a positive trend, as a household that spends more than 30% of its income on housing is considered cost burdened. The vacancy rate stands at 7.5%, lower than the region's rate of 9.5% as well as the state's rate of 11.6%. This indicates that there is stronger demand for housing in Walnut Grove than in other parts of the state, as would be expected, given the growth in the area. Nationally, household sizes are shrinking, and both seniors and young people may find that single-family housing does not meet their needs at a reasonable price point. Walnut Grove should examine its zoning and building codes to permit and encourage a broader range of housing types, especially those 2–19 unit structures categorized as "Missing Middle" housing, to ensure that current and future residents can meet their housing needs at an acceptable price.

Needs and opportunities identified through stakeholder input sessions and public surveys that relate to planning, land use, and housing are as follows:

Needs

- Walnut Grove's rate of owner-occupied housing is higher than both Walton County's and the state average; while this can serve as a positive, it may also indicate a need for increased rental options.
- Walton County is expected to invest in a large county park within city limits. City leadership should ensure county investments align with city development initiatives to maximize efficiencies in land use patterns.

Opportunities

· Capitalize on the significant suburban growth pressures expected in

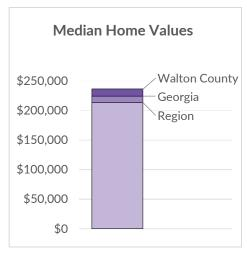


Figure 8. Median home values in Walton County, the Northeast Georgia Region, and the state, 2021.



Figure 9. Median monthly rent in Walton County, the Northeast Georgia Region, and the state, 2015–2019.

western Walton County to proactively increase variety of and quality in aesthetics new developments.

• Create a local downtown master plan.

Natural and Cultural Resources

Walnut Grove has a significant amount of undeveloped land as either open pasture or woodland. If development pressure materializes, a walkable, compact development pattern in the city center can slow the conversion of the surrounding rural land into suburban development.

Walnut Grove's history is tied to its origination as a crossroad in the early 1800s. There are a limited collection of historic residential buildings remaining along major routes. Also, City Hall is located in a historic residential building that has been restored and retrofitted. This property sits on the location of the original town well, serving as a reminder of Walnut Grove's history. However, there are no formal historic preservation entities in Walnut Grove. The City should partner with the Historical Society of Walton County to engage in the preservation of local history, improve resident engagement with local government operations, and continue generating community pride.

Needs and opportunities identified through stakeholder input sessions and public surveys that relate to natural and cultural resources are as follows:

Needs

- A strategy to identify sensitive environmental resources within city limits is needed.
- The City should create a strategy to maintain a "small, hometown" feel surrounding the city center.
- An inventory of existing cultural and historic resources within city limits is needed to effectively engage in preservation initiatives.
- City leadership stated the need to ensure new development in the city center match the character of traditional town center development.
 Developers should reference local historic architecture to incorporate those styles into new buildings, where possible.

Opportunities

- Create a conservation and protection plan.
- Explore creative ways for shared parking with new developments to reduce stormwater runoff.
- Partner with the Historical Society of Walton County to engage in historic

preservation initiatives.

• Explore form-based codes for new development regulations.

Community Facilities and Services

City residents rely on Walton County Parks and Recreation for recreational facilities. Walnut Grove currently has a 15 acre Park with a softball field, tennis courts, basketball court, concession stand, pavilion and future community center. Additionally, it has a local library branch through the Azalea Regional Library System. Future development should consider adding a central green space so that local residents can have an attractive place to gather and recreate. Walton County Parks and Recreation recently announced plans to build a 230-acre park partially within Walnut Grove boundaries that will include baseball fields, soccer fields, a community center, an amphitheater, walking trails, and a splash pad with water slides. This park is estimated to be complete by 2025 and will bring a multitude of outdoor recreational amenities and community space to Walnut Grove residents.

Walnut Grove also relies on Walton County for water services. The Walton County Water Department is responsible for all water infrastructure maintenance and development. Walnut Grove intends to maintain this agreement with the County and expand services when and where necessary. Sewer service is provided by the City and is undergoing an expansion of treatment capacity through land application. This expansion will allow for approximately 155 additional residential units and 24,000 gallons per day of commercial use. Plans for a Phase 3 expansion will add 1,000,000 gallons per day of treatment capacity through a combination of land application and direct discharge of treated water. Stormwater facilities are managed on a site-specific level and the local government has no plans to install community-wide storm water infrastructure. However, a review of local ordinances and future development pressures may identify a need to incorporate a city-wide stormwater strategy.

Needs and opportunities identified through stakeholder input sessions and public surveys that relate to community facilities and services are as follows:

Needs

- The City should develop a strategy to communicate community facilities to the public.
- Walnut Grove will maintaining a shared responsibility with services provided by Walton County.
- State and Federal grants and/or loans for infrastructure expansions will be needed in combination with local funds.
- Input from city leadership indicated a significant need to connect the new Walton County park to planned developments within the city center.

Opportunities

- Include regularly updated community facility information on the local government website.
- Collaborate with the Walton County Water Department for local infrastructure maintenance.
- Apply for state and federal grants to assist with the expansion needs of local sewer and stormwater infrastructure.
- Facilitate master planning discussions that include relevant Walton County departments.

Intergovernmental Coordination

City elected officials maintain an active relationship with the other local governments throughout Walton County. Mayoral gatherings and collaboration with the various Walton County departments occur on a regular basis and are planned to continue. As with the development of this plan, Walnut Grove intends to provide a platform for informed decision making and effective government investment.

Needs and opportunities identified through stakeholder input sessions and public surveys that relate to intergovernmental coordination are as follows:

Needs

• Increased participation and collaboration among city council members and residents is desirable, where possible.

Opportunities

- Facilitate more local groups and committees to engage with and learn from local government operations.
- Host annual public information sessions regarding city and county services, available either virtually through the city's website or in-person.
- Continue partnerships with Walton County services.



Transportation Objectives and Policies for Atlanta MPO

World Class Infrastructure

- Maintain and operate the existing transportation system to provide for reliable travel.
- Improve transit and non-single-occupancy vehicle options to boost economic competitiveness and reduce environmental impacts.
- Strategically expand the transportation system while supporting local land use plans.
- Provide for a safe and secure transportation system.
- Promote an accessible and equitable transportation system.
- Support the reliable movement of freight and goods.
- Foster the application of advanced technologies to the transportation system.

Healthy, Liveable Communities

- Improve quality of life at the neighborhood, city, county, and regional levels.
- In partnership with local communities, equitably and strategically focus resources in areas of need and importance.
- Improve public health through the built environment.
- Integrate sound environmental principles that ensure the region's sustainability.

Unified Growth Policy Map

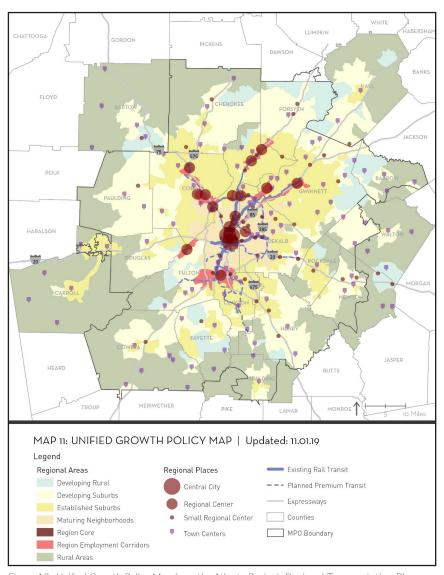
The Atlanta Region's *Regional Transportation Plan* provides a Unified Growth Policy Map (UGPM) that provides for direction of future growth in the region (Figure 10). The UGPM is comprised of Areas and Places. Areas describe predominant land use patterns throughout the region. Areas also directly influence the future forecasted growth of the region by describing future land use patterns in each part of the region. Places reflect concentrated uses that have generally defined boundaries and provide greater detail within Areas.

The map indicates that four distinct growth areas are found in Walton County: Established Suburbs, Developing Suburbs, Developing Rural, and Rural Areas. Additionally, seven town centers are located in the county. Between is located in the Developing Suburbs Area found in the western portion of Walton County. The Transportation Plan describes this area as:

Developing Suburbs are areas in the region where suburban development has occurred and the conventional development pattern is present but not set. These areas are characterized by residential development with pockets of commercial and industrial development. These areas represent the extent of the urban service area, and the region's first attempts at suburban smart growth can be found in these areas. There is a need in these areas for additional preservation of critical environmental, agricultural, and forest resources. Limiting existing infrastructure in these areas will constrain the amount of additional growth that is possible. Transportation improvements are needed within these Developing Suburbs, but care should be taken not to spur unwanted growth.

Rural Areas are areas in the region where little to no development has taken place and where there is little development pressure. These areas are characterized by sporadic large single-family lots, agricultural uses, protected lands, and forests, and they represent the limits of the urban service area in metro Atlanta. There is a desired by many residents and

elected officials in these areas to keep them rural in character. Increased development threatens existing rural economic uses. The region is striving to protect these areas by limiting infrastructure investments to targeted areas. There will be a continued need to maintain existing transportation infrastructure, but care should be taken not to spur unwanted growth by inappropriate expansion of infrastructure capacity.



 $\textit{Figure 10. Unified Growth Policy Map from the Atlanta \textit{Region's Regional Transportation Plan.} \\$

Local Transportation Network

Walnut Grove is located in a suburban setting and, as such, has a road network heavily catered for car travel. All major routes within city limits are state routes that are operated and maintained by the Georgia Department of Transportation. Fostering a collaborative relationship with state agencies is paramount to ensuring a safe and effective transportation network sympathetic to local needs. A road widening and two-lane roundabout is planned at the city's main intersection of State Route 81 and State Route 138. This is expected to be complete by 2025 and will significantly improve the flow of traffic through Walnut Grove.

The Georgia Department of Transportation reports 518 crashes in Walnut Grove from 2013–2020. None of them involved fatalities, and only six involved a serious injury. Crashes are heavily concentrated on the two state routes. The intersection of these two routes saw 194 crashes over this period. State Route 138 carries just over 14,000 vehicles per day, and State Route 81 carries just under 12,000 vehicles per day. Park Street and Guthrie Cemetery Road also saw a small concentration of crashes near Walnut Grove High School. All of these streets are designed with a preference for speed and traffic flow, and a lack of multi-modal access. The City of Walnut Grove should work with partners like the Georgia Department of Transportation to redesign these streets for slower speeds and add bike and pedestrian infrastructure so that people can have the freedom to safely and comfortably travel to local destinations.

Walnut Grove is a "bedroom community" where residents mostly commute outside of city limits for work and services, similar to Walton County as a whole. Approximately, 60% of workers leave the county for work, 52% commute at least 30 minutes to work, and 18% commute over 60 minutes to work. Only 8% of workers commute less than ten minutes to work (Figure 11). This commuting pattern increases the cost of transportation on average. The Housing and Transportation Index estimates that the average Walnut Grove household spends 27% of their income on transportation. This far exceeds the recommended affordability threshold of 15%. Generally, communities address the need for long commutes by substituting local destinations for regional ones and by redesigning their streets for multi-modal use. Attracting more jobs to the area could help reduce the need to commute.

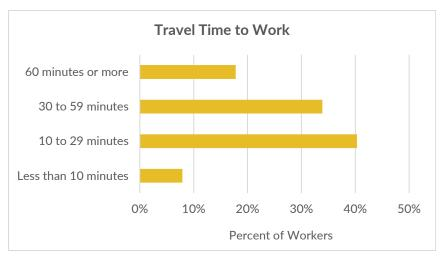


Figure 11. Travel time to work for Walton County workers age 16+ who did not work from home, 2015–2019.

Needs and opportunities identified through stakeholder input sessions and public surveys that relate to transportation are as follows:

Needs:

- Walnut Grove retains a very low percentage of its employed population for jobs within town limits. To offer more local employment opportunities the limited presence of businesses need to be increased.
- Walking paths, expanded sidewalk networks, and local streets designed for low traffic speeds should be incorporated into development plans of the new city center.

Opportunities:

- Collaborate with the Georgia Department of Transportation and other regional entities to determine the most appropriate safety enhancements along state routes.
- Plan for bicycle and pedestrian connections from neighborhoods to local parks and new downtown developments.
- Engage Walton County Public Works to maintain a working log of local road needs.
- Connect the proposed Walnut Grove Park to the planned downtown via a boulevard-style local road.



Existing Services

The Georgia Department of Community Affairs (DCA) considers Walnut Grove to be "served" by broadband with the exception of a few locations (Figure 12). The DCA defines "served" as a download speed of 25 Mbps and an upload speed of 3 Mbps. This speed may be sufficient for certain kinds of digital needs, it may not meet the speeds necessary for higher demand needs like streaming content or virtual learning. Walton County has received \$3,159,215 in grant funds from the Georgia Local Fiscal Recovery Fund, originating from the American Rescue Plan Act. This grant was submitted on behalf of Windstream, a broadband provider, and will enable an expansion of gigabit-speed broadband access to 2,078 unserved locations in the Walton County areas most lacking in connectivity. The total number of impacted locations will be 4,084 within the targeted project areas in Walton County. This expansion is expected to be completed by 2026 and will serve Walnut Grove entirely. Currently, free publicly available Wi-Fi is available at the Walnut Grove public library. The City should continuing exploring options for upgrading service, as necessary.

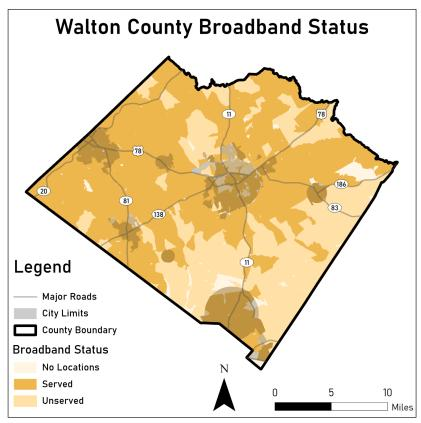


Figure 12. Broadband availability in Walton County, according to the Georgia Department of Community Affairs.

Needs and opportunities identified through stakeholder input sessions and public surveys that relate to broadband are as follows:

Needs:

- City officials should determine the necessary coordination with Walton County in regard to the broadband expansion initiative at the appropriate time.
- Improving wireless service to 5G could help the city residents gain better capacity to work from home.

Opportunities:

• Become a Broadband Ready Community.



Future Land Use Categories

These future land use (FLU) categories correspond to the map that follows. While zoning and development regulations vary, FLU represents a standardized approach to envisioning and planning for desired scenarios. As such, it is natural that certain areas may appear to be inconsistent between the FLU and zoning maps because FLU presents a blueprint for what is to come.

Residential

Predominantly single-family homes. Certain civic and recreational uses are typically allowed.

Mixed Use

Multiple land uses within the same area, such as a blend of residential, commercial, office, and institutional uses. This may refer to uses that are mixed vertically (on different floors of the same building) or horizontally (in neighboring buildings).

The mixed-use, "Town Center," area is expected to include a mixture of blocks dedicated to the following uses: commercial and office, mixed-use (residential,

commercial, and office), mixed-density residential, and parks. With some exceptions, these uses will generally transition from commercial and office uses on the blocks nearest the major roads and state routes; to mixed residential, commercial, and office uses in the downtown core; to mixed-density residential uses in the areas furthest from the city's center. Existing and new institutional uses may be found throughout. New buildings in the Town Center area will be 2 to 5 stories tall, have an urban street-facing orientation, and have an allowable density of 20 to 50 residential units per acre. Commercial and office uses may vary in size and density depending on the characteristics of each project and market demands at the time of proposal. However, commercial and office uses in big-box formats and other developments requiring large expanses of parking are not allowable uses in this area.

Allowable densities, the distribution of uses, and the street network will be further defined in the City's Downtown Master Plan.

Commercial

Retail, office space, and highway-commercial land uses, though small-scale neighborhood shops or offices may be desirable in certain places. Often restricted to nodes and arterial/major collector roads.

Industrial

Industrial land includes land dedicated to warehousing, wholesale trade facilities, manufacturing facilities, processing plants, factories, mining or mineral extraction facilities or other similar uses.

Public/Institutional

Federal, state, local, and institutional land uses. Uses such as government offices, public safety posts, libraries, schools, religious institutions, cemeteries, and hospitals are representative.

Transportation/Communication/Utilities

Infrastructure such as water treatment, sewage treatment, communication towers, utility providers, airports, power plants, and transportation.

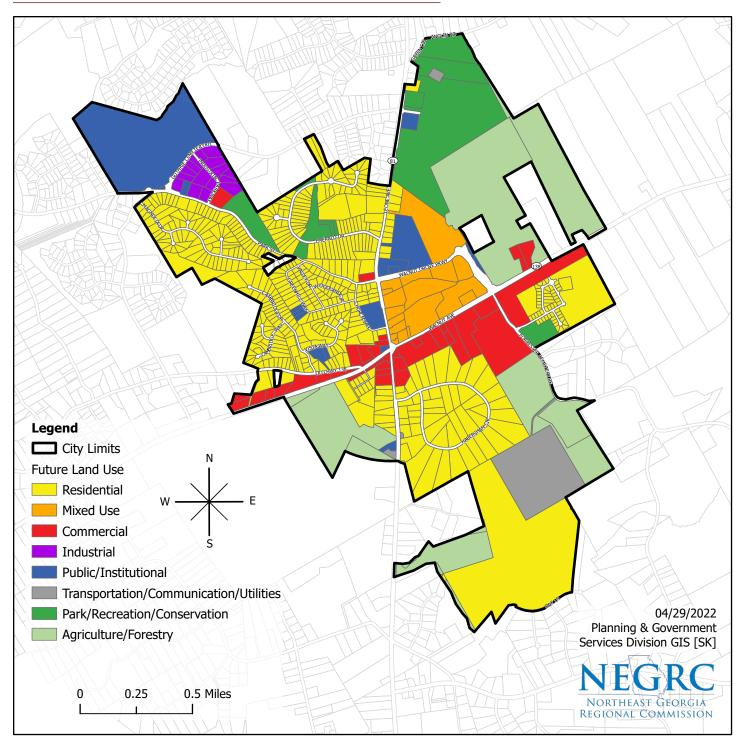
Park/Recreation/Conservation

Dedicated to preserving the natural environment, protecting historic and cultural resources, and providing space for passive recreational opportunities.

Agriculture/Forestry

Farms and timberland. Residential development should maintain a rural character with single-family detached homes on large lots.

Future Land Use Map





Report of Accomplishments (2017-2021)

(*Entries with an asterisk represent items carried over to the next Short-Term Work Program)

LITE	ies with an asterisk represent items carried over to the next sho	re remit vvork i rogrami,	
#	ACTIVITY	STATUS (COMPLETE, ONGOING, POSTPONED, CANCELLED)	NOTES
PO	PULATION		
1	Designate staff member or elected official to serve as	Completed	Council Member has been assigned to head the
	public engagement officer to create a volunteer corps		Community Involvement Committee.
	and foster participation in local government activities		
	(meeting notices, social media, etc.).		
2	Implement Honorary Councilmember program similar	Cancelled	No longer a priority for the city.
	to City of Oxford (citizen shadows councilmember for		
	a month).		

(continued on next page)

#	ACTIVITY	STATUS (COMPLETE, ONGOING, POSTPONED, CANCELLED)	NOTES
3	Establish a partnership with the high school and social service organizations to expand after-school and other related programming	Completed	An assigned Council Member currently works with our local schools.
ECC	DNOMIC DEVELOPMENT		
4	Identify suitable locations for commercial development that is consistent with the community's vision and seek out developers and business owners, especially for a grocery or drugstore (establishing a DDA and Main Street program could be beneficial in assisting with this).	Completed	A local DDA was established and an ideal location for future commercial development has been determined.
5	Upgrade and revitalize downtown buildings, landscape, and parking.	Ongoing	Planned as ongoing item as downtown master plan activities progress – not for carryover to new STWP.
6	Enroll in Walton Wellness's "Project Road Share" to create economic development opportunities and make bicycling safer in Walnut Grove.	Cancelled	City has decided to focus efforts on other programs and projects to accomplish this goal.
7	*Create downtown plan for economic development, historic preservation, complete streets connectivity, tourism, etc.	Postponed	Downtown master plan is scheduled to be created following adoption of the 2022 Comprehensive Plan update - carried over to STWP#1
8	Identify and implement targeted public investment downtown to spur private development.	Ongoing	A local Downtown Development Authority was created. This will be a major body of their work moving forward. Planned as ongoing item – not for carryover to new STWP.
LAN	ID USE, HOUSING, AND DEVELOPMENT		
9	*Update zoning and development code to ensure that new development is compatible with the community's vision, especially regarding residential and commercial development, as well as natural and cultural resource preservation.	Ongoing	Ordinance amendments underway, expected to be complete in 2022. Carried over to STWP#2
10	Inventory housing stock and develop plan to eradicate blight (purchase/ demolish policy has been successful elsewhere in the county) and improve quality of existing housing.	Ongoing	Ordinance amendments underway and code enforcement will be used if necessary; expected to be complete in 2022. Continuing efforts are expected to be ongoing - not for carryover to new STWP.
NAT	TURAL AND CULTURAL RESOURCES		
11	Establish a tree-planting program.	Completed	Tree City status was awarded in 2019. Annual tree planting events are planned as ongoing item.

#	ACTIVITY	STATUS (COMPLETE, ONGOING, POSTPONED, CANCELLED)	NOTES		
со	COMMUNITY FACILITIES AND SERVICES				
12	Research, evaluate, and implement alternative revenue sources in place of municipal tax collections.	Ongoing	Planned as ongoing item – Walton County TSPLOST was not approved by vote. Walnut Grove will continue evaluating opportunities as they arise – not for carryover to new STWP.		
13	Establish enforcement partnerships with the Georgia State Patrol and Walton County Sherriff's Office to increase safety.	Completed	The City of Walnut Grove has provided the Walton County Sheriffs and State Patrol with a location at the intersection of Hwy-81 and Hwy-138. Re-location will have to occur once GDOT redesigns the intersection. City is in preliminary discussions with enforcement agencies for relocation plans conducive with a new City Hall building.		
14	Prepare for emergencies by establishing a volunteer response unit and participating in countywide disaster planning.	Cancelled	Walton County built a new fire station within city limits during the previous planning period to satisfy local needs.		
TRA	ANSPORTATION				
15	*Develop a local complete streets and trails plan with a pronounced focus on reducing automobile vehicle- miles traveled and traffic calming.	Postponed	City Council will resume effort in 2024. Carried over to STWP#4		
16	Develop a plan (formal or informal) to improve local impact on decisions regarding state and national highways.	Completed	City leadership is in communication with state agencies for road improvement planning. Planned as ongoing item – not for carryover to new STWP.		
17	Establish a schedule and program for preventive road maintenance and traffic control improvements (signalization and signage).	Completed	Walnut Grove is included in the Walton County Comprehensive Transportation Plan (CTP), as adopted in 2021, and relies on the county for road maintenance activities. City leadership will continue collaborating with GDOT and Walton County to address local road needs.		
18	*Prioritize transportation needs for inclusion in future community and regional plans (ex.: SPLOST and T-SPLOST).	Ongoing	Working with Georgia DOT on traffic issues. Roundabout planned for intersection of Hwy-81 and Hwy-138 - carried over to STWP#5		

Short-Term Work Program (2022–2026)

(*entries with an asterisk represent carryover items from the previous Short-Term Work Program)

#	ACTIVITY	TARGET OF COMPLETION	RESPONSIBLE PARTY	COST ESTI- MATE	FUNDING SOURCE
ECO	DNOMIC DEVELOPMENT				
1	*Create downtown master plan for economic development, historic preservation, complete streets connectivity, tourism, etc.	2023	City Council	\$2,000	General Fund
PLA	ANNING, LAND USE, AND HOUSING				
2	*Update zoning and development code to ensure that new development is compatible with the community's vision, especially regarding residential and commercial development, as well as natural and cultural resource preservation.	2023	City Council	\$5,000 - \$10,000	General Fund
NA	TURAL AND CULTURAL RESOURCES				
3	Program events for community engagement and youth education at the Walnut Grove Public Library. ANSPORTATION	2023-2026	City Council, City Clerk	Staff Time	General Fund
IRA					
4	*Develop a local complete streets and trails plan with a pronounced focus on reducing automobile vehicle- miles traveled and traffic calming.	2025	City Council, City Clerk	\$5,000 - \$10,000	General Fund, Grants
5	*Prioritize transportation needs for inclusion in future community and regional plans (ex: Hwy-81 and Hwy-138 intersection).	2023	City Council	None	N/A
6	Incorporate a boulevard-style road connecting the proposed Walnut Grove Park with the city center.	2025	Walton County Parks and Recreation, Walton County Public Works, City Council	TBD	County Funds, Grants
co	MMUNITY FACILITIES AND SERVICES				
7	Partner with Walton County Parks and Recreation to build the Walnut Grove Park on Highway-81.	2025	Walton County Parks and Recreation, City Council	\$45,000,000	County Funds, Grants
8	Construct a new City Hall along Walnut Grove Parkway.	2024	City Council	\$2,000,000	General Fund, Loans
9	Expand the local sewer and stormwater systems.	2022-2025	City Council	\$1,800,000	General Fund, Grants, Loans

(continued on next page)

COMMUNITY WORK PROGRAM

#	ACTIVITY	TARGET OF COMPLETION	RESPONSIBLE PARTY	COST ESTI- MATE	FUNDING SOURCE	
BR	BROADBAND SERVICES					
10	Become a Broadband Ready Community.	2023	City Council	None	N/A	
INT	INTERGOVERNMENTAL COORDINATION					
11	Maintain communication with Walton County Water	2022-2026	City Council, City	N/A	N/A	
	Department and Public Works for infrastructure		Clerk			
	maintenance needs.					



Public Hearing 1 Documentation

July 6, 2021, Monroe, GA, during the Walton County Board of Commissioners Monthly Meeting

Walton County Board of Commissioners Monthly Meeting July 6, 2021 6:00 P.M.				
Printed Name Patrice Broughton Keith Clay Debra Clay Jody Carter Ross Sayt Michael Harl Melissia Rusk Hydrea Taylor Dinic! Russed Aura Shango Challes Hour Chal Foster Lagla Foster Charles Foster Krist Carr Melanie Britt Dien, Bont	Printed Name Makakki KUBBARD LEARY LAMINER LEARY LAMINER LEARY LAMINER LEARY LAMINER ROYALD ALMANIN JOHN TONY FOUNDER LAMINER FOR FORMATION LAMINER RIVER CHUSTURE RIVER LANGUAGE LANGUA			

Walton County Board of Commissioners Monthly Meeting July 6, 2021 6:00 P.M.					
Printed Name	Printed Name				
Judy Lovell	Darren Schwiefis				
GROME Sloan	Angela McToriell				
Jody Jackson	Tigge Pictation				
Dan Jadon					
Dana Kussell					
Esta Talica					
John all man					
From Port					
105E/C/ 105/					
Stripe With					
Briandian					
David Clemous					
Mey MANTIAEZ					
A STATE OF THE STA					
Stady Brown					
Brian Linkous					
Cousen It Aller					
Scott Stilly					

The Walton Tribune Call:	Public 8010 Notice	fied	are	a pe	tition	noti n was	<u>n</u>	
WANTED		01	route	s se	a	80 Sc	oft, kn	it
LABORER	8951		Title (fabrics 81 Herr von		
Must have valid DL. FT or PT available Call 770-267-5814 or 404-401-1068 HELP WANTED Simmeron Park Looking for Laborer	Walton County, Between, Good Hope, Jersey, Loganville, Monroe, Social Circle, and Walnut Grove an- nounce a Public Hear- ing for the beginning of the comprehensive planning process at Ju- ly 6, 2021 at 6:00 p.m.	41 45 49	"Have a Heart" singer Bonnie Total up again People giving accounts Many Bosnians Socratic "T"			the Man of Steel 83 Perfurne ingredient 85 Suffix with meth- 86 Soothing additives 88 Like needle with fibers through ther		
Good Wages &	at 111 South Broad	1	2	3	4	5	6	7
Good Hours If interested email	Street, Monroe, Geor- gia. The purpose of the	21						
simspaving@	Public Hearing is to	23	1	1	+	+	+	+
windstream.net	brief the community on the planning process and opportunities for public participation	25	-	+	+	+	+	
		30	-					3:
HELP WANTED	therein.	35		138	36	07	lon	Ľ
	21PV7400.646	35			30	37	38	


Historic Walton Courty Courthouse 111 South Broad Street Mource, Georgia 30655	(770) 267-1301 FAX:(770) 267-1400 www.waltoncounty.ga.gov
BOARD OF COMMISSION	ERS
Rhonda Hawk, County Clerk, Walton County Board of Comm the attached documents are true and correct copies of the following Excerpt from the minutes of the Walton County Board of Comm 2021.	ng:
Rhonda Hank 18 5 2021 Rhonda Hawk, County Clerk Date	
PLANNING & DEVELOPMENT	
Update to Comprehensive Plan for Walton County and Cities	es /
Planning Director Charna Parker held a required public hear Update to the Comprehensive Plan for Walton County, Betv Monroe, Social Circle and Walnut Grove. The purpose of the community on the planning process and opportunities for pu during the public hearing.	ween, Good Hope, Jersey, Loganville, ne hearing was to brief the

Public Hearing 2 Documentation

May 12, 2022, Monroe, GA, at the Historic Walton County Courthouse, 111 South Broad Street, Monroe, GA 30655

	Walton County Joint Comprehensive Plan Upda Public Hearing #2: May 12, 2022 – 6:00 p. Historic Walton County Courthouse, 111 South Broad Street, Monroe, 0				
NAME	TITLE	EMAIL			
Linbara Schlageter	assistant City Clerk	Dschlageter @ social cinck ga.gov			
Jamie Penny					
Gene Pern					
ROBORT Rost	Mayor	betweengamayor egmail.com			
Pranch Grammett	Mayon	tours of orthur windstreen. Net			
Dr. Monica Tensor		monica. Henson. mouroega @outlook.com			
Janey + Dougta	which sendent	2100 hawk@quail con			
MARK BEATY	NEGIZC PGS Director	mbeaty@negro.org			
Dessa Morris	Dev. Authority	dessa morrisegmail com			
En Taylor	C. Moneys S	send Circle			
· / · · · · · · · · · · · · · · · · · ·					

Public Hearing Advertisement - Walton Tribune, April 24, 2022



Public Involvement

Public Input Meeting #1

Walton County Comprehensive Plan Meeting Attendees						
Summary						
Meeting Date	Meeting Duration	Number of A	Attendees	Meeting ID		
August 11, 2021 2:20 PM EDT	70 minutes		14	652-041-493		
Details						
Name	Email Address	Join Time		Leave Time		
Barbara Schlageter	bschlageter@socialcirclega.com		2:21 PM	3:30 PM		
Bob Post			2:23 PM	3:30 PM		
Charna Parker			2:20 PM	3:30 PM		
City of Loganville			2:23 PM	3:30 PM		
Eric Taylor			2:28 PM	3:30 PM		
JOHN HOWARD	jhoward@MONROE.local		2:20 PM	3:30 PM		
John Devine			2:26 PM	3:30 PM		
Logan Propes			2:24 PM	3:30 PM		
Mark Beatty	pgsassist@negrc.org		2:29 PM	3:30 PM		
Mayor Mark Moore	mayor@cityofwalnutgrove.com		2:22 PM	3:30 PM		
NEGRC Presentation	pgsassist@negrc.org		2:20 PM	3:30 PM		
Noah Roenitz	pgsassist@negrc.org		2:22 PM	3:30 PM		
Randy Garrett			2:25 PM	3:30 PM		
Randy Garrett			2:20 PM	2:24 PM		
Sadie krawczyk			2:49 PM	3:30 PM		

Public Input Meeting #2

Walton County Comprehensive Plan Meeting #2 Attendees					GoToMeeting
Summary	•				_
Meeting Date	Meeting Duration	Number of Attendees	Meeting ID		
September 27, 2021 9:52 AM EE87 minutes		9 610-948-333			
Details					
Name	Email Address	Join Time	Leave Time	Time in Session (minutes)	
+17703661240		10:55 AM	10:57 AM	1	
Barbara SCHLAGETER	bschlageter@socialcirclega.gov	9:57 AN	11:20 AM	82	
Bob Post		9:52 AN	1 11:20 AM	87	
Eric Taylor		9:59 AN	11:19 AM	80	
Mark Beatty	pgsassist@negrc.org	9:52 AN	11:20 AM	87	
Mark Moore	mark@moorebus.com	9:56 AN	11:20 AM	83	
Randy Garrett		9:52 AN	11:20 AM	87	
Sadie Krawczyk		9:57 AN	11:20 AM	82	
Stephen Jaques	pgsassist@negrc.org	9:55 AN	11:20 AM	84	

Public Involvement (cont.)

Public Input Meeting #3

,	Walton County Comprehensive Plan Update – Mayoral Luncheon: December 1' 85 M.L.K. Jr Blvd, Monroe, GA 30	· ·
NAME	TITLE	EMAIL
Mark Beatty	NEGRC Senior Community Planner	Mbeatty@negrc.org
Robert Post	Mayor, Town of Between	betweengamayor@gmail.com
Randy Garrett	Mayor, Town of Good Hope	townofgoodhope@windstream.net
Randy Carithers	Mayor, City of Jersey	randycarithers@bellsouth.net
Rey Martinez	Mayor, City of Loganville	rmartinez@loganville-ga.gov
John Howard	Mayor, City of Monroe	jhoward@monroega.gov
David Keener	Mayor, City of Social Circle	dkeener@socialcirclega.gov
Mark Moore	Mayor, City of Walnut Grove	mayor@cityofwalnutgrove.com

Public Input Meeting #4

Input Meeting #4 – W	Walton County Comprehensive Plan Update Tater and Sewer Infrastructure: Janu Virtual Meeting	ary 5, 2022 – 10:00 a.m.
NAME	TITLE	EMAIL
Mark Beatty	NEGRC Senior Community Planner	Mbeatty@negrc.org
Robert Post	Mayor, Town of Between	betweengamayor@gmail.com
Randy Garrett	Mayor, Town of Good Hope	townofgoodhope@windstream.net
Tim Prater	Planning Director, City of Loganville	tprater@loganville-ga.gov
Robbie Schwartz	Media Relations / Project Development	rschwarz@loganville-ga.gov
	Administration, City of Loganville	
Sadie Krawczyk	Economic Development Director, City of	SKrawczyk@monroega.gov
	Monroe	
Barbara Schlageter	Assistant City Clerk/Planning & Zoning	bSchlageter@socialcirclega.gov
	Administrator, Social Circle	
Eric Taylor	City Manager, Social Circle	ETaylor@socialcirclega.gov
Jay Link	Social Circle Public Works	JLink@socialcirclega.gov
Mark Moore	Mayor, City of Walnut Grove	mayor@cityofwalnutgrove.com
Morris Jordan	Director, Walton County Water Department	Morris.jordan@co.walton.ga.us
Shane Short	Walton County Development Authority	shane@choosewalton.com
Charna Parker	Planning Director, Walton County	cparker@co.walton.ga.us

Public Involvement (cont.)

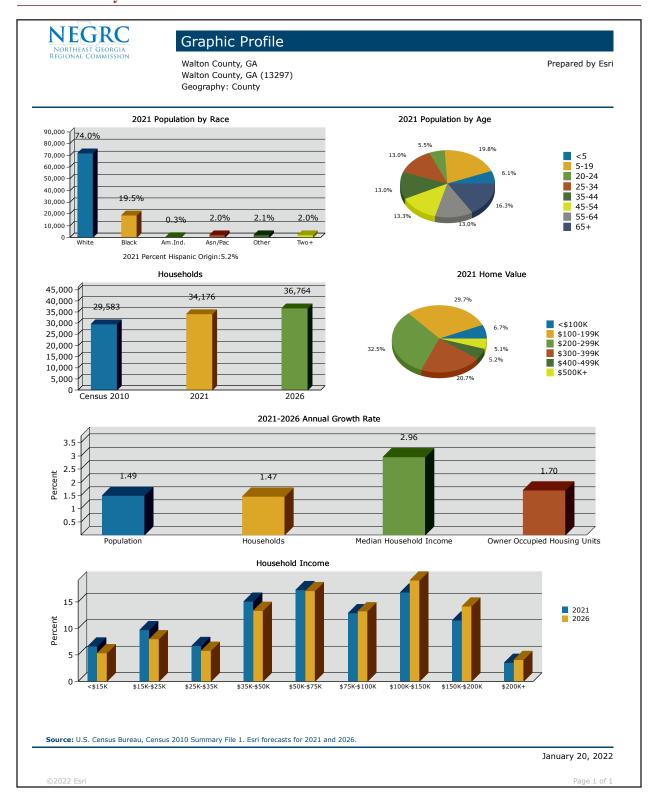
Public Input Meeting #5

Walton County Comprehensive Plan Update Input Meeting #5 – Parks and Recreation: February 4, 2022 – 10:00 a.m. Virtual Meeting					
NAME TITLE EMAIL					
Mark Beatty	NEGRC Senior Community Planner	Mbeatty@negrc.org			
Robert Post	Mayor, Town of Between	betweengamayor@gmail.com			
Randy Garrett	Mayor, Town of Good Hope	townofgoodhope@windstream.net			
Tim Prater	Planning Director, City of Loganville	tprater@loganville-ga.gov			
Robbie Schwartz	Media Relations / Project Development Administration, City of Loganville	rschwarz@loganville-ga.gov			
Sadie Krawczyk	Economic Development Director, City of Monroe	SKrawczyk@monroega.gov			
Barbara Schlageter	Assistant City Clerk/Planning & Zoning Administrator, Social Circle	bSchlageter@socialcirclega.gov			
Eric Taylor	City Manager, Social Circle	ETaylor@socialcirclega.gov			
Mark Moore	Mayor, City of Walnut Grove	mayor@cityofwalnutgrove.com			
Kristi Parr	Assistant Director Walton County Planning & Development	kparr@co.walton.ga.us			
Charna Parker	Director Walton County Planning & Development	cparker@co.walton.ga.us			
Stephen Jacques	NEGRC Project Specialist	SJacques@negrc.org			
Carol Flaute	NEGRC Community Planner	CFlaute@negrc.org			

Online Public Survey and Story Map: Available from 9/14/21 to 10/13/21



Community Data



Regional Commission	Walton County, GA Walton County, GA (13297) Geography: County	Prepared by Esr
		Walton County
Population Summary		
2000 Total Population		60,687
2010 Total Population		83,768
2021 Total Population		97,253
2021 Group Quarters		791
2026 Total Population		104,702
2021-2026 Annual Rate		1.49%
2021 Total Daytime Population		85,344
Workers		32,424
Residents		52,920
Household Summary		
2000 Households		21,307
2000 Average Household Siz		2.82
2010 Households		29,583
2010 Average Household Siz		2.81
2021 Households		34,176
2021 Average Household Siz		2.82
2026 Households		36,764
2026 Average Household Siz		2.83
2021-2026 Annual Rate		1.47%
2010 Families		22,921
2010 Average Family Size		3.19
2021 Families		26,105
2021 Average Family Size		3.23
2026 Families		27,957
2026 Average Family Size 2021-2026 Annual Rate		3.24 1.38%
Housing Unit Summary		1.30%
		22,500
2000 Housing Units Owner Occupied Housing Un	to.	72.5%
Renter Occupied Housing Un		22.2%
Vacant Housing Units	ω	5.3%
-		32,435
2010 Housing Units Owner Occupied Housing Un	tr.	68.8%
Renter Occupied Housing Un		22.4%
Vacant Housing Units	ω	8.8%
		36,948
2021 Housing Units Owner Occupied Housing Un	to.	69.4%
Renter Occupied Housing Un		23.1%
Vacant Housing Units	is	7.5%
-		39,668
2026 Housing Units Owner Occupied Housing Un	te	70.3%
Renter Occupied Housing Un		22.3%
Vacant Housing Units	us	7.3%
Median Household Income		7.570
2021		\$65,399
2021		\$75,656
Median Home Value		1 - 1/
2021		\$236,432
2026		\$268,030
Per Capita Income		
2021		\$29,350
2026		\$33,143
Median Age		
2010		37.3
2021		39.3
2026		40.0
	udes persons not residing in group quarters. Average Household Size is the holder and persons related to the householder by birth, marriage, or adoption. rided by the total population.	

NEGRC NORTHEAST GEORGIA	Community Profile	
REGIONAL COMMISSION	Walton County, GA Walton County, GA (13297) Geography: County	Prepared by Es
2010 Population by Age		Walton County
Total		83,76
0 - 4		6.9%
5 - 9		7.6%
10 - 14		7.8%
15 - 24		12.6%
25 - 34		11.89
35 - 44		14.9%
45 - 54		14.7%
55 - 64		11.69
65 - 74		7.19
75 - 84		3.5%
85 + 18 +		1.49 73.09
2021 Population by Age		73.07
Total		97,25:
0 - 4		6.19
5 - 9		6.69
10 - 14		6.9%
15 - 24		11.89
25 - 34		13.0%
35 - 44		13.0%
45 - 54		13.3%
55 - 64		13.0%
65 - 74		10.0%
75 - 84		4.7%
85 +		1.5%
18 +		76.4%
2026 Population by Age		
Total		104,70
0 - 4		6.0%
5 - 9		6.5%
10 - 14		6.9%
15 - 24		11.3%
25 - 34		12.3%
35 - 44		13.5%
45 - 54		12.49
55 - 64 65 - 74		12.99 10.49
75 - 84		6.19
85 +		1.79
18 +		76.69
2010 Population by Sex		
Males		40,76
Females		43,00
2021 Population by Sex		
Males		47,58
Females		49,67
2026 Population by Sex		
Males		51,36
Females		53,34
Source: II S Cencus Ruranu Con	sus 2010 Summary File 1. Esri forecasts for 2021 and 2026 Esri converted Censu	is 2000 data into 2010 geography
Courter 0.5. Census Bureau, Cen	200 ZOTO SUMMINISTY FIRE 1. ESTITUTECOSOS TOT ZOZI AND ZOZO ESTI CONVERTED CHISU	January 20, 202

NEGRC

Community Profile

Walton County, GA Walton County, GA (13297)

Prepared by Esri

	Walton County
2010 Population by Race/Ethnicity	waiton county
Total	83,768
White Alone	80.1%
Black Alone	15.6%
American Indian Alone	0.3%
Asian Alone	1.1%
Pacific Islander Alone	0.1%
Some Other Race Alone	1.4%
Two or More Races	1.5%
Hispanic Origin	3.2%
Diversity Index	37.6
021 Population by Race/Ethnicity	
Total	97,253
White Alone	74.0%
Black Alone	19.5%
American Indian Alone	0.3%
Asian Alone	1.9%
Pacific Islander Alone	0.1%
Some Other Race Alone	2.1%
Two or More Races	2.0%
Hispanic Origin	5.2%
Diversity Index	47.2
026 Population by Race/Ethnicity	
Total	104,702
White Alone	71.2%
Black Alone	21.5%
American Indian Alone	0.3%
Asian Alone	2.2%
Pacific Islander Alone	0.1%
Some Other Race Alone	2.3%
Two or More Races	2.3%
Hispanic Origin	6.2%
Diversity Index	51.0
2010 Population by Relationship and Household Type	
Total	83,768
In Households	99.2%
In Family Households	89.4%
Householder	27.4%
Spouse	20.6%
Child	34.7%
Other relative	4.4%
Nonrelative	2.2%
In Nonfamily Households	9.8%
In Group Quarters	0.8%
Institutionalized Population	0.8%
Noninstitutionalized Population	0.0%

Data Note: Persons of Hispanic Origin may be of any race. The Diversity Index measures the probability that two people from the same area will be from different race/ ethnic groups.

Source: U.S. Census Bureau, Census 2010 Summary File 1. Esri forecasts for 2021 and 2026 Esri converted Census 2000 data into 2010 geography.

January 20, 2022

©2022 Esri

Regional Commission	Walton County, GA Walton County, GA (13297) Geography: County	Prepared by Es
		Walton County.
2021 Population 25+ by Ed	lucational Attainment	
Total Less than 9th Grade		66,69 2.9 ⁰
9th - 12th Grade, No Diplor	ma	8.9
High School Graduate	110	30.19
GED/Alternative Credential		5.39
Some College, No Degree		20.99
Associate Degree		8.49
Bachelor's Degree		15.29
Graduate/Professional Degr	ree	8.29
2021 Population 15+ by M		
Total		78,16
Never Married		28.59
Married		55.39
Widowed		6.09
Divorced		10.29
2021 Civilian Population 1	6+ in Labor Force	
Civilian Population 16+		46,27
Population 16+ Employed		96.19
Population 16+ Unemploym	ent rate	3.99
Population 16-24 Employ	ed	11.49
Population 16-24 Unemp	loyment rate	4.89
Population 25-54 Employ	ed	65.69
Population 25-54 Unemp		4.29
Population 55-64 Employ		17.49
Population 55-64 Unemp		2.69
Population 65+ Employed		5.69
Population 65+ Unemplo		3.29
2021 Employed Population	16+ by Industry	
Total		44,44
Agriculture/Mining		0.79
Construction		10.99
Manufacturing Wholesale Trade		11.8º 3.9º
Retail Trade		13.59
Transportation/Utilities		7.99
Information		1.19
Finance/Insurance/Real Est	ate	6.39
Services		38.69
Public Administration		5.19
2021 Employed Population	16+ by Occupation	3.11
Total		44,44
White Collar		57.69
Management/Business/Fi	nancial	15.99
Professional		17.09
Sales		10.59
Administrative Support		14.29
Services		13.39
Blue Collar		29.19
Farming/Forestry/Fishing		0.69
Construction/Extraction		7.19
Installation/Maintenance/	Repair	5.89
Production		6.79
Transportation/Material M	oving	9.00
Source: U.S. Census Bureau, Cen	nsus 2010 Summary File 1. Esri forecasts for 2021 and 2026 Esri converted Censu	us 2000 data into 2010 geography.

Source: U.S. Census Bureau, 2015-2019 American Community Survey

©2022 Esri

	epared by E
MOE(±)	Reliabili
0	
420	
90	
245	
569	
295	
235	
196	
260	
256	
69	
434	
445	
138	
457	
464	
201	
336	
339 188	
450	
416	
198	
230	
210	[
76	ı.
543	
90	
143	
389	
307	
276	
187	
145	
154	
28	
374	
341	
124	ĺ
	115

43

Reliability: III high III medium II low

January 20, 2022

Regional Commission	Walton County, GA Walton County, GA (13297) Geography: County			Pre	pared by Es
		2015 - 2019 ACS Estimate	Percent	MOE(±)	Reliabilit
WORKERS AGE 16+ YEAR	S BY PLACE OF WORK				_
Total		41,094	100.0% 40.6%	891	Ш
Worked in state and in cou		16,668		912	
Worked in state and outside Worked outside state of re	•	23,950 476	58.3% 1.2%	1,001 144	<u> </u>
worked outside state of re	siderice	470	1.2%	144	I
SEX BY CLASS OF WORKE AND OVER	R FOR THE CIVILIAN EMPLOYED PO	PULATION 16 YEARS			
Total:		41,903	100.0%	903	
Male:		22,321	53.3%	577	
Employee of private cor	npany	15,652	37.4%	771	1
Self-employed in own in		1,874	4.5%	328	
Private not-for-profit wa		484	1.2%	144	Ī
Local government work		1,658	4.0%	289	Ī
State government work	ers	424	1.0%	137	Ī
Federal government wo	rkers	487	1.2%	171	Ī
Self-employed in own n	ot incorporated business workers	1,692	4.0%	285	1
Unpaid family workers		50	0.1%	56	
Female:		19,582	46.7%	694	II.
Employee of private cor	npany	13,009	31.0%	667	<u> </u>
Self-employed in own ir	corporated business	689	1.6%	204	I
Private not-for-profit wa	age and salary workers	1,187	2.8%	215	1
Local government work	ers	2,426	5.8%	352	1
State government work	ers	924	2.2%	197	П
Federal government wo	rkers	272	0.6%	109	I
Self-employed in own n	ot incorporated business workers	1,047	2.5%	256	I
Unpaid family workers		28	0.1%	30	
POPULATION IN HOUSEH	OLDS AND PRESENCE OF A COMPUT	ER 90,587	100.0%	194	
Population <18 in Househ	olds	22,869	25.2%	132	
Have a Computer		22,361	24.7%	357	ī
Have NO Computer		508	0.6%	336	
Population 18-64 in House	holds	54,202	59.8%	220	
Have a Computer		52,425	57.9%	502	
Have NO Computer		1,777	2.0%	440	
Population 65+ in Househ	olds	13,516	14.9%	143	
Have a Computer		11,098	12.3%	411	1
Have NO Computer		2,418	2.7%	405	I
HOUSEHOLDS AND INTER Total	NEI SUBSCRIPTIONS	21 670	100.00/	420	
	ion	31,670	100.0%	420	<u> </u>
With an Internet Subscript	IUII	26,115	82.5%	672	_
Dial-Up Alone		9/	0.3% 69.4%	51	Щ
Broadband Satollito Sonvico		21,987		624	
Satellite Service Other Service		3,069 254	9.7%	399	
Internet Access with no Si	phocrintian	756	0.8% 2.4%	122 182	
With No Internet Access	ibscription	4,799	15.2%	561	<u> </u>
with to internet Access		4,755	13.270	301	
Source: U.S. Census Bureau, 2015-2	2019 American Community Survey	Reli	ability: Ш high	medium	low

REGIONAL COMMISSION	Walton County, GA Walton County, GA (13297) Geography: County			Pre	pared by Es
	,	2015 - 2019 ACS Estimate	Percent	MOE(±)	Reliabilit
	RS BY MEANS OF TRANSPORTATION			. ,	
TO WORK Total		41,094	100.0%	891	_
Drove alone		33,606	81.8%	1,099	
Carpooled		4,455	10.8%	646	
Public transportation (ex	cluding taxicab)	54	0.1%	53	
Bus or trolley bus	adding taxicas)	24	0.1%	25	
Light rail, streetcar or	trollev	0	0.0%	31	•
Subway or elevated	,	0	0.0%	31	
Long-distance/Commi	uter Train	0	0.0%	31	
Ferryboat		30	0.1%	46	
Taxicab		31	0.1%	38	
Motorcycle		55	0.1%	72	- 1
Bicycle		33	0.1%	51	i
Walked		543	1.3%	217	
Other means		433	1.1%	192	Ī
Worked at home		1,884	4.6%	304	1
WORKERS AGE 16+ YEA	RS (WHO DID NOT WORK FROM HOME)				
BY TRAVEL TIME TO WO					
Total		39,210	100.0%	899	1
Less than 5 minutes		887	2.3%	229	I
5 to 9 minutes		2,213	5.6%	370	1
10 to 14 minutes		4,330	11.0%	537	
15 to 19 minutes		4,822	12.3%	509	1
20 to 24 minutes		4,402	11.2%	472	1
25 to 29 minutes		2,269	5.8%	415	
30 to 34 minutes		5,433	13.9%	502	1
35 to 39 minutes		1,370	3.5%	266	
40 to 44 minutes		2,055	5.2%	375	
45 to 59 minutes		4,435	11.3%	537	
60 to 89 minutes		5,096	13.0%	640	•
90 or more minutes		1,898	4.8%	280	<u>I</u>
Average Travel Time to \	Vork (in minutes)	33.3		1.3	
FEMALES AGE 20-64 YEA	ARS BY AGE OF OWN CHILDREN AND EMPL	OYMENT STATUS			
Total		26,917	100.0%	123	1
Own children under 6 ye	ars only	2,578	9.6%	390	
In labor force		1,870	6.9%	339	
Not in labor force Own children under 6 ye	ars and 6 to 17 years	708 2,076	2.6% 7.7%	222 263	II.
In labor force	a.5 a 0 to 17 years	1,409	5.2%	275	
Not in labor force		667	2.5%	179	
Own children 6 to 17 year	ars only	6,064	22.5%	502	1
In labor force		4,475	16.6%	473	
Not in labor force	9 110000	1,589	5.9%	363	<u> </u>
No own children under 1 In labor force	8 years	16,199 11,134	60.2% 41.4%	638 689	
Not in labor force		5,065	18.8%	457	
Source: U.S. Census Bureau, 2015	i-2019 American Community Survey	Rel	ability: III high	II medium	low

NORTHEAST GEORGIA	ACS Population Sum	- /			
Regional Commission	Walton County, GA			Pre	pared by Es
	Walton County, GA (13297)				
	Geography: County				
		2015 - 2019 ACS Estimate	Percent	MOE(±)	Reliabilit
HOUSEHOLDS BY OTH	ER INCOME				
Social Security Income	2	10,817	34.2%	414	11
No Social Security Inc	ome	20,853	65.8%	563	
Retirement Income		6,859	21.7%	438	
No Retirement Income		24,811	78.3%	582	
	CENTAGE OF HOUSEHOLD INCOME IN	24,011	70.570	302	
THE PAST 12 MONTHS					
<10% of Income		102	1.3%	71	
10-14.9% of Income		557	6.8%	177	
15-19.9% of Income		1,181	14.5%	253	
20-24.9% of Income		840	10.3%	245	-
25-29.9% of Income		789	9.7%	243	
30-34.9% of Income		536	6.6%	142	-
35-39.9% of Income		687	8.4%	206	
40-49.9% of Income		802	9.8%	244	-
50+% of Income		2,164	26.5%	384	
Gross Rent % Inc Not	Computed	495	6.1%	146	-
	IC ASSISTANCE INCOME IN THE PAST		*		_
12 MONTHS					
Total		31,670	100.0%	420	
With public assistance	income	566	1.8%	166	
No public assistance in	come	31,104	98.2%	443	
HOUSEHOLDS BY FOOI	STAMPS/SNAP STATUS				
Total		31,670	100.0%	420	
With Food Stamps/SN		3,609	11.4%	401	
With No Food Stamps/	SNAP	28,061	88.6%	549	
HOUSEHOLDS BY DISA	BILITY STATUS				
Total		31,670	100.0%	420	
With 1+ Persons w/Dis	·	8,890	28.1%	630	
With No Person w/Disa	bility	22,780	71.9%	789	•

Data Note: N/A means not available. Population by Ratio of Income to Poverty Level represents persons for whom poverty status is determined. Household income represents income in 2017, adjusted for inflation.

2015-2019 ACS Estimate: The American Community Survey (ACS) replaces census sample data. Esri is releasing the 2015-2019 ACS estimates, five-year period data collected monthly from January 1, 2015 through December 31, 2019. Although the ACS includes many of the subjects previously covered by the decennial census sample, there are significant differences between the two surveys including fundamental differences in survey design and residency rules.

Margin of error (MOE): The MOE is a measure of the variability of the estimate due to sampling error. MOEs enable the data user to measure the range of uncertainty for each estimate with 90 percent confidence. The range of uncertainty is called the confidence interval, and it is calculated by taking the estimate +/- the MOE. For example, if the ACS reports an estimate of 100 with an MOE of +/- 20, then you can be 90 percent certain the value for the whole population falls between 80 and 120.

Reliability: These symbols represent threshold values that Esri has established from the Coefficients of Variation (CV) to designate the usability of the estimates. The CV measures the amount of sampling error relative to the size of the estimate, expressed as a percentage.

- High Reliability: Small CVs (less than or equal to 12 percent) are flagged green to indicate that the sampling error is small relative to the estimate and the estimate is reasonably reliable.
- Medium Reliability: Estimates with CVs between 12 and 40 are flagged yellow-use with caution.
- Low Reliability: Large CVs (over 40 percent) are flagged red to indicate that the sampling error is large relative to the estimate. The estimate is considered very unreliable.

Source: U.S. Census Bureau, 2015-2019 American Community Survey

Reliability: III high II medium II low

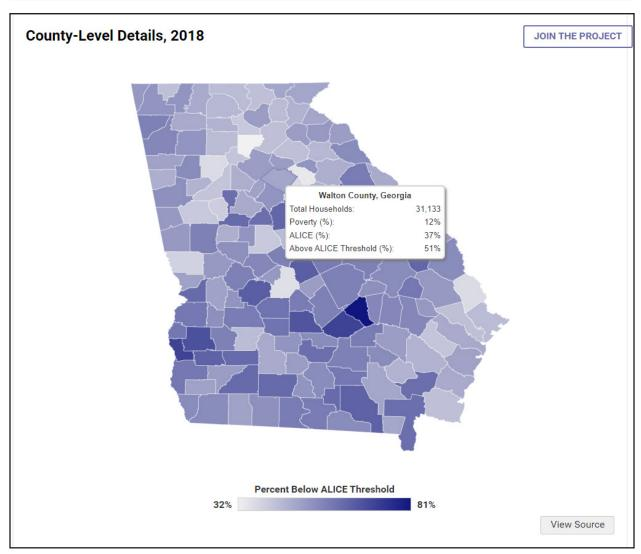
January 20, 2022

Page 8 of 8

©2022 Esr

Regional Commission	Walton County, GA Walton County, GA (13297) Geography: County			Pre	pared by Esi
		2015-2019 ACS Estimate	Percent	MOE(±)	Reliability
	NG UNITS BY CONTRACT RENT				
Total With cash rent		8,153 7,721	100.0% 94.7%	527 536	
Less than \$100		358	4.4%	187	<u> </u>
\$100 to \$149		74	0.9%	44	
\$150 to \$199		70	0.9%	65	ī
\$200 to \$249		36	0.4%	57	ī
\$250 to \$299		184	2.3%	147	
\$300 to \$349		128	1.6%	83	1
\$350 to \$399		272	3.3%	156	II
\$400 to \$449		305	3.7%	143	Ш
\$450 to \$499		357	4.4%	153	
\$500 to \$549		317	3.9%	124	<u> </u>
\$550 to \$599		150 768	1.8% 9.4%	85 226	
\$600 to \$649 \$650 to \$699		768 321	3.9%	147	
\$700 to \$749		589	7.2%	208	<u> </u>
\$750 to \$799		724	8.9%	236	
\$800 to \$899		951	11.7%	251	Ī
\$900 to \$999		693	8.5%	194	
\$1,000 to \$1,249		902	11.1%	264	
\$1,250 to \$1,499		293	3.6%	118	II
\$1,500 to \$1,999		180	2.2%	81	I
\$2,000 to \$2,499		40	0.5%	38	
\$2,500 to \$2,999		0	0.0%	31	
\$3,000 to \$3,499		0	0.0%	31 13	_
\$3,500 or more No cash rent		432	0.1% 5.3%	128	
Median Contract Rent		\$744		\$29	•
Average Contract Rent		\$738		\$78	•
	NG UNITS BY INCLUSION OF				
UTILITIES IN RENT Total		8,153	100.0%	527	
Pay extra for one or more u	tilities	7,780	95.4%	523	
No extra payment for any u		373	4.6%	143	
Source: U.S. Census Bureau, 2015-20	19 American Community Survey		Reliability: III high	Ⅲ medium ▮	low

Regional Commission	Walton County, GA Walton County, GA (13297) Geography: County			Pre	pared by Es
		2015-2019 ACS Estimate	Percent	MOE(±)	Reliabilit
HOUSING UNITS BY UNI	IS IN STRUCTURE				
Total		33,794	100.0%	90	
1, detached		28,047	83.0%	491	
1, attached		625	1.8%	186	
2 3 or 4		1,040 542	3.1% 1.6%	250 150	
5 to 9		630	1.9%	203	
10 to 19		148	0.4%	122	
20 to 49		35	0.1%	35	
50 or more		82	0.2%	76	- 1
Mobile home		2,596	7.7%	347	i
Boat, RV, van, etc.		49	0.1%	57	Ī
HOUSING UNITS BY YEAR	R STRUCTURE BUILT				
Total		33,794	100.0%	90	
Built 2014 or later		943	2.8%	196	
Built 2010 to 2013		598	1.8%	189	_
Built 2000 to 2009		9,219	27.3%	610	_
Built 1990 to 1999 Built 1980 to 1989		9,810	29.0%	458 499	
Built 1980 to 1989 Built 1970 to 1979		5,696 3,006	16.9% 8.9%	499	<u> </u>
Built 1960 to 1969		1,942	5.7%	326	
Built 1950 to 1959		942	2.8%	228	
Built 1940 to 1949		559	1.7%	191	
Built 1939 or earlier		1,079	3.2%	247	
					_
INTO UNIT	TS BY YEAR HOUSEHOLDER MOVED				
Total Owner occupied		31,670	100.0%	420	
Moved in 2017 or later		1,499	4.7%	269	
Moved in 2017 to later Moved in 2015 to 2016		2,173	6.9%	321	
Moved in 2010 to 2014		3,485	11.0%	308	<u> </u>
Moved in 2010 to 2019		9,037	28.5%	559	
Moved in 1990 to 1999		4,443	14.0%	421	-
Moved in 1989 or earli		2,880	9.1%	350	-
Renter occupied					_
Moved in 2017 or later		1,029	3.2%	207	
Moved in 2015 to 2016		2,007	6.3%	307	
Moved in 2010 to 2014		3,406	10.8%	422	
Moved in 2000 to 2009		1,397	4.4%	327	
Moved in 1990 to 1999		99	0.3%	78	
Moved in 1989 or earli	er	215	0.7%	97	<u> </u>
Median Year Householder M	oved Into Unit	2008		1	
Source: U.S. Census Bureau, 2015	2019 American Community Survey		Reliability: III high	II medium I	low



County-level ALICE ("Asset Limited, Income Constrained, Employed") detals for Walton County, 2018, from https://www.unitedforalice.org/national-overview

H+T Fact Sheets

https://htaindex.cnt.org/fact-sheets/?lat=33.742612&lng=-83.852403999...

Annual Greenhouse Gas per Household



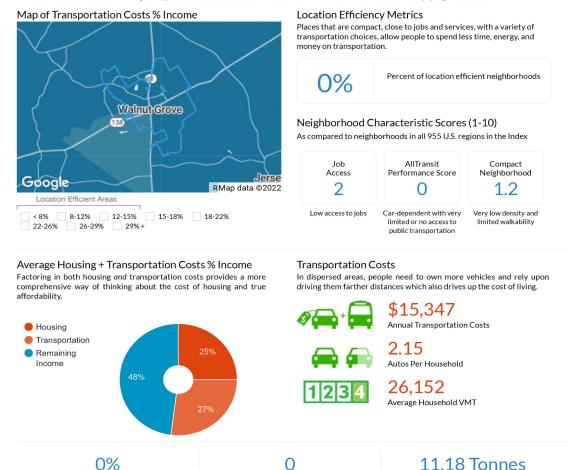
Transit Ridership % of Workers



Municipality: Walnut Grove, GA

Traditional measures of housing affordability ignore transportation costs. Typically a household's second-largest expenditure, transportation costs are largely a function of the characteristics of the neighborhood in which a household chooses to live. Location Matters. Compact and dynamic neighborhoods with walkable streets and high access to jobs, transit, and a wide variety of businesses are more efficient, affordable, and sustainable.

The statistics below are modeled for the Regional Typical Household. Income: \$57,000 Commuters: 1.20 Household Size: 2.77 (Atlanta-Sandy Springs-Roswell, GA)



1 of 2 3/4/2022, 11:49 AM

Annual Transit Trips

H+T Fact Sheets

https://htaindex.cnt.org/fact-sheets/?lat=33.742612&lng=-83.852403999...





H+T Metrics

Affordability Housing + Transportation Costs % Income:	E00/	Demographics Block Groups:	C	
	52%	Households:		
Housing Costs % Income:	25%		304	
Transportation Costs % Income:	27%	Population:	910	
Household Transportation Model Outputs		Environmental Characteristics		
Autos per Household:	2.15	Residential Density 2010:	0.34 HHs/Res.	
Annual Vehicle Miles Traveled per Household:	26,152		Acre	
Transit Ridership % of Workers:	0%	Gross Household Density:	0.16 HH/Acre	
Annual Transportation Cost:	\$15,347	Regional Household Intensity:	5,212	
Annual Auto Ownership Cost:	\$11,723		HH/mile ²	
Annual VMT Cost:	\$3,624	Percent Single Family Detached Households:	85%	
Annual Transit Cost:	\$0	Employment Access Index:	4,799	
Annual Transit Trips:	0		Jobs/mi ²	
		Employment Mix Index (0-100):	85	
		Transit Connectivity Index (0-100):	0	
Housing Costs		Transit Access Shed:	0 km ²	
Average Monthly Housing Cost:	\$1,182	Jobs Accessible in 30 Minute Transit Ride:	0	
Median Selected Monthly Owner Costs:	\$1,151	Available Transit Trips per Week:	0	
Median Gross Monthly Rent:	\$630	Average Block Perimeter:	2,958 Meters	
Percent Owner Occupied Housing Units:	84%	Average Block Size :	137 Acres	
Percent Renter Occupied Housing Unit:	16%	Intersection Density:	14 /mi ²	
Greenhouse Gas from Household Auto Use				
Annual GHG per Household:	11.18 Tonnes			
Annual GHG per Acre:	2.04 Tonnes			

© Copyright, Center for Neighborhood Technology

2 of 2



 $Recorded\ crashes\ in\ Walnut\ Grove,\ 2013-2020,\ from\ \underline{https://gdot.numetric.com/crash-query\#/metrics}.$

CRASH SUMMARY REPORT

Walnut Grove Crash Data

Created on September 21, 2021 Created by Stephen Jaques

Data extents: January 6, 2013 to December 24, 2020



Applied Filters GDOT City Boundaries (Geo) = Walnut Grove Walnut Grove (a) Mapbox © OpenStreetMap Improve this map Total Crashes 518 Fatal Crashes 0

GDOT Summary		Collisions Dataset	
ACCUP DE PROCESSORIES .			
Total Crashes	518	100.00%	
Intersection Related	312	60.23%	
Distracted Driver (Suspected)	268	51.74%	
Single Motor Vehicle Involved	48	9.27%	
Distracted Driver (Confirmed)	29	5.60%	
CMV Related	20	3.86%	
Impaired Driving (Confirmed)	16	3.09%	
Impaired (Suspected)	3	0.58%	
+ 3 more	5	0.97%	
KABCO Severity	Collis	ons Dataset	
(0) No Injury	386	74.52%	
(C) Possible Injury / Complaint	87	16.80%	
(B) Suspected Minor/Visible Injury	38	7.34%	
(A) Suspected Serious Injury	6	1.16%	
Unknown	1	0.19%	
(K) Fatal Injury	0	0.00%	

Date and Time (Year)	Collisio	ns Dataset	
2020	67	12.93%	
2019	78	15.06%	
2018	69	13.32%	
2017	71	13.71%	
2016	79	15.25%	
2015	65	12.55%	
2014	40	7.72%	
2013	49	9.46%	
Date and Time (Hour of Day)	Collisio	ns Dataset	
12 am - 2 am	4	0.77%	
2 am - 4 am	1	0.19%	
4 am - 6 am	4	0.77%	
6 am - 8 am	75	14.48%	
8 am - 10 am	47	9.07%	
10 am - 12 pm	31	5.98%	
12 pm - 2 pm	51	9.85%	
2 pm - 4 pm	78	15.06%	
+ 4 more	227	43.83%	
Manner of Collision	Callinia	no Dotocot	
Rear End		Collisions Dataset	
Angle (Other)	94	18.15%	
Left Angle Crash	52	10.04%	
Not a Collision with Motor Vehicle	47	9.07%	
Sideswipe-Same Direction	22	4.25%	
Head On	18	3.47%	
Sideswipe-Opposite Direction	10	1.93%	
Right Angle Crash	7	1.35%	
(None)	1	0.19%	
(NOTE)	ı	0.1976	
Location at Impact	Collisio	Collisions Dataset	
On Roadway - Roadway Intersection	257	49.61%	
On Roadway - Non-Intersection	193	37.26%	
Off Roadway	28	5.41%	
On Roadway - Driveway Intersection	22	4.25%	
On Shoulder	16	3.09%	
On Roadway - Collector Distributor (CD)	1	0.19%	

On Roadway - Roundabout	1	0.19%	
+ 10 more	0	0%	
Most Harmful Event	Collisi	Collisions Dataset	
Motor Vehicle in Motion	464	89.58%	
Parked Motor Vehicle	15	2.90%	
Ditch	8	1.54%	
Curb	6	1.16%	
Tree	6	1.16%	
Animal	4	0.77%	
Embankment	4	0.77%	
Other - Fixed Object	3	0.58%	
+ 30 more	23	4.44%	
Operator / Driver Contributing Factor	Collisi	ons Dataset	
No Contributing Factors	403	77.80%	
Following Too Close	193	37.26%	
Failure to Yield	105	20.27%	
(None)	64	12.36%	
Changed Lanes Improperly	27	5.21%	
Inattentive or Other Distraction (Distracted)	27	5.21%	
Other	24	4.63%	
Improper Backing	23	4.44%	
+ 35 more	41	7.89%	

References

Atlanta Regional Commission. Regional Transportation Plan. November 2021.

Center for Neighborhood Technology. H+T Index. Retrieved February 2022. https://htaindex.cnt.org.

Esri Business Analyst Online (Esri BAO). https://bao.arcgis.com/esriBAO.

Georgia Department of Community Affairs. 2021 Georgia Broadband Availability Map. Retrieved February 2022. https://broadband.georgia.gov/2021-georgia-broadband-availability-map.

Northeast Georgia Regional Commission (NEGRC). CEDS 2017-2021: Northeast Georgia Comprehensive Economic Development Strategy. 2021.

United for Alice. United Way of Northern New Jersey. Retrieved March 2022. https://www.unitedforalice.org.



COMPREHENSIVE PLAN