

## Talbot County

Geneva • Junction City • Talbotton • Woodland

Comprehensive Plan 2015 - 2035



THIS PAGE
INTENTIONALLY
LEFT BLANK

#### RESOLUTION

- WHEREAS, the Georgia General Assembly did enact, and subsequently amend, the Georgia Planning Act of 1989 to institute local comprehensive planning in communities throughout the state, and
- WHEREAS, said Act requires local governments to prepare, maintain and periodically update a state-approved local comprehensive plan to be eligible for certain state-issued grants, loans and permits, and
- WHEREAS, Talbot County has been notified by appropriate cognizant authority that its most recent effort to update the local comprehensive plan did adequately address the minimum standards and procedures promulgated by the Georgia Department of Community Affairs to ensure compliance with said Act.
- NOW, BE IT THEREFORE RESOLVED, by the <u>Talbot County Board of Commissioners</u> that the <u>Talbot County Comprehensive Plan 2014-2018</u> be adopted, contingent upon approval of the Department of Community Affairs of same.

Duly considered and approved by the <u>Talbot County Board of Commissioners</u> in session this <u>5<sup>th</sup></u> day of October, 2015.

TALBOT COUNTY BOARD OF COMMISSIONERS

Chairman

ATTEST

**SEAL** 

County Manager

# Talbot County Comprehensive Plan Update 2015



#### **Talbot County Vision Statement**

The vision for Talbot County is to promote a balanced economy combining the agricultural community with compatible industrial development while providing a quality living environment for its residents. The Talbot County Board of Commissioners will ensure a fiscally sound government that is responsive to the needs of its residents and businesses while maintaining tax rates at a responsible level. This vision will be supported by the following planning goals:

- Maintain the desired rural character of Talbot County through open space preservation while providing sufficient designated growth areas to accommodate expected demand for business and residential growth.
- Seek sufficient and desirable growth by attracting businesses that will balance employment needs with retail and service offerings to meet the needs of citizens.
- Ensure that a fiscal balance is maintained between residential and commercial development and available public services and facilities to include utilities, recreational areas, and general government services needed to accommodate planned growth.
- Encourage residential development that meets the housing needs of citizens as well as providing a range of housing types and styles
- Ensure that development is done in a manner that serves to preserve environmentally sensitive features such as floodplains, wetlands, groundwater recharge areas, streams, view sheds, and natural topography.
- Develop a well-planned, efficient, effective and safe transportation system that meets local, regional and interstate transportation needs.
- Preserve Talbot County's historic and cultural that provide valuable information about the proud history of the city and a sense of place for its residents. Use the history, beauty, charm, and recreational opportunities in the city to attract visitors.
- Partner with the cities and neighboring jurisdictions to complete projects, accomplish goals and promote fiscal responsibility that benefit the city, county and region.

#### **Priority Projects**

- 1. New County Jail
- 2. Renovate Health Department
- 3. Replace Courthouse Roof
- 4. Build Park in Geneva
- 5. Another EMS Station
- 6. Comprehensive Plan Update/
  Zoning Update



#### **Talbot County Goals**

- Promote and maintain a stable economic environment for Talbot County.
- Increase Public awareness of natural resources and conservation
- Protect and enhance Talbot County natural places so they may exist into the future
- Increase public awareness of historic preservation and historic resources
- Protect and enhance Talbot County's historic places so they may exist into the future
- Improve and extend the street and highway system to promote safe, efficient and well-maintained access to property in the county and through-routes for local and regional travelers.
- Provide an environmentally sound and economically feasible means of solid waste collection and disposal.
- Maintain an environmentally sound water and sewerage system program to protect the public safety, health and welfare.
- Provide essential public safety and emergency services to protect the public health, safety and welfare of Talbot County residents.
- Provide essential recreational facilities that are well-maintained and accessible to all residents.
- Provide essential governmental facilities that are well-maintained and accessible to all Talbot County residents.
- Promote Talbot County as a healthy, attractive and efficient community.
- Maintain an open and cooperative relationship with surrounding jurisdictions and concerned entities.
- Maintain an open and cooperative relationship with surrounding jurisdictions and concerned entities.

#### **TABLE OF CONTENTS**

INTRODUCTION	3
Organization of the Comprehensive Plan Update	3
Purpose	4
Identification of Stakeholders	4
Citizen Notification and Public Meetings	4
Creative Work Sessions.  Public Hearings	
Plan Development Time Frame	6
COMMUNITY DATA, NEEDS AND OPPORTUNITIES	7
Population	7
Community Facilities	8
Transportation	10
Housing	14
Economic Development	17
Natural Resources	22
Cultural Resources	30
Intergovernmental Coordination	31
LAND USE	33
Existing Land Use	33
Existing Development Patterns	33
Future Land Use	37
Areas Requiring Special Attention	37
COMMUNITY NEEDS AND OPPORTUNITIES	44
Quality Community Objectives	44
COMMUNITY VISION AND POLICIES	46
Talbot County Vision Statement	46
Community Goals and Policies	46
REPORT OF ACCOMPLISHMENTS	
COMMUNITY WORK PROGRAM	71

APPENDIX: ESRI Retail Market Potential Analysis	78
APPENDIX: Maps	83
APPENDIX: Creative Work Session	91
APPENDIX: Public Hearings and Public Meetings	102
APPENDIX: Leadership Team and Stakeholders	117

#### Organization of the Comprehensive Plan Update

The State of Georgia updated the Minimum Standards and Procedures for Local Comprehensive Planning in 2013 (O.C.G.A. 110-12-1). These updates included a list of required elements and optional elements each community was encouraged to use to supplement their comprehensive planning efforts.

Elements required by the state for each community include:

- Community Involvement--An initial and final public hearing;
- Community Goals—A review of the community's vision and goals;
- Needs and Opportunities--A list of potential community needs and opportunities;
- Land Use—An analysis of the community's existing development patterns; and
- Community Work Program--the community's action plan for the next five years.

While not included in the Comprehensive Plan Update document, renegotiation of the community's Service Delivery Strategy is also required as part of the process.

Other elements encouraged by the state to supplement the community's comprehensive planning efforts include:

- Economic Development—Encouraged for communities seeking to improve economic opportunities for their citizens (Only required for communities included in Georgia Job Tax Credit Tier 1);
- Capital Improvements—Only required for governments that charge impact fees;
- Transportation—Recommended for communities with automobile congestion problems, parking problems, or that are interested in adding alternative transportation facilities (Only required for governments that have a portion of their jurisdiction included in a Metropolitan Planning Organization); and
- Housing—Encouraged for communities with concentrations of substandard housing or a jobs-housing imbalance (Only required for HUD CDBG Entitlement Communities).

The Talbot County Comprehensive Plan Update consists of the following elements: Community Vision and Goals, Community Needs and Opportunities, Community Land Use, Community Economic Development and Community Work Program. The Comprehensive Plan is intended to be a policy guide relating to land use, community infrastructure, housing and economic development activities. This document should generate local pride and enthusiasm, engage interest in the implementation of the comprehensive plan, and become a handbook to guide daily decision making for the local government officials and community leaders.

#### **Community Involvement**

#### **Purpose**

The comprehensive planning process, at its inception and culmination, is a vision for the future. The ultimate aim of the process is to develop a strong community. In order to achieve that objective, a meaningful comprehensive planning process must solicit and integrate the input of community citizens, government officials, and staff. The result will be a well-balanced comprehensive plan addressing the issues of today, the opportunities of tomorrow, and outlining the steps necessary to bring about positive change over the next twenty (20) years. The intent of the Talbot County Comprehensive Plan Update process is to encourage as much public participation, open dialogue and communication as possible; seeking to build consensus among Talbot County residents that will result in better government decisions and greater community agreement with those decisions.

#### **Identification of Stakeholders**

The Talbot County Board of Commissioners appointed a leadership team at the beginning of the process. This group consisted of a combination of elected officials, and local citizens. The leadership team developed a list of stakeholders from whom to solicit input regarding the comprehensive plan update (See Appendix for Leadership Team and Stakeholder Lists).



Public Group Work Sessions held for all communities.

### Citizen Notification and Public Meetings

Numerous public meetings were held to gain input into all elements of the Comprehensive Plan Update. Various media was used to get citizens involved in the planning process. Public notices were placed at local gathering places. Advertisements were run in the newspaper. The leadership team, civic leaders, stakeholders and local residents were also contacted by email and by phone to assist in citizen involvement opportunities (See Appendix for Documentation).



Leadership Team members from all communities updated Land Use Maps.

#### **Creative Work Sessions**

Three Creative Work Sessions were held to involve youth in the comprehensive planning process. The primary goals of these sessions were to get youth to see, comprehend and think.

- 1. To get youth to recognize what they see around themselves every day.
- Comprehend how those buildings and places developed.
- 3. To encourage youth to make connections between things that might not ordinarily seem related.

These sessions were held in conjunction with a Government class at Central High School in Talbot County. Students from each jurisdiction in the county used maps, photographs and narratives to identify relationships between physical assets, physical liabilities, places that are important to the community and infrastructure needs. The final task had the students design what they wanted their community to look like in twenty years (See Appendix for Documentation).



Students in the Government Class.



Students represented all communities.

#### **Public Hearings**

The State of Georgia Minimum Standards and Procedures for Local Comprehensive Planning in 2013 (O.C.G.A. 110-12-1) require that two (2) public hearings be held in association with the development of a community's Comprehensive Plan Update. The initial public hearing was held February 2, 2015 to inform the public that the planning process was underway, to go over the plan's timeline, and how they can help the planning process. Attendees were also given an opportunity to comment on Talbot County's potential Needs and Opportunities (See Appendix for Documentation).

A final public hearing was held August 6, 2015 at the Talbot County Board of Commissioners Office. The purpose of the meeting was to allow citizens to review and comment on the Comprehensive Plan Update. All draft documents and maps were available for review. Staff was positioned at various stations to take comments. Displays, comment cards, handouts, and other information materials were distributed. All comments were collected at the conclusion of the meeting and were summarized and responded to in a timely manner. A deadline of August 20, 2015 was given for formal written comments.

	Plan Development Time Frame								
Plan Element	Dec 2014	Jan 2015	Feb 2015	Mar 2015	Apr 2015	May 2015	Jun 2015	Jul 2015	Aug 2015
Plan Process Meeting	2011	2010	2010	2010	2010	2010	2010	2010	2010
Initial Public Hearing									
Needs and Opportunities									
Community Goals									
Land Use									
Economic  Development									
Transportation									
Housing									
Community Work Program									
Service Deliver Strategy									
Final Public Hearing									
RC Review									
DCA Review									

#### **Community Data, Needs and Opportunities**

The Comprehensive Plan is intended to be a policy guide relating to land use, community infrastructure, housing and economic development activities. An analysis of data is included in this document to assist with plan development. This section includes information regarding population, community facilities, transportation, housing, economic development, natural and cultural resources and intergovernmental coordination. All planning documents included in the comprehensive plan were considered in the evaluation of the community policies and activities.

#### **Population**

The projected population for Talbot County over the next twenty plus years is expected to continue to decline. However, the current trends of industrial development in northeast Muscogee County and continued utilization of Fort Benning could stabilize or slightly increase the population. It is believed that as the State of Georgia's Metropolitan areas continue to grow many residents will choose to relocate to smaller communities to experience a better quality of life and escape the bustle of the larger cities.

Table 1: Talbot County and Cities Population: 1990-2010

Community	1990	2000	2010	2014	Percent Change Since 2010
Geneva	182	107	105	100	4.7% decrease
<b>Junction City</b>	182	180	177	167	5.6% decrease
Talbotton	1,046	1,033	970	893	7.9% decrease
Woodland	552	358	408	372	8.8% decrease
Talbot County	6,524	6,498	6,865	6,369	7.2% decrease
State of Georgia	6,478,216	8,186,453	9,687,653	10,097,343	4.2% increase

Sources: U.S. Census Bureau, 1990, 2000, 2010, American Factfinder, River Valley RC Staff

**Table 2: Talbot County Total Population Projections 1990-2030** 

Population Projections: 1990-2030										
Community	1990	2000	2010	2015	2020	2030				
Geneva	182	107	105	116	120	124				
Junction City	182	180	177	195	203	211				
Talbotton	1,046	1,033	970	942	929	917				
Woodland	552	358	408	391	381	372				
Talbot County	6,524	6,498	6,865	6,724	6,642	6,561				
State of Georgia	6,478,216	8,186,453	9,687,653	10,097,343	11,326,787	13,154,530				

Sources: U.S. Census Bureau, 1990, 2000, 2010, American Factfinder, ESRI Business Analyst, River Valley RC Staff

#### **Community Facilities**

Community Facilities are the most direct connection between the citizens, the elected government, and the public servants. Often times, the loss or lack of service is the only time the public acknowledges the infrastructure exists.

Another aspect of community facilities is that new visitors often judge a community by the appearance or availability of services. An efficient system is both economical for existing residents and an incentive to attract new residents. If the public facilities are well-maintained and attractive, potential residents are encouraged to become part of the community and participate in the growth of the area.

Taxpayers also wish to have revenue utilized in the best possible way. They demand that the money is well spent and that they receive the services they demand. The following sections are a description of the Talbot County's community facilities.

The county owns the following buildings: the County Courthouse; the building which houses the County Agent, the Enrichment Services Program, the Soil and Water Conservation offices; the County Health Department, the Volunteer Fire Department buildings in Flint Hill, Box Springs, Woodland, and O'Neal districts; the Ford Building occupied by the Talbot County Chamber of Commerce; the Talbot County Development Authority maintains an office just off the square; the Peach Packing shed property; the Senior Citizens Center, the Weston House the EMS building; the sheriff's department; the county jail; and several voting precincts.

The county currently has a few facilities that are inadequate. However, the Talbot County Board of Commissioners is in the process of rectifying those situations. The number one priority is to renovate the county courthouse and to use the courthouse only for judicial purposes.

Regarding critical facilities, Talbot County operates two water systems. One system is in the Box Springs community in the southwest corner of the county and has two wells. The other system is in the Flint Hill community in the northwest corner of the county and has two wells. Both systems have capacity for current and future demand.

Table 3: Water & Sewer Service by City and County								
City/County	Services Provided	Water Source	Number of Water Connections					
Talbot County	oot County Water Ground		1,400					
Geneva	Water	Ground	90					
Junction City	Water	Ground	76					
Talbotton	Water & Sewer	Ground	410					
Woodland	Water	Ground	196					

Source: Local Government Survey 2012

**Table 4: Water Usage & Storage Information** 

City/County	Water Plant Capacity (gal/day)	Consumption (gal/day)	Elevated Storage Capacity	Ground Storage Capacity	Water Source	Cumulative Pumping Capacity	Population Served by Public Supply
Talbot County	576,000	500,000	1,177,000	N/A	Surface	400 gpm	3250
Geneva	Unavailable	16,000	50,000	N/A	Surface	Unavailable	250
Junction City	432,000	17,000	25,000	N/A	Ground	300 gpm	177
Talbotton	230,000	116,667	100,000	N/A	Ground	160 gpm	1000
Woodland	58,000	40,800	50,000	N/A	Ground	40 gpm	408
TOTAL:	1,296,000	690,467	1,302,000	N/A	-	900 gpm	5045

Source: Local Government Survey 2012

**Table 5: Sewage Treatment System Capabilities** 

City/County	Sewage Plant Capacity (gal/day)	Load (gal/day)		
Talbot County	N/A	N/A		
Geneva	N/A	N/A		
Junction City	N/A	N/A		
Talbotton	100,000	45,000		
Woodland	N/A	N/A		
TOTAL:	100,000	45,000		

Source: Local Government Survey 2012

#### **Identified Needs and Opportunities**

#### Needs:

- Careful planning will be required to ensure adequate services are available to Talbot County and its jurisdictions.
- Anticipated failure of individual septic tanks. The majority of county residents use septic tanks and many of these tanks will fail during the planning period.
- Stormwater management.
- A few County buildings are operating at capacity and are in need of expansion.
- Lack of local public facilities and services including medical and ambulance services, after school programs and activities for older children, and critical utility infrastructure.
- Lack of knowledge of community programs, cooperation between local leaders, and small number of local volunteers.

#### Opportunities:

- The County needs to review and update/maintain their current water system, as needed
- Growth provides an opportunity to look at various fees, (Impact fees, Subdivision Review fees or Service Tax Districts) to compensate for new growth.
- Assess available public space and determine what needs expansion, renovation or closure.
- Existing community facilities, both public and private, provide a good foundation for existing and future populations in the area.

#### **Transportation**

Talbot County is bisected by the north-south route of Georgia Highway 41 and the east-west route of Georgia Highway 208 and U.S. Highway 80. Georgia Highways 22, 96, 36 and 85 also serve the county. Norfolk Southern and CSX provide freight rail service in Talbot County. A public airport is located 22 miles away in Butler, Georgia. This facility offers a 5,002 ft. asphalt runway with lights, a second 2,400 ft. turf runway with no lights, aircraft tie down, and hanger. The nearest commercial air service is at Columbus Metropolitan Airport which is served by Delta. There are several grass air strips in the county. These are all privately owned and are used primarily for agricultural purposes.

The county operates a rural public transportation program which serves the entire county. Residents of Talbot County and each municipality make appointments to use this service. The county operates four vans, which are all handicap equipped.

There are a total of 491.7 miles of roads in Talbot County; 173.1 miles of these roads are unpaved (35.2% of the total roads). Approximately, 26 miles of these roads are considered city streets and 134 are state routes. Several bridges in the county have failed the Department of Transportation inspection. Some of these have been closed while others have been recommended for increased tonnage limits. There are a few bridges in the county over which state agencies are debating the appropriate party responsible for maintenance. Some of these bridges have been closed, but some remain open. Several county roads have severe drainage problems throughout the county. Currently, there are no local road standards or regulations.

The existing street network is capable of handling current and future traffic volumes. The city needs to support the continuation of rail service for its jurisdiction.

Table 6: Freight Railroad Systems Operating in Talbot County								
Freight railroads	Rank	Length	Location	Operating				
CSX Transporta- tion	Class 1	33.62 miles	Junction City Talbotton Woodland	CSXT				
Norfolk Southern	Class 1	21.30 miles	Geneva Junction City	Norfolk Southern Company				

Source: Georgia State Rail Plan 2015



Nancy Hanks Train in Talbot County (Courtesy of the Vanishing Georgia Collection, Georgia State Archives)

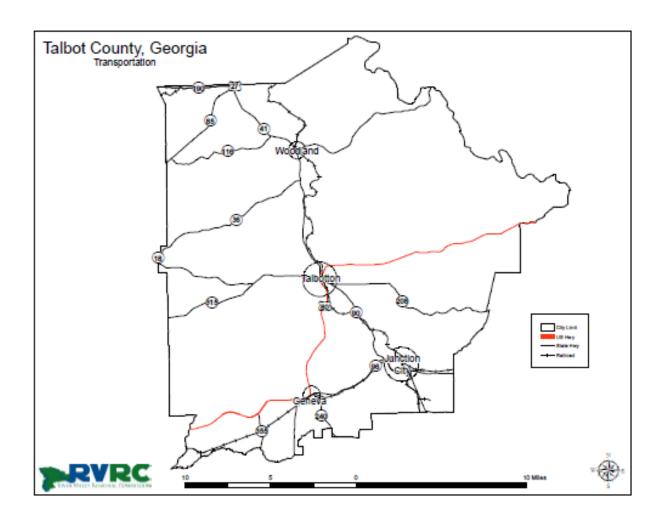


Table 7: Talbot County Road Data					
ROADS BY FUNCTION	LINEAR MILES				
Unpaved	173.1				
Interstate	0				
State Route	133.9				
County Road	331.3				
City Street	26.4				
Total Mileage	491.70				

Source: Georgia County Guide 2015

#### **Identified Needs and Opportunities**

#### Needs:

- The increased maintenance cost associated with development along dirt roads.
- Maintaining existing paved county roads and dirt roads.
- No sidewalk ordinance in our community that requires all new development to provide user-friendly sidewalks.

#### •

#### **Opportunities:**

• Regional Transportation Facility to serve Harris, Muscogee, Chattahoochee, Marion, and Taylor County.



Aerial of Flint Hill Community



Aerial of Box Springs Community

#### **Housing**

Housing data was taken from several different sources, and it is important to recognize discrepancies in the data used. For the county, the most recent and best information came from the 2013 American Community Survey data. That level of data on housing was not available for the cities and ESRI Business Analyst estimates were used to access numbers in the cities.

Housing stock in Talbot County consists of a mixture of traditional single family stick-built homes, multi-family units and manufactured and mobile home units. Higher density housing such as apartments are found within the city limits of Talbotton primarily, with a small multifamily housing community in Woodland. These communities that can support denser housing in the county are where water and sewer is more readily available. The 2010 housing inventory consisted of 3,344 total housing units, an increase over the 2000 number of 2,871. In 2013 American Community Survey estimates the total number of houses in Talbot County to be 3,369. It is noteworthy that this represents an increase in overall housing at the same time the county has seen a significant decrease in population. This will likely lead to fewer persons per household (currently 2.5 persons per household in 2013, down from 2.6 persons per household in 2010 according to the American Community Survey) as well as increased number of units vacant. The vacancy rates have been climbing slightly, and it will be reasonable to expect more vacancy in the future.

The total housing stock consisted of 2,087 detached single family units, while multi-family units only comprised of 104 units of the total housing stock. Manufactured or mobile home units, totaling 1,108 units, continue to be an important source of housing for many residents in the County. A small, but growing number of the County's housing units (19%, up from 13% in 2008) are rental units, in comparison to the state of Georgia, whose housing stock was 30% renter occupied.

In Talbot County, as a whole, housing costs have been relatively low when compared to the region and the state. Talbot County's median housing value in 2013 was \$76,500, as compared to the State's median 2013 value of \$109,896. This 2013 housing value is up from \$51,300 in 2000. From a cost burden standpoint, Talbot County has a significant percentage of its population, both homeowners and renters, who pay more than 30% of their income on housing. In Talbot County, 42% of home owners are cost burdened and 40% of renters are cost burdened. This is also a statewide issue with 34.9% of owners and 53.4% of renters cost burdened in Georgia.

**Table 8: Talbot County and Municipality Characteristics** 

	Occupancy Characteristics: 2010-2014									
Jurisdiction		bot ınty	Gen	ieva	Junction Talbotton		otton	Woodland		
Year	2010	2013	2010	2014	2010	2014	2010	2014	2010	2014
Housing Units Vacant	662	687	13	16	20	23	75	82	42	53
Housing Units Owner Occupied	2,135	2,036	37	43	55	60	231	270	115	124
Housing Units Renter Occupied	547	646	11	10	11	14	153	113	53	36
Total	3,344	3,369	61	69	86	97	459	465	210	213

Source: U.S. Bureau of the Census – 2009-2013 American Community Survey, ESRI Business Analyst, River Valley Regional Commission staff

Table 9: Talbot County Recorded and Projected Number Housing Units: 1990-2013

	Talbot County: Types of Housing									
Category	1990	2000	2010	2013						
TOTAL Housing Units	2,645	2,871	3,344	3,369						
Single Units (detached)	1,754	1,620	2,342	2,087						
Single Units (attached)	23	31	45	11						
Double Units	79	42	58	69						
3 to 9 Units	20	28	138	71						
10 to 19 Units	11	15	20	22						
20 to 49 Units	0	28	36	39						
50 or more Units	0	0	0	0						
Mobile Home or Trailer	717	1,100	761	1,108						
All Other	41	7	11	12						

Source: U.S. Bureau of the Census – 2009-2013 American Community Survey, Georgia Factfinder, ESRI Business Analyst, River Valley Regional Commission staff

#### **Identified Needs and Opportunities**

#### Needs:

- Availability of affordable and adequate housing.
- Presence of dilapidated and abandoned structures; aesthetically challenged real estate.
- Balancing housing cost with housing quality.

#### Opportunities:

- Continued construction of additional, affordable, and adequate housing.
- Diversify housing mix from predominantly single-family, site built and manufactured housing units to quality multi-family and singlefamily attached (town house, condominiums).
- Create housing communities rather than housing developments, while retrofitting existing housing areas.
- Increase home ownership opportunities.
- Accessory units like garage apartments or mother-in-law units are allowed under existing regulations.



Example: Historically Appropriate Infill Housing



Example: Historically Appropriate Affordable Housing

#### **Economic Development**

Talbot County has a median household income of \$29,689 with 2,805 households and a population of 5,434 over the age of 18 (ESRI Business Analyst, 2015).

Talbot County had a 2014 unemployment rate of 7.9% according to Georgia Department of Labor statistics. This is slightly better than the 8.4% unemployment rate for surrounding counties, but worse than the state and national rates of 7.2% and 6.2% respectively. There are a total of 2,834 people in the labor force in Talbot County. Most work in the service sector (43.1%), followed by the government sector (21.2%), retail trade (7.8%), manufacturing (7.8%) and mining (7.6%) (ESRI Business Analyst Online).

What is particularly unique about Talbot County is how many people migrate out of the county daily to work. According to ESRI Business Analyst Online, the daily net out-migration from the county is 1,522 people. Only 16.6% of the labor force in Talbot County actually works in Talbot County. The vast majority, 81.1%, work outside the county. The remaining 2.3% work outside the state. This statistic has profound planning implications indicating that 1- transportation to employment centers is critical and 2- more needs to be done to work on attracting employers to the county.

The Comprehensive Economic Development Strategy (CEDS) for the River Valley region notes three projects for Talbot County to attract employment. These include a Technology and Workforce Development Center, a series of Infrastructure improvements to the existing Industrial Park, and the Development of the Fall Line Industrial Park, including site work and infrastructure improvements.

According to the Georgia Department of Labor, the top 10 employers in Talbot County are Cedar Cove, Inc.; Clifford Lee and Associates; ESP, Inc.; Harold Hugh Oliver; Junction City Mining, LLC; Junction City Quarry; RCI Services, LLC; RL Bishop and Associates, Inc; Talbot State Bank; The Peoples Bank of Talbotton.

**Table 10: Talbot County Workers** 

Workers Age 16+ by place of work	2009-2013 ACS Esti- mate	Percent
Total	2,346	100%
Worked in State and County of Residence	389	16.6%
Worked in State and Outside County of Residence	1,902	81.1%
Worked Outside State of Residence	55	2.3%

Source: ESRI Business Analyst 2015

Table 11: Workers by Employment Type

SIC Codes	Percentage of Workforce
Agriculture and Mining	7.6%
Construction	3.0%
Manufacturing	7.8%
Transportation	2.9%
Communication	0.0%
Utility	1.6%
Wholesale Trade	2.5%
Retail Trade	7.8%
Finance, Insurance, Real Estate	2.2%
Services	43.1%
Government	21.2%

Source: ESRI Business Analyst 2015

Table 12: Unemployment

Time Period	Labor Force	Employed	Unemployed	Unemployment Rate
March, 2015	2,835	2,612	223	7.9%
February, 2015	2,828	2,604	224	7.9%
January, 2015	2,860	2,615	245	8.6%
December, 2014	2,817	2,622	195	6.9%
November, 2014	2,825	2,629	196	6.9%
October, 2014	2,835	2,628	207	7.3%
September, 2014	2,831	2,618	213	7.5%
August, 2014	2,831	2,602	229	8.1%
July, 2014	2,867	2,614	253	8.8%
June, 2014	2,851	2,612	239	8.4%
May, 2014	2,835	2,608	227	8.0%
April, 2014	2,804	2,597	207	7.4%
March, 2014	2,832	2,612	220	7.8%

Source: Georgia Department of Labor

#### Retail Market Potential Analysis

The ESRI Retail Market Potential Analysis for Talbot County depicts various consumption patterns and buying trends of the population. Spending categories in this report include the purchase of apparel, automobiles, groceries, beverages, etc. Every categorical expenditure is ranked by a Market Potential Index (MPI) number which portrays the "relative likelihood of adults in the specified trade area to exhibit certain consumer behavior or purchasing pattern compared to the U.S." (ESRI Business Analyst Retail Market Potential, 2015). In this report. an MPI of 100 is considered the U.S. average. An index ranking below 100 indicates that Talbot County residents spend on average less on those items than other U.S. residents. An index ranking above 100 indicates the opposite; that Talbot County residents spend more on those items. With an MPI of 124, Talbot County residents spent more on regular cola in the last six months than the average U.S. resident. With an MPI of 130, Talbot County residents spent more on cigarettes at a convenience store in the last 30 days than the average U.S. resident. With an MPI of 59, fewer Talbot County residents spent money on home mortgages. With an MPI of 66, fewer Talbot County residents have a retirement savings plan than the average U.S. resident. For the full ESRI Retail Market Potential Analysis for Talbot County, see the Appendix.

#### Job Tax Credit Programs

Talbot County is a Tier 1 County in regards to the Job Tax Credit Program as determined by the Georgia Department of Community Affairs (See Appendix for Maps). The Job Tax Credit Program (O.C.G.A. § 48-7-40.1) provides additional benefits to specified census tracts or additionally designated areas which are considered to be less developed or have a higher rate of poverty.

The military zone designation was added in the 2004 Legislative Session through the passage of House Bill 984. This amendment provides for census tracts which are located adjacent to a military base and have pervasive poverty of at least a 15 percent poverty rate, as reflected in the most recent decennial census, to receive the highest benefit level allowed under the Job Tax Credit Program. It also provides for the credit to be available to any business of any nature, as long as all other program requirements are met. An amendment was made in the 2008 Legislative Session to provide for the job creation threshold to be reduced from 5 jobs to 2 jobs (www.dca.ga.gov/economic/DevelopmentTools/programs/militaryZones.asp). Two of Talbot's three census tracts were designated as Military Zones in 2012 making businesses in these geographic areas beneficiaries of the extended Job Tax Credit Program (See Appendix for Maps).

Labor Force, Employment and Unemployment Trends for Talbot County Labor Force Graph Not seasonally adjusted Labor Force, Employment and Unemployment data in Talbot County 3200 3100 3000 2900 2700 2006 2010 2014 2010 - Unemployment Rate (%) - Employment - Unemployment Source: GA Dept. of Labor, Workforce Information & Analysis, Local Area Unemployment Statistics Unit

Table 13: Talbot County Employment Trends

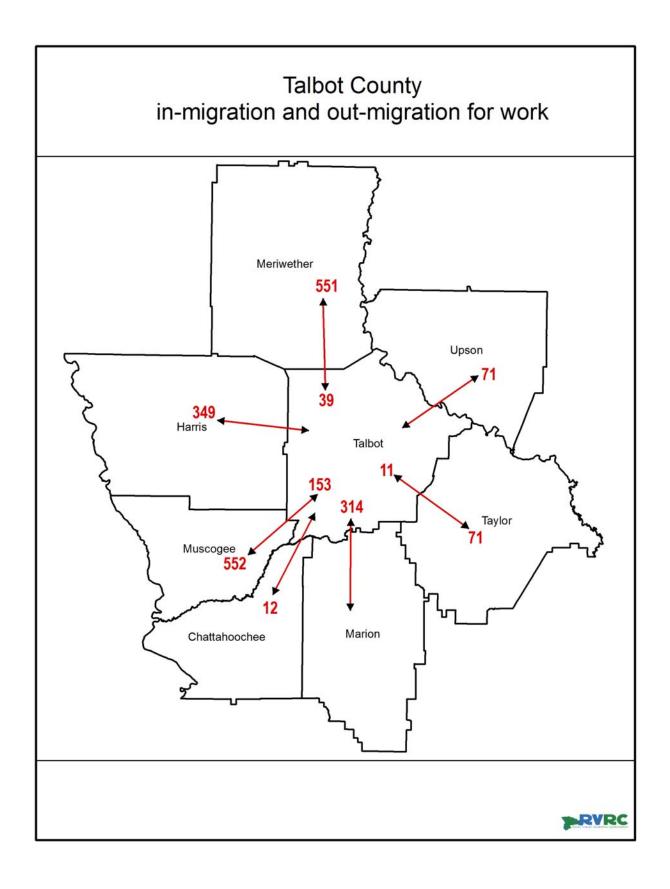
#### **Identified Needs and Opportunities**

#### Needs:

- Lack of local incentives to attract industry.
- Diversify job base.
- No citizen-education program to allow interested parties to learn about the economic development process.

#### Opportunities:

- Community Economic Development Programs use tools such as downtown revitalization and low interest rate loans to attract new businesses and rehabilitate existing buildings in the downtown area
- Adequate water facilities in Talbot County for commercial, industrial and residential growth.
- Increase of local job opportunities which will require less access to transportation.
- Implementation of a rural public transit system.
- Work with educational institutions' on job training and adult education programs.
- Continued development of local education system.



#### **Natural Resources**

Talbot County should expand appropriate infrastructures to meet development needs and minimize the effects on sensitive areas. The Natural and Cultural Resources of Talbot County are fundamental components in the development of the county and should be included in the planning process. Talbot County should develop educational programs to promote conservation and protection of important resources for all segments of society. The County and its municipalities should also strengthen and improve existing regulations regarding development in sensitive areas. Talbot County has water supply sources, water supply watersheds, groundwater recharge areas, wetlands, flood prone areas, steep slopes and cultural resources that need protection.

#### Water Resources Planning

Talbot County realizes the importance of their location in the Upper Flint River Watershed and understands the significant role current and future development plays in water quality. Talbot County participated in the regional water planning efforts of the Upper Flint River Water Planning Council as mandated by state law in 2008 "to manage water resources in a sustainable manner to support the state's economy, to protect public health and natural systems, and to enhance the quality of life for all citizens." (*Upper Flint Regional Water Plan*, September 2011) Talbot County continues to support the regional water planning process by maintaining an active presence on the regional water council and by making water policy issues a priority in government decisions.

#### Water Supply Watersheds

Talbot County has a small water supply watershed, covering less than 100 square miles, in the northwestern corner of the county. This watershed provides drinking water for both Talbot County and the City of Manchester in Meriwether County. Talbot County should adopt and enforce the water supply watershed protection criteria established by the Department of Natural Resources to include buffer, setback and impervious surface area coverage requirements (See Appendix for Maps).

#### Groundwater Recharge Areas

Talbot County has several areas which are considered to be Most Significant Groundwater Recharge Areas of Georgia. These areas are primarily located in the southern portion of the county; however, the City of Talbotton is built on a Most Significant Recharge area. The Talbotton groundwater recharge area is considered to be a low pollution susceptibility area. The recharge areas found in the southern portion of the county, on the other hand, are considered to be medium pollution susceptibility areas (See Appendix for Maps).

Talbot County and the Cities of Geneva, Junction City, and Talbotton should partner with one another to adopt and implement the environmental planning criteria developed by the Georgia Department of Natural Resources for the protection of groundwater recharge areas.

#### **Wetlands**

The National Wetlands Inventory conducted by U.S. Fish and Wildlife Services discovered wetlands scattered throughout Talbot County and its municipalities. However, none of the wetlands identified are considered to be significant. As a result, special protection measures for these wetlands are not needed at this time.

Talbot County realizes the importance of wetlands and the many benefits of their protection provides including: flood protection, water quality improvement, and recreation. The Georgia Environmental Protection Division has not required the municipalities within the county to adopt the Wetlands Protection Ordinance, and they have not done so (See Appendix for Maps).

#### Flood Plains

Flood plains are primarily found in the central section of the county and along the Flint River. Any development should be closely monitored in areas that are subject to flooding. All jurisdictions in Talbot County have been mapped for flood prone areas under the Federal Emergency Management Agency program. Only Talbot County and Woodland participate in the National Flood Insurance Program. Geneva, Junction City, and Talbotton have not been mapped nor do they participate in the National Flood Insurance Program. Flood plains are primarily found in the central section of the county and along the Flint River (See Appendix for Maps).



Sarracenia rubra: endangered flora in Talbot County



Shoal Spider Lilies along the banks of the Upper Flint River

#### Soil Types

Talbot County's geology is unique in that it lies along the Fall Line: a transition zone between the Piedmont Crystalline Rock and the Coastal Plain Sedimentation Rocks. As a result, soil classifications found in the northern part of the county are completely different in permeability and usage than those found in the southern part of the county.

The central section of Talbot County's soil configuration is Madison and Pacolet. This soil association is suitable for all types of farming activities and for the construction of residences and industry. Areas considered to be poor for the development of light industries are found in the northern section of the county, a small section in the northwest section of the county, bands of areas in the central east section of the county and areas in the southwest and northeast sections of the county (See Appendix for Maps).

#### Mineral Resources

Talbot County's location on the Fall Line also indicates a wide variety of rocks and minerals. Talbot County straddles two of Georgia's five physiographic provinces: the Piedmont Plateau and the Atlantic Coastal Plain. The Piedmont Plateau is composed of metamorphic and igneous crystalline rocks while the Atlantic Coastal Plain is underlain by sedimentary rocks including limestone, clays of various kinds, sand and gravel.



**Junction City Mining** 

#### Slopes

Characteristics of Talbot County's topography are broad valleys and steep rolling hills. Talbot County's land development is not affected by the terrain in the municipalities or in the county limits. Most of the slopes within the county are less than 20%. Areas with slopes over 20% are primarily located in the northern third of the county and a band in the southwestern corner of the county. Erosion and sedimentation control measures should be implemented on slopes that are suitable for development in order to minimize adverse impacts (See Appendix for Maps).

#### **Protected River Corridors**

The Flint River has been designated as a protected river corridor under the River Corridor Protection Act (O.C.G.A. 12-2-8). This river flows along the eastern boundary of the county. Land along the Flint River performs a variety of critical functions related to water resources: controlling floods, trapping sediments, filtering out toxins and excess nutrients, and supporting rich assortments of wildlife and plant species. Uncontrolled development along the Flint River Corridor could lead to contamination of the water, thus having an adverse impact on the fishing, recreation, and drinking quality of the water.

Talbot County will provide for the protection and preservation of the Flint River Corridor in order to protect the health, safety, and welfare of all its citizens.



Flint River

#### Prime Agricultural and Forest Land

Agricultural lands are primarily located in the northern section of the county. The prime farmland needs to be protected from encroachments. Although the farming sector is small, it does add to the local economy as well as the scenic quality of Talbot County.

The forested areas of Talbot County are both aesthetically and ecologically valuable in the provision of natural beauty, wildlife habitat, and the maintenance of water quality. The forestland provides a haven for wildlife. The hunting and fishing industries are increasingly important in the economic sector of the county. Talbot County should require that forestry activities be consistent with best management practices established by the Georgia Forestry Commission in order to ensure the scenic and environmental value of this large land area.

**Table 14: Talbot County Agricultural Trends** 

	Number of Farms	Total Acreage	Acres of Harvested Cropland	Percent Crops Harvested	Forestland Total Acreage	Acres of Harvested Timber
Talbot County	90	33,885	2,040	0	212,100	34,300
River Valley Region	4,588	1,002,225	420,520	1	2,360,200	509,800
Georgia	42,257	9,620,836	3,609,788	-	24,164,200	4,731,300

Source: Georgia County Guide (data is from 2012)

#### Plant and Animal Habitats

Talbot County has many areas that support rare or endangered plants and animals. According to the Georgia Department of Natural Resources, there are several known endangered or threatened plant and animal species in Talbot County. State and federally designated endangered plant and animal species are listed in the following tables.



Red Cockaded Woodpecker: Endangered species with habitat in Talbot County

Table??: Talbot County Endangered Species

Table?'?: Talbot County Endangered Species				
Animal Occurrences				
Scientific Name	Common Name			
Crotalus adamanteus	Eastern Diamond-backed Rattlesnake	reptile		
Cyprinella callitaenia	Bluestripe Shiner	fish		
Desmognathus aeneus	Seepage Salamander	amphibian		
Elimia boykiniana	Flaxen Elimia	mollusk		
Elimia curvicostata	Graphite Elimia	mollusk		
Elliptio arctata	Delicate Spike	mollusk		
Elliptoideus sloatianus	Purple Bankclimber	mollusk		
Etheostoma parvipinne	Goldstripe Darter	fish		
Eumeces anthracinus pluvialis	Southern Coal Skink	reptile		
Eurycea chamberlaini	Chamberlain's Dwarf Salamander	amphibian		
Gopherus polyphemus	Gopher Tortoise	reptile		
Graptemys barbouri	Barbour's Map Turtle	reptile		
Haliaeetus leucocephalus	Bald Eagle	bird		
Heterodon simus	Southern Hognose Snake	reptile		
Lithobates capito	Gopher Frog	amphibian		
Lythrurus atrapiculus	Blacktip Shiner	fish		
Micropterus cataractae	Shoal Bass	fish		
Micrurus fulvius fulvius	Eastern Coral Snake	reptile		
Moxostoma lachneri	Greater Jumprock	fish		
Moxostoma sp. 1	Apalachicola Redhorse	fish		
Myotis austroriparius	Southeastern Myotis	mammal		
Necturus beyeri complex	Gulf Coast Waterdog	amphibian		
Notropis hypsilepis	Highscale Shiner	fish		
Percina crypta	Halloween Darter	fish		
Picoides borealis	Red-cockaded Woodpecker	bird		
Pituophis melanoleucus mugitus	Florida Pine Snake	reptile		
Plethodon websteri	Webster's Salamander	amphibian		
Procambarus acutissimus	Sharpnose Crayfish	crustacean		
Procambarus versutus	Sly Crayfish	crustacean		
Pteronotropis euryzonus	Broadstripe Shiner	fish		
Quadrula infucata	Sculptured Pigtoe	mollusk		
Villosa villosa	Downy Rainbow	mollusk		

Source: NatureServe Explorer

Table??: Talbot County Endangered Species

Plant Occurrences			
Scientific Name	Common Name		
Asclepias rubra	Red Milkweed		
Chamaecyparis thyoides	Atlantic White-cedar		
Croomia pauciflora	Croomia		
Helenium brevifolium	Bog Sneezeweed		
Hymenocallis coronaria	Shoals Spiderlily		
Listera australis	Southern Twayblade		
Magnolia pyramidata	Pyramid Magnolia		
Myriophyllum laxum	Lax Water-milfoil		
Nestronia umbellula	Indian Olive		
Panax quinquefolius	American Ginseng		
Pityopsis pinifolia	Sandhill Golden-aster		
Sarracenia rubra	Sweet Pitcherplant		
Silene polypetala	Fringed Campion		
Smilax leptanthera	Catbrier		
Stylisma pickeringii var. pickeringii	Pickering's Morning-glory		
Tradescantia roseolens	Rosy Spiderwort		
Triadenum tubulosum	Broadleaf Marsh St. Johnswort		
Trillium reliquum	Relict Trillium		

Source: NatureServe Explorer



Asclepias rubra: endangered flora in Talbot County.



Magnolia pyramidata: endangered flora in Talbot County.

#### Major Park, Recreation and Conservation Areas

Talbot County has many recreational resources as a result of its location along the Pine Mountain Ridge and the Flint River. There are three Wildlife Management Areas (WMA's) and many scenic sites and viewsheds (See Appendix for Maps).

#### Wildlife Management Areas

The Big Lazer Creek WMA/PFA is located at the point the Big Lazer flows into the Flint River. The park totals 5,864 acres, with a 250-acre fishing lake on Gum Creek. The area is known for its deer, turkey, and small game populations as well as an abundance of bream, crappie and bass. Also located at the Big Lazer WMA are a 100-meter rifle and pistol ranges, and four primitive camping areas.

Sprewell Bluff Outdoor Recreation Area and WMA is a 1,372 acre park located along the Flint River. It offers a number of amenities including a boat ramp, picnic area and three mile hiking trail. Recreational access extends to hunting and fishing. Shoal bass and cat-fish are abundant.

The Chattahoochee Fall Line Wildlife Management Area opened in 2014. The 10,800 acre tract extends from southern Talbot County into northern Marion County. This WMA offers opportunities for hiking, camping and birdwatching. It will also serve as a demonstration site for longleaf pine ecosystem restoration providing habitat for both game and non-game species of wildlife and endangered species like the red-cockaded woodpecker and the gopher tortoise.

#### Scenic Sites and Viewsheds

The natural resources available in Talbot County, combined with its rural character, result in many scenic sites and viewsheds. In addition, the numerous creeks and streams that traverse the county create hills and valleys, providing beautiful views for the visitors and residents of the county to enjoy.

There are many highways and roads in Talbot County that are considered scenic resources. Northern Talbot is an area characterized by rolling farmland, historic farmhouses, and barns scattered throughout the area. Roadways such as Pleasant Valley, Chalybeate Springs, Bonnie Hawkins, Oak Mountain Ridge, Po Biddy, Ellison Pound, and Hwy 208 showcase the pleasant pastoral scenery offered in the county. South of the Fall Line, Juniper Pond Road also has a tranquil landscape.



Big Lazar WMA in Talbot County.



Sprewell Bluff Outdoor Recreation Area.

#### **Identified Needs and Opportunities**

#### Needs:

- Management planning for significant community resources is needed.
- There is no on-going and active education about resource conservation and protection for the public, local elected officials, developers, economic developers, etc.
- Make development entities aware of community resources.
- Make sure the public has adequate access to regulatory guidelines concerning natural resources.
- The community has one potentially contaminated brownfield/greyfield properties.
- There are potential water pollution problems.
- There are erosion, sedimentation, and stormwater runoff problems.
- No plan to protect designated farm land (Talbot County).
- Consider developing a conservation Subdivision ordinance or cluster development ordinance for use in the county and municipalities.

#### Opportunities:

- Actively educate the public, local elected officials, developers, and economic developers about resource conservation and protection.
- Improve, enhance, and promote Talbot County's natural resources.
- Guide new development away from important resources to conserve resources and minimize waste.
- Strengthen and enforce resource protection regulations.
- Set aside environmentally sensitive areas of the community, such as stream banks, floodplains, or steep hillsides from development.
- Continue to enforce best management practices as part of the development process.
- Adopt appropriate site design guidelines for developing on sensitive areas (e.g. steep slopes, wetlands).
- Develop a local bike/pedestrian plan to compliment the Regional Bike Plan. Link local trail systems with state designated bike routes and existing trails in neighboring communities.
- Develop programs that encourage brownfield/greyfield redevelopment.
- Adopt and enforce a tree preservation/planting ordinance and tree replanting.
- No organized tree planting campaign in public areas that make walking more comfortable in summer.



Desmognathus aeneus: Endangered species in Talbot County.



Tradescantia roseolens: Endangered species (Photo courtesy of Mark Hutchinson)

#### **Cultural Resources**

In 2004-05 a comprehensive survey of Talbot County historic resources was completed. That survey identified 581 resources fifty years old or older in the county. From that survey, over 50% were identified as being individually eligible for the National Register of Historic Places. The 2004-05 Survey also identified 10 areas with large concentrations of historic resources that would be eligible for the National Register of Historic Places as districts: Geneva, Junction City, Woodland, Ypsilanti, Po Biddy, Prattsburg, O'Neal, Flint Hill, and Box Springs.

As of January 2005, there are ten individual historic properties and one historic district listed in the National Register of Historic Places in Talbot County.

Eight of the Listed National Register Properties are residential resources: the Frederick A. Bailey, House, the Newton P. Carreker House, the Lockhart--Cosby Plantation, the John Frank Mathews Plantation, the David Shelton House, the George W.B. Towns House, Weeks-Kimbrough House, and The Elms. The LeVert Historic District also contains residential resources.

Proposed Eligible National Register Historic Districts in the Cities of Geneva, Junction City, and Woodland would contain residential resources. Prattsburg, Po Biddy, O'Neal, Flint Hill, Box Springs and Ypsilanti are unincorporated communities with concentrations of residential and agricultural resources.

Talbot County understands the significance of cultural resources and place high importance on conservation of the area's history, tradition, and culture through preservation. The county and the cities of Geneva, Junction City, Talbotton, and Woodland make the conservation of the area's history, tradition, and culture through preservation a priority. They also know the benefits of preservation are far-reaching, and can lead to increased heritage tourism, growth in small businesses because of available locations, and a sense of community and tradition.



Antebellum Plantation Home in Talbotton



Zion Episcopal Church



Ford Building, Chamber of Commerce
Office

While governmental support is present, the level of community support is low. An organization is needed to sponsor National Register listings; to oversee the application for survey funds; to maintain an inventory of local historic resources and attempt to preserve endangered resources. Also, steps need to be taken to steer development away from cultural resources within Talbot County and its cities.

#### Identified Needs and Opportunities

#### Needs:

- Management planning for significant community resources is needed.
- There is no on-going and active education about resource conservation and protection for the public, local elected officials, developers, economic developers, etc.
- Make development entities aware of community resources.
- Make sure the public has adequate access to regulatory guidelines concerning cultural resources.
- Historic resource conditions are endangered and/or declining.
- No Historic Preservation Commission or Historic Preservation Ordinance.

#### **Opportunities:**

- Actively educate the public, local elected officials, developers, and economic developers about resource conservation and protection.
- Improve, enhance, and promote Talbot County's cultural resources.
- Guide new development away from important resources to conserve resources and minimize waste.
- Strengthen and enforce resource protection regulations.
- Continue to enforce best management practices as part of the development process.

#### **Intergovernmental Coordination**

Coordination between jurisdictions provides local governments an opportunity to inventory existing communication mechanisms and processes that have profound impacts on the success of implementing local government's goals and objectives.

Opportunities exist between neighboring jurisdictions such as Harris County, Marion County, Chattahoochee County, Muscogee County, Taylor County and Fort Benning. In order to reduce issues and take advantage of the potential opportunities, Talbot County should maintain open communication and dialogue with all neighboring jurisdictions.

Furthermore, Talbot County should strongly consider the impact of regional environmental conservation issues related to the longleaf pine ecosystem and endangered habitats of the gopher tortoise and red cockaded woodpecker. Partnering with neighboring jurisdictions to ensure conservation of natural resources can spur growth in the outdoor recreation industry and be a powerful economic engine for local communities.

The County should also encourage the sharing of resources among local governments. This will foster fiscal responsibility and ensure proper execution of needed improvements.

County officials must be actively involved in regional planning activities with the River Valley Regional Commission and other regional organizations and entities. Confirming that all elected officials, government staff, authority members and other appointed officials are certified by the appropriate agencies according to state law will mean that local people have access to the latest information, tools and best management practices that benefit the community.

Lastly, the Service Delivery Strategy, Pre-Disaster Mitigation Plan and Comprehensive Plan should be updated regularly. The SDS update will be completed in conjunction with this update of the Comprehensive Plan. The current Pre-Disaster Mitigation Plan is also underway with an estimated completion date of October 2015.

### **Identified Needs and Opportunities**

#### Needs:

- Important to keep line of communication open with Harris, Marion, Chattahoochee, Muscogee, and Taylor Counties.
- Coordinate closely with neighboring counties and cities in meeting the State and Federal storm water management requirements.
- Actively participate in regional planning efforts.

#### **Opportunities:**

- With projected growth for area counties and cities; an opportunity exists for communities to develop stronger working relationships and to share resources when necessary.
- The Service Delivery Strategy will need to be updated as part of the Comprehensive Plan full update process.



River Valley Regional Council Meeting

### **Existing Land Use**

The proper mix of land uses ensures that a community is both viable and sustainable. It is a daunting task to limit new development in order to maintain a certain type of lifestyle. No one really wishes to limit growth at the expense of potential income. At the same time, no one desires to have a scene of the old west boomtowns, based solely on the production of certain products and wealth, without regard for tomorrow. Many difficult decisions must be made about how a community desires to encourage and improve the economic environment while creating a safe, healthy living environment for the citizens.

Often times, the balance between the residents and business community are at odds. The community decision makers are asked to weigh the past, present, and future desires and demands when making choices about the uses of the land within a jurisdiction, neighborhood, or even a parcel.

The following section includes the results of how the decision makers of Talbot County would like to see their communities use the land. The information reflects zoning decisions, ordinances, and public input.

### **Existing Development Patterns**

An analysis of existing development patterns provides an understanding of how land is used at a specific point in time. An existing land use map is the first step in gaining an understanding of not only what land uses exist and where they are but how they interact. The purpose of this section is to map and review existing land use in Talbot, look at areas in need of attention, areas in need of protection, and areas with development opportunities.



Much of Talbot County is planted in timber

Table 15: Talbot County Existing Land Use Definitions		
Existing Land Use	Definition	
Residential	The predominant use of land within the residential category is for single-family dwelling units organized into general categories of net densities.	
Multi-Family Residential	The predominant use of land within the residential category is for duplex and multi-family dwelling units organized into general categories of net densities.	
Agriculture/ Forestry	This category is for land dedicated to farming (fields, lots, pastures, farmsteads, specialty farms, livestock production, etc.), agriculture, commercial timber or pulpwood harvesting.	
Commercial	This category is for land dedicated to non-industrial business uses, including retail sales, office, service and entertainment facilities, organized into general categories of intensities. Commercial uses may be located as a single use in one building or grouped together in a shopping center or office building. Communities may elect to separate office uses from other commercial uses, such as retail, service or entertainment facilities.	
Industrial	This category is for land dedicated to manufacturing facilities, processing plants, factories, warehousing and wholesale trade facilities or other similar uses. This category includes landfills.	
Mining	This category is for land dedicated to mining or mineral (solids, liquids, and gases) extraction activities or other similar uses.	
Parks/ Recreation/ Conservation	This category is for land dedicated to active or passive recreational uses. These areas may be either publicly or privately owned and may include playgrounds, public parks, nature preserves, wildlife management areas, national forests, golf courses, recreation centers, land in a land trust or similar uses.	
Public/ Institutional	Community facilities excluding utilities. This category includes certain state, federal or local government uses and institutional land uses. Examples include government building complexes, police and fire stations, libraries, prisons, post offices, schools, military installations, colleges, churches, cemeteries, hospitals, etc.	
Transportation/ Communication/ Utilities	This category includes such uses as major transportation routes, public transit stations power generation plants, railroad facilities, radio towers, cell towers, telephone switching stations, airports, port facilities or other similar uses.	
Undeveloped/ Vacant	This category is for lots or tracts of land that are served by typical urban public services (water, sewer, etc.) cut have not been developed for a specific use or were developed for a specific use that has been abandoned.	

Comprehensive Plan 34 Talbot County

**Table 16: Existing Land Use Table Talbot County** 

Talbot County, Georgia	Acreage
Agriculture/Forestry	214839.10
Commercial	116.30
Public/Institutional	113.07
Industrial	7.50
Residential	7026.26
Multi-Family Residential	6.35
Transportation/ Communication/Utilities	447.38
Parks/Recreation/ Conservation	13202.21
Undeveloped/Vacant	2488.30
Total	238,246.47

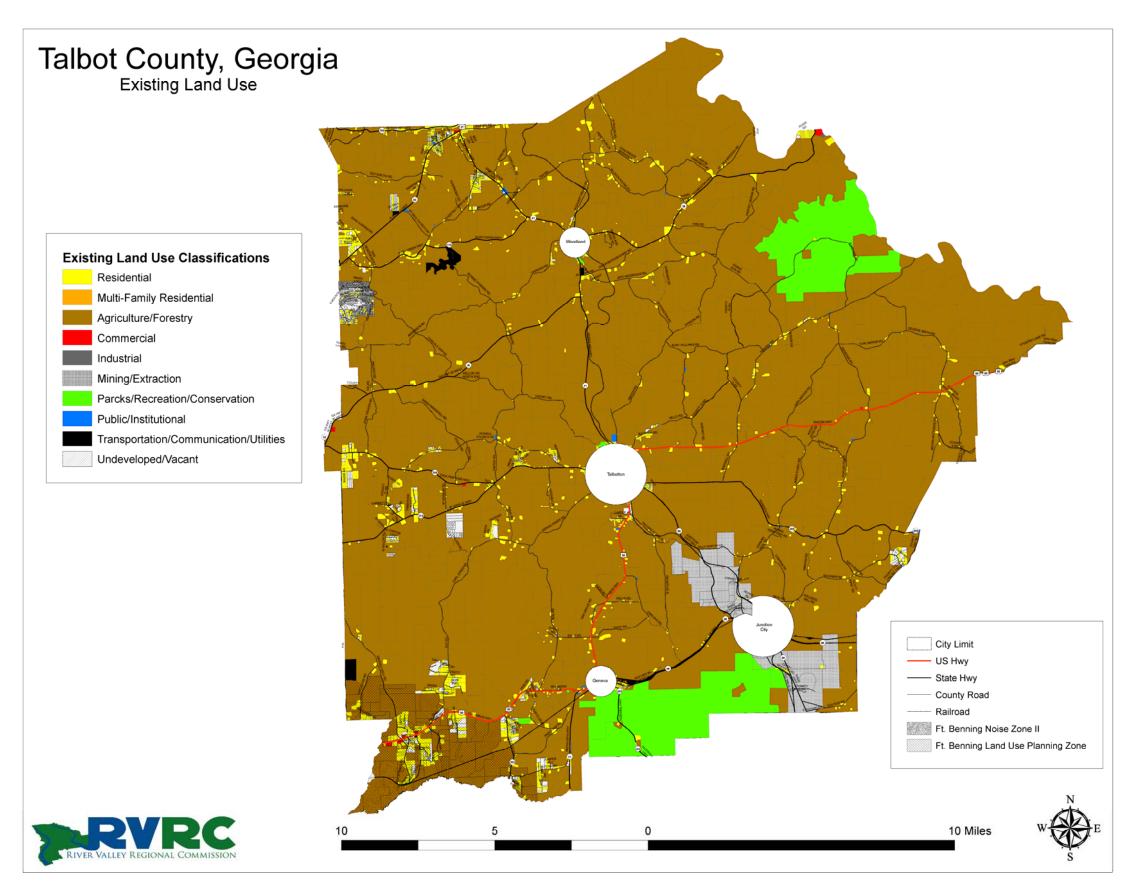
### **Identified Needs and Opportunities**

#### Needs:

- No ordinance to regulate aesthetics of development in highly visible areas.
- Excessive number of dilapidated structures both site built and mobile homes
- Determine if any brownfields exist and connect developers to the federal and state incentives for cleaning up brownfield sites.
- Aid to deteriorating areas in an effort to create opportunities for reinvestment and redevelopment in deteriorating areas.
- Land use mix is heavily favored towards agricultural use and residential use. There is a need to diversify land use base.
- Identify and promote infill development opportunities.

#### Opportunities:

- Reserve land for industrial and commercial growth. Include adequate space for the growth of employment-related uses, within the Future Land Use Plan/ Development Maps.
- Work with developers, land owners, and conservation groups to preserve open space around the county and in the cities.
- Encourage traditional neighborhood development. Traditional neighborhoods should be required when developing adjacent to or within a historic district.
- Develop a guidebook that illustrates the type of new development we want in our community.
- Protect natural resources within developments. Promote the use of the conservation/ cluster subdivision development. Adopt a stream buffer ordinance and create an incentive to create greenway connections. Consider adopting a Slope Protection Ordinance.



#### **Future Land Use**

An analysis of probable future development patterns is based on an understanding of how local officials and citizens want land used. The first step in this process is the development of a future land use map. Such a map allows analysis of existing and potential resources, current and possible land uses and where and how they may interact. Due to the decrease in population, there should be only limited pressure placed on Talbot County's infrastructure and public facilities caused by future development. Talbot County has the community facilities and infrastructure capacity to handle future needs.

This section will map and review proposed land use in Talbot County, look at areas in need of attention, areas in need of protection, and areas with development opportunities.

### **Areas Requiring Special Attention**

#### Significant Natural Resources

The natural environment places certain opportunities and constraints on the way land is used. Soil conditions, slopes, flood frequency and wetlands all affect where development can safely and feasibly occur. Talbot County contains several significant environmental features including floodplains, groundwater recharge areas and a protected river corridor.

The most significant environmental features in Talbot County are related to and result from the Flint River. Designated as a protected river corridor under the River Corridor Protection Act (O.C.G.A. 12-2-8), this river flows along the eastern boundary of the county. Land along the Flint River performs a variety of critical functions related to water resources: controlling floods, trapping sediments, filtering out toxins and excess nutrients, and supporting rich assortments of wildlife and plant species. Uncontrolled development along the Flint River Corridor could lead to contamination of the water, thus having an adverse impact on the fishing, recreation, and drinking quality of the water. Talbot County will provide for the protection and preservation of the Flint River Corridor in order to protect the health, safety, and welfare of all its citizens.

Talbot County has several areas which are considered to be Most Significant Groundwater Recharge Areas of Georgia. These areas are primarily located in the southern portion of the county; however, the City of Talbotton is built on a Most Significant Recharge area. The Talbotton groundwater recharge area is considered to be a low pollution susceptibility area. The recharge areas found in the southern portion of the county, on the other hand, are considered to be medium pollution susceptibility areas. Talbot County and the Cities of Geneva, Junction City, and Talbotton should partner with one another to adopt and implement the environmental planning criteria developed by the Georgia Department of Natural Resources for the protection of groundwater recharge areas.

Soil types within Talbot County and its cities are mostly comprised of Madison, Vaucluse, and Norfolk soil associations are were generally considered adequate for development.

#### Significant Cultural Resources

There are many cultural resources in Talbot County. These resources add to the quality of life for all Talbot County residents. The county library in Talbotton provides the citizens of Talbot County with an accessible, modern facility, thus furthering the educational benefits of the facility. Talbot County residents also enjoy many of the cultural resources and experiences avail-

Table 17: Talbot County Future Land Use Definitions		
Future Land Use	Definition	
Residential	This category is established to preserve land areas for single dwelling unit structures and to promote residential areas with low densities. These areas are intended to be geographically defined and protected from the encroachment of uses not performing a function necessary to a residential environment. Certain nonresidential uses which are more compatible with residential uses may be permitted on review by the planning commission. Public water is required.	
Multi-Family Residential	The predominant use of land within the residential category is for duplex and multi-family dwelling units organized into general categories of net densities.	
Agriculture/ Forestry	The agricultural/forestry category is established to maintain those areas with land characteristics, such as soil moisture, temperature and content suitable for farming, forestry operations and other agricultural uses from encroachment by untimely and unplanned residential, commercial or industrial development; to permit the continuation of agricultural uses in areas where development is anticipated, but where the present application of zoning controls for future, more intensive uses would be unreasonable and premature; to prevent the subdivision of land for residential development that requires public services such as paved roads, water and sanitary sewer; and to preserve the rural, open space character of certain areas. Certain agricultural uses are referred to as a conditional use and are subject to approval by the planning commission.	
Commercial	The commercial category is established to provide suitable areas for a broad range of retail, wholesale and service uses. General compatibility with abutting different uses is required, this may be achieved through buffering, screening and/or development plan review. Development in these districts should be located on major thoroughfares, arterial streets or collector streets and the associated street network. The location and development of these commercial activities shall be encouraged so as to minimize traffic hazards and interference with adjacent uses.	
Industrial	The industrial category is established to provide areas for the development of industrial and assembly plants and their related activities. It is also the intent of this district that noise, odor, dust and glare associated with uses permitted in this district be confined as much as possible. It is also the intent of this district that traffic generated by uses permitted including raw materials, finished products and employees, be minimal but that transportation facilities and routes be easily accessible. Development in these districts should be served by sanitary sewer or have provision for on-site disposal.	
Mining	This category is for land dedicated to mining or mineral (solids, liquids, and gases) extraction activities or other similar uses.	
Parks/ Recreation/ Conservation	This category is for land dedicated to active or passive recreational uses. These areas may be either publicly or privately owned and may include playgrounds, public parks, nature preserves, wildlife management areas, national forests, golf courses, recreation centers, land in a land trust or similar uses.	
Public/Institutional	Community facilities excluding utilities. This category includes certain state, federal or local government uses and institutional land uses. Examples include government building complexes, police and fire stations, libraries, prisons, post offices, schools, military installations, colleges, churches, cemeteries, hospitals, etc.	
Transportation/ Com- munication/ Utilities	This category includes such uses as major transportation routes, public transit stations power generation plants, railroad facilities, radio towers, cell towers, telephone switching stations, airports, port facilities or other similar uses.	

Comprehensive Plan 38 Talbot County

able in surrounding jurisdictions, such as the City of Columbus, Meriwether County, Harris County and Taylor County without the added tax burden. These resources should be supported by the local government whenever possible.

Talbot County is also rich in historic resources, which add to the cultural richness of the county. A survey completed in 2005 identified 581 resources fifty years old or older in the county. From that survey, over 50% were identified as being individually eligible for the National Register of Historic Places. The 2004-05 Survey also identified 10 areas with large concentrations of historic resources that would be eligible for the National Register of Historic Places as districts: Geneva, Junction City, Woodland, Ypsilanti, Po Biddy, Prattsburg, O'Neal, Flint Hill, and Box Springs.

Talbot County understands the significance of cultural resources and place high importance on conserving the area's history, tradition, and culture through preservation. All jurisdictions in Talbot County make the conservation of the area's history, tradition, and culture through preservation a priority. They also recognize the benefits of preservation are far-reaching, and can lead to increased heritage tourism, growth in small businesses because of available locations, and a sense of community and tradition.

### Areas Where Development is Likely to Occur or Areas Where Development May Outpace Availability of Facilities and Services

Talbot County and its Cities have been losing population over the last thirty years. Thus, growth pressures are currently minimal. Growth in Talbot County is most likely to occur in the municipalities and on the fringes of the municipalities with access to water and direct access to state routes.

Areas of anticipated development include Box Springs, which is located between the Muscogee County line and the City of Geneva; Flint Hill, which is located in the northwestern corner of Talbot County along State Route 85; and the area along State Route 315 between the Harris County line and the intersection of State Route 208. In addition to direct access to state highways, these areas have Talbot County water available and are adjacent to growing jurisdictions. These locations are ideal for families and individuals seeking lower land and housing prices that still have access to employment opportunities within a short commute to Muscogee, Harris and Troup Counties. All these areas are experiencing modest development. However, it is not believed that the development will outpace the availability of Talbot County community facilities (See Appendix for Maps).

### Areas with Significant In-fill Development Opportunities

These areas are portions of the county that are likely to experience infill development in the coming years. Within the municipalities, infill development will be concentrated in the existing downtowns. This development will be in the form of new businesses and additional retail development. Prominent intersections also provide prime areas in which vacant lots could be developed into new businesses. Infill development in established neighborhoods is also very likely. Building homes on vacant lots within existing neighborhoods will increase the density of the area, saving the cities the cost of expanding and maintaining infrastructure often associated with new neighborhood developments (See Appendix for Maps).

### Brownfields

In general terms, brownfields are abandoned or underused industrial or commercial properties where redevelopment is complicated by actual or perceived environmental contamination. There is no requirement on size, location, age or past use for brownfields. Some examples of brownfields include abandoned gas stations and unused former manufacturing plant.

Some issues involving brownfields are the potential to cause harm to the population and the environment, reduction in employment opportunities and tax revenue, increase illegal dumping and graphite and reduction in the property value for the surrounding area. Redeveloping brownfields can restore property to productive use, increase property values, improve public health and the environment, and utilize existing public infrastructure, and increase job opportunities and local tax revenues.



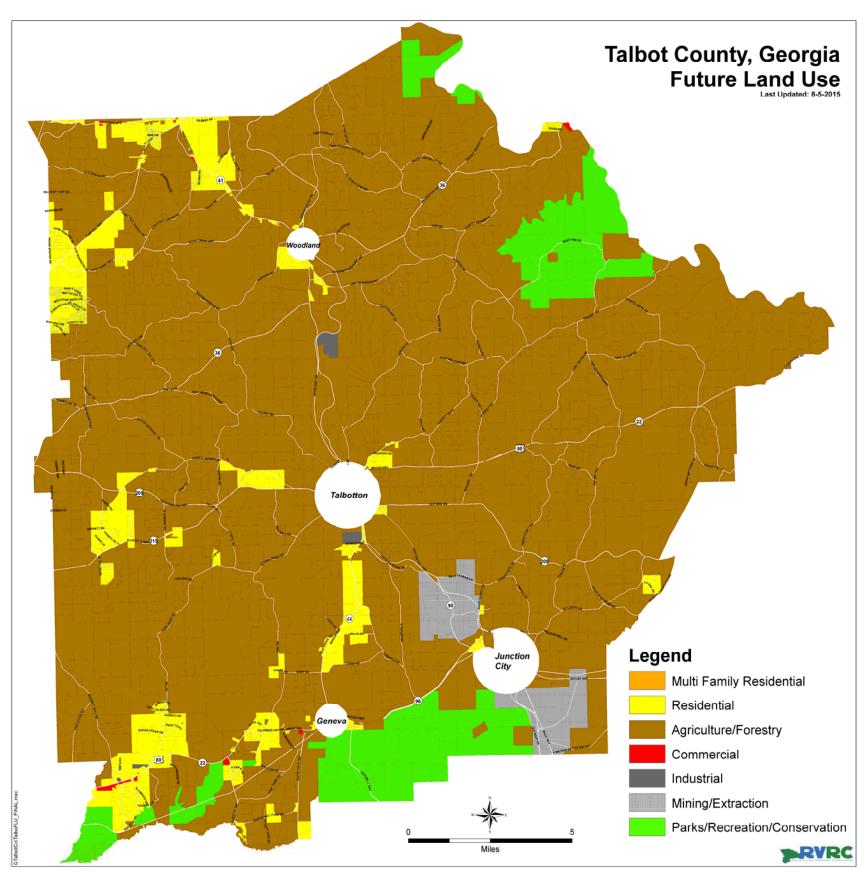
Example of a Brownfield

### Areas of Disinvestment

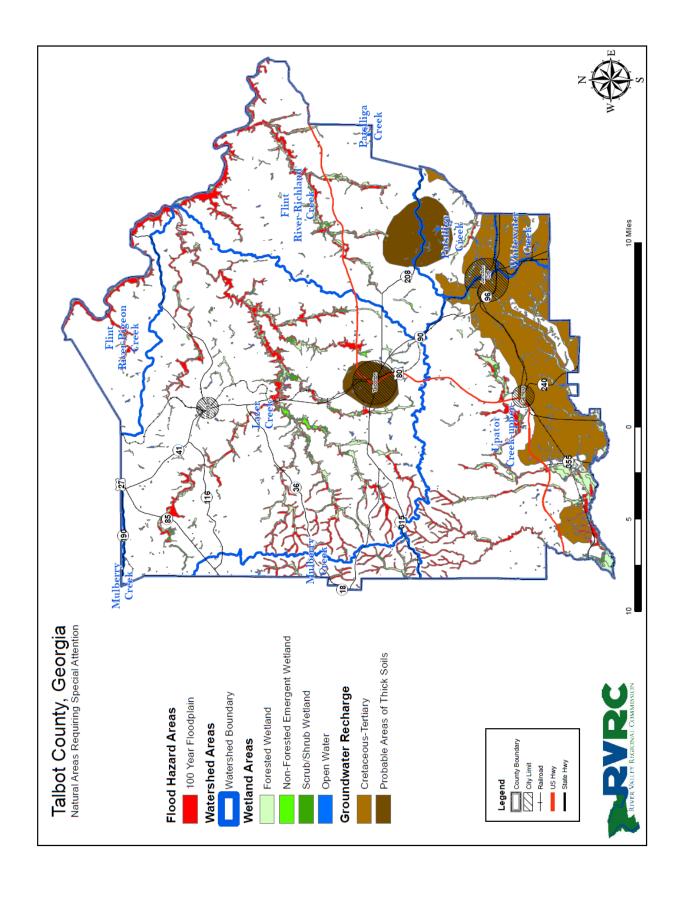
All communities have areas of disinvestment or areas in need of improvement and Talbot County is no different. As these areas grow and develop, market forces will usually lead to improvements within them. However, in some cases, a public/private partnership will be needed to facilitate the necessary improvements. Within the county there are several areas that could benefit from growth. These residential areas are characterized by manufactured or stick built homes that are in great need of rehabilitation. Overgrown vegetation and poor maintenance of the street and drainage conditions often exacerbate the perception of blight.

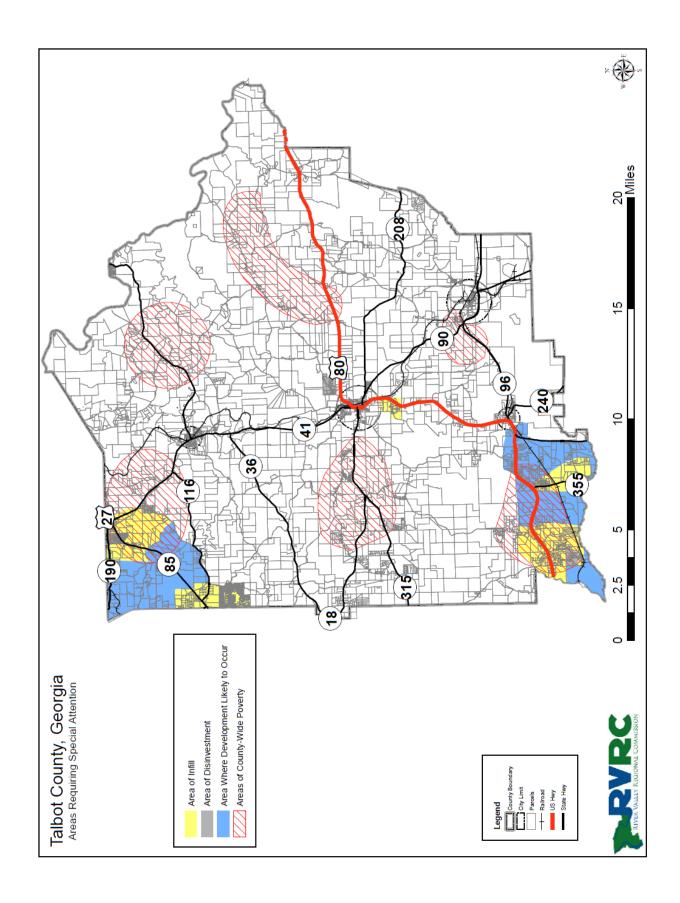
One area, located in the southwestern portion of the county, is within very close proximity of the Muscogee County line. This proximity could be beneficial in allowing this portion of the county to attract new residents looking for more affordable land and home prices coupled with a shorter commute. The second area, located just outside of Talbotton could also benefit from the growth that could occur in the county's seat. The final area, located in Flint Hill, is currently undergoing several redevelopment efforts including street and drainage improvements, as well as housing rehabilitation. Talbot County should aim to capitalize on the potential increase in population to engage the public in redevelopment efforts that would benefit the community as a whole (See Appendix for Maps).

In addition to physical areas of disinvestment, the county as a whole, along with the municipalities suffer from poverty levels all above the national average, some significantly so, as indicated by figures taken from the 2010 Census. According to the U.S. Census Bureau's American Factfinder, 21.8% of Talbot County's residents are living below the poverty level, compared to the state's average of 18.2%. By reinvesting in communities and creating a better quality of life through jobs, educational opportunities and recreational options these numbers can be reduced, and help promote the long term development of Talbot County.



Comprehensive Plan 41 Talbot County





## **Community Needs and Opportunities**

### **Quality Community Objectives**

Talbot County has reviewed the Georgia Department of Community Affairs' Quality Community Objectives. These objectives were adopted to guide this Comprehensive Plan Update and the future growth, development and redevelopment of Talbot County. These objectives will assist community leaders in making local government decisions that affect the county's future land use patterns, environmental and historical resources, and economic development. These objectives will provide the framework needed in order to make well-informed decisions.

### **Economic Prosperity**

Encourage development or expansion of businesses and industries that are suitable for the community. Factors to consider when determining suitability include job skills required; long-term sustainability; linkages to other economic activities in the region; impact on the resources of the area; or prospects for creating job opportunities that meet the needs of a diverse local workforce.

### Resource Management

Promote the efficient use of natural resources and identify and protect environmentally sensitive areas of the community. This may be achieved by promoting energy efficiency and renewable energy generation; encouraging green building construction and renovation; utilizing appropriate waste management techniques; fostering water conservation and reuse; or setting environmentally sensitive areas aside as green space or conservation reserves.

### **Efficient Land Use**

Maximize the use of existing infrastructure and minimize the costly conversion of undeveloped land at the periphery of the community. This may be achieved by encouraging development or redevelopment of sites closer to the traditional core of the community; designing new development to minimize the amount of land con-sumed; carefully planning expansion of public infrastructure; or maintaining open space in agricultural, forestry, or conservation uses.

### **Local Preparedness**

Identify and put in place the prerequisites for the type of future the community seeks to achieve. These prerequisites might include infrastructure (roads, water, sewer) to support or direct new growth; ordinances and regulations to manage growth as desired; leadership and staff capable of responding to opportunities and managing new challenges; or undertaking an all-hazards approach to disaster preparedness and response.

Comprehensive Plan 44 Talbot County

### Sense of Place

Protect and enhance the community's unique qualities. This may be achieved by maintaining the downtown as focal point of the community; fostering compact, walkable, mixed-use development; protecting and revitalizing historic areas of the community; encouraging new development that is compatible with the traditional features of the community; or protecting scenic and natural features that are important to defining the community's character.

### **Regional Cooperation**

Cooperate with neighboring jurisdictions to address shared needs. This may be achieved by actively participating in regional organizations; identifying joint projects that will result in greater efficiency and less cost to the taxpayer; or developing collaborative solutions for regional issues such as protection of shared natural resources, development of the transportation network, or creation of a tourism plan.

### **Housing Options**

Promote an adequate range of safe, affordable, inclusive, and resource efficient housing in the community. This may be achieved by encouraging development of a variety of housing types, sizes, costs, and densities in each neighborhood; instituting programs to provide housing for residents of all socio-economic backgrounds; or coordinating with local economic development programs to ensure availability of adequate workforce housing in the community.

### **Transportation Options**

Address the transportation needs, challenges and opportunities of all community residents. This may be achieved by fostering alternatives to transportation by automobile, including walking, cycling, and transit; employing traffic calming measures throughout the community; requiring adequate connectivity between adjoining developments; or coordinating transportation and land use decision-making within the community.

### **Educational Opportunities**

Make educational and training opportunities readily available to enable all community residents to improve their job skills, adapt to technological advances, or pursue life ambitions. This can be achieved by expanding and improving local educational institutions or programs; providing access to other institutions in the region; or coordinating with local economic development programs to ensure an adequately trained and skilled workforce.

### Community Health

Ensure that all community residents, regardless of age, ability, or income, have access to critical goods and services, safe and clean neighborhoods, and good work opportunities. This may be achieved by providing services to support the basic needs of disadvantaged residents; instituting programs to foster better health and fitness; or providing all residents the opportunity to improve their circumstances in life and to fully participate in the community.

### **Community Vision and Policies**

### **Talbot County Vision Statement**

The vision for Talbot County is to promote a balanced economy combining the agricultural community with compatible industrial development while providing a quality living environment for its residents. The Talbot County Board of Commissioners will ensure a fiscally sound government that is responsive to the needs of its residents and businesses while maintaining tax rates at a responsible level. This vision will be supported by the following planning goals:

- Maintain the desired rural character of Talbot County through open space preservation
  while providing sufficient designated growth areas to accommodate expected demand
  for business and residential growth.
- Seek sufficient and desirable growth by attracting businesses that will balance employment needs with retail and service offerings to meet the needs of citizens.
- Ensure that a fiscal balance is maintained between residential and commercial development and available public services and facilities to include utilities, recreational areas, and general government services needed to accommodate planned growth.
- Encourage residential development that meets the housing needs of citizens as well as providing a range of housing types and styles.
- Ensure that development is done in a manner that serves to preserve environmentally sensitive features such as floodplains, wetlands, groundwater recharge areas, streams, view sheds, and natural topography.
- Develop a well-planned, efficient, effective and safe transportation system that meets local, regional and interstate transportation needs.
- Preserve Talbot County's historic and cultural that provide valuable information about the proud history of the city and a sense of place for its residents. Use the history, beauty, charm, and recreational opportunities in the city to attract visitors.
- Partner with the cities and neighboring jurisdictions to complete projects, accomplish goals and promote fiscal responsibility that benefit the city, county and region.

### **Community Goals and Policies**

Talbot County has adopted the following policies to provide ongoing guidance and direction to officials for making decisions consistent with achieving Talbot County's Vision and addressing identified Needs and Opportunities. These policies will guide Talbot County in future development decisions. The framework for decisions to be made about the future development of Talbot County by investors and public officials will be provided by these policies. This section is organized with a broad community goal statement followed by policies for guidance.

Comprehensive Plan 46 Talbot County

### **Economic Development**

Goal: Promote and maintain a stable economic environment for Talbot County.

#### **OBJECTIVE**

Support and encourage the growth of existing business and industry in Talbot County.

#### **POLICIES**

- Partner with the County Extension Office in encouraging, promoting and aiding the farming community.
- Continue to endorse support programs for timber and farming enterprises.
- Partner with the Talbot County Chamber of Commerce in conducting periodic checks with local business and industry to track trends in business growth, reduction or changes.

#### **OBJECTIVE**

Encourage and support the diversification of the economic base in the county.







- Support the Talbot County Chamber of Commerce and Talbot County Development Authority through active participation and financial contributions.
- Support efforts of Talbot County Chamber of Commerce to work with developers to construct additional housing that will support expansion of the economic base.
- Identify and encourage those businesses that are compatible with Talbot County policies and its resources to locate within the county.
- Work with the Talbot County Chamber of Commerce and Talbot County Development Authority to attract clean industries and businesses that are environmentally friendly and enhance the quality of life for all residents of Talbot County.
- Encourage and support the creation of an Entrepreneur Program to develop additional locally owned businesses which are compatible with the resources of Talbot County and are environmentally friendly.
- Expand and support existing adult literacy programs available to Talbot County.
- Provide efficient transportation services to area jobs, technical colleges and universities.

### **Economic Development**

Goal: Promote and maintain a stable economic environment for Talbot County (cont.).

#### **OBJECTIVE**

Encourage and support the diversification of the economic base in the county.

#### **OBJECTIVE**

Develop and support training and educational programs to prepare the Talbot County population for the work environment.

#### **POLICIES** (cont.)

- Develop and enforce land use controls to provide for better utilization of the county's economic development potential.
- Continue development of necessary infrastructure to enable local business and industry to expand and to market to out-of-county enterprises.
- Develop a tourism program to attract tourist related industry enterprises.

- Support the continued expansion of the vocational and technical programs offered at the local high school.
- Cooperate and support the workforce development initiatives promoted by the Valley Partnership and the River Valley Regional Commission.
- Encourage increased frequency of computer and Adult Education/Vocational Education classes.
- Expand broadband infrastructure and access to technology.



LPN student training



Technical College student learning HVAC repair

### **Economic Development**

Goal: Promote and maintain a stable economic environment for Talbot County (cont.).

#### **OBJECTIVE**

Increase tourism potential of Talbot County.

Example: Mountain Bike Trail



Example: Antique Store

- Support and encourage the establishment of tourist related businesses, such as antique shops, "bed and breakfast" inns, retail shops with locally grown and made merchandise and farm-to-table restaurants in the community.
- Support expansion of the Fall Line Festival to encourage agri-tourism, eco-tourism and outdoor recreation enthusiasts.
- Promote and expand cultural heritage driving tours around the county.
- Encourage eco-tourism and outdoor recreation pursuits in conjunction with the Flint River and the WMA's.
- Partner with Geneva, Junction City, Talbotton and Woodland to develop a county-wide Tourism Plan.



Example: Local Farmer's Market

Goal: Increase Public awareness of natural resources and conservation.

#### **OBJECTIVE**

Broaden efforts to educate public and elected or appointed officials.

#### **POLICIES**

- Partner with the Chattahoochee Fall Line Conservation Partnership and other organizations that focus on natural resources conservation to develop educational programs for property owners and local schools.
- Inform elected and appointed officials of local conservation activities.
- Identify and protect significant natural resources.
- Recognize developers who present projects incorporating conservation efforts with incentives.
- Encourage and assist the formation of private citizens groups into conservation monitoring / promotion organizations.
- Identify conservation organizations and establish lines of communication / education.

#### **OBJECTIVE**

Market significant natural resources through a tourism program.

- Identify and enhance natural resources and scenic views.
- Coordinate efforts with other organizations with shared interests
- Designate and/or acquire those natural resources considered to be significant.







Example of signage for significant natural resources and sites

Goal: Protect and enhance Talbot County natural places so they may exist into the future.

#### **OBJECTIVE**

Identify natural resources and keep information current.

#### **POLICIES**

- Share information with state and regional agencies and organizations to insure inclusion in planning activities.
- Consider designation of conservation districts.
- Develop alternative subdivision regulations that encourage and reward land conservation projects.

#### **OBJECTIVE**

Support the conservation of natural resources.

- Assist in securing grant funds.
- Make property owners aware of state and federal financial incentives for natural resource conservation.
- Develop local/regional financial incentives for conservation such as grant funds, land trust, revolving loan funds, and tax abatements.
- Develop local designation and award programs to encourage good conservation practices.









Goal: Increase public awareness of historic preservation and historic resources.

#### **OBJECTIVE**

Broaden efforts to educate public and elected/appointed officials.

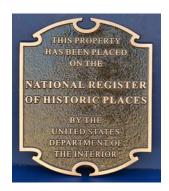
#### **OBJECTIVE**


Market historic places in heritage tourism program.

#### **POLICIES**

- Develop heritage education program in local schools.
- Inform elected and appointed officials of local HP activities.
- Identify and protect historic properties.

- Protect and enhance historic properties.
- Coordinate efforts with other organizations with shared interests.
- Nominate eligible properties to National Register.







Kids experiencing heritage education class.

Goal: Protect and enhance Talbot County's historic places so they may exist into the future.

#### **OBJECTIVE**

Identify historic resources and keep information current.


#### **POLICIES**

- Share information with state and regional agencies and organizations to ensure inclusion in planning activities..
- Nominate eligible properties to National Register.
- Support retention of Regional Historic Planner Program.
- Consider designation of conservation districts.

#### **OBJECTIVE**

Support rehabilitation of historic properties.

- Assist in securing grant funds for eligible properties.
- Make property owners aware of state and federal financial incentives for rehabilitation of buildings on the Georgia Register and the National Register of Historic Places.
- Develop local/regional financial incentives for preservation such as facade grants, land trust, revolving loan funds, and tax abatements.



Example of identification signage for historic areas



Workers Restoring Historic Windows

Goal: Improve and extend the street and highway system to promote safe, efficient and well-maintained access to property in the county and throughroutes for local and regional travelers.

#### **OBJECTIVE**

Maintain road components for safe, all-weather access.

## OBJECTIVE

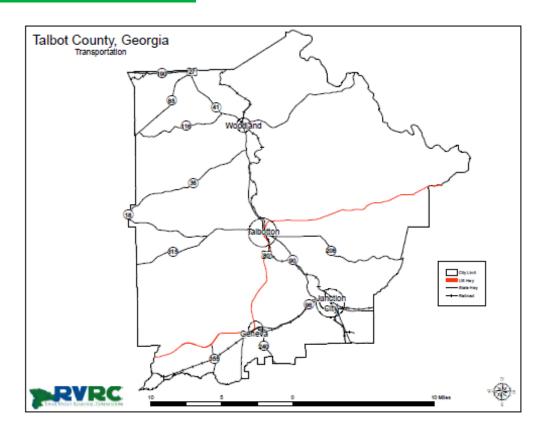
Pave densely populated county roads.

#### **POLICIES**

- Continue to cooperate with the Georgia Department of Transportation officials in the design and implementation of proposed projects on state and federal routes.
- Continue to alleviate drainage problems on county roads.
- Provide necessary improvements for roadways to handle current and future usage.

#### **POLICIES**

 Continue to update the roadways and prioritize local road paving based on the number of households and severity of need.



Goal: Provide an environmentally sound and economically feasible means of solid waste collection and disposal.

#### **OBJECTIVE**

Review and maintain the solid waste management plan.

- Continue efforts to follow the goals and objectives laid out in the solid waste plan.
- Continue efforts to recycle in order to meet the state mandated 25% per capita reduction of solid waste.





Example of park clean up volunteers



Example of recycle bins at public park

Goal: Maintain an environmentally sound water and sewerage system program to protect the public safety, health and welfare.

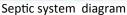
#### **OBJECTIVE**


Protect the public safety, health and welfare by insuring the appropriate means of providing water and sewer to residents of Talbot County.

- Expand and improve on existing water systems throughout the county in areas with appropriate population densities.
- Work with local health agencies to insure that all residential and commercial establishments meet the minimum requirements for individual septic systems.
- Consider approving package Treatment System in areas with appropriate population densities.









Example of a water tower

Goal: Provide essential public safety and emergency services to protect the public health, safety and welfare of Talbot County residents.

#### **OBJECTIVE**

Provide residents with expedient, reliable, and professional public safety and health care centers.

- Continue to support and maintain volunteer fire departments.
- Continue to support law enforcement.
- Continue to support the EMS facility and personnel.
- Continue to support the Count Health Department, the Mental Retardation Center and the Senior Citizens Center.





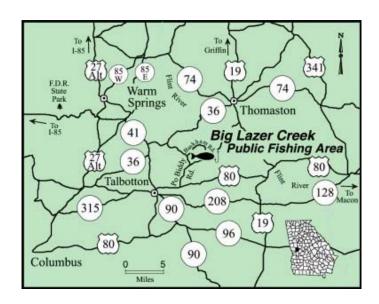
Example of fire fighters at work

Goal: Provide essential recreational facilities that are well-maintained and accessible to all residents.

#### **OBJECTIVE**

Provide Talbot County residents with well-designed and maintained public recreational facilities in appropriate places, designed to meet recreational needs.

- Develop, construct and maintain public campgrounds for Talbot County residents and WMA users.
- Continue to develop and construct outdoor recreational facilities.
- Continue to promote the use and development of the Big Lazer Wildlife Management Area, Sprewell Bluff Outdoor Recreation Area and the Chattahoochee Fall Line Conservation Wildlife Management Area.
- Continue to develop and construct indoor recreation facilities for Talbot County residents.







Example of a family camping

Goal: Provide essential governmental facilities that are well-maintained and accessible to all Talbot County residents.

#### **OBJECTIVE**

Provide residents with well-designed and maintained governmental buildings and facilities in appropriate places that meet the needs of local residents.

- Provide for handicap accessible buildings and public meeting spaces, where economically feasible, or provide alternative arrangements for public services and meetings locations.
- Implement a maintenance program for the general upkeep of governmental facilities.
- Preserve the character and integrity of the National Register listed, historic Talbot County Courthouse
- Maintain the renovated Talbot County Courthouse.





**Talbot County Courthouse** 

### **Land Use**

Goal: Promote Talbot County as a healthy, attractive and efficient community.

#### **OBJECTIVE**

Maintain and enhance the character of Talbot County as an attractive area in which to live and invest.

- Prohibit the systematic neglect of structures that leads to blight and decay of the county.
- Encourage all land uses to be located, sited and designed to carefully fit local surroundings, protect and enhance the quality of the environment and maintain the character of the area.
- Maintain and protect Talbot County's residential neighborhoods from non-residential traffic and competing incompatible land uses.
- Improve sign visibility and use, promote safety and enhance the positive image of the county.



Code Enforcement Officer



Example: Residential Neighborhood



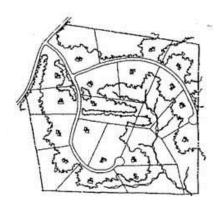
Neglected maintenance can lead to neighborhood blight

#### Land Use

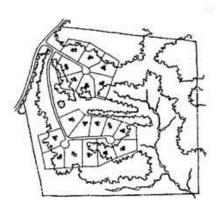
Goal: Promote Talbot County as a healthy, attractive and efficient community (cont.).

#### **OBJECTIVE**

Make balanced and efficient use of land appropriate with the county's public policy system, resource base, and the health, safety and welfare of its citizens.



Example: Typical Subdivision Site Plan



Example: Conservation Subdivision
Site Plan

- Encourage and promote land use and development that respects natural limitations of flood plains, steep slopes, wetlands and limiting soil types.
- Encourage the use of flood prone areas for extensive recreation and other appropriate open space uses
- Promote areas of the county as large lot residential or agricultural areas to maintain the rural character of the county.
- Conserve and maintain shared green spaces for recreation and natural resources preservation in expanding residential neighborhoods.
- Review all proposed transportation rights-of-way, utilities extensions and land uses and development to assure they are consistent with overall county policies and will fulfill the express function, purpose and character for which they are proposed and planned.
- Enforce the Talbot County Subdivision Regulations to reflect the county's policy toward development and the design and the installation of utilities and other public facilities.
- Provide adequate land area, through implementation of county policies, plans and the construction and maintenance of public utilities and services, for growth and development in accord with county policy.

#### Land Use

Goal: Promote Talbot County as a healthy, attractive and efficient community (cont.).

#### **OBJECTIVE**

Operate and maintain a sound and efficient system to plan for, guide and assist Talbot County's continued development in accord with county plans and policies.



- Support and encourage modern and compatible residential, commercial and industrial development and the efficient use of local land resources through appropriate application of county ordinances and regulations for subdivision of land and control of use and development within Talbot County.
- Continue to pursue, promote and encourage formal relationships with the cities of Geneva, Junction City, Talbotton, and Woodland regarding growth and development concerns, including but not limited to: Comprehensive planning, subdivision regulations, public works standards, building and occupancy permits, extension of public water, storm drainage, annexation, the implementation of a city and/or county sewage system, and other related matters.
- Pursue, promote and encourage coordination of the plans of all public boards, agencies, commissions and other authorities in Talbot County, in accord with county policies and programs, to enhance mutual understanding and improve decision making.
- Continue to enforce building and housing codes within Talbot County.
- Fully and impartially enforce all applicable county codes and regulations throughout Talbot County.

### **Intergovernmental Coordination**

Goal: Maintain an open and cooperative relationship with surrounding jurisdictions and concerned entities.

#### **OBJECTIVE**

Encourage more communication and participation with various adjacent jurisdictions and entities.

- Continue to execute service provisions agreements in a timely manner.
- Continue to settle any disputes or disagreements in a cordial and organized manner.
- Partner with the cities and neighboring jurisdictions to complete projects, accomplish goals and promote fiscal responsibility that benefit the county, the cities and the region.
- Participate in the semi-annual Tribal Consultation process facilitated by Fort Benning.
- Participate in regional planning efforts promoted by the River Valley Regional Commission and other regional organizations.



Public group work session for comprehensive plan

# **Report of Accomplishments**

Community Facilities			
Activity	Status	Explanation	
Refurbish the Straus-Levert House	Not Accomplished	This is not a priority for Talbot County. It will be removed from the Community Work Program.	
Keep lines of communication open with sur- rounding counties in an effort to develop a stronger working relationship.	Currently Underway	This is a weekly process. between county /city staff and elected officials . Plan Assessment meetings are used as well to facilitate communication. Last PA meeting	
Work with Health Department to identify failing septic tanks and areas of potential failure.	Currently Underway	BOC adopted a new ordinance in 2014that allows sheriff to cite failing septic tanks.	
Coordinate and continue to enforce storm water management regulations.	Currently Underway	County employs an environmental enforcement officer.	
Look at sewage system, both private and public, options.	Not Accomplished	This is not a priority for Talbot County. It will be removed from the Community Work Program.	
Assess County space needs and determine what needs expansion, renovation or closure.	Currently Underway	Talbot County has expanded and improved parks and recreational facilities in Box Springs and Junction City, Woodland.	
Maintain/update/expand public facilities and services, including water, medical, ambulance, schools, etc. as economic conditions allow.	Currently Underway	Talbot County has expanded and improved parks and recreational facilities in Box Springs and Junction City, Woodland.	
Increase community and program knowledge, cooperation among local leaders and volunteers by utilizing County website, newspaper, civic organizations, health agencies, and neighborhood meetings.	Currently Underway	Talbot County has added e-versions of local regulations and ordinances to their website and adds notifications to it on a regular basis.	
Look at various fee sources to supplement existing tax structure.	Completed	Military Overlay for Economic Development providing job tax credits for businesses in impoverished census tracts that abut a military installation.	
Continue to stripe roads in the county as needed.	Currently Underway	The County has striped 19 miles of road and added reflective raised protective markers. All roadway maintenance/improvement elements will be consolidated into one item.	
Careful planning will be required to ensure adequate public facilities. Adequate community facilities are needed to provide a good foundation for existing and future populations.	Not Accomplished	This item is not actionable. It will be added to the Community Policies and Goals.	
Participate in Regional transportation planning efforts. Continued work towards Rural Transit Facility.	Completed	Talbot County participated in regional discussions about the Transportation Improvement Act.	
Look at creating a capital improvements program to assess community facility project needs, cost and revenues.	Postponed	Talbot County intends to develop a capital improve- ments program by 2018.	
Comprehensive Plan	64	Talhot County	

Comprehensive Plan 64 Talbot County

Community Facilities (cont.)			
Activity	Status	Explanation	
Support regional communication, cooperation	Currently	Talbot County participates in the RVRC Regional Council	
and facilities	Underway	and the Valley Partnership. This item will be added to	
Pave (incrementally) unimproved roads	Not	No unimproved dirt roads have been paved. All road-	
	Accomplished	way maintenance/improvement elements will be con-	
		solidated into one item.	
Roadway improvements (surface aggregate and	Currently	A surface treatment on Adams Road was completed.	
drainage) on unimproved dirt roads	Underway	All roadway maintenance/improvement elements will	
		be consolidated into one item.	
Widen existing roadways to handle heavy agri-	Not	No existing roadways have been widened. All roadway	
culture/timber loads.	Accomplished	maintenance/improvement elements will be consoli-	
		dated into one item.	
Develop a community center that will host	Currently	Talbot County added construction of a Community Cen-	
community programs such as health programs	Underway	ter to the 2015 SPLOST	
for seniors, head programs for youth, and serve			
as a community transit facility.			
Continue to construct sidewalks in metro areas	Not	This is not a priority for Talbot County. It will be re-	
	Accomplished	moved from the Community Work Program.	
Expand Information Technology Program in	Completed	Completed in 2011, Established a County web page.	
Talbot County and its cities (regional).			
Continue to lobby and support the four-laning	Not	This is not a priority for Talbot County. It will be re-	
of U.S. 82.	Accomplished	moved from the Community Work Program.	
Develop a sidewalk ordinance that requires all	Not	This is not a priority for Talbot County. It will be re-	
new development to provide user friendly side- walks.	Accomplished	moved from the Community Work Program.	
Create a street tree ordinance that requires	Not	This is not a priority for Talbot County. It will be re-	
new development to plant shade bearing trees	Accomplished	moved from the Community Work Program.	
appropriate to climate	'	,	
Adopt a street tree ordinance that requires	Not	This is not a priority for Talbot County. It will be re-	
new development to plant shade bearing trees	Accomplished	moved from the Community Work Program.	
that are appropriate to our climate.	,	,	

Economic Development			
Activity	Status	Explanation	
Promote Tourism in Talbot County and its Cities	Currently Underway	Talbot County participates in the Camera Ready program. This item will be added to the Community Poli-	
Support small business enterprise in the county.	Currently Underway	The Talbot County Chamber of Commerce has sponsored small business workshops with SBA and DCA.  This item will be added to the Community Policies and	
Continue to support Talbot County Chamber of	Currently	This item will be added to the Community Policies and	
Commerce.	Underway	Goals.	
Support the Talbot County Development	Currently	This item will be added to the Community Policies and	
Authority.	Underway	Goals.	

Comprehensive Plan 65 Talbot County

Economic Development (cont.)			
Activity	Status	Explanation	
Support community investment in infrastructure and buildings within Talbot County.	Not Accomplished	This item is not actionable. It will be added to the Community Policies and Goals.	
Create a Business Expansion and Retention Committee to track growth or reduction of businesses.	Not Accomplished	This is not a priority for Talbot County. It will be removed from the Community Work Program.	
Create incentives to attract industry (Property tax freeze, etc.).	Completed	Military Overlay for Economic Development providing job tax credits for businesses in impoverished census tracts that abut a military installation.	
Expand Entrepreneurial Friendly designation in an effort to create a business and retention program and entrepreneur support program.	Not Completed	Never have been designated an Entrepreneurial Friendly County and have never sought such Designation.	
Seek assistance from the Georgia Department of Economic Development (GDECD) in developing surveys to assess the current business climate.	Completed	Discussed project with GDECD in 2011 but state funding limited GDECD activities at that time and surveys were not developed.	
Create an economic development strategy to attract business and industry. Look at low interest loans and property tax freeze as possible incentives.	Completed	Work with local banks, RVRC loan fund, and the Talbot BOC to provide low interest loans and property tax incentives to interested businesses.	
Maintain and expand upon public facilities (water, sewer, etc.) within Talbot County and its Cities.	Not Accomplished	This is a duplicate item. It will be removed from the Community Work Program.	
Increase local job opportunities which will require less access to transportation by in-filling existing urban areas and creating job opportunities in those areas.	Completed	Since 2010 the BOC works with the cities of Talbot County to utilize existing city infrastructure and to create infill job opportunities.	
Finish developing and support the Rural Regional Transit Program. Facilities should help with home to work travel.	Completed	The Talbot Transit Program has a new building.	
Work with CSU on job training and adult education programs.	Currently Underway	Flint River Technical College offers adult literacy programs at the public library.	
Support continued development of local edu- cation system. Increase dual enrollment opportunities.	Completed	Established dual enrollment classes with Columbus Tech in 2013.	
Diversify the job base within Talbot County and its cities.  Continue to lobby and support four-laning of	Not Accomplished Not	This item is not actionable. It will be added to the Community Policies and Goals.  This is not a priority for Talbot County. It will be re-	
US 82. Provide education opportunities to learn about the development process.	Accomplished Accomplished	moved from the Community Work Program.  Used the Comprehensive Planning Process to discuss county development regulations and their importance.	

Comprehensive Plan 66 Talbot County

Housing			
Activity	Status	Explanation	
Assess mobile home/manufactured housing	Completed	The Talbot County Zoning Ordinance was updated in	
issues every year and limit or redefine areas		December 2012 reflecting current state law regarding	
where mobile homes/manufactured homes		manufactured housing units.	
can be placed in Talbot County and the munic-			
Seek opportunities to diversify the housing	Currently	Talbot County will continue to seek opportunities to	
mix from predominantly single-family and	Underway	diversity the housing types available to residents.	
manufactured housing units to quality			
Create housing communities rather than hous-	Completed	Talbot County ordinances and land use regulations	
ing developments by eliminating barriers to		encourage mixed-use developments.	
Create ordinances that allow accessory units	Completed	Accessory units are allowed under the Talbot County	
like garage apartments or mother-in-law units.		Zoning Ordinance.	
Ordinances need to allow for loft living,	Not	This is not a priority for Talbot County. It will be	
downtown living and neo-traditional	Accomplished	removed from the Community Work Program.	
Continue to apply for housing rehabilitation	Currently	Talbot County applied for and received CDBG funding	
grants in an effort to lessen the impact of di-	Underway	for housing rehab on Welcome Church Loop.	
Support the West Georgia Consortium	Not	This is not a priority for Talbot County. It will be	
	Accomplished	removed from the Community Work Program.	
Continue to apply for affordable housing	Currently	All elements related to affordable housing/housing	
grants and housing redevelopment grants in	Underway	rehab grants will be consolidated into one item.	
an effort to balance housing cost and housing			
quality in an effort to construct affordable			
Continue to implement code enforcement	Currently	Talbot County employs code enforcement officer.	
program	Underway		
Continue to increase home ownership	Not	This is not a priority for Talbot County. It will be	
opportunities.	Accomplished	removed from the Community Work Program.	

Land Use			
Activity	Status	Explanation	
Study effective land use planning for Talbot	Not	This is not a priority for Talbot County. It will be	
County, including brownfield and greyfield	Accomplished	removed from the Community Work Program.	
redevelopment.			
Pursue more effective water conservation	Not	This is not a priority for Talbot County. It will be	
and aqua-culture techniques, resource con-	Accomplished	removed from the Community Work Program.	
servation and protection in the county.			
Update Comprehensive Plan (Partial Plan).	Completed	The Talbot County Partial Comprehensive Plan Up-	
		date was completed in 2010.	
Update Comprehensive Plan (Full Update).	Currently	Estimated Completion August 2015.	
	Underway		
Eliminate excessive number of dilapidated	Completed	Talbot County passed a Nuisance Ordinance to al-	
structures both site-built and mobile homes.		low property owners to be cited for not	
		maintaining structures.	

Comprehensive Plan 67 Talbot County

	Land Us	e
Activity	Status	Explanation
Apply for grants to aid deteriorating areas in an	Currently	Talbot County applied for and received CDBG funding
effort to create opportunities for reinvestment.	Underway	for housing rehab on Welcome Church Loop.
Continue to apply for grants to make necessary	Currently	Talbot County applied for and received CDBG funding
improvements to the County and cities infra- structure, including sewer, water and drainage.	Underway	for water infrastructure and stormwater drainage improvements in the Flint Hill area in 2011.
		·
Diversify land use mix by creating opportunities for mixed-use developments and providing	Completed	Talbot County ordinances and land use regulations encourage mixed-use developments.
areas for commercial and industrial develop-		encourage mixeu-use developments.
ment. Review zoning and subdivision ordinanc-		
es.		
Work with developers, landowners, and conser-	Completed	Talbot County has ordinances and regulations in place
vation groups to protect natural resources and		to protect natural resources and encourage desirable
preserve open space around the County and in		development patterns.
the cities by encouraging conservation subdivi-		
sions, traditional neighborhood development		
and stream buffers, etc. Look at existing ordinances in an effort to create desirable develop-		
ment pattern.		
Develop a guidebook that illustrates the type of	Not	This is not a priority for Talbot County. It will be re-
development wanted within the community in	Accomplished	moved from the Community Work Program.
Talbot County and its Cities.		
Reserve land for industrial and commercial	Completed	Land identified for potential industrial and commercial
growth on future development maps		use is included on the Future Land Use Map.
Create an inventory of vacant land sites and	Completed	The Talbot County Development Authority maintains
buildings that are available for redevelopment		this inventory.
and/or in-fill development		
Continue to enforce zoning ordinance and sub-	Currently	Talbot County employs a code enforcement officer.
division regulations	Underway	
Development ordinances to regulate the aes-	Not	This is not a priority for Talbot County. It will be re-
thetics of development in our highly visible	Accomplished	moved from the Community Work Program.
areas.		

Comprehensive Plan 68 Talbot County

Natural a	and Histor	ric Resources
Activity	Status	Explanation
Encourage resource management planning in	Completed	Talbot County has ordinances and regulations in place
new development to locate in suitable loca-		to protect natural and cultural resources.
tions in order to protect/enhance/promote		
natural resources, environmentally sensitive		
access, historic areas, archaeological or cultural		
resources from encroachment by:		
Creating an ongoing and active education pro-		
gram about community resource conservation		
and protection for the public, local elected		
officials, developers, etc.		
Create a county/city guideline brochure that		
outlines development steps or procedures and		
identifies and promotes community natural		
and cultural resources. Make brochure		
available to the public by posting it in public		
places and on websites, newsletters, etc.		
Identify contaminated properties (brownfield	Not	This is not a priority for Talbot County. It will be
and greyfields). If any identified, promote	Accomplished	removed from the Community Work Program.
redevelopment. Connect developer to federal	·	, ·
and state incentives for cleaning up brownfield		
sites.		
Identify water pollution problems and	Not	This is not a priority for Talbot County. It will be
solutions.	Accomplished	removed from the Community Work Program.
Identify and prioritize erosion, sedimentation,	Completed	Process completed in 2013
and storm water runoff problems.		
Protect historic resources within Talbot County	Postponed	BOC will review protection options in 2018
and its Cities.		
Strengthen and enforce existing resource pro-	Completed	Adopted an Overly district to help protect and control
tection regulations in an effort to guide new		development next to the Fort Benning Boundary.
development away from important resources.		
Look at regulations and/or adopt appropriate	Completed	Talbot County has an adopted Wetlands Protection
site design guidelines that set aside, protect, or		Ordinance and Stream Buffer Protection Ordinance
minimize environmentally sensitive areas such		
as stream-banks, steep slopes, wetlands, etc.		
Continue to enforce soil erosion, stormwater	Currently	Talbot County adheres to BMP's on county projects
best management practices.	Underway	performed by county workers and requires this of all
		contractors on county projects.
Develop a bicycle/pedestrian plan to compli-	Not	The Regional Bike-Ped Plan analyzes existing and po-
ment regional bike plan. Link local trail systems	Accomplished	tential facilities in Talbot County, however, there is no
with state designated bike routes and existing		need to create a Bike-Ped plan just for Talbot due to
trails in neighborhood communities.		the low volume of riders and facilities in that area.
		Talbot County and HWY 315 and 208 serve more as
		connectors to other cycling routes and facilities outside
		of the county. This item will be removed from the
		Community Work Program.
Continue efforts to rehabilitate the Talbot	Completed	Courthouse renovation was completed in 2013.
County Courthouse.		

Comprehensive Plan 69 Talbot County

Natural a	and Histor	ric Resources
Activity	Status	Explanation
Develop a Greenspace Plan and actively work to preserve greenspace. Adopt and enforce a tree preservation ordinance.	Not Accomplished	This is not a priority for Talbot County. It will be removed from the Community Work Program.
Develop a plan to protect designated farmland.	Not Accomplished	This is not a priority for Talbot County. It will be removed from the Community Work Program.
Consider creating a Historic Preservation Ordinance and Commission.	Postponed	BOC will revisit in 2018
Consider a Conservation Cluster Subdivision Ordinance.	Not Accomplished	More appropriate to Talbotton which has a sewer system. Will not be carried over to the next work pro-
Develop local land conservation program or work with state and national land programs to preserve environmentally important areas within Talbot County and Cities.	Currently Underway	Land currently in the Fort Benning ACUB program was purchased by The Nature Conservancy and gifted to the State of Georgia for use as a WMA.
Adopt a tree replanting and tree preservation ordinance for new development.	Not Accomplished	This is not a priority for Talbot County. It will be removed from the Community Work Program.
Organize a tree planting campaign in public areas that will make walking more comfortable in the summer.	Not Accomplished	This is not a priority for Talbot County. It will be removed from the Community Work Program.

Comprehensive Plan 70 Talbot County

## **Community Work Program**

Talbot Cou	nty (	Sol	шu	un	ity	t County Community Work Program 2015 - 2020	2020	
		Ö	luc	mm	nity	Community Facilities		
Activity		l F	Time Frame	o e		Responsible Party/Partners	Cost Estimate	Funding Source
	2015	2017	2017	2019 2018	2020			
Assess County space needs and determine what buildings or properties need expansion, renovation or closure.	^	×				Talbot County	\$20,000	County Revenue
Assess the county water infrastructure to determine the condition of the systems and prioritize maintenance needs.				×	<u> </u>	Talbot County RVRC	\$500,000	County Revenue CDBG USDA GEFA
Utilize county website and local newspaper to deciminate notices and community information increasing cooperation among local leaders, volunteers, civic organizations, health agencies and neighborhood groups.		×				Talbot county	\$5,000	County Revenue
Create a capital improvements program to assess community facility project needs, cost and revenues.			^	×		Talbot County	\$20,000	County Revenue
Develop a community center that will host community programs such as health programs for seniors and programs for youth.					×	Talbot County RVRC Board of Education Cooperative Extension	\$500,000	County Revenue USDA

\$300,000 County Revenue T-SPLOST	County Revenue	County Revenue	County Revenue	County Revenue	County Revenue	County Revenue FEMA GEMA USDA	County Revenue Service Provid- ers GA Technology Authority
\$300,000	\$500,000	\$500,000	\$500,000	\$10,000	\$250,000	\$10,000	\$25,000
Talbot County GDOT	Talbot County	Talbot County DHS	Talbot County	Talbot County	Talbot County	Talbot County	Talbot County City of Talbotton Board of Education Library System Service Providers
			×	×	×		
		×	^		^		×
×							
	×					×	
Maintain and improve roadways in the county. Provide surface aggregate and drainage, pave, stripe, provide necessary improvements for roadways to handle current and future usage.	Construct a new County Jail.	Renovate the Health Department.	Replace the Courthouse roof and make other repairs as necessary.	Build a park in Geneva.	Construct an EMS Station in Wood-land.	Support monetarily through grants or general funds the training, equipping and operation of emergency services in the county.	Partner with neighboring jurisdictions and service providers to ensure last mile access to broadband infrastructure and adequate capacity for businesses, schools, medical facilities and residents.

		ВC	ouc	mic	De	Economic Development		
Activity		. т	Time Frame	<b>a</b> 0		Responsible Party/Partners	Cost Estimate	Funding Source
	2015	2016	2018 2017	2019	2020			
Partner with the Chamber of Commerce to offer smal business workshops for entrepreneurs.		×				Talbot County Chamber of Commerce Development Authority RVRC	\$2,000	County Revenue EDA SBA
Provide updated images in the GA Camera Ready database.		7	×			Talbot County Chamber of Commerce RVRC GDEcd	\$1,000	County Revenue
Partner with the Talbot County Chamber to deciminate information about the economic benefits of the Military Zone in areas abutting Fort Benning.				×		Talbot County Chamber of Commerce Development Authority	\$1,000	County Revenue
Create an economic development strategy to attract business and industry.			×			Talbot County Chamber of Commerce Development Authority RVRC	\$5,000	County Revenue EDA GDEcD
Partner with state universities and technical colleges to offer literacy programs and work force training for all ages.				×		Talbot County Colleges & Universities	\$2,500	County Revenue

Send one Talbot County representa- tive to the Georgia Academy for Eco- nomic Development training.	×		Talbot County	\$500	County Revenue
Partner with the Talbot County Chamber to implement the "Partners in Education" program in the school system.		×	x Talbot County Chamber of Commerce Development Authority	\$1,000	\$1,000 County Revenue

					Housing	Sir	ng		
Activity			Time Frame	ne ne			Responsible Party/Partners	Cost Estimate	Funding Source
	2015	2016	2017	2018	2019	2020			
Apply for grants for housing rehabilitation and affordable housing construction.		×				· <del>-</del>	Talbot County RVRC	\$500,000	\$500,000 County Revenue CDBG USDA
Continue to employ a code enforcement officer/building official.				×			Talbot County	\$50,000	County Revenue

				Ľ	and	Land Use		
Activity			Time Frame	<b>6</b>		Responsible Party/Parthers	Cost	Funding
			5	פ		רמו נאור מו נוופו פ	Parilliare	מחסמ
	2015	2016	2017	2018	<ul><li>2020</li><li>2019</li><li>2018</li><li>2017</li><li>2016</li></ul>	2020		
Continue to enforce zoning ordi-			×			Talbot County	\$4,500	\$4,500 County Revenue
nance and subdivision regulations.						RVRC		
Mointain on part of other parts	_^	_				Talbot County	\$4,500	\$4,500 County Revenue
Maintain an accurate land use map.						RVRC		

	Nat	ura	l ar	1 pc	list	Natural and Historic Resources		
Activity			Time Frame	9 9		Responsible Party/Partners	Cost Estimate	Funding Source
	2015	2016	2018 2017 2016	2019	2020	2020		
Inventory historic resources in Talbot			×			Talbot County	\$15,000	County Revenue
County that need protection.						DNR		DCA
					×	Talbot County	\$10,000	\$10,000 County Revenue
Cool pag   cagisada dima acataga								Nature Conserv-
land consontation organizations to						RVRC		ancy
preserve environmentally important						Chatt Fall Line Cons		,
areas in Talbot County						Partnership		DCA
alcas III labot coality.						Nature Conservancy		DNR
						DNR		

			Int	erg	OVE	ern	Intergovernmental		
Activity			Time Frame	ne			Responsible Party/Partners	Cost Estimate	Funding Source
	2015	2016	2017	2018	2019	2020			
Ensure all elected officials, government staff, authority members and other appointed officials are certified by the appropriate agencies according to state law.		×				<u>                                     </u>	Talbot County	\$5,000	County Revenue
Review and update the local government Service Delivery Strategy.			×				Talbot County RVRC DCA	\$100	County Revenue DCA

zotocia ord ottobar bao moivo	×			Talbot County	\$20,00	\$20,000 County Revenue
Review and update the Pie-Disaster				RVRC		GEMA
Mitigation Flan.				GEMA		FEMA
Participate in the Plan Assessment		×		Talbot County	\$100	County Revenue
Meetings between all local govern-				RVRC		DCA
ments in Talbot County.				DCA		
Partner with the School Board either			×	Talbot County	\$1,000	County Revenue
through monetary donation or per-				Board of Education		BOE
sonal participation by local elected				Chamber of Commerce	eo.	Chamber
officials or government staff to imple-						
ment a youth leadership class.						

## **Appendix: ESRI Retail Market Potential Analysis**



## Retail Market Potential

Talbot County, GA 14 Talbot County, GA (13263) Geography: County

Demographic Summary	2014	2019
Population	6,730	6,490
Population 18+	5,434	5,283
Households	2,805	2,727
Median Household Income	\$29,689	\$36,127

	Expected Number of	Percent of	
Product/Consumer Behavior	Adults/HHs	Adults/HHs	
Apparel (Adults)			
Bought any men's clothing in last 12 months	2,365	43.5%	
Bought any women's clothing in last 12 months	2,243	41.3%	
Bought clothing for child <13 years in last 6 months	1,548	28.5%	
Bought any shoes in last 12 months	2,714	49.9%	
Bought costume jewelry in last 12 months	868	16.0%	
Bought any fine jewelry in last 12 months	1,120	20.6%	
Bought a watch in last 12 months	625	11.5%	
Automobiles (Households)			
HH owns/leases any vehicle	2,296	81.9%	
HH bought/leased new vehicle last 12 mo	161	5.7%	
Automotive Aftermarket (Adults)			
Bought gasoline in last 6 months	4,650	85.6%	
Bought/changed motor oil in last 12 months	3,470	63.9%	
Had tune-up in last 12 months	1,567	28.8%	
Beverages (Adults)			
Drank bottled water/seltzer in last 6 months	3,247	59.8%	
Drank regular cola in last 6 months	3,094	56.9%	
Drank beer/ale in last 6 months	1,700	31.3%	
Cameras (Adults)			
Own digital point & shoot camera	1,094	20.1%	
Own digital single-lens reflex (SLR) camera	216	4.0%	
Bought any camera in last 12 months	379	7.0%	
Bought memory card for camera in last 12 months	261	4.8%	
Printed digital photos in last 12 months	230	4.2%	
Cell Phones (Adults/Households)			
Bought cell phone in last 12 months	1,658	30.5%	
Have a smartphone	1,662	30.6%	
Have an iPhone	488	9.0%	
Number of cell phones in household: 1	1,060	37.8%	
Number of cell phones in household: 2	817	29.1%	
Number of cell phones in household: 3+	575	20.5%	
HH has cell phone only (no landline telephone)	889	31.7%	
Computers (Households)	,		
HH owns a computer	1,512	53.9%	
HH owns desktop computer	1,098	39.1%	
HH owns laptop/notebook	919	32.8%	
Spent <\$500 on most recent home computer	336	12.0%	
Spent \$500-\$999 on most recent home computer	353	12.6%	
Spent \$1,000-\$1,499 on most recent home computer	146	5.2%	
Spent \$1,500-\$1,999 on most recent home computer	48	1.7%	

Data Note: An MPI (Market Potential Index) measures the relative likelihood of the adults or households in the specified trade area to exhibit certain consumer behavior

or purchasing patterns compared to the U.S. an MPI of 100 represents the U.S. average.

Source: These data are based upon national propensities to use various products and services, applied to local demographic composition. Usage data were collected by GfK MRI in a nationally representative survey of U.S. households. Esri forecasts for 2014 and 2019.



## Retail Market Potential

Talbot County, GA 14 Talbot County, GA (13263) Geography: County

	Expected Number of	Percent of	
Product/Consumer Behavior	Adults/HHs	Adults/HHs	MPI
Convenience Stores (Adults)			
Shopped at convenience store in last 6 mos	3,187	58.6%	97
Bought brewed coffee at convenience store in last 30 days	618	11.4%	74
Bought cigarettes at convenience store in last 30 days	926	17.0%	130
Bought gas at convenience store in last 30 days	1,964	36.1%	109
Spent at convenience store in last 30 days: <\$20	255	4.7%	57
Spent at convenience store in last 30 days: \$20-\$39	374	6.9%	76
Spent at convenience store in last 30 days: \$40-\$50	535	9.8%	129
Spent at convenience store in last 30 days: \$51-\$99	196	3.6%	79
Spent at convenience store in last 30 days: \$100+	1,557	28.7%	124
Entertainment (Adults)			
Attended a movie in last 6 months	2,425	44.6%	74
Went to live theater in last 12 months	238	4.4%	35
Went to a bar/night club in last 12 months	477	8.8%	51
Dined out in last 12 months	1,435	26.4%	59
Gambled at a casino in last 12 months	474	8.7%	59
Visited a theme park in last 12 months	618	11.4%	63
Viewed movie (video-on-demand) in last 30 days	191	3.5%	23
Viewed TV show (video-on-demand) in last 30 days	202	3.7%	30
Watched any pay-per-view TV in last 12 months	545	10.0%	77
Downloaded a movie over the Internet in last 30 days	155	2.9%	43
Downloaded any individual song in last 6 months	728	13.4%	65
Watched a movie online in the last 30 days	354	6.5%	48
Watched a TV program online in last 30 days	361	6.6%	49
Played a video/electronic game (console) in last 12 months	453	8.3%	73
Played a video/electronic game (portable) in last 12 months	206	3.8%	85
Financial (Adults)			
Have home mortgage (1st)	1,009	18.6%	59
Used ATM/cash machine in last 12 months	1,550	28.5%	59
Own any stock	210	3.9%	50
Own U.S. savings bond	166	3.1%	53
Own shares in mutual fund (stock)	166	3.1%	41
Own shares in mutual fund (bonds)	89	1.6%	33
Have interest checking account	867	16.0%	55
Have non-interest checking account	1,024	18.8%	67
Have savings account	1,984	36.5%	68
Have 401K retirement savings plan	525	9.7%	66
Own/used any credit/debit card in last 12 months	2,949	54.3%	73
Avg monthly credit card expenditures: <\$111	559	10.3%	87
Avg monthly credit card expenditures: \$111-\$225	243	4.5%	69
Avg monthly credit card expenditures: \$226-\$450	183	3.4%	53
Avg monthly credit card expenditures: \$451-\$700	166	3.1%	56
Avg monthly credit card expenditures: \$701-\$1,000	93	1.7%	39
Avg monthly credit card expenditures: \$1,001+	205	3.8%	41
Did banking online in last 12 months	721	13.3%	38
Did banking on mobile device in last 12 months	208	3.8%	37
Paid bills online in last 12 months	1,076	19.8%	47

Data Note: An MPI (Market Potential Index) measures the relative likelihood of the adults or households in the specified trade area to exhibit certain consumer behavior or purchasing patterns compared to the U.S. An MPI of 100 represents the U.S. average.

Source: These data are based upon national propensities to use various products and services, applied to local demographic composition. Usage data were collected by GfK MRI in a nationally representative survey of U.S. households. Esri forecasts for 2014 and 2019.



Talbot County, GA 14 Talbot County, GA (13263) Geography: County

	Expected Number of	Percent of	
Product/Consumer Behavior	Adults/HHs	Adults/HHs	MPI
Grocery (Adults)			
Used beef (fresh/frozen) in last 6 months	4,109	75.6%	106
Used bread in last 6 months	5,290	97.4%	102
Used chicken (fresh or frozen) in last 6 mos	3,870	71.2%	100
Used turkey (fresh or frozen) in last 6 mos	1,329	24.5%	134
Used fish/seafood (fresh or frozen) in last 6 months	3,077	56.6%	101
Used fresh fruit/vegetables in last 6 months	4,586	84.4%	97
Used fresh milk in last 6 months	4,845	89.2%	99
Used organic food in last 6 months	1,106	20.4%	103
Health (Adults)			
Exercise at home 2+ times per week	1,150	21.2%	74
Exercise at club 2+ times per week	253	4.7%	36
Visited a doctor in last 12 months	4,107	75.6%	100
Used vitamin/dietary supplement in last 6 months	2,491	45.8%	86
Home (Households)			
Any home improvement in last 12 months	763	27.2%	99
Used housekeeper/maid/professional HH cleaning service in last 12	166	5.9%	45
Purchased low ticket HH furnishings in last 12 months	307	10.9%	70
Purchased big ticket HH furnishings in last 12 months	452	16.1%	77
Purchased bedding/bath goods in last 12 months	1,517	54.1%	102
Purchased cooking/serving product in last 12 months	602	21.5%	88
Bought any small kitchen appliance in last 12 months	440	15.7%	70
Bought any large kitchen appliance in last 12 months	348	12.4%	96
Insurance (Adults/Households)			
Currently carry life insurance	2,403	44.2%	102
Carry medical/hospital/accident insurance	2,955	54.4%	84
Carry homeowner insurance	2,226	41.0%	86
Carry renter's insurance	226	4.2%	56
Have auto insurance: 1 vehicle in household covered	906	32.3%	103
Have auto insurance: 2 vehicles in household covered	647	23.1%	82
Have auto insurance: 3+ vehicles in household covered	575	20.5%	93
Pets (Households)			
Household owns any pet	1,688	60.2%	113
Household owns any cat	667	23.8%	105
Household owns anv doa	1,469	52.4%	132
Psychographics (Adults) Buying American is important to me	3,141	57.8%	134
Usually buy items on credit rather than wait	661	12.2%	107
Usually buy based on quality - not price	956	17.6%	98
Price is usually more important than brand name	1,774	32.6%	119
Usually use coupons for brands I buy often	1,089	20.0%	106
Am interested in how to help the environment	1,167	21.5%	128
Usually pay more for environ safe product	706	13.0%	103
Usually value green products over convenience	745	13.7%	135
Likely to buy a brand that supports a charity	2,112	38.9%	114
Reading (Adults)			
Bought digital book in last 12 months	203	3.7%	34
Bought hardcover book in last 12 months	994	18.3%	81
Bought paperback book in last 12 month	1,412	26.0%	77
Read any daily newspaper (paper version)	1,689	31.1%	110
neau any uany newspaper (paper version)	1,003	31.170	110
Read any digital newspaper in last 30 days	1,118	20.6%	66

Data Note: An MPI (Market Potential Index) measures the relative likelihood of the adults or households in the specified trade area to exhibit certain consumer behavior or purchasing patterns compared to the U.S. An MPI of 100 represents the U.S. average.

Source: These data are based upon national propensities to use various products and services, applied to local demographic composition. Usage data were collected by GfK MRI in a nationally representative survey of U.S. households. Esri forecasts for 2014 and 2019.



## Retail Market Potential

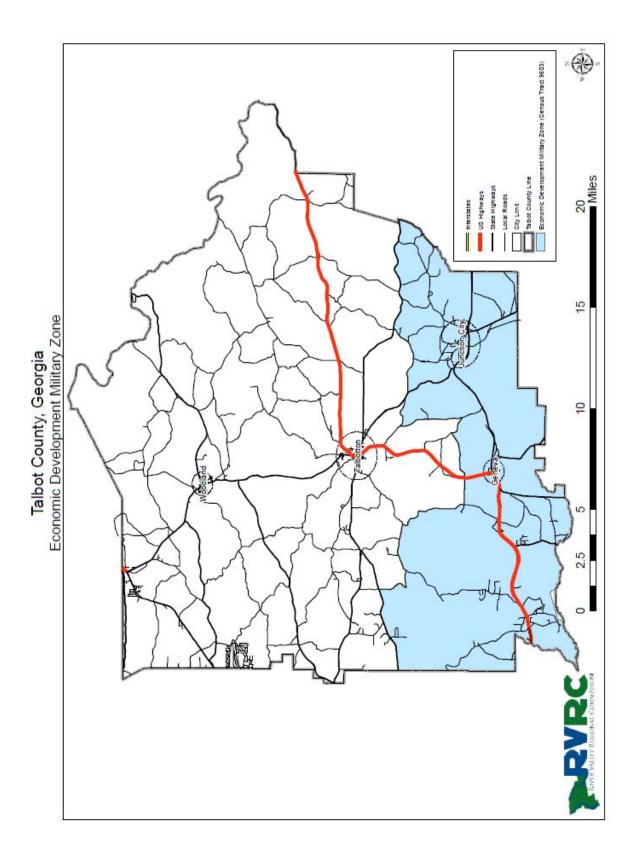
Talbot County, GA 14 Talbot County, GA (13263) Geography: County

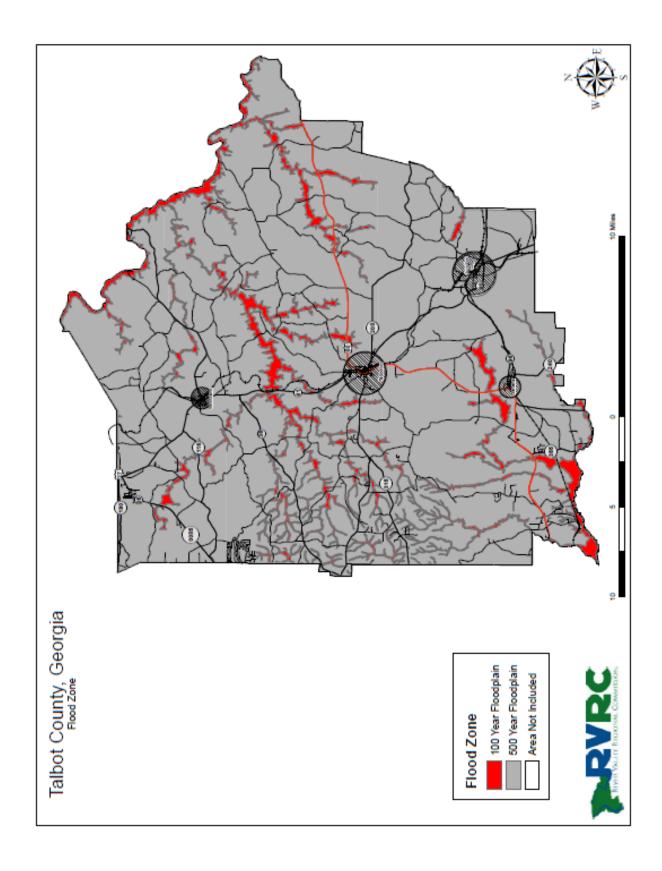
Geography: County			
	Expected Number of	Percent of	
Product/Consumer Behavior	Adults/HHs	Adults/HHs	ME
Restaurants (Adults)			
Went to family restaurant/steak house in last 6 months	3,703	68.1%	9
Went to family restaurant/steak house: 4+ times a month	1,331	24.5%	8
Went to fast food/drive-in restaurant in last 6 months	4,839	89.1%	9
Went to fast food/drive-in restaurant 9+ times/mo	2,193	40.4%	10
Fast food/drive-in last 6 months: eat in	1,815	33.4%	
Fast food/drive-in last 6 months: home delivery	321	5.9%	
Fast food/drive-in last 6 months: take-out/drive-thru	2,732	50.3%	1
Fast food/drive-in last 6 months: take-out/walk-in	647	11.9%	
Television & Electronics (Adults/Households)			
Own any e-reader/tablet	537	9.9%	
Own any portable MP3 player	1,107	20.4%	
HH owns 1 TV	611	21.8%	1
HH owns 2 TVs	691	24.6%	
HH owns 3 TVs	517	18.4%	
HH owns 4+ TVs	596	21.2%	1
HH subscribes to cable TV	821	29.3%	
HH subscribes to fiber optic	24	0.9%	
HH has satellite dish	1,499	53.4%	2
HH owns DVD/Blu-ray player	1,577	56.2%	
HH owns camcorder	244	8.7%	
HH owns portable GPS navigation device	464	16.5%	
HH purchased video game system in last 12 mos	120	4.3%	
HH owns Internet video device for TV	65	2.3%	
Travel (Adults)			
Domestic travel in last 12 months	1,611	29.6%	
Took 3+ domestic non-business trips in last 12 months	378	7.0%	
Spent on domestic vacations in last 12 months: <\$1,000	413	7.6%	
Spent on domestic vacations in last 12 months: \$1,000-\$1,499	228	4.2%	
Spent on domestic vacations in last 12 months: \$1,500-\$1,999	93	1.7%	
Spent on domestic vacations in last 12 months: \$2,000-\$2,999	113	2.1%	
Spent on domestic vacations in last 12 months: \$3,000+	118	2.2%	
Domestic travel in the 12 months: used general travel website	186	3.4%	
Foreign travel in last 3 years	410	7.5%	
Took 3+ foreign trips by plane in last 3 years	87	1.6%	
Spent on foreign vacations in last 12 months: <\$1,000	93	1.7%	
Spent on foreign vacations in last 12 months: \$1,000-\$2,999	55	1.0%	
Spent on foreign vacations in last 12 months: \$1,000-\$2,599  Spent on foreign vacations in last 12 months: \$3,000+	73	1.3%	
Foreign travel in last 3 years: used general travel website	126	2.3%	
Nights spent in hotel/motel in last 12 months: any	1,376	25.3%	
Took cruise of more than one day in last 3 years	243	4.5%	
Member of any frequent flyer program	243	4.5%	
Member of any hotel rewards program	272	5.0%	

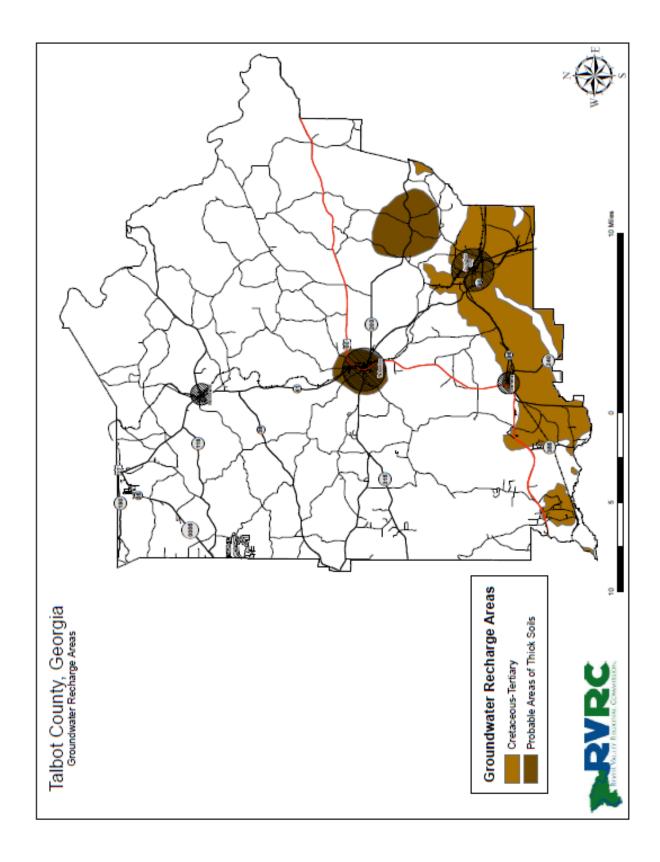
Data Note: An MPI (Market Potential Index) measures the relative likelihood of the adults or households in the specified trade area to exhibit certain consumer behavior or purchasing patterns compared to the U.S. An MPI of 100 represents the U.S. average.

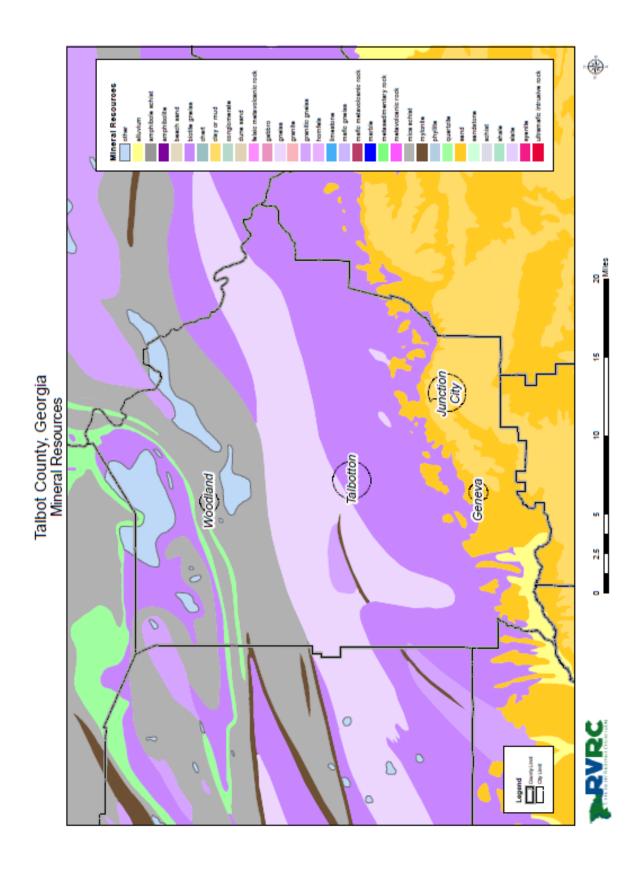
Source: These data are based upon national propensities to use various products and services, applied to local demographic composition. Usage data were collected by GfK MRI in a nationally representative survey of U.S. households. Esri forecasts for 2014 and 2019.

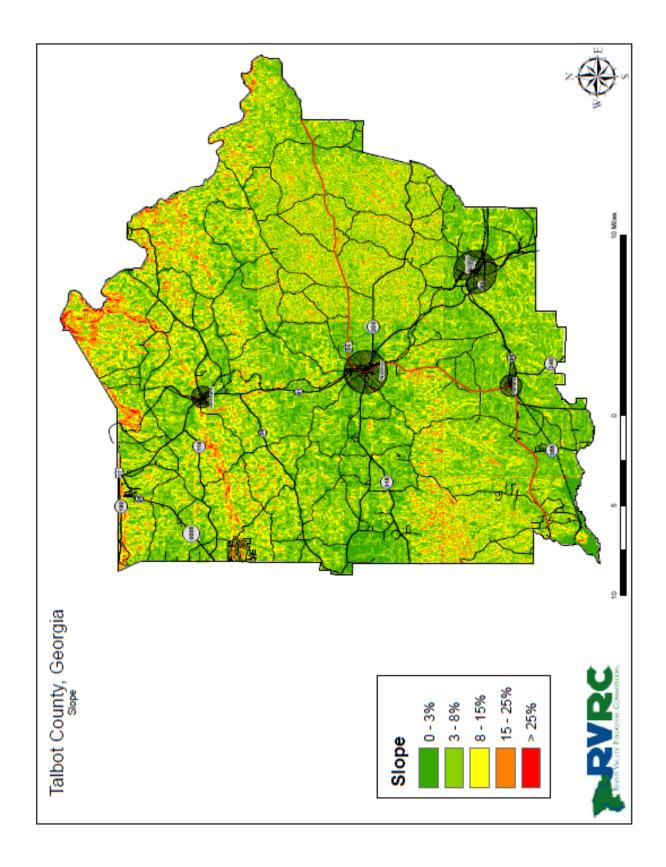
**Appendix: Maps** 

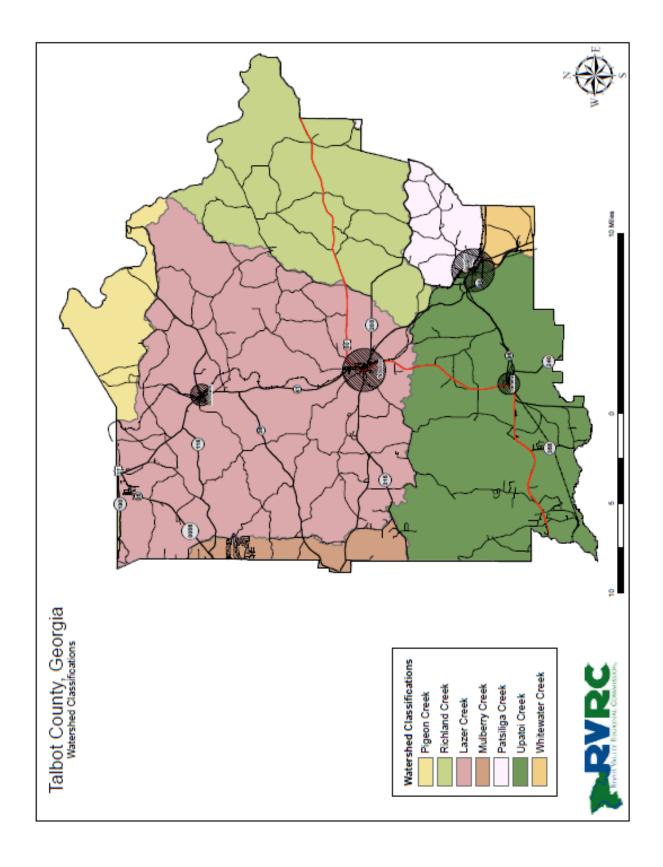


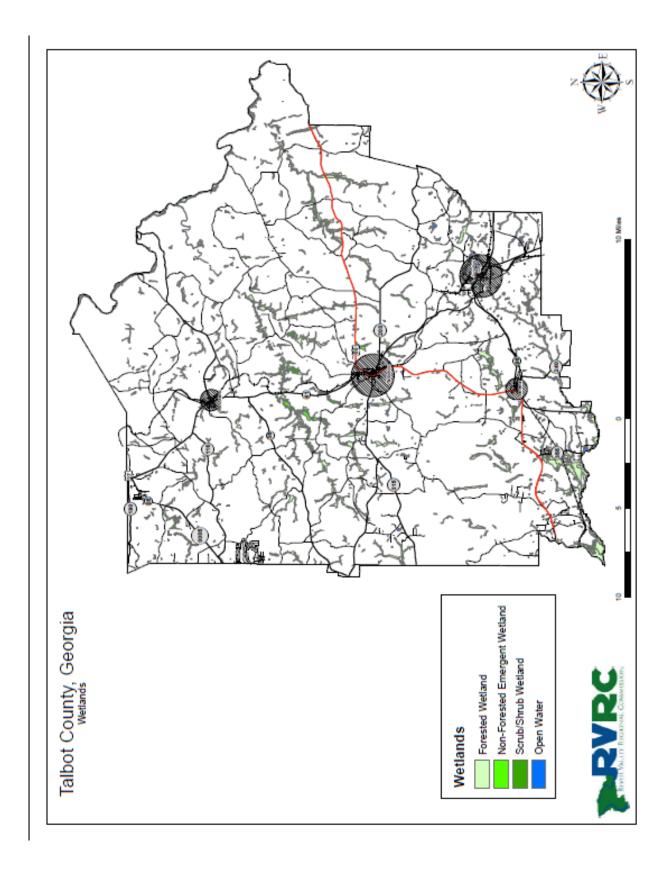












## **Appendix: Creative Work Session**

# **Talbot County Comp Plan 2015**

### GENEVA • JUNCTION CITY • TALBOTTON • WOODLAND

### **Talbot County High School Creative Work Session 1**

#### **Existing Means of Transportation**

Car

School bus

Walking/Jogging

Talbot County Transit

#### **Desired Means of Transportation**

Bus

Taxi

#### **Current Activities**

**Sports** 

Parties/hanging out with friends

Walking

Hunting/Fishing

Horseback riding

Studying

Sleeping

Riding 4-wheelers

Going to the Big Chic

#### **Potential Activities**

Movies

Swimming

Skating/Skate Park

Bowling

Teen Center

**Grocery Store4** 

YMCA/Gym

Walmart

**Shopping Center** 

Restaurants—all economic levels

#### Obstacles to Potential Activities

Abandoned houses/buildings

Crime

Money for the people/government

Absentee property owners

Community Support for schools

Better policing

Vacant/undeveloped property

Better maintained roads/buildings

Better community leadership

Not enough rental properties

**Grocery Store** 

# **Talbot County Comp Plan 2015**

GENEVA • JUNCTION CITY • TALBOTTON • WOODLAND

#### **Talbot County High School Creative Work Session 2**

#### What makes this building good?

School—education

Church—helps you make good decisions

Senior Center—Place for people to go to be active and social

Rec Center—Place for people to go to do activities

Doctor/Dentist—

Store—get necessities

Socialize

#### What makes this building bad?

No businesses

Abandoned buildings

Potholes in roads

Nuisance properties not cleaned-up

Perception of crime—loitering

Rec Center—not maintained/not many activities/closed when you want to go

Perception of crime—better policing/crime prevention

Medical Office—hours need to be extended

#### What makes this building important?

Medical Facility—

School and Library—education

Rec Center—keep teenagers out of trouble

Bank—employment center/a place for people to keep and get money

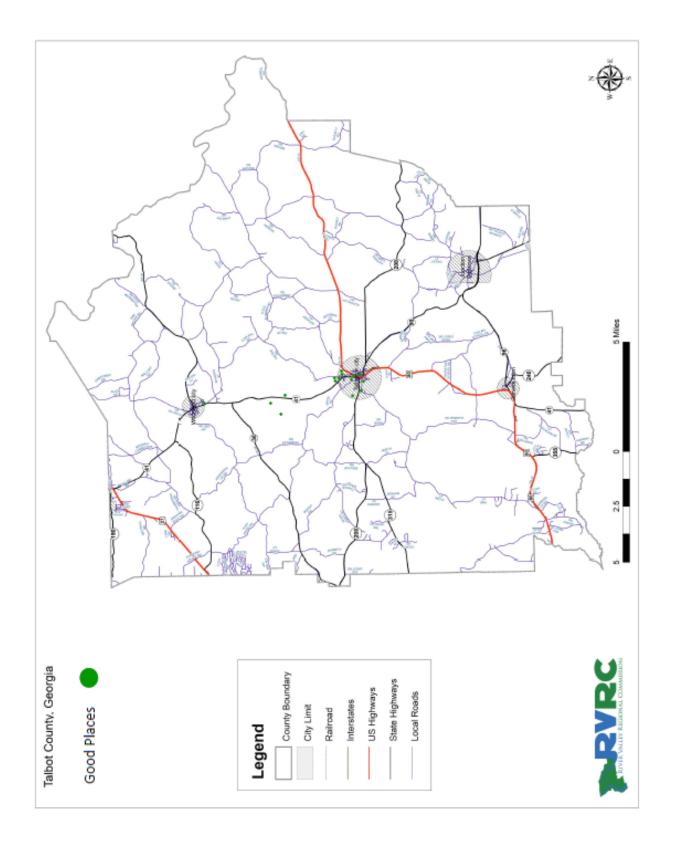
Post Office—mail

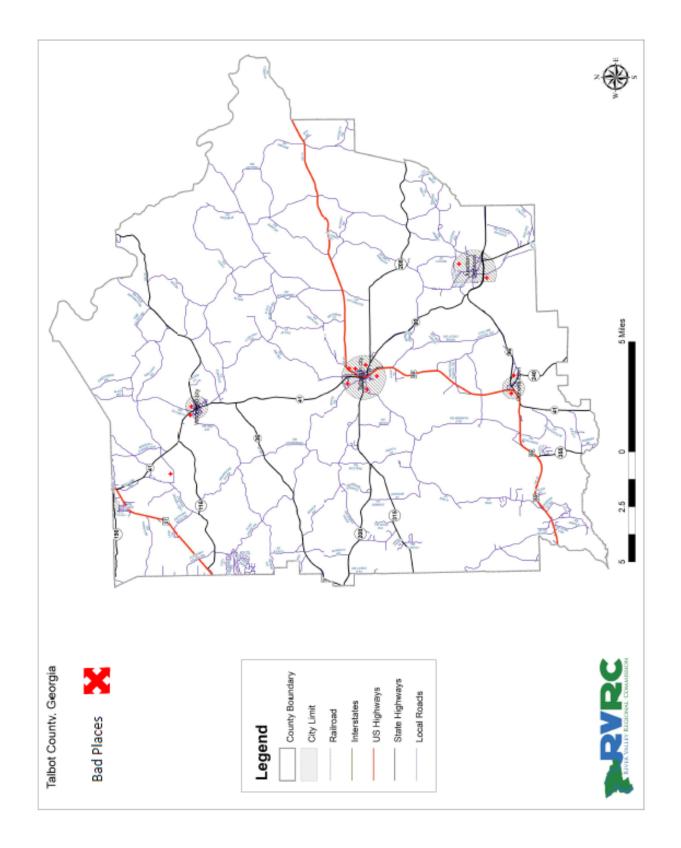
Transit Bus—reliable transportation

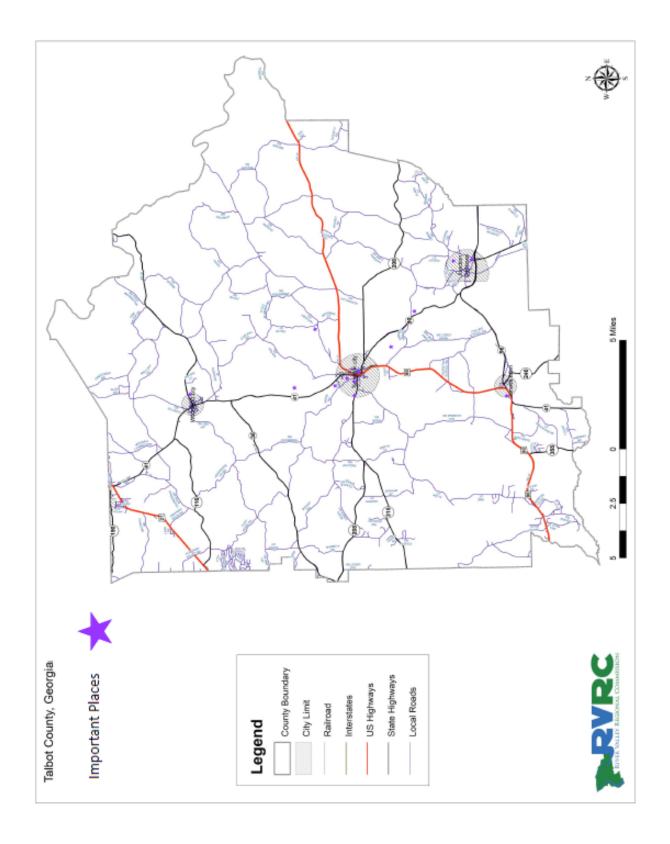
Park—a place for kids to play

Courthouse—judicial system at work

Rehabilitated buildings—ready for business

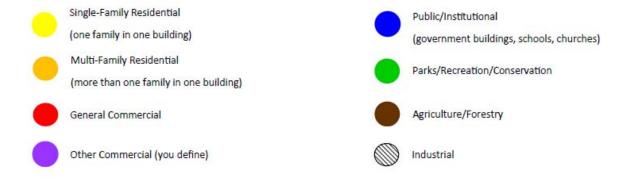




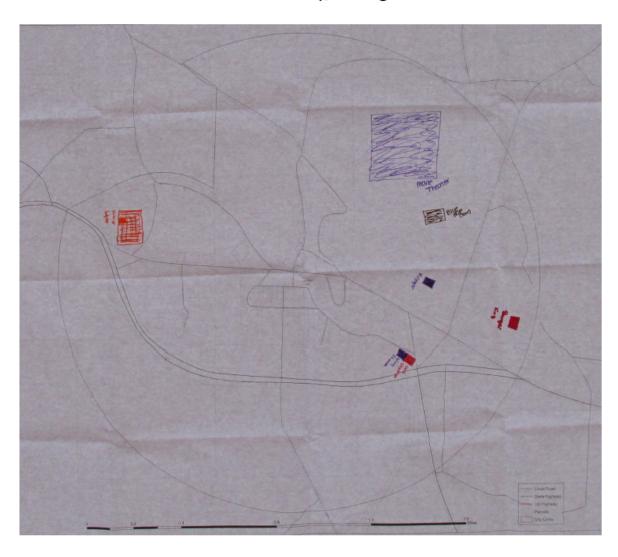


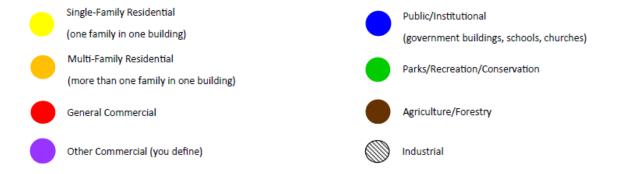
## Geneva, Georgia






## Junction City, Georgia





Talbotton, Georgia




Other Commercial (you define)

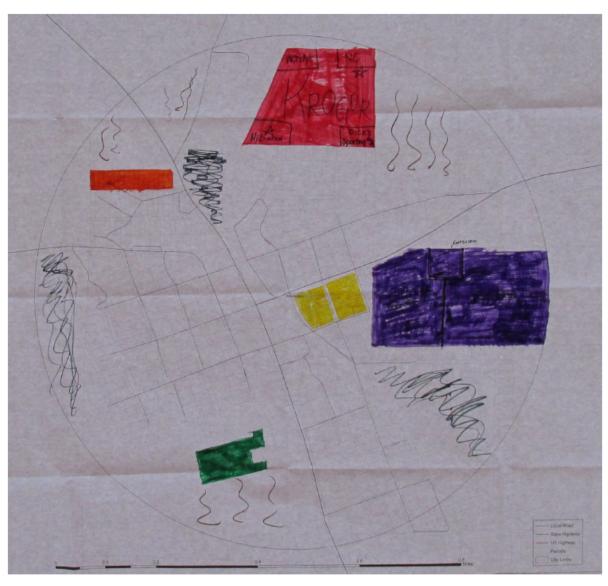
Industrial

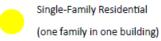
## Talbotton, Georgia





## Woodland, Georgia





Multi-Family Residential
(more than one family in one building)

General Commercial

Other Commercial (you define)



Industrial

## **Appendix: Public Hearings and Public Meetings**

TALBOTTON NEW ERA - THURSDAY, JANUARY 22, 2015

Page 2-A

office located at 74 West Monroe Street, Talbotton, GA 31827 to review Comprehensive Talbot County and the cities of Geneva, Junction City, Talbotton and Woodland will hold a joint public meeting on Monday, February 2 at 6:00 p.m. at the Board of Commission Plan Update activities and a schedule of completion

20 MPG

INT FUASSIGE

VEROIS FORD ESCAPE

tents of the Comprehensive Plan, which includes the Future Land Use Map, Short Term The public is invited to attend this meeting. The purpose of this meeting is to brief the community on the contents of the plan, provide opportunity for residents to make suggesto the Regional Commission for Review. We will receive community comments on the con-Nork Program Report of Accomplishments, a new Short Term Work Program and a final ist of issues and Opportunities and Goals and Objectives as well as any other portion of tions, additions or revisions, and notify the community of when the plan will be submitted the plan to be submitted to the Regional Commission and the state. Talbot County, Geneva, Junction City, Talbotton and Woodland is committed to providing all persons with equal access to its services, programs, activities, education and employment regardless of race, color, national orgin, religion, sex, familial status, disability or age. Persons with special needs relating to handicapped accessibility or foreign language shall contact the Talbot County Clerk. The County clerk, Carol Ison, can be reached at 706-665 3220. For more information about the public hearing, please contact Allison Stocum with the River Valley Regional Commission at 706-256-2910.

648-2191

as lose 1

50,50 Pin-House Francing Vehicles

Talbot County and Cities Comprehensive \$1900 157 Public Hearing. 6:00 M.M.D. Public Hearing Attenders Joney & anow Lucino 200 665-8482 Jame Harris H. 404 245-7400 Jim Friberg 706-582-6175 Lee Benefield 478-952 - 0014 Jyschosky (706) 582 6087 Aine Johnston (706) 582-61/5. Variation Neward 1906 329-8764 Whodward 7778 y Mail. Com

GENEVA • JUNCTION CITY • TALBOTTON • WOODLAND

### **Comprehensive Plan Meeting**

at

Talbot County Chamber of Commerce Building
Talbotton, GA

May 7, 2015

at

6:00 p.m.

Topics to be Discussed:

Community Needs and Opportunities

Community Goals

GENEVA • JUNCTION CITY • TALBOTTON • WOODLAND

### **AGENDA**

Talbot County and Cities Comprehensive Plan
Work Session
May 7, 2015
Talbot County Chamber of Commerce
6:00 p.m.

Develop Community Needs and Opportunities

Review 2010 Issues and Opportunities List

Review Findings from Central High School Creative Work Session

Review Supplemental Planning Recommendations

Discuss 2015 Needs and Opportunities

Develop Community Goals

Develop Vision Statement

List Community Goals

Develop Community Policies

Adjourn

GENEVA • JUNCTION CITY • TALBOTTON • WOODLAND

May 7, 2015

Name	Contact Information
1. Charles & Chris Williamson	BOX Springs 706-269-3139
2. Caro   Ison	
3. TONYOLAMAR	tonytama (a) yahoo com
4. Jennifer Rainey	prainey 770 WAOL, COXT 8514
5. Stelling williams	Box Springs GA
6. Lu Craighten	I craighten @ tnc.org
7. George Steabor	george W. Steuber 4-cis email - mil
8. Mergarie Dollard	106 329-8764
9	
10	
11	
12	
13	
14	
15	
16	
17	
18	
19	
20	

### **Upcoming Events of Interest**

### Class of '66 Reunion

The 1966 Class of Ruth Carter High School will be celebrating their 50th Class Reunion with a Cruise April 2016. If interested, please contact Myrtlene Perryman at (404)349-5225 or email myrtlenep@yahoo.com.

### TCSAA Anniversary

Talbot County Schools Alumni Association (TCSAA) is gearing up for its 10th year reunion; June 12 thru 14 2015. This event will include meet & greet (6/12/15), parade & dinner dance (6/13/15) and breakfast (6/14/15). All events with the exception of the parade will be held at the Columbus Convention & Trade Center.

We are excited about this special occasion and need your help in making sure of its success. Make sure you tell your family members, classmates, friends (etc.) We have updated information under our face book page: Darryl Copeland Talbot County Schools Alumni Association for your up to date viewing.

### VBS at Geneva Bapt.

Geneva Baptist Church located at 25 Magnolia Street in Geneva (706-269-3619 www:genevabaptistchurch.org) invites all children ages 3-4 that have not attended school and children who have completed PreK through the 6th grade (as of 6-1-2015) to Vacation Bible School June 14 at 5 to 8 p.m. and June 15th thru June 17th from 9 a.m. to noon. Register: at the church, by phone, or on-line.

#### Library Board Meets

The Talbot County Library Board of Trustees will meet at the Talbot County Library on Thursday, May 14 at 6 pm. The public is welcome to attend.

The Pine Mountain Regional Library Board of Trustees will meet at the Manchester Public Library on Thursday, May 21 at 6:30 pm. The public is welcome to attend.

### **VBS** at Calvary

Pastor Greg Upshaw and the Calvary Baptist Church in Manchester will host Vacation Bible School June 1 through June 5 at 6 p.m. each evening.

### Men's Day at Calvary

Calvary Baptist Church in Manchester will be hosting Men's Day on Sunday, June 7 at 2 p.m. The Rev. Ricky Wright of Junction City Baptist Church will be bringing the message.

### Friends and Family

Calvary Baptist Church in Manchester will hold a Friends and Family Day on June 13 at 6:30 p.m. The guest speaker will be Pastor Anthony Melson of Behtal Heard Baptist Church. Everyone is invited.

#### CHS Class of 1979

Central's Class of 1979 will meet to make reunion plans on Saturday, May 16, 2015 in the Central cafeteria at 4:00 p.m. The Central cafeteria is located at 945 North Washington Avenue, Talbotton, GA. For more information, call 678-544-7571.

#### CHS Class of 1979

Central's Class of 1979 will meet to make reunion plans on Saturday, May 16, 2015 in the Central cafeteria at 4:00 p.m. The Central cafeteria is located at 945 North Washington Avenue, Talbotton, GA. For more information, call 678-544-7571

### Ordination Services

Pastor Sherry Jones and Rockola Ministries, Woodland, GA will observe Deacon-Ordination Services for Brother James Willis on Sunday, May 24th, at 11:30 am. Guest speaker will be Rev. Alfred Bunkley. You are cordially invited to share in this blessed occasion.

#### Pastor Anniversary

Announcing the 18th Anniversary Celebration of Pastor Aaron Williams the 2nd week of June at the Shiloh Missionary Baptist Church on GA Hwy 116, Shiloh, GA.

A Pre-Anniversary Revival will be held Wednesday - Friday, June 10-12 at 7:00 pm. The Messengers for the week are the Sons & Daughters of Shiloh.

The celebration will culminate with worship services on Sunday, June 14, 2015.

Our special guests are:

11:00 am -- Rev. S.T. Curtis and the Spring Hill Community Baptist Church

3:00 pm -- Rev. M. Davis and the Greater Ephesus Baptist Church

For further information, please call Charlie Mae Ferrell at 706-325-6607 or Dea. Charlie Worthen at 706-846-3094.

### Comp Plan Workshop

The next 2015 Talbot County Comprehensive Plan Workshop meeting with the River Valley Regional Commission will be held May 21, 2015 at 6:00 pm at the Talbot County Chamber of Commerce Building at 95 Washington Avenue in Talbotton, GA.

This goals set for this work session are to continue developing a vision statement for each community in Talbot County and to discuss community land use and developing future land use maps for each community.

The Comprehensive Plan meetings are open to the public and all Talbot County residents are invited to attend.

#### FDR State Park

 Junior Ranger Camp has been set for 8 a.m. to 8 p.m. Wednesdaythrough Friday, June 3-5. Held Open to children ages eight to 12. Activities include swimming, art projects, camp ties. There is a fee of \$75 per participant. For more information contact the state park office.

Programs at F.D. Roosevelt State Park are open to the public and while many are free, there is a \$5 parking fee.

For more information about any of the programs, call 706-663-4858.

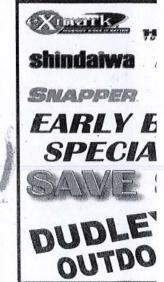
F.D. Roosevelt State Park is located near Pine Mountain.

Email news to: john@starmercury.com or fax to (706) 846-2206

To contact The Talbotton New Era call (706) 846-3188, Items may be faxed to (706) 846-2206. Please do not fax photographs.

Sorry no flyers or items written in all capital letters accepted. Please do not indent or double space between paragraphs and sentences. The New Era does not accept PUB documents. All photographs must be in jpeg format. All photographs must be sent as jpeg files and as high resolution.

Please do not place photographs in Word documents.



GENEVA • JUNCTION CITY • TALBOTTON • WOODLAND

### Comprehensive Plan Meeting

at

Talbot County Chamber of Commerce Building

Talbotton, GA

May 21, 2015

at

6:00 p.m.

Topics to be Discussed: Community Land Use

GENEVA • JUNCTION CITY • TALBOTTON • WOODLAND

### **AGENDA**

Talbot County and Cities Comprehensive Plan
Work Session
May 21, 2015
Talbot County Chamber of Commerce
6:00 p.m.

Develop Vision Statement
List Community Goals
Develop Community Policies

Discuss Land Use Issues and Opportunities

Review Existing Land Use Maps

Develop Future Land Use Maps

Adjourn

Comprehensive Plan 110 Talbot County

GENEVA • JUNCTION CITY • TALBOTTON • WOODLAND

May 21, 2015

Name	Contact Information
1. George Steuber	george. w. steuber 4. cive mail. mil
2. TONYO LAMAR	tonylamara yahoo.com
3. Johnny Howold	706-566-0653 (cell)
4. Hylla Epp	706-975-2577
5. Johnnie Owens	706-269-3113
6. Ham Jardan	706-570-1966
25terfing will Apres	229-314-5679
8. Marjoret Dollard	706 329-8764
9. BRAINES JORDON	706-573-3687 bass 1951@
10. Dorothy (clot) Bass	706-573-8183 gmail.com
11. Coral Day	706-665-3220 talkotocarolepstel.net
12. Muly Chean	706-674-2200
13. James Carta	706-674-2700
14. Paul Agamboth	706-566-2820
15	
16	
17	
18	
19	
20	

### round "The Springs" By Marjorie Howard

ioner Meeting 6pm ication Workshop

mprehensive Plan

Class of 2015

i, the daughter of Anderson of Box cross the stage in ed her diploma as ly among the Top

lass. ed # 4 in her class her brother, Jan

daughter of Box Springs resident, Ms. Jennifer Rainey, graduated from Kindergarten last week in a ceremony with a Hawaiian Luau theme.

The kids had a great time at the ceremo-

ny and the party afterward.

They showed off their diplomas and are all excited to be going to first grade.

Congratulations to our little ones and may

GOD bless them and their parents!

#### Emergency Readiness - CPR/AED Class

If you are interested in attending a CPR/AED class or learning about ways to live healthier and longer, please call 706 587-8730 and leave a message with your name and telephone number. statement for each community.

Don't be left out - come to the meeting and be an active participant in your commu-

Comprehensive Plan - Voice for Box Springs Box Springs residents, Mr. Sterling Williams and Mrs. Marjorie Howard attend-ed the River Valley Regional Commission's Talbot County Comprehensive Plan meeting held at the Chamber of Commerce Headquarters in Talbotton on May 21, 2015 to discuss proposed land use opportunities for each of the municipalities and unincorporated areas of Talbot County, including the Box Springs area. Box Springs area.


Their goal of the River Valley Regional Commission is to work with the city and county leaders and interested citizens to develop a ten year development and growth plan for our County.

The meetings are free and open to the

The next one will be held on June 4, 2015, 6:00 pm at the Chamber of Commerce building in Talbotton.

One of the actions scheduled is to develop a vision statement for each community.

Why not be an active participant in shaping your community's future?



KEEPING THE STORY ALIVE - Paul Bulloch founded the Old South Farm Museum in 1996 and many folks have learned much about how farming was done many years ago.

### Real and Rural

Museum Recalls Days of the Fields and the Farmhouse

EDITOR'S NOTE: This is part one of a two part series about Paul Bulloch of Woodland and his Old South Farm Museum that was pub-lished in the April 29 edition of Farmers And Consumers Market Bulletin.

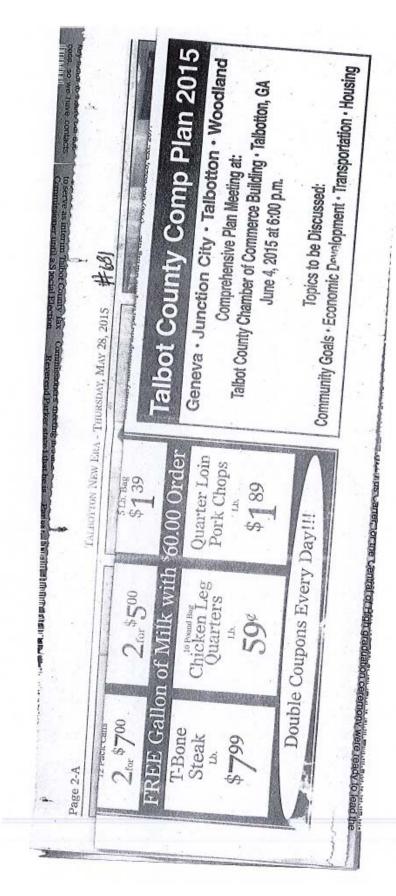
By MARY CATHERINE CROMLEY

Whether it's the Roaring Twenties or the Swinging Sixties, most everyone feels the pull of a decade past that they were born too late to enjoy.

Something about the pictures, stories and clothes



GLANCE INTO THE PAST - Paul Bulloch points to sev-



# Talbot County Comp Plan 2015 GENEVA - JUNCTION CITY - TALBOTTON - WOODLAND

June 4, 2015

Name	Contact Information
1. TONYO- LAMARZ	tony humara y Anoo, com
2. Russ Evenheim	pusserenheim emsw.com
3. Leigh Ann Erenheim	106-741-1076 helgh-evenheimems, com
4. PAm Jordan	706-570-1966 pij456 Baol. 329-8764. M. noward, talbottognail. com
	329-8764. Mhoward, talbottegnail.com
6. SLADE SOUNSON	106587-1859 Islade Jage hot mail. com
7. John L hAMAR (	706)665-2433 TAlbotton BA. 31827
8. Sarah LANG	706/577-9396 Valley Healthcare
9. Jim Tyreell	706 566 8315
10. Paul Higginbothan	406-566-2820
11. George Steuber	706.545. 6041 george . W. Steubert. Cive mail . mil
12. D. RAINES JORDAN	106.545.6041 george w. steubert. cive mail. mil rjordan@alexander Contractingco.com 706-573-3681
13	
14	
15	
16	
17	
18	
19	
20	

### Paschal Lodge School Supply Give

The Frances Williard Chapter #400 OES and Paschal Masonic Lodge #303 is sponsoring the annual School Supply Giveway.

The event will be held on Saturday, July 25 at 10:30 a.m. at the Masonic Lodge in Talbotton. The Lodge is located across from the Talbot County Department of Family and Children Services office.

There will be free food and school sup-

plies for children in grades kindergarten through 12th grade.

Please bring your children with you to the event.

### **Food Distribution**

Tri-City Housing Authority in partnering with Feeding the Valley will be distributing

300 free food boxes on Wedr 12, 2015. Participants should a.m. to sign in. Boxes are di first come, first served basis.

Tri-City Housing Authori 33 A Martin Luther King Jr., For more information call 706

### **Pastor Needed**

Greater St. Phillip Metho Talbotton, Georgia is seekin interested parties please send and/or letter of interest to Talbotton, Georgia 31827. For tion contact Deacon Kevin B 741-6370 or Deacon Sharon Mc 9659.

### **Church Anniver**

Come Out and Help "CHOS their 1st Anniversary on Aug 1s Grove Church in Manchester

Chosen started a movem Jesus Army Movement. JAM of youths and young adults from es and movements united to forth an awakening of hearts a see the move and power of C be a night of Praise, Worship an It will be an opportunity to presence of God. Our prayer Family, Friends and communiened and hungry for God by be encounter Jesus.

Please email Choser sen2jam@gmail.com for furthe

### **Church Anniver**

New Birth Church would every body that can tell somet goodness of The Lord. It will July 31, 2015, at 7:30 pm Satura morning at 10:00 am / for a da and Blessings Sunday aug. 2 20 at 80 holt Road under the direc Victoria johnson at New Birth's spread the word. We need to s place.

### Review Panel to

The Citizens Review Panel Valley Region created Transportation Investment Admeet August 18, 2015 at 10:30 a. Valley Regional Commission & Second Avenue, Columbus, G purpose of the meeting is t progress of projects included in Investment list for the Transportation Special Purposes

# Public Meeting

Talbot County and the cities of Geneva, Junction City, Talbotton and Woodland will hold a joint public meeting on Thursday, August 6 at 6:00 p.m. at the Board of Commission office located at 74 West Monroe Street, Talbotton, GA 31827 to review a draft Comprehensive Plan Update.

The public is invited to attend this meeting. The purpose of this meeting is to brief the community on the contents of the plan and provide opportunity for residents to make suggestions, additions or revisions to the draft Comprehensive Plan Update. We will receive community comments on the contents of the Comprehensive Plan, which includes the Future Land Use Map, Community Work Program Report of Accomplishments, a new Community Work Program and a final list of Issues and Opportunities and Goals and Objectives as well as any other portion of the plan to be submitted to the Regional Commission and the state.

Formal written comments on the draft Comprehensive Plan Update will be accepted until August 17, 2015 at the following address:

River Valley Regional Commission ATTN: Talbot County Comprehensive Plan P.O. Box 1908 Columbus, GA 31902-1908

Talbot County, Geneva, Junction City, Talbotton and Woodland is committed to providing all persons with equal access to its services, programs, activities, education and employment regardless of race, color, national origin, religion, sex, familial status, disability or age. Persons with special needs relating to handicapped accessibility or foreign language shall contact the Talbot County Clerk. The County Clerk, Carol Ison, can be reached at 706-665-3220. For more information about the public hearing, please contact Allison Slocum with the River Valley Regional Commission at 706-256-2910.

GENEVA • JUNCTION CITY • TALBOTTON • WOODLAND

August 6, 2015

Name	Contact Information
1. Leigh Ann Erenheim	706-741-1076
2. Buss Evenheim	706-741-1073
3. SLADE JOHNSON	706 587 1859
4. TONY O. LAMAR	706-573-1917
5. Digaines Jorson	706-513-3687
6. July 2. Mon	706-256-29/0
7. Carol Ison	706.665.3220
8. Pam Joedan	706-570-1966
9. Paul Dygundsth	706-665-8334
10	
11	
12	
13	
14	
15	
16	
17	
18.	
19.	
20	

### **Appendix: Leadership Team and Stakeholders**

Name	Community, Position
Leigh Ann Erenheim	Talbot, EMA
Russ Erenheim	Talbot, EMA
Tony Lamar	Talbotton, Mayor
Joe S. Johnson, Jr.	Talbot, Dev. Auth.
Raines Jordan	Talbot, BOC
Ben Brogdon	Talbot, Fire Chief
Pam Jordan	Talbot, Chamber
George Steuber	Ft. Benning
Knox Blackmar	Talbotton, City Council
Marjorie Howard	Talbot, Elect. Official
Thomas Whisnant	Geneva, Mayor
Vicky Weaver	Woodland, City Clerk
LuAnn Craighton	Chatt Fall Line Part.
Sandra Higginbotham	Talbot, County Mgr.
Carol Ison	Talbot, County Clerk
Joretha Ryles	Talbot, Planning Comm.
Barbara Jones	Junction City, City Council
Jennifer Findley	Talbotton, City Clerk
Dot Bass	<b>Talbot Family Connections</b>
Jennifer Rainey	Citizen
Kenneth Parker	Citizen
Tony Evans	Citizen
Anna Evans	Citizen
James Harris, Jr.	Citizen
Jim Friberg	Citizen
Larry Lee	Citizen
Lee Benefield	Citizen
Betty Jyockosky	Citizen
Linda Johnston	Citizen
Selena Johnes	Junction City, City Council
Pat Smith	Junction City, City Council
Johnnie Owens	Geneva, City Clerk
James Carter	Woodland, Mayor
Brenda Williams	Health Department
Charles Williamson	Citizen
Chris Williamson	Citizen
Sterling Williams	Citizen
Johnny Howard	Citizen
Willis Epps	Citizen
Paul Higginbotham	Talbot, Bldg Official
John Lamar	Talbotton, City Council
Sarah Lang	Valley Healthcare
Jim Tyrell	Citizen
•	