Joint County-City Comprehensive Plan 2007-2027

Community Agenda

for

Polk County

And the cities of

Aragon, Cedartown and Rockmart

Final – January 2007

Prepared by the Coosa Valley Regional Development Center

For more information on this Plan contact:

Polk County Manager	Wayne Johnson
Aragon Councilwomen	Beverly Clinton
Cedartown City Manager	James Stephens
Rockmart City Manager	Jeff Ellis

You can obtain a copy of this plan by contacting:

David Kenemer Senior Planner Coosa Valley RDC P.O. Box 1793 Rome, Georgia 30162-1793 (706) –295-6485 dkenemer@cvrdc.org

Table of Contents

Introduction	1
Vision Statements	
Polk	4
Aragon	4
Cedartown	4
Rockmart	4
Future Development Narrative and Maps	
Polk	6
Aragon	14
Cedartown	22
Rockmart	31
Work Program and Report of Accomplishments	
Polk	42
Aragon	64
Cedartown	80
Rockmart	92
Summary	114
Future Development Maps	117

Introduction

The State of Georgia requires that local governments update their comprehensive plan to maintain Qualified Local Government Status. Current Department of Community Affairs requirements call for a partial update, the Community Agenda, to be submitted by the recertification date. To that end, local government of Polk County and its cities and towns worked with the Coosa Valley Regional Development Center to identify stakeholders, gather community input, and complete the Community Agenda.

Stakeholder Identification Process

The joint comprehensive plan update process allows for stakeholder input and community participation. Stakeholders for Polk County and its cities and towns were identified through a three-tiered process.

The first tier involved local government officials and staff with whom the Coosa Valley Regional Development Center worked to prepare maps, identify issues and opportunities, and select quality community objectives. Each local government was asked for a list of stakeholders to include in the visioning process.

Identified stakeholders became the second tier. They included but were not limited to members of city councils and county commissions, city and county staff, development authority members, Chambers of Commerce, media, community members, churches and religious organizations, housing authority directors, libraries, civic organizations, county and city planning commissions, civic and garden clubs, E-911 and other emergency personnel, and any other interested parties.

Thirdly, stakeholders representing elderly, disabled, minority and low-income populations were included (United Way, Special Olympics, Workforce Investment Act counselors, Senior Nutrition coordinators, adult education coordinators, Area Agency on Aging coordinators, Family Connection Partnership members). All stakeholders received invitations to the visioning meetings, the short-term work program workshops, and public hearings.

Gathering community input through a Visioning Survey

Local governments and the Coosa Valley Regional Development Center invited the public to share their concerns on growth using a survey developed by Polk County Chamber of Commerce. The survey was distributed to stakeholders and made available to the public at city halls, county government buildings, public works offices, libraries, planning offices, technical colleges, chambers of commerce, nutrition centers, housing authorities, and on request from the Coosa Valley Regional Development Center. The survey was advertised in local newspapers.

Survey questions included location of home and work, reason for living in the community, what was liked and disliked about the community, overall perception of the community and region,

perception of growth and changes, perception of services provided, a ranking of growth management concerns, and perceptions of growth management actions.

Reading level of the survey was at a 9th grade Flesch-Kincaide reading level. The survey was reviewed by local government officials prior to its use. RDC staff felt that responses received indicated general trends. Survey results were presented to stakeholders at joint visioning sessions. Respondents throughout the region gave similar answers.

Community assets most liked by residents were "friendly and helpful neighbors," "scenic views and natural wildlife assets," "hunting, fishing, and outdoor activities," and "homes far apart to allow greater privacy." What residents most disliked was "not enough good jobs," "not enough local stores and restaurants," and "not enough theatres and libraries." Most respondents rated their community as "excellent place to live," "good," or "OK."

Most respondents indicated that their community, already changing, could not avoid development and called for careful land use management. Types of growth management most preferred included "agricultural and forest conservation" and "land use regulations". Without growth controls, participants indicated "quality of life would decrease", "natural resources and air quality would be threatened", and the area "would be covered in subdivisions".

Respondents indicated the top three positive changes that they would like to see, including "more good jobs," "protection of rural community character," and "more local shopping and entertainment." The negative change they would least like to see was "more conventional subdivisions."

Forced ranking of top development priorities indicated respondents in all four counties prioritized the "improvement of educational and economic opportunities" with those in three counties prioritizing "preservation of natural resources and the environment." Overall, responses showed a need to preserve the rural character and quality of life while improving economic development and cultural resources.

Update Preparation

Local governments of Polk County, and its cities and towns, worked with Coosa Valley Regional Development Center to update their joint local comprehensive plan. The comprehensive plan included the eight planning areas of population growth, economic development, transportation, housing, land use, natural and cultural resources, facilities and services, and intergovernmental coordination. Its outcome was a five-year short-term work program.

Originally a full update was begun including a community assessment and participation plan. Both were submitted to Department of Community Affairs for Polk and Polk Counties. Part of this initial process was the Quality Community Objectives local assessment prepared by each local government to evaluate development patterns that would improve and protect their quality of life. This assessment helped guide the planning process. As requirements changed, only the Community Agenda portion was needed. This agenda included the future development map, the defining narrative, quality community objectives, the list of issues and opportunities, and the shortterm work program.

Accordingly, local governments and the Coosa Valley Regional Development Center prepared future development maps, listed issues and opportunities, identified met or unmet quality community objectives, and appointed stakeholders. The list of issues and opportunities was modified by local governments from that provided by DCA. Future development maps showing character areas were developed from zoning and tax maps, reviewed by local government officials, adapted to show areas of projected growth and areas to be preserved, and reviewed by stakeholders. A community vision survey was to gather community input on present conditions and future development.

A joint city and county community visioning meetings were held. At this meeting, each city or county reviewed the results of the vision survey, narrowed the list of issues for inclusion in the short-term work program, updated the character area maps, developed narratives for each character area, and designed a vision statement. Character areas were emphasized as a way to guide growth in residential, agricultural, commercial, or industrial sections. Descriptions were based on DCA suggestions and adapted to each city or county.

Joint meetings were held to develop the five year short-term work program for the county and its' cities. At this workshop, each city or county reviewed the previous five year short-term work program and developed a report of accomplishments for each work project. Those projects from the previous work program which were underway or postponed were carried over to the new work program. Also included in this new work program were proposed or current SPLOST projects, ongoing water and sewer repairs or upgrades, major equipment purchases, and other projects the city or county planned to complete in the next five years for which grants or loans might be sought. Additionally, those issues and opportunities which stakeholders identified were addressed in the new short-term work program.

Four public hearings were held. The initial hearing held at the beginning of the update covered the comprehensive plan update process and presented the Community Assessment. The second was a Community Vision Workshop were each jurisdiction choose their most important issues by planning category, developed a Vision Statement, and created and defined Character Areas and mapped them. In the third meeting each municipality used their chosen highest priority issues to developed their new Short-Term Work Program and presented their Report of Accomplishment. Finally, the draft Community Agenda was presented and copies of the draft update were available at this hearing.

City and county governments adopted a resolution authorizing the draft of the joint comprehensive plan update to the Coosa Valley Regional Development Center for review and subsequent submittal to DCA.

Vision Statements

Polk County:

Polk County is a rural community that will encourage managed growth and development and to assimilate that into our present community settings while maintaining our quality of life.

Our Vision is to increase our tax base and upgrade our educational facilities to provide for the future of Polk County's residents.

Aragon:

Aragon is small in size, but its citizens have big hearts. Aragon is diversified with citizens of all age groups, one not any more important than the other.

Our priorities include providing a quality of life to its citizens which is second to none.

Our goals include creating new business, maintaining and increasing are level of service to our citizens.

Cedartown:

Cedartown is a historic community, with friendly small town values, where progress is born, where the future is bright.

Our priorities include preserving individual liberties while providing the community with a safe and high quality of life.

Our goals are to promote a diverse local economy to support our next generation's quality of life.

Rockmart:

Rockmart is steeped in tradition pride and a sense of community – friendly folks.

Our priorities include being proactive managing our future growth and development.

Our goals are to ensure quality growth, economic development, strong education and traditional values.

<u>Future Development Narrative</u>

Using their Existing and Future Land Use Maps along with DCA suggestions each jurisdiction developed and defined Character Areas. The following section defines, details, illustrates, and then maps each Character Area into the Future Development Map.

	Future Developm	ent Map Narrative
	Jurisdiction:	Polk County
	Character Area: Ma	or Highway Corridor
	Quality Community Objectives	Implementation Measures
Description	Social and Economic Development Growth Preparedness Appropriate businesses Employment options	More detailed sub-area planning Example: traffic studies New or revised local development regulations Example: Restrict billboards Restrict exits off main roads &use existing
Developed or undeveloped land on both sides of		access roads.
designated high-volume transportation facility, such as arterial roads and highways.	Land Uses	Public Investments
 <u>Development Strategies and Policies</u> Maintain a natural vegetation buffer (at least 50 feet in width). 	Industrial	Example: Beautification projects Infrastructure Improvements
• All new development should be set-back behind this buffer, with alternate access roads, shared	Commercial	Example: Planning pedestrian and bike trails beyond traffic barriers
 driveways or inter-parcel roads Encourage landscaped, raised medians. Provide pedestrian facilities behind drainage ditches or curb. Provide paved shoulders for bike lanes or 	Subdivisions	
emergency lanes.Coordinate land uses, bike/pedestrian facilities		
 w/ transit stops. Manage access to keep traffic flowing; using directory signs. Unacceptable uses: new billboards. 		

	Future Developm	ent Map Narrative
	Jurisdiction:	Polk County
	Character Area:	Scenic Corridor
	Quality Community Objectives	Implementation Measures
Description Developed or undeveloped land paralleling the route of a major thoroughfare that has significant natural, historic, or cultural features, and scenic or pastoral views. Development Strategies and Policies • Establish guidelines on development to protect the characteristics deemed to have scenic value. • Guidelines for new development that enhances the scenic value of the corridor and addresses landscaping, architectural design. • Manage access to keep traffic flowing; using directory signage to clustered developments. • Provide pedestrian linkages to residential or commercial districts.	Development Patterns Infill development Sense of place Resource Conservation Heritage preservation Open space preservation Environmental protection Social and Economic Development Appropriate businesses Governmental Relations Local self-determination Local self-determination Greenspace Preservation Infill Development within close proximity to cities Tourist businesses Limited widening of roadway	 More detailed sub-area planning Example: Historical assessments New or revised local development regulations Example: Tree conservation Public Investments Example: Beautification projects Infrastructure Improvements Example: Planning pedestrian and bike trails beyond traffic barriers

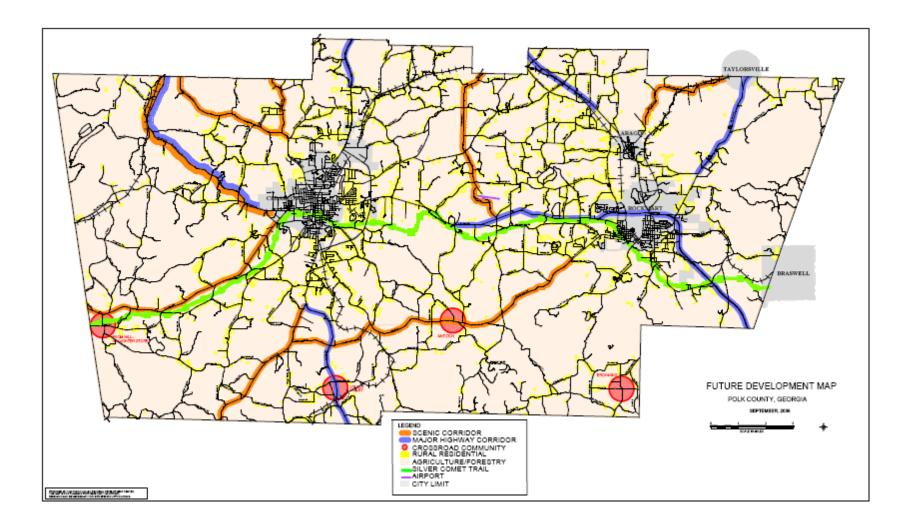
398- - 1 - 1008-202	Future Developr	nent Map Narrative
and the second	Jurisdiction	a: Polk County
	Character A	Area: Industrial
	Quality Community Objectives	Implementation Measures
Description Land used in higher intensity manufacturing, assembly, processing activities where noise,	Development Patterns Infill development Resource Conservation Heritage preservation Open space preservation Environmental protection Social and Economic Development Growth Preparedness Appropriate businesses	More detailed sub-area planning Use industrial and small industry parks; have mix of small and large industryNew or revised local development regulations: Require percentage of openspace on siteIncentives: Tax breaks for incubators and small business
 particulate matter, vibration, smoke, dust, gas, fumes, odors, radiation, or other nuisance characteristics are not contained on-site. <u>Development Strategies and Policies</u> Encourage greater mix of uses (such as retail and services to serve industry employees) to reduce automobile reliance/use on site. Near airports, railroad lines, and highways. Infill Development Rehab old sites 	Employment options <u>Governmental Relations</u> Regional cooperation <u>Land Uses</u> Heavy Industrial Light Industrial	 Full of class for inclusions and small outsidess for reuse and site cleanup Public Investments: Install high-speed internet, provide alternative access roads Infrastructure Improvements: Maintain and upgrade roads, install traffic lights, improve sewer/water

	Future Developm	ent Map Narrative
	Jurisdiction: Polk County Character Area: Rural Residential	
	Quality Community Objectives	Implementation Measures
	Development Patterns Sense of place <u>Resource Conservation</u> Open space preservation Environmental protection	More detailed sub-area planning Preserve rural features and limit residential development New or revised local development regulations:
Description Rural, undeveloped land likely to face development pressures for lower density (one unit per two+ acres) residential development. Typically will have low pedestrian orientation and access, very large lots, open space, pastoral views, high degree of building separation.	Social and Economic Development Appropriate businesses Governmental Relations Local self-determination Regional cooperation Land Uses	Require preservation of open space, trees, limit commercial and residential development Public Investments Public parks and greenspace/ trails to connect Residential and small stores
 <u>Development Strategies and Policies</u> Maintain rural atmosphere with new residential development by: Permitting rural cluster or conservation subdivision design that incorporate significant amounts of open space. Encourage compatible architecture styles that maintain regional rural character, without "franchise" or "corporate" architecture. Wherever possible, connect to regional network of greenspace and trails, available to pedestrians, bicyclists, and equestrians. Can be designed for greater pedestrian orientation and access, more character with attractive clustering of buildings 	Residential Limited Commercial Agricultural	Infrastructure Improvements: Improve water and sewer, extend where practicable

Future Develop	pment Map Narrative
Jurisdictio	on: Polk County
Character Area	a: Agricultural/ Forest
Quality Community Objectives	Implementation Measures
Resource Conservation Heritage preservation Open space preservation Environmental protection Governmental Relations Local self-determination Limited subdivisions, commercial, and Industrial development.	 More detailed sub-area planning Restrict development and rural preserve characteristics New or revised local development regulations: Restrict commercial and residential development Public Investments Public land as open space, recreation areas Infrastructure Improvements Use utility siting to control growth
	Jurisdiction Character Area Quality Community Objectives Resource Conservation Heritage preservation Open space preservation Environmental protection Governmental Relations Local self-determination Land Uses Limited subdivisions, commercial, and

I I I I I I I I I I I I I I I I I I I	Future Developm	ent Map Narrative
	Jurisdiction: Polk County Character Area: <u>Crossroad Community</u>	
	Quality Community Objectives	Implementation Measures
Description Historic Communities, Unincorporated, at Intersection of Main Thoroughfares Development Strategies and Policies • Similar Guidelines as for Rural Residential Community Concerns	Development Patterns Sense of place Resource Conservation Heritage preservation Open space preservation Environmental protection Governmental Relations Local self-determination Land Uses	Traditional Neighborhood Development principles, encourage commercial development in nodes Public Investments Example: Beautification projects, signage
	Agribusiness Rural Residential Commercial	

	Future Developm	ent Map Narrative
	Jurisdiction:	Polk County
	Character Area: Silver Comet Trail	
PAILONG Maketa Baseta	Quality Community Objectives	Implementation Measures
	Development Patterns Traditional neighborhood Sense of place Transportation alternatives Regional identity	More detailed sub-area planning Study more ways to connect to the trail New or revised local development regulations Mandatory sidewalks in new developments
Description	Resource Conservation	
 This wide, paved trail can be used by walkers, bikers, skaters and horses in some areas. Currently, more than 36 miles have been completed Since the trail is part of the "rails to trails" project, the grade never exceeds 2%, making it relatively easy no matter what type of power you are using. Development Strategies and Policies Linking Silver Comet Trail into community bike/ped networks Set aside land for pedestrian and bicycle connections between schools, churches, recreation areas, city centers, residential neighborhoods and commercial areas. 	Open space preservation: Environmental protection Social and Economic Development Appropriate businesses Governmental Relations Regional cooperation <u>Land Uses</u> Recreation	Public Investments Streetscaping



	Future Developm	nent Map Narrative
	Jurisdicti	ion: Aragon
	Character Area: Co	ommercial and Office
	Quality Community Objectives	Implementation Measures
Description Characterized by high degree of access by vehicular traffic and transit if applicable; on-site parking; low degree of open space; moderate floor-area ratio. Includes, auto-related businesses, restaurants, convenience stores, offices. Development Strategies and Policies • Retro-fit unattractive or vacant buildings by: • Creating a shopping "square" around a smaller internal parking lot. • Upgrading appearance of existing older commercial buildings • Reconfiguring parking lot and circulation routes for automobiles. • Providing pedestrian and bicycling amenities • Adding landscaping, trees in parking lots for shade, runoff control. • Pervious paving, buffers, mixed use	Social and Economic Development Appropriate businesses Employment options Educational opportunities <u>Governmental Relations</u> Local self-determination Regional cooperation Land Uses Commercial Mixed-Use	 More detailed sub-area planning Example: restrict area to be developed commercially New or revised local development regulations Example: Building Design requirements – landscaping etc. Incentives: Developer variances for preserving trees, using pervious asphalt Public Investments Example: Law enforcement to patrol areas of openspace, trails that connect commercial with residential Infrastructure Improvements Example: Maintain stormwater drains

	Future Develop	ment Map Narrative
	Jurisdict	ion: Aragon
	Character Area: School, Government, Institutional	
	Quality Community Objectives	Implementation Measures
Description Municipal Buildings, Schools, Libraries, Cemeteries	Development Patterns Infill development Social and Economic Development Appropriate businesses Governmental Relations Local self-determination Regional cooperation Land Uses	More detailed sub-area planning Maintain historical or cultural features of older school or government building while rehabbing for current needs New or revised local development regulations: Infill and reuse guidelines Incentives
 <u>Development Strategies and Policies</u> Design, Maintenance Guidelines Access for Bike, Pedestrian, Transit Link to Open Spaces Where Possible 	Government Buildings	 Public Investments: Connect to parks, trails for walkability, open to public Infrastructure Improvements Maintain and patrol

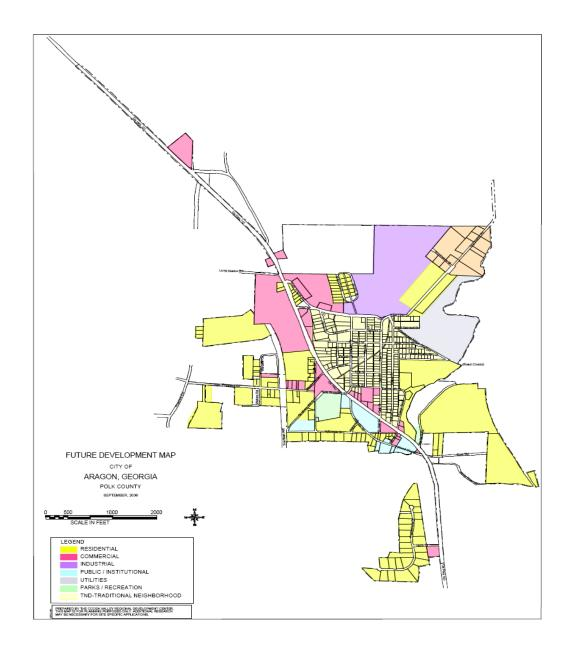
- 446 	Future Develo	pment Map Narrative
and all all all all all all all all all al	Jurisdi	ction: Aragon
	Character Area: Industrial	
	Quality Community Objectives	Implementation Measures
Description Land used in higher intensity manufacturing, assembly, and processing. Development Strategies and Policies Encourage greater mix of uses (such as retail and services to serve industry employees) to reduce automobile reliance/use on site. -Want to seek industries that are not harmful to the environment	Development Patterns Infill development Resource Conservation Environmental protection Social and Economic Development Growth Preparedness Appropriate businesses Employment options Land Uses Industrial	 More detailed sub-area planning Use industrial and small industry parks; have mix of small and large industry New or revised local development regulations: Require percentage of openspace on site Incentives: Tax breaks for incubators and small business for reuse and site cleanup Public Investments: Install high-speed internet, provide alternative access roads Infrastructure Improvements: Maintain and upgrade roads, install traffic lights, improve sewer/water

	Future Develo	opment Map Narrative	
	Jurisdiction: Aragon		
	Character Area: Residential		
	Quality Community Objectives	Implementation Measures	
	Development Patterns Traditional neighborhood Infill development Sense of place	More detailed sub-area planning: Preserve traditional and historic features while adapting for current use	
DescriptionPost WWII housing. Area where typical types of suburban residential subdivision development have occurred. Are within proximity to a public water network. Low pedestrian orientation, little or no transit, high open space, high to moderate degree of building separation, predominantly residential. Post- WWII.Development Strategies and Policies • Retrofit to meet traditional neighborhood development principles.• Creating walkable neighborhood focal points by locating schools, community centers, commercial activity centers at suitable locations • Use traffic calming improvements, sidewalks, interconnections • Accessory housing units, or new well-designed, small-scale infill multifamily residences to increase density and income diversity.	Social and Economic Development Growth Preparedness Appropriate businesses Employment options Housing choices Educational opportunities <u>Governmental Relations</u> Local self-determination Regional cooperation Land Uses Residential	 New or revised local development regulations: Preservation, rehabilitation, and infill guidelines Incentives Tax incentives or variances Public Investments Sidewalks, beautification projects Infrastructure Improvements: Improve existing water and sewer, provide high speed internet, transit 	

	Future Developm	ent Map Narrative
	Jurisdiction: Aragon	
R	Character Area: Stable Traditional Neight	borhood/Traditional or Historic Residential
	Quality Community Objectives	Implementation Measures
TAPATA	Development Patterns Traditional neighborhood Infill development Sense of place Regional identity Resource Conservation	More detailed sub-area planning: Preserve traditional and historic features while adapting for current use New or revised local development regulations: Preservation, rehabilitation, and infill
DescriptionA neighborhood having relatively well-maintainedhousing, possess a distinct identity througharchitectural style, lot and street design, and hashigher rates of home-ownership. Location neardeclining areas of town may cause thisneighborhood to decline over time. Built on gridpattern, pre-WWII housing, sidewalks, smallyards.Development Strategies and Policies• Reinforce stability by encouraginghomeownership and maintenance or upgrade ofexisting properties.• Vacant properties in the neighborhood offer anopportunity for infill development of new,architecturally compatible housing.	Resource Conservation Heritage preservation Social and Economic Development Growth Preparedness Appropriate businesses Employment options Housing choices Educational opportunities Governmental Relations Local self-determination Regional cooperation	 Preservation, rehabilitation, and infill guidelines Incentives Tax incentives or variances Public Investments Sidewalks, beautification projects Infrastructure Improvements: Improve existing water and sewer, provide high speed internet, transit
 Include well-designed new neighborhood activity center at appropriate locations, which would provide a focal point Strong pedestrian and bicycle connections for residents 		

	Future Developm	ent Map Narrative
	Jurisdiction: Aragon	
	Character Area: Transportat	ion, Communication, Utilities
	Quality Community Objectives	Implementation Measures
	Development Patterns Transportation alternatives Resource Conservation	More detailed sub-area planning New or revised local development regulations
	Environmental protection Social and Economic Development Growth Preparedness	Incentives
Description	Appropriate businesses	Public Investments
 Includes electricity, water, telephone systems as well as road crew sites. Rights-of-way Corridors. <u>Suggested Development Plan</u>: Keep up Appropriate Setbacks, Access Roads for Maintenance 	Appropriate businesses Employment options <u>Governmental Relations</u> Local self-determination Regional cooperation <u>Land Uses</u> T, C, U	Public Investments WiFi to commercial, residential, downtown areas etc Infrastructure Improvements Improve existing water, sewer, utilities

	Future Developr	nent Map Narrative
	Jurisdiction: Aragon Character Area: Linear Greenspace, Parks, Recreation	
R 19 17 2005	Development PatternsSense of placeRegional identityResource ConservationHeritage preservation:Open space preservation:Environmental protection	More detailed sub-area planning Example: Highlight areas with historical significance New or revised local development regulations Example: Certain amount of area in development to be preserved as greenspace
Description Area of protected open space that follows natural and manmade linear features for recreation, transportation and conservation purposes and links ecological, cultural and recreational amenities. Greenways can provide safe, efficient pedestrian linkages and at the same time give users an	Social and Economic Development Growth Preparedness <u>Governmental Relations</u> Local self-determination Regional cooperation <u>Land Uses</u> Recreation	IncentivesLand in conservation easements would provide rental paymentPublic InvestmentsExample: park maintenance, patrolsInfrastructure Improvements
 opportunity to enjoy the natural environment. Properly designed greenways can serve as an alternative transportation network <u>Development Strategies and Policies</u> Linking greenspaces into a pleasant network of greenways Set aside land for pedestrian and bicycle connections between schools, churches, recreation areas, city centers, residential neighborhoods and commercial areas. 		Example: Renovating park equipment



	Future Develop	ment Map Narrative	
	Jurisdiction: Cedartown		
	Character Area: Linear G	reenspace, Parks, Recreation	
	Quality Community Objectives	Implementation Measures	
The 17 (2005	Resource Conservation Open space preservation Environmental protection Social and Economic Development Growth Preparedness Governmental Relations Local self-determination	More detailed sub-area planning Example: Highlight areas with historical significance New or revised local development regulations Example: Certain amount of area in development to be preserved as greenspace	
Description Area of protected open space that follows natural	Regional cooperation	Incentives Land in conservation easements would provide	
and manmade linear features for recreation, transportation and conservation purposes and links ecological, cultural and recreational	Land Uses	rental payment	
amenities. Greenways can provide safe, efficient pedestrian	Recreation	Public Investments Example: park maintenance, patrols	
linkages and at the same time give users an opportunity to enjoy the natural environment. Properly designed greenways can serve as an alternative transportation network	Open space	Infrastructure Improvements Example: Renovating park equipment	
 <u>Development Strategies and Policies</u> Linking greenspaces into a pleasant network of greenways Set aside land for pedestrian and bicycle connections between schools, churches, recreation 			
areas, city centers, residential neighborhoods and commercial areas.			

Jurisdiction: C Character Area: Comm Quality Community Objectives	
	nercial and Office
Ouality Community Objectives	
	Implementation Measures
Infill developmentEDescriptionTransportation alternativesCharacterized by high degree of access by vehicular traffic and transit if applicable; on-site parking; low degree of open space; moderate floor-area ratio. Includes strip malls, big-box retail, auto-related businesses, restaurants, convenience stores, and offices.Employment options Housing choicesUDevelopment Strategies and Policies 	Aore detailed sub-area planning Example: restrict area to be developed ommercially New or revised local development regulations Example: Building Design requirements – andscaping etc. Uniform building code county-wide ncentives: Developer variances for preserving trees, using ervious asphalt Public Investments Example: Law enforcement to patrol areas of penspace, trails that connect commercial with esidential Infrastructure Improvements Example: Maintain stormwater drains

dealitie)	Future Developm	nent Map Narrative
	Jurisdiction: Cedartown Character Area: Historic District	
	Development Patterns Infill development Sense of place <u>Resource Conservation</u> Heritage preservation	More detailed sub-area planning Example: Heritage-based planning New or revised local development regulations Example: Streetscape requirements
DescriptionHistoric district or area containing features, landmarks, civic or cultural uses of historic interest. Characteristics may vary.Development Strategies and Policies: •Protect historic properties from demolition, encourage rehabilitation with appropriate incentives, including National Register of Historic places designation, tied to eligibility for tax incentive programs.• Historic properties should be maintained or rehabilitated/ restored (see Secretary of the Interior's Standards for Rehabilitation).• New development should fit historic scale and architectural design • Pedestrian access and open space should be provided• Linkages to regional greenspace/ trail system	Environmental protection <u>Social and Economic Development</u> Growth Preparedness Appropriate businesses <u>Governmental Relations</u> Local self-determination Regional cooperation <u>Land Uses</u> Commercial Residential	 Incentives: Variances granted for infill, preservation/ Free wifi access Public Investments Example: Beautification projects Create/ Empower Historic Preservation Commission Infrastructure Improvements Example: Public technology, transit

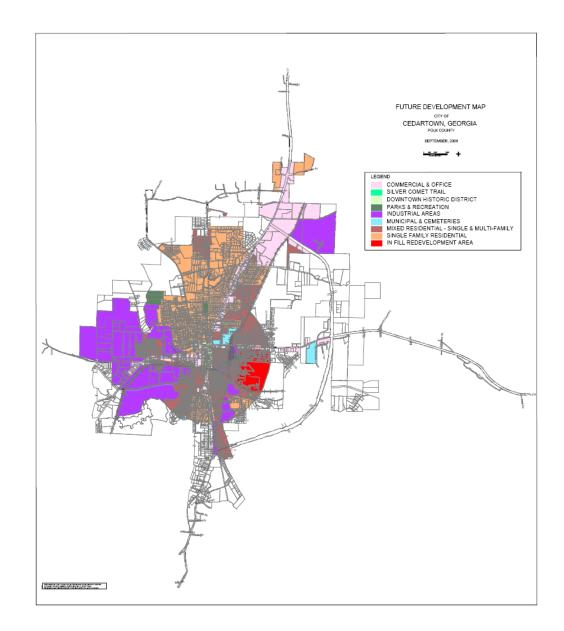
1. 300 m	Future Develo	opment Map Narrative	
	Jurisdic	tion: Cedartown	
	Character	Character Area: Industrial	
	Quality Community Objectives	Implementation Measures	
Description Land used in higher intensity manufacturing, assembly, processing activities where noise, particulate matter, vibration, smoke, dust, gas, fumes, odors, radiation, or other nuisance characteristics are not contained on-site. Development Strategies and Policies: Encourage greater mix of uses (such as retail and services to serve industry employees) to reduce automobile reliance/use on site.	Development Patterns Infill development Resource Conservation Heritage preservation Open space preservation Environmental protection Social and Economic Development Growth Preparedness Appropriate businesses Employment options Educational opportunities Governmental Relations Local self-determination Regional cooperation Land Uses Industrial	 More detailed sub-area planning Use industrial and small industry parks; have mix of small and large industry New or revised local development regulations: Require percentage of openspace on site Uniform building code county-wide Incentives: Tax breaks for incubators and small business for reuse and site cleanup Public Investments: Install high-speed internet, provide alternative access roads Infrastructure Improvements: Maintain and upgrade roads, install traffic lights, improve sewer/water 	

	Future Develo	ppment Map Narrative
	Jurisdiction: Cedartown Character Area: Residential (Single Family)	
	Quality Community Objectives	Implementation Measures
	Development Patterns Traditional neighborhood Infill development <u>Resource Conservation</u> Open space preservation	More detailed sub-area planning: Preserve traditional and historic features while adapting for current use
Description	Environmental protection	New or revised local development regulations:
 Post WWII housing. Area where typical types of suburban residential subdivision development have occurred. Are within proximity to a public water network. Low pedestrian orientation, little or no transit, high open space, high to moderate degree of building separation, predominantly residential. Post- WWII. <u>Development Strategies and Policies</u> Retrofit to meet traditional neighborhood development principles. Creating walkable neighborhood focal points by locating schools, community centers, commercial activity centers at suitable locations Use traffic calming improvements, sidewalks, interconnections Accessory housing units, or new well-designed, small-scale infill multifamily residences to increase density and income diversity. 	Social and Economic Development Growth Preparedness Governmental Relations Local self-determination Regional cooperation Land Uses Residential Commercial Mixed-Use	 Preservation, rehabilitation, infill guidelines and emphasis Update building and nuisance codes Incentives Tax incentives or variances Public Investments Sidewalks, beautification projects Infrastructure Improvements: Improve existing water and sewer, provide high speed internet, transit

	Future Developm	ent Map Narrative	
	Jurisdiction: Cedartown		
	Character Area: Multi-Family Housing or Mixed		
	Quality Community Objectives	Implementation Measures	
Description New housing for multiple families, many units per acre. Development Strategies and Policies • Retrofit to meet traditional neighborhood development principles. • Creating walkable neighborhood focal points by locating schools, community centers, commercial activity centers at suitable locations • Use traffic calming improvements, sidewalks, interconnections • Accessory housing units, or new well-designed, small-scale infill multifamily residences to	Development Patterns Infill development Transportation alternatives Resource Conservation Open space preservation Environmental protection Social and Economic Development Growth Preparedness Governmental Relations Local self-determination Regional cooperation Land Uses Residential	More detailed sub-area planning Example: Traditional Neighborhood Development principles New or revised local development regulations Example: Streetscape requirements Number of people per unit Uniform building code Incentives: For infill, rehabilitation, open space Public Investments Example: Beautification projects Infrastructure Improvements Example: Public technology, transit	
increase density and income diversity.		Connect to parks and trails	

	Future Developm	ent Map Narrative
	Jurisdiction: Cedartown	
	Character Area: S	Silver Comet Trail
	Quality Community Objectives	Implementation Measures
	Development Patterns Traditional neighborhood Sense of place	More detailed sub-area planning Study more ways to connect to the trail
	Transportation alternatives Regional identity	New or revised local development regulations Mandatory sidewalks in new developments
Description	Resource Conservation	Public Investments
This wide, paved trail can be used by walkers, bikers, skaters and horses in some areas. Currently, more than 36 miles have been completed Since the trail is part of the "rails to trails" project, the grade never exceeds 2%, making it relatively easy no matter what type of power you are using.	Open space preservation: Environmental protection <u>Social and Economic Development</u> Appropriate businesses <u>Governmental Relations</u> Regional cooperation <u>Land Uses</u> Recreation	Streetscaping
Development Strategies and Policies		
 Linking Silver Comet Trail into community bike/ped networks Set aside land for pedestrian and bicycle connections between schools, churches, recreation areas, city centers, residential neighborhoods and commercial areas. 		

Picture not available	Future Development Map Narrative Jurisdiction: Cedartown Character Area: Cemetery	
	Quality Community Objectives	Implementation Measures
Description City-wide cemetery with ability to grow in the future. Development Strategies and Policies Maintenance and upkeep for the grounds and surrounding area.	Development Patterns Traditional neighborhood Sense of place Resource Conservation Open space preservation: Social and Economic Development Growth Preparedness Governmental Relations Local self-determination Land Uses Cemetery	Public Investments: - Need to implement landscape plan. Infrastructure improvements: - Cemetery needs a fence on the property line with the city street right of way.



	Future Development Map Narrative		
	Jurisdiction: Rockmart		
	Character Area: Commercial and Office		
	Quality Community Objectives	Implementation Measures	
DescriptionCharacterized by high degree of access by vehicular traffic and transit if applicable; on-site parking; low degree of open space; moderate floor-area ratio. Includes strip malls, big-box retail, auto-related businesses, restaurants, convenience stores, and offices.Development Strategies and Policies• Retro-fit unattractive or vacant bldgs by: • Creating a shopping "square" around a smaller internal parking lot.• Upgrading appearance of existing older commercial buildings• Reconfiguring parking lot and circulation routes for automobiles.• Providing pedestrian and bicycling amenities • Adding landscaping, trees in parking lots for shade, runoff control.• Pervious paving, buffers, mixed use	Development Patterns Infill development Social and Economic Development Growth Preparedness Appropriate businesses Employment options Governmental Relations Local self-determination Land Uses Commercial	 More detailed sub-area planning Example: restrict area to be developed commercially New or revised local development regulations Example: Building Design requirements – landscaping etc. Incentives: Developer variances for preserving trees, using pervious asphalt Public Investments Example: Law enforcement to patrol areas of openspace, trails that connect commercial with residential Infrastructure Improvements Example: Maintain stormwater drains 	

AR CANASS	Future Development Map Narrative		
	Jurisdiction: Rockmart Character Area: Historic District		
	Development Patterns Traditional neighborhood Sense of place Transportation alternatives Regional identity Resource Conservation	More detailed sub-area planning Example: Heritage-based planning New or revised local development regulations Example: Streetscape requirements	
	Description Historic district or area containing features, landmarks, civic or cultural uses of historic interest. Characteristics may vary. <u>Development Strategies and Policies</u> Protect historic properties from demolition, encourage rehabilitation with appropriate incentives, including National Register of Historic places designation, tied to eligibility for tax incentive programs. • Historic properties should be maintained or rehabilitated/ restored (see Secretary of the Interior's Standards for Rehabilitation). • New development should fit historic scale and architectural design • Pedestrian access and open space should be provided • Linkages to regional greenspace/ trail system	Resource Conservation Heritage preservation Open space preservation Environmental protection Social and Economic Development Appropriate businesses Employment options Housing choices Governmental Relations Local self-determination Regional cooperation Land Uses Commercial Residential	 Incentives: Variances granted for infill, preservation/ Free wifi access Public Investments Example: Beautification projects Create/ Empower Historic Preservation Commission Infrastructure Improvements Example: Public technology, transit

Description Municipal Buildings, Schools, Libraries, Cemeteries Development Strategies and Policies 0. Design, Maintenance Guidelines 0. Access for Bike, Pedestrian, Transit 0. Link to Open Spaces Where Possible	Future Development Map Narrative		
	Jurisdiction: Rockmart Character Area: School, Government, Institutional		
	<u>Development Patterns</u> Transportation alternatives <u>Social and Economic Development</u> Growth Preparedness Educational opportunities	More detailed sub-area planning Maintain historical or cultural features of older school or government building while rehabbing for current needs	
		New or revised local development regulations: Infill and reuse guidelines	
	Land Uses	Incentives	
	Institutional	Public Investments: Connect to parks, trails for walkability, open to public	
		Infrastructure Improvements Maintain and patrol	

2000 Land 100 Land 10	Future Development Map Narrative				
	Jurisdiction: Rockmart				
	Characte	r Area: Industrial			
	Quality Community Objectives	Implementation Measures			
Description Land used in higher intensity manufacturing, assembly, processing activities where noise, particulate matter, vibration, smoke, dust, gas, fumes, odors, radiation, or other nuisance characteristics are not contained on-site. Development Strategies and Policies Encourage greater mix of uses (such as retail and services to serve industry employees) to reduce automobile reliance/use on site.	Development Patterns Infill development Sense of place Regional identity Resource Conservation Environmental protection Social and Economic Development Growth Preparedness Appropriate businesses Governmental Relations Local self-determination Regional cooperation Industrial	 More detailed sub-area planning Use industrial and small industry parks; have mix of small and large industry New or revised local development regulations: Require percentage of openspace on site Incentives: Tax breaks for incubators and small business for reuse and site cleanup Public Investments: Install high-speed internet, provide alternative access roads Infrastructure Improvements: Maintain and upgrade roads, install traffic lights, improve sewer/water 			

	Future Developm	nent Map Narrative			
	Jurisdiction: Rockmart				
	Character Area: Stable Tradit	tional Neighborhood/Inner-City			
	Quality Community Objectives	Implementation Measures			
DescriptionA neighborhood having relatively well-maintained housing, possess a distinct identity through architectural style, lot and street design, and has higher rates of home-ownership. Location near declining areas of town may cause this neighborhood to decline over time. Built on grid pattern, pre-WWII housing, sidewalks, small yards.Development Strategies and Policies • Reinforce stability by encouraging homeownership and maintenance or upgrade of existing properties.• Vacant properties in the neighborhood offer an opportunity for infill development of new, architecturally compatible housing.• Include well-designed new neighborhood activity center at appropriate locations, which	Development Patterns Traditional neighborhood Infill development Sense of place Transportation alternatives Regional identity Resource Conservation Heritage preservation Open space preservation Environmental protection Social and Economic Development Growth Preparedness Appropriate businesses Employment options Housing choices Educational opportunities Governmental Relations Local self-determination Regional cooperation	 More detailed sub-area planning: Preserve traditional and historic features while adapting for current use New or revised local development regulations: Preservation, rehabilitation, infill guidelines and emphasis Incentives Tax incentives or variances Public Investments Sidewalks, beautification projects Infrastructure Improvements: Improve existing water and sewer, provide high speed internet, transit 			
would provide a focal pointStrong pedestrian and bicycle connections for residents					

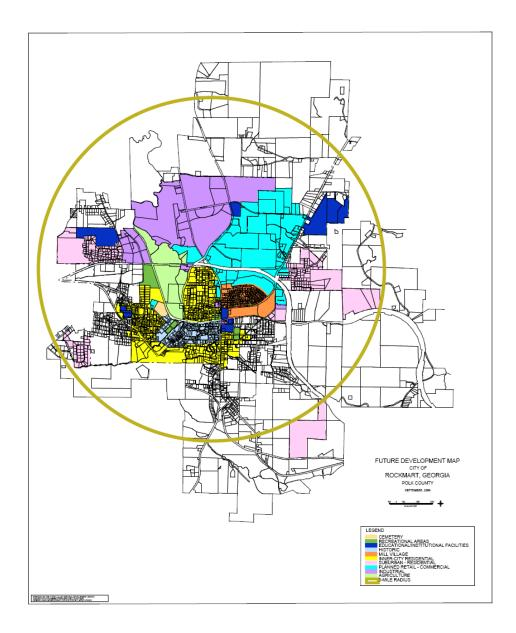
and the second second	Future Development Map Narrative				
	Jurisdiction: Rockmart				
	Character Area: Suburban Residential				
	Quality Community Objectives	Implementation Measures			
Description Area where typical types of suburban residential subdivision development have occurred. Are within proximity to a public water network. Low pedestrian orientation, little or no transit, high open space, high to moderate degree of building separation, predominantly residential. Post-WWII. Development Strategies and Policies • Retrofit to meet traditional neighborhood development principles. • Creating walkable neighborhood focal points by locating schools, community centers, commercial activity centers at suitable locations • Use traffic calming improvements, sidewalks, interconnections • Accessory housing units, or new well-designed, small-scale infill multifamily residences to increase density and income diversity.	Development Patterns Traditional neighborhood Sense of place Resource Conservation Environmental protection Social and Economic Development Growth Preparedness Appropriate businesses Employment options Housing choices Educational opportunities Governmental Relations Local self-determination Regional cooperation Land Uses Residential Light Commercial	More detailed sub-area planning Example: Traditional Neighborhood Development principlesNew or revised local development regulations Example: Streetscape requirementsIncentives: For infill, rehabilitationPublic Investments Example: Beautification projectsInfrastructure Improvements Example: Public technology, transit			

	Future Develo	pment Map Narrative			
	Jurisdiction: Rockmart Character Area: Agricultural/ Forest				
	Quality Community Objectives	Implementation Measures			
Description Lands in open, cultivated state or sparsely settled, woods, farms. Development Strategies and Policies Maintain rural character by: • Strictly limiting new development. • Protecting farmland and open space • Promoting use of conservation easements by land owners • Limit residential subdivisions, require cluster or conservation subdivision design, architecture that maintains rural character. • Widen roadways only when absolutely necessary. • Carefully design the roadway alterations to minimize visual impact • Promote these areas as passive-use tourism, recreation	Development Patterns Sense of place Resource Conservation Open space preservation Governmental Relations Local self-determination Regional cooperation Land Uses Agribusiness	 More detailed sub-area planning Restrict development and rural preserve characteristics New or revised local development regulations: Restrict commercial and residential development Incentives: Public Investments Public Investments Public land as open space, recreation areas Infrastructure Improvements Use utility siting to control growth 			

Picture not available	Future Developm	ent Map Narrative				
ricture not available	Jurisdiction: Rockmart					
	Character A	rea: Cemetery				
	Quality Community Objectives	Implementation Measures				
	Development Patterns	Public Investments				
Description	Traditional neighborhood	Nood to implement landscore rice				
Description	Sense of place Resource Conservation	- Need to implement landscape plan. Infrastructure improvements:				
City-wide cemetery with ability to grow in the	Open space preservation:	- Cemetery needs a fence on the property line				
future.	Social and Economic Development	with the city street right of way.				
	Growth Preparedness					
Development Strategies and Policies	Governmental Relations					
	Local self-determination					
• Maintenance and upkeep for the grounds	T 1 T T	4				
and surrounding area.	Land Uses					
	Cemetery					

	Future Develop	nent Map Narrative		
	Jurisdiction: Rockmart			
	Character Area: Regiona	Activity Center/ Recreation		
CERCIAN CONTRACTOR	Quality Community Objectives	Implementation Measures		
	<u>Development Patterns</u> Sense of place <u>Resource Conservation</u> Open space preservation <u>Governmental Relations</u>	Public Investments - Feasibility study on construction of new city- wide facility.		
Description	Local self-determination Regional cooperation			
Includes: parks, ball fields, playgrounds, ect	Land Uses	Infrastructure Improvements		
 <u>Development Strategies and Policies</u> Provide bike lanes or wide curb lanes to encourage bicycling and provide additional safety, provide conveniently located, bicycle parking at retail and office destinations and in multi-family dwellings. Design should be very pedestrian oriented, with strong, walkable connections between different uses. Include direct connections to nearby networks of greenspace or trails, available to pedestrians, bicyclists, and equestrians for both tourism and recreation purposes. 	Recreation	- Facility would be comprehensive, baseball, soccer, tennis, swimming.		

	Future Development Map Narrative				
Picture not available	Jurisdiction: Rockmart Character Area: Mill Village				
	Quality Community Objectives	Implementation Measures			
DescriptionMill Village is a residential area around a factory or "Mill" containing features, landmarks, and civic or cultural uses of historic interest.Development Strategies and PoliciesProtect historic properties from demolition; encourage rehabilitation with appropriate 	Development Patterns Traditional neighborhood Infill development Sense of place Transportation alternatives Regional identity Resource Conservation Heritage preservation: Environmental protection Social and Economic Development Appropriate businesses Housing choices Governmental Relations Local self-determination Regional cooperation	 More detailed sub-area planning Example: Heritage-based planning New or revised local development regulations Example: Streetscape requirements Incentives: Variances granted for infill, preservation/ Free wifi access Public Investments Example: Beautification projects Create/ Empower Historic Preservation Commission Infrastructure Improvements Example: Public technology, transit 			



SUMMARY OF SHORT-TERM WORK PROGRAM							
	Polk County						
Top Issues to Address per Planning Category	Project Description	Timeline	Responsible Party	Cost Estimate	Funding Source		
Population Change							
1. Education: The county's drop-out rate in our schools is unacceptably high and needs	A. Mentor program for elementary	2007- 2011	Family Connection	\$25,000	Grant		
to be addressed. Those considering dropping out of school before graduation should be reminded of the	B. Mentor program for high school	2007- 2011	Family Connection	\$25,000	Grant		
graduation should be reminded of the importance of education. Without proper education, we simply add to the relief rolls of the county because those without good educations will not be able to secure good jobs in the commercial or industrial sectors. 2. Quality of life issues always come into play as a community assesses its present situation and begins to plan for its future. Items such as recreation, both active and passive, libraries, the arts, health, and other quality of life issues must receive the same attention as other issues.	C. Anti drug & alcohol program campaign	2007- 2011	Family Connection	\$10,000	Grant & Drug Courts		
	D. Family learning center promotes GED	2007- 2011	Coosa Valley Tech	\$200,000	Local donations Grant		
	A. Promote agriculture	2007- 2011	Extension Agency	\$25 million	State & federal		
	B. Expansion of Polk Medical& recruitment of doctors	2007- 2011	Redmond Regional	\$200 million	Grants		
	C. Expansion of Health Dept	2007- 2008	County Board Of Health	\$500,000 + \$3,000 land purchase	Grant		
	D. Promote passive recreation (Silver Comet Trail, Hendrix Road Property	2007- 2011	GA land Cons	\$5,000	State GA Land Cons Program		
3. A growing population means greater demand on infrastructure, and more	A. target first phase of plan for sewer expansion Development	2007	Polk Co Water Sewer	\$50,000 consultant	Grants & Loans		

attention to keeping the infrastructure	B. Install appropriately sized	2008-	Developer	\$20 million	Grants &
up to date. Water availability is good	water mains based on plan	2011			Loans
now, but will need expansion. Public					
sewerage greatly needs expansion. The	C. County should adopt	2007	County	\$1,500	General Fund
County will have to try to piecemeal	development regulations		Commission		
sewerage expansion as it can		2007	<u> </u>	0	
financially. This issue	D. All county entities shall	2007-	County	0	
may be the most expensive issue we	follow the Comprehensive	2011			
will face in the next twenty years. A	Plan				
start					
needs to be made now to acquire					
additional right-of-way for roads where					
the					
existing right-of-way is insufficient,					
and to plan for future roads					
development and acquisition of					
necessary right of way.					

SUMMARY OF SHORT-TERM WORK PROGRAM					
Top Issues to Address per Planning Category	Project Description	Timeline	Responsible Party	Cost Estima te	Funding Source
Economic Development					
1. Lack of employment for skilled labor. The community has a high number of low-skill	A. Addressed by Education activities	2007- 2011	Family Connection	\$10,00 0	Grant
jobs. Skilled jobs are needed to diversify the work force and economy and to provide employment to those moving	B. Certified literate commission	2007- 2011	Family Connection	\$50,00 0	Grant
into the County and its cities in increasingly expensive developments.	C. Chamber & Economic Dev Authority need to encourage high skill businesses	2007- 2011	Chamber	\$70,00 0	Tax base
	D. Selective industrial recruitment of environment friendly industries	2007- 2011	Chamber	\$5,000	Tax base
2. Increase the tax base. Industrial and commercial growth must be encouraged and recruited heavily to keep pace with the residential population. Residential development alone cannot sustain taxation necessary to meet the demand for services.	A. Encourage mixed use development	2007- 2011	County	\$5,000	Tax base
3. Strategy:Promote the entire community as a tourist destination.	A. County wide ordinance with strict enforcement on appearance	2007- 2011	County	\$5,000	Grants Magistra te fine

 Promote the downtown areas with marketing and festivals and events. Promote the Silver Comet 	B. Beautify identified scenic corridors	2007- 2011	Keep Polk Beautiful	\$5,000	Grant Magistra te fine
Trail. Discussions have already been undertaken relative to a US Highway 27 Corridor that will be promoted from Tennessee to Florida as an alternate to Interstate Highway 75. While promotion as part of this group is important, it is equally important for the County to promote itself and its natural and historic resources.	C. Cinco de Mayo celebration	2007- 2011	Hispanic Community	\$2,000	Tax Base
4. Pristine land/greenfields are being developed.	A. agri-business / promote agriculture	2007- 2011	GA Farm Bureau UGA	\$25,00 0	Grant State, Federal
	B. Develop regulations require green space	2007- 2011	County	0	
	C. Promote GA Land Conservation Program	2007- 2011	County	\$2,000	Grant
	D. Restrict growth in agriculture areas	2007- 2011	County	\$2,000	Grant
5. The community does not have a vision for economic development activities in the form of an economic development	A. Economic Development needs strategic plan	2007- 2011	County Commission	0	
strategic plan. Any such plan will require meaningful stakeholder input.	B. Economic Development update given at county commission meeting not work session	2007- 2011	Economic Development	0	

C. Publish Economic Development update in paper	2007- 2011	Economic Development	\$100	Tax Base

	SUMMARY OF SHORT-TERM WORK F	PROGRAM			
Top Issues to Address per Planning Category	Project Description	Timeline	Responsible Party	Cost Estimate	Funding Source
Natural Resources					
1. Community resources have not been mapped or compared to areas of future development.	A. Map community resources and compare them to future development.	2007- 2011	County	\$10,000	Tax Base
2. Best management practices shall be required as part of the development process. Encouraging best management practices covers numerous other areas.	A. Establish Best Management Practices	2007- 2011	County Developer	0	

SU	JMMARY OF SHORT-TERM WORK P	ROGRAM			
Top Issues to Address per Planning Category	Project Description	Timeline	Responsible Party	Cost Estimate	Funding Source
Cultural Resources					
1. Community resources have not been mapped or compared to areas of future development.	A. Map community resources and compare them to future development.	2007- 2011	County	\$10,000	Tax Base
2. Our community's resources must play a significant role in decision-making.	A. Develop a policy whereby the communities resources are apart of decision-making.	2007- 2011	County	0	
3. Our community's policies and regulations must allow for protection of community resources.	A. Develop a policy whereby the communities resources are apart of decision-making.	2007- 2011	County	0	
4. Best management practices should be encouraged or required as part of the development process.	A. Establish Best Management Practices	2007-2011	County	0	

SUMMARY OF SHORT-TERM WORK PROGRAM						
Top Issues to Address per Planning Category	Project Description	Timeline	Responsible Party	Cost Estimate	Funding Source	
Facilities and Services						
1. The relative costs of community services have not been considered or compared to different development types (open space/farmland; industrial/ commercial; residential).	A. Produce a study that would consider the cost costs of community services.	2007- 2011	County	\$10,000	Grant	
2. The future costs of providing services at current growth rates and for the same types of development patterns have not been considered.	A. Study future costs of providing services at current growth rates.	2007- 2011	County	\$10,000	Grant	
3. The costs of providing community services for new development need to be assessed and considered.	A. Study costs of providing community services for new development.	2007- 2011	County	\$10,000	Grant	
4. Our community does not place infrastructure to direct growth and development to identified areas and away from sensitive areas.	A. Produce Study	2007- 2011	County	\$10,000	Grant	

SUMMARY OF SHORT-TERM WORK PROGRAM					
Top Issues to Address per Planning Category	Project Description	Timeline	Responsible Party	Cost Estimate	Funding Source
Housing					
1. There is no inventory of public and private land available for the development of future housing.	A. Inventory of public and private land available for the development of future housing.	2007- 2011	County	\$10,000	Grant
2. Our community does not have an inventory of vacant properties, properties owned by the county or other government agencies, and tax delinquent properties suitable for infill development.	A. Inventory of vacant properties, properties owned by the county or other government agencies, and tax delinquent properties suitable for infill development.	2007- 2011	County	\$10,000	Grant
3. Our community does not require or encourage new developments to reserve a percentage of proposed units for affordable housing.	A. Develop policy which encourages new developments to reserve a percentage of proposed units for affordable housing.	2007- 2011	County	\$10,000	Grant

SU	MMARY OF SHORT-TERM WO	RK PROGRA	AM		
Top Issues to Address per Planning Category	Project Description	Timeline	Responsible Party	Cost Estimate	Funding Source
Land Use					
1. Housing and commercial buildings in rural areas are not concentrated in small, well-planned nodes (i.e. villages with lots of intervening farmland or open space).	A. Adopt regulations	2007- 2011	County	0	
2. Our community does not have design guidelines to ensure appropriate new and infill development that complements the character of the community.	A. Adopt regulations	2007- 2011	County	0	
3. Community stakeholders are not involved in the community planning and development review process.	A. Encourage community stakeholders to be involved.	2007- 2011	County	0	
4. There are obvious inconsistencies in our community's development regulations.	A. Consistent development regulations	2007- 2011	County	0	

SUMMARY OF SHORT-TERM WORK PROGRAM						
Top Issues to Address per Planning Category	Project Description	Timeline	Responsible Party	Cost Estimate	Funding Source	
Transportation						
1. We do not have a comprehensive transportation study that includes parking, traffic and transit, both local and regional.	A. Develop comprehensive transportation study.	2007- 2011	County	\$20,000	General funds Grant	
2. The community does not offer a variety of potential parking solutions, including alternate, attended, shared, paid parking locations; such as industrial areas (off hours and weekends), church and school lots, etc., or alternative parking arrangements for commercial development as well as parking programs for in town neighborhoods (i.e., decals for residents, passes for resident guests)	A. Addressed in development regulations	2007- 2011	County	0		
3. We do not have enough on-street parking allowed in places where it can be safely provided, such as in downtown areas and pedestrian-retail districts.	A. Addressed in development regulations	2007- 2011	County	0		

SU	JMMARY OF SHORT-TERM WORK PR	OGRAM			
Top Issues to Address per Planning Category	Project Description	Timeline	Responsible Party	Cost Estimate	Funding Source
Intergovernmental Coordination					
1. There is little or no coordination with other local governments in order to protect environmentally sensitive areas, historic and cultural resources.	A. Needs to be coordination with other local governments in order to protect environmentally sensitive areas, historic and cultural resources.	2007- 2011	County	0	
2. Our community does not have any border agreements to address detailed questions of land use, access, property value and annexation procedures.	A. Establish good working with neighboring counties	2007- 2011	County	0	
3. There are inadequate efforts or programs to ensure that implementation of growth policy, developmental impacts and mitigation are addressed.	A. Ensure that implementation of growth policy, developmental impacts and mitigation are addressed.	2007- 2011	County	0	
4. There are inadequate efforts of programs to continue advocating public participation in growth policy formation and revision process.	A. Ensure that continued advocating public participation in growth policy formation and revision process.	2007- 2011	County	0	

SUMMARY OF SHORT-TERM WORK PROGRAM					
Top Issues to Address per Planning Category	Project Description	Timeline	Responsible Party	Cost Estimate	Funding Source
Other Issues					
1. Limit to 1 family per residence	A. rental property ordinance	2007- 2011	County	\$5,000	Tax Base
2. Adopt noise ordinance	A. Adopt Noise Ordinance	2007- 2011	County	\$5,000	Tax Base

	SUMMARY OF SHORT	-TERM WOR	K PROGRAM		
Top Issues to Address per Planning Category <u>Other Issues</u>	Project Description	Timeline	Responsible Party	Cost Estimate	Funding Source
3. Law Enforcement	A. Construct firing range	2007	County	\$50,000	General fund Confiscated funds
	B. Indoor firing training facility	2008	County	\$100,000	General fund Confiscated funds
4. Fire Department	A. Purchase fire truck	2009	County	\$180,000	General fund Grants
	B. Begin paid volunteer fire departments	2010	County	\$1 million	General fund Grants
	C. Fire service study location of stations	2008	County	\$40,000	General fund Grants
5. Fiber optic cable	A. Construct fiber optic cable for computers, internet	2011	County Dev Authority	\$2 million	General fund Grants
	B. Telephone wireless network	208-2011	County Dev Authority	\$1 million	General fund Grants

Polk County Report of Accomplishment

Economic Development						
Activity	Status	Explanation				
Support new commercial development along all major corridors and within other selected sites as provided by both the cities and county.	Underway					
Market current industrial parks through development organizations such as the GA Industrial Developers Association and other related organizations.	Underway					
Target industries for locations that provide the best match for current infrastructure and services offered by Cedartown.	Underway					
Focus industrial development recruitment efforts towards industries which use products or services offered by existing industry.	Underway					

Promote activities that provide for expansion and retention of existing industry.	Underway	
Promote utilization, preservation and development of scenic sites for tourism and other economic development.	Underway	Silver Comet Trail only
Encourage residential development in areas that can already be served with existing infrastructure and community facilities, such as water service, police and fire protection.	Not Accomplished	Need updated plan
Encourage residential subdivision development.	Not Accomplished	Need updated plan
Encourage planned unit developments.	Not Accomplished	Need updated plan

Natural and Historic Resources					
Activity	Status	Explanation			
Support GA Forestry Commission efforts in fire protection and forestry management.	Underway				
Study ordinance protecting areas defined as environmentally sensitive including, but not limited to wetlands, ground water recharge and watershed areas.	Not Accomplished	Still studying			
Continue to support the efforts for Cedar Creek's use as recreational.	Not Accomplished	Need a plan			
Conduct a preliminary survey of unincorporated Polk County to assess the completeness of the 1989-91 survey. Use the survey to determine the potential benefits of the historic properties, as well as to determine the threats to them.	Not Accomplished	Unfamiliar with this will research			
Incorporate updated survey data into the Polk County Land Use Maps.	Underway				

Survey omitted historic resources that meet the criteria for inclusion in the GA Historic Survey. Add the updated data into the existing survey.	Not Accomplished	Need find survey
Start a heritage education program in the county school system.	Underway	
Seek adaptive use plan and rehabilitation of the Van Wert Methodist Church, owned by the Polk County Historical Society.	Underway	

Community Facilities and Services					
Activity	Status	Explanation			
Upgrade and expand existing county services including but not limited to recreation and fire protection.	Underway				
Encourage recycling efforts throughout Polk County, as well as the cities.	Underway				
Encourage and support cultural activities and facilities such as theater, libraries and museums.	Underway				
Support recreation facilities for all the residents of the cities and county. Provide in-kind services community-wide.	Underway				
Participate in study of consolidation of law enforcement agencies.	Not Accomplished	No general agreement on how to accomplish			

Develop storm water control areas for Cedar Creek.	Accomplished	
Establish emergency alert systems, as well as setting up regular drills for emergency preparedness.	Complete	
Establish uniform education and training programs for the County Board of Adjustments.	Not Accomplished	Unaware of reason for this project
Encourage residential development in areas that can already be served with existing infrastructure and community facilities, such as water service, police, and fire protection.	Complete	
Utilize SCORP listings from GA DNR for recreational improvements	Postponed	Awaiting release of Federal funds

Explore and implement all existing state and federal beautification programs.	Complete
Encourage residential and industrial development in areas where infrastructure (water, sewer and highways) already exists.	Underway
Develop a capital improvement plan.	Underway
Provide for continued solid waste disposal for existing industry.	Complete
Further develop programs that provide partnership between schools and business such as these outlined by the Polk County 2000 Program.	Complete

	Housing	
Activity	Status	Explanation
Encourage residential development in areas that can already be served with existing infrastructure and community facilities, such as water service, police and fire protection.	Complete	
Encourage residential subdivision development.	Postponed	New development regulations being developed
Encourage planned unit developments.	Underway	

	Land Use	
Activity	Status	Explanation
Study and develop methods for designation and protection of prime agricultural lands for farming activities in Polk County.	Underway	

SUN	MMARY OF SHORT-TERM WORI	K PROGRA	AM		
	City of Aragon				
Top Issues to Address per Planning Category	Project Description	Timeline	Responsible Party	Cost Estimate	Funding Source
Population Change					
Our population is expected to increase significantly within the next 20 years. As this starts to happen, we will see issues with our environment, our quality of life, and the infrastructure of our city. We will see a population that is older, and we need to address the need for healthcare and other services for our senior citizens. Therefore:	Aragon's population is changing but there will probably not be as many seniors and there will be younger citizens				
1. Aragon will continue to maintain services for our increasing population.	A. NFPA standard pumper and equipment	2007- 2011	Aragon	\$1,000,000	SPLOST
	B. Police cars and equipment	2007- 2011	Aragon	\$1,000,000	SPLOST
	C. Garbage packer	2007- 2011	Aragon	\$1,000,000	SPLOST
	D. Dump truck	2007- 2011	Aragon	\$1,000,000	SPLOST

2. Aragon will address the need for local healthcare, other services, especially for senior citizens.	A. Help provide transportation	2007- 2011	Polk Co. Transit	0	Polk Co
	B. Try to get more health care local providers	2007- 2011	Aragon	0	Private
3. Aragon will ensure that water and sewer capacity is sufficient to accommodate new housing growth and economic development.	A. Water and Sewer	2007- 2011	Polk Co. Water	\$1,000,000	Grant CDBG

SU	JMMARY OF SHORT-TERM WORK PR	OGRAM			
Top Issues to Address per Planning Category	Project Description	Timeline	Responsible Party	Cost Estimate	Funding Source
Economic Development					
1. At the present time, there are no job opportunities for the citizens of Aragon. There is one manufacturing plant that employs only 2 or 3 people. We have some small businesses, but not a large work force.	A. Try to bring in manufacturing jobs	2007- 2011	Aragon	0	Private
2. Find a way to increase the tax base (taxable activities, value of real estate, and assets subject to tax) of Aragon.	A. Try to bring in small businesses	2007- 2008	Aragon	0	Private
3. Seek means of economic development.	A. Encourage new business to come in Aragon	2007- 2010	Aragon	0	Private
4. Ensure sufficient water and sewer capacity to accommodate new housing growth and economic development.	A. Need more sewer capacity and water	2007- 2011	Polk Co Water	0	County
	B. Encourage private development of water and sewer projects	2007- 2011	Aragon	0	Private

	SUMMARY OF SHORT-TERM WORK F	PROGRAM			
Top Issues to Address per Planning Category	Project Description	Timeline	Responsible Party	Cost Estimate	Funding Source
Natural Resources					
1. We need to make sure to try to preserve and protect our resources, especially noting the mill pond and springs.	A. Try to keep containers to put waster in. (Don't Mess with Aragon" campaign.)	2007- 2011	Aragon	\$5,000	Aragon Grants
2. Our air and water quality need to be protected.	A. Try to encourage businesses to be aware of our resources. (Aragon clean air campaign)	2007- 2011	Aragon	\$5,000	Grants
3. Preserve open spaces including recreational areas (ball fields and Veterans Memorial Park).	A. Try to encourage citizens to keep these areas clean (Don't Mess with Aragon" campaign.)	2007- 2011	Aragon	\$5,000	Aragon

SUMMARY OF SHORT-TERM WORK PROGRAM					
Top Issues to Address per Planning Category	Project Description	Timeline	Responsible Party	Cost Estimate	Funding Source
Cultural Resources					
1. Continue community and cultural activities such as the annual Barbeque prior to the Fourth of July, Kids Day in conjunction with Masonic	A. Try to continue to provide these and other activities	2007- 2011	Aragon	\$5,000	Aragon
Lodge, Native American Pow-Wow.	B. BBA kids day	2007- 2011	Aragon Masonic Lodge	\$5,000	Fundrais er
	C. Native American Pow Wow	2007- 2011	Aragon	\$3,000	Aragon
2. Historic churches need to be inventoried for possible placement in National Registry of Historic Places.	A. Aragon Baptist	2007- 2011	church	0	
	B. Aragon United Methodist	2007- 2011	church	0	
	C. Euharlee Baptist	2007- 2011	church	0	

	SUMMARY OF SHO	ORT-TERM WORK PF	ROGRAM		
Top Issues to Address per Planning Category	Project Description	Timeline	Responsible Party	Cost Estimate	Funding Source
Facilities and Services					
1. Maintain provision of fire protection	A. Need NFPA standard pumper	2007-2008	Aragon	\$125,000	SPLOST Grant
services.	B. Equipment	2007-2008	Aragon	\$30,000	SPLOST Grant
2, Maintain provision of police services.	A. Police car	2007-2008	Aragon	\$50,000	SPLOST Grant
ponce services.	B. Equipment	2007-2008	Aragon	\$30,000	SPLOST Grant
3. Maintain provision of sanitation	A. Garbage packer	2007-2008	Aragon	\$100,000	SPLOST Grant
services.	B. Dump Truck	2007-2008	Aragon	\$50,000	SPLOST Grant

	SUMMARY OF SHORT-TERM WORK PF	ROGRAM			
Top Issues to Address per Planning Category	Project Description	Timeline	Responsible Party	Cost Estimate	Funding Source
Housing					
1. New houses including subdivisions are being built every day in and around the city of Aragon. This means issues	A. Need sewage and water	2007- 2011	Polk Co Water	\$200,000	CDBG
such as house and lot size, sewage, water, and services that the city might and should provide for new and existing housing.	B. House and lot sizes	2007- 2011	Aragon Planning Commission	0	
2. This is the time to use our zoning ordinances. Have a good set of ordinances to make the city go forward instead of backward. Emphasize zoning and planning for residential growth and economic development.	A. Zoning and planning for economic development	2007- 2011	Aragon Planning Commission	0	
3. Employ building inspectors and zoning/ codes enforcement personnel.	A. Building inspection and code enforcement	2007- 2011	Aragon	\$60,000	General Fund

SUMMARY OF SHORT-TERM WORK PROGRAM						
Top Issues to Address per Planning Category	Project Description	Timeline	Responsible Party	Cost Estimate	Funding Source	
Land Use						
1. Rehabilitate or renovate and create opportunities for our local areas that might be considered run-down or abandoned.	A. Notify owners of property to clean up	2007- 2011	Property owners	\$5,000	General Fund	
2. We hope that in the future, some of the land that would be considered for industrial and commercial use, might be annexed into the city.	A. encourage annexation North 101	2007- 2009	Aragon	0		

	SUMMARY OF SHORT-TERM WORK	PROGRAM			
Top Issues to Address per Planning Category	Project Description	Timeline	Responsible Party	Cost Estimate	Funding Source
Transportation					
1. We have sidewalks that need to be repaired.	A. Sidewalks	2007- 2011	Aragon	\$50,000	SPLOST
2. On 101, traffic has increased to the point it is getting harder everyday to get out into the road. We need some sort of traffic signal to help people be able to get into the flow of traffic without the increase of accidents.	A. Traffic Count	2007- 2008	GDOT	0	
3. The only mode of transportation other than individual vehicles is the transportation buses provided by Polk	A. Encourage people to use transit	2007- 2011	Polk County	0	
County Transit.	B. Make information available	2007- 2011	Aragon	\$5,000	General Fund
	C. Shuttle bus	2007- 2011	Private	0	

	SUMMARY OF SHORT-TERM WORK PROGRAM						
Top Issues to Address per Planning Category	Project Description	Timeline	Responsible Party	Cost Estimate	Funding Source		
Intergovernmental Coordination							
1. Seek consistent representation on the Polk County Water Authority Board.	A. Would like to see representative from Aragon	2007	Aragon	0			
2. Create or revise Mutual Aid Agreements with each entity.	A. Would like to see mutual aid agreements with all entities	2007	Aragon	0			
3. Ensure proper sharing of SPLOST revenue between city and county.	A. Need to review SPLOST sharing agreement	2007	All parties	0			

	SUMMARY OF SHORT-TERM WORK PROGRAM						
Top Issues to Address per Planning Category Other Issues	Project Description	Timeline	Responsible Party	Cost Estimate	Funding Source		
1. Recycling	A. Need new equipment	2007-2011	Aragon	\$50,000	SPLOST Grant		
	B. Need building to house equipment	2007-2011	Aragon	\$10,000	SPLOST Grant		
	C. Need recycling plan	2007-2011	Aragon	\$5,000	SPLOST Grant		
2. Recreation	A. Slides, swings, play ground equipment	2007-2008	Aragon	\$50,000	Grant		
	B. Basketball Court	2007-2011	Aragon	\$50,000	Grant		
	C. Walking Track	2007-2011	Aragon	\$50,000	Grant		

City of Aragon Report of Accomplishment

Econ	omic Developr	nent
Activity	Status	Explanation
Support new commercial development along all major corridors and within other selected sites as provided by both Aragon and county	Postponed	Due to lack of water and sewer
Target industries for location that provide the best match for current services and facilities offered by Aragon.	Postponed	Due to lack of water and sewer more sewer than water
Further develop programs that provide partnership between schools and business.	NA	No schools in city of Aragon
Promote activities which provide for expansion and retention of existing industry.	NA	No existing industries in Aragon
Promote utilization, preservation and development of scenic sites for tourism and other economic development.	Underway	

Natural a	and Historic Re	esources
Activity	Status	Explanation
Incorporate survey data into city's land use map with existing info	Underway	By planning commission and zoning board
Develop reservation awareness activities and a rehab brochure for distribution to owners of historic properties	NA	No historical property Aragon has historical society
Promote state and federal tax incentives for historic rehab	NA	No historical property

Communi	ty Facilities and	l Services
Activity	Status	Explanation
Upgrade and expand existing city services including but not limited to water, sewer, recreation, fire and police	Underway	Slowed by lack of funding
Upgrade existing practice and game fields including but not limited to lights, concession stands and public restroom facilities.	Underway	Slowed by lack of funding
Pursue creation of recreation facilities for all city residents utilizing SCORP DNR.	Underway	Aragon uses and leases the mill pond for recreational activities
Explore and implement all existing state and federal beautification programs.	Underway	
Create recycling stations.	Postponed	Recycling center and equipment lost in fire

	Housing	
Activity	Status	Explanation
Encourage residential development in areas that can already be served with existing services such as water and sewer.	Underway	At or near full capacity
Provide for quality multi-family housing through better design and aesthetic standards.	Underway	Planning commission and council
Update building codes to comply with state minimums.	Underway	By building inspector
Encourage residential subdivision development.	Underway	By planning commission and council

Land Use						
Activity Status Explanation						
Update present ordinances to reflect best management of land and community facilities.	Underway					
Encourage residential and commercial development where infrastructure already exist.	NA	At full capacity				

SUMMARY OF SHORT-TERM WORK PROGRAM							
City of Cedartown							
Top Issues to Address per Planning Category	Project Description	Timeline	Responsible Party	Cost Estimate	Funding Source		
Population Change							
1. The Bypass is a bottleneck due to two schools on the bypass. Population increases in the unincorporated area will impact the city. Residential growth brings extra/ added tax burdens due to required services, i.e. schools, social services, court systems, health and welfare, recreation, police.	A. 27 By-pass widening	2006- 2009	GDOT	\$1,000,000	GDOT City of Cedartown		
2. Immigration is stressing services in Cedartown and Polk	A. Ordinance for rental property	2007	City Manger Attorney	0			

County. Schools are	B. Ordinance requiring	2007	City	0	
facing various learning	students to speak English		Manger		
stages in each age group.			Attorney		
Social services are being					
impacted, court systems					
are overloaded, police					
services are strained.					
Housing is being abused					
by excessive large					
numbers of immigrants					
living ins one structure/					
residence. Immigration					
is a major problem.					

5	SUMMARY OF SHORT-TERM	WORK PROC	GRAM		
Top Issues to Address per Planning Category	Project Description	Timeline	Responsible Party	Cost Estimate	Funding Source
Economic Development					
 Educate the general public on the reasons for making changes and the need for economic development. Promote HUB Zone (Historically Underutilized Business Zone). 	A. Plan and develop Cedartown	2007- 2011	Polk Chamber CDA, PDA	\$10,000	General Fund
2. Extended hours for day- cares to accommodate working parents.	A. Free enterprise system	2007- 2011	Private Parties	0	

SUMMARY OF SHORT-TERM WORK PROGRAM					
Top Issues to Address per Planning Category	Project Description	Timeline	Responsible Party	Cost Estimate	Funding Source
Natural Resources					
1. Initiate planning process for joint water and sewer programs for Cedartown, Rockmart, Aragon and Polk County	A. Intergovernmental agreement	2007	Governmental groups	0	
2. Develop county-wide impact fees to be assessed on developers to replace the committed capacity.	A. Develop county-wide impact fees	2007	Governmental groups	0	

SUMMARY OF SHORT-TERM WORK PROGRAM					
Top Issues to Address per Planning Category	Project Description	Timeline	Responsible Party	Cost Estimate	Funding Source
Housing					
1. Need for redevelopment in blighted areas. Dealing with	A. Mixed use zoning	2007- 2011	City Commission	\$50,000	General fund
abandoned, vacated and dilapidated housing and buildings.					

SUI	MMARY OF SHORT-TERM	I WORK PRC	OGRAM		
Top Issues to Address per	Project Description	Timeline	Responsible	Cost	Funding
Planning Category			Party	Estimat	Source
				e	
Land Use					
1. Consistency in planning and	A. Attend all training	2007-	Planning	\$5,000	General
permitting rezoning applications.	session available with	2011	Commission		fund
	DCA and GMA				

SUMMARY OF SHORT-TERM WORK PROGRAM						
Top Issues to Address per Planning Category	Project Description	Timeline	Responsible Party	Cost Estimate	Funding Source	
Transportation						
1. We need to decide what roads are for traffic flow and what roads are intended for development. There may be a	A. Expand master plan	2008	City and Jordan, Jones, Goulding	\$8,000	General fund	
serious disconnect between citizens' ideas and developers' ideas.	B. Enforcement master plan	2008- 2011	Planning Commission	0		

SUMMARY OF SHORT-TERM WORK PROGRAM					
Top Issues to Address per Planning Category	Project Description	Timeline	Responsible Party	Cost Estimate	Funding Source
Intergovernmental Coordination					
1. Presently, the County Commission seems unable to focus with any consistent sense of direction and that makes progress on matters with the Cities very difficult.	A. Work with the County to development County- Wide Vision	2007- 2011	Elected officials	0	

City of Cedartown Report of Accomplishments

Econ	omic Develop	nent
Activity	Status	Explanation
Market current industrial parks through development organizations such as the GA Industrial Developers Asso. and other related organizations.	Underway	CDA and PDA in conjunction with Polk County Chamber and Development Authority
Further develop programs that provide partnership between schools and business that is outlined in the Polk County 2000 Program.	Underway	Sub committee have been assigned by PCSB and City of Cedartown
Promote activities which provide for expansion and retention of existing industry.	Underway	Polk Chamber and Development Authority Local COO and CEO meetings
Promote scenic sites for tourism and other economic development.	Underway	New tourism committee funded by county overseen by PDA

Natural	and Historic Re	esources
Activity	Status	Explanation
Fulfill the State's environmental criteria requirements by adopting wetlands, groundwater recharge and water supply watershed areas protection ordinances.	Watershed completed	Constructed with fox environmental
Incorporate survey data into city's land use maps.	Completed	Survey indicated land use maps are current
Continue survey process to include all natural resource types for the city.	Underway	Polk Chamber 2026
Identify individual properties and districts for nomination by local designation and/or National/GA Register of Historic Places.	Underway	Herbert Street and Highlands being applied
Prioritize individual properties and districts for nomination by local designation and/or National/GA Register of Historic Places	Underway	HPC makes recommendation to City Commission

Initiate amendment to the Cedartown Commercial National Register Historic District to include the City Waterworks Bldg, Big Spring Park and the Woman's Bldg.	Completed	Already applied for
Develop preservation awareness information and activities to increase involvement of the city's African-Amer. community.	Underway	Herbert Street, Highland and Fletcher are being applied for presently
Support the establishment of a heritage education program in the county school system.	Underway	Need coordination of Polk School District and Chamber

Communit	ty Facilities and	d Services
Activity	Status	Explanation
Upgrade and expand existing city services including but not limited to water service, recreation and fire protection.	Underway	Sewer being expanded North on Hwy 27 Fire dept developing out station 5 year plan
Support efforts of construction and renovation of the cultural facilities, such as the theater, libraries and museums.	Underway	
Pursue funds to construct new recreation facilities for all the residents.	Underway	Renovating Goodyear fields including mill area
Study plans to link existing and proposed recreational facilities by improving sidewalks and/or other modes of transportation within Cedartown.	Underway	Master plan has been designed on Silver Comet to be completed and funds to acquire property
Increase water treatment facility of Cedartown by interconnecting with Polk County.	Underway	EPD permitting is the issue. There present criteria is behind the times
Develop storm water control areas for Cedar Creek.	Underway	Engaged fox environmental

	Housing	
Activity	Status	Explanation
Pursue housing grants for blighted areas.	Underway	Reviewing project from board

SUMM	ARY OF SHORT-TERM WO	RK PROG	RAM		
	City of Rockmart				
Top Issues to Address per Planning Category	Project Description	Timeline	Responsible Party	Cost Estimate	Funding Source
Population Change					
1. The city will be faced with an increased need for quality healthcare and other related services to assist its aging population.	A. Exploration of tri county medical facility seek partnership with surrounding counties	2007- 2008	All	\$20,000	General Fund Grants
Currently, the city is serviced only by local medical offices and "urgent care' type office practices that are not available 24/7. Major medical testing or hospitalization is provided	B. Survey population surrounding targeted area of Polk, Floyd, Bartow, & Paulding	2008	All	\$20,000	General Fund Grants
from a variety of hospitals in the area. The City and the County of Polk will need a medical/ healthcare facility that can handle trauma type injuries and illness as population	C. If positive response identify site location exploring environmental issue, traffic source	2009	All	\$50,000	General Fund Grants
increases causing congestion on highway corridors, increased traffic and pedestrian injuries.	D. If feasible to proceed with project from the point major planning will be required and need for public private partnerships along with local federal state funding to be sought for facility water sewer and other utility needs	2010- 2011	All	\$1,000,000	General Fund Grants Partnerships

2. Population is forecasted to nearly triple over	A. Additional infrastructure to	2007	All	\$1,000,000	General Fund
the next twenty years. Current trends in	support growth				Grants
expanding residential and commercial growth					
coming west out of Paulding County and south					
out of Bartow County support these forecasted					
numbers. Current daytime populations already					
indicate a significant increase as presented in					
the latest U.S. Census report. There is a need					
for additional infrastructure to support growth.					
3. Although not directly the responsibility of	A. Develop a study of how	2007-	Polk County	\$50,000	School Taxes
the City, the increased population will bring	many schools/classroom will be	2011	School		
about the need for additional schools. Current	needed over the next twenty		District		
approved development request call for the	years and where they should be				
immediate need for at least one new	located.				
elementary school. In the event forecasts are					
correct, the city would encourage the Polk					
Board of Education to insist that sufficient					
property is located and that schools are					
designed for future expansion to meet the					
growing needs of the community.					

SUMMARY OF SHORT-TERM WORK PROGRAM									
Top Issues to Address per Planning Category	Project Description	Timeline	Responsible Party	Cost Estimate	Funding Source				
Economic Development									
1. Increase tax base for the community as well as the entire county by rethinking Economic Development strategies to include a 60-40 % split between commercial/ industrial and residential.	A. Develop an Economic Development strategiy to include a 60-40 % split between commercial/ industrial and residential.	2007	All	\$15,000	General Funds				
2. Continued efforts to restore and	A. Secure Historic Preservation	2007-	COR	\$30,000	General				
revitalize the downtown business district. Redevelopment and infill of new businesses, office space and	Registry Designation Encourage reestablishment of Downtown Dev Authority	2011			Funds Grants				
increased residential housing.	B. Development of special task	2007-	COR	0					
	districts to accommodate low interest loans & funding for small businesses	2011							

3. Expand and improve	A. Expand and improve	2007-	COR	\$8,500,000	General
infrastructure to attract future	infrastructure to attract future	2011			Funds,
industrial and commercial growth.	industrial and commercial growth.				Grants,
This includes but is not limited to					Developers
water, sewer, transportation,					
recreation and more importantly					
public safety. Increased police and					
fire protection will become more					
demanding as growth will call for					
additional police officers and					
Precincts, additional firefighters					
and fire stations and the need for					
more efficient emergency medical					
service delivery.					

SUMMARY OF SHORT-TERM WORK PROGRAM								
Top Issues to Address per Planning Category	Project Description	Timeline	Responsible Party	Cost Estimate	Funding Source			
Natural Resources								
1. Encourage green space preservation, to allow sufficient ratio between construction areas and to provide appropriate buffer areas to support green space Activity.	A. Develop new and enforce existing regulations to ensure compliance	2006- 2008	COR	\$5,000	General Funds Grants			

2. Protect current water sources, including:	A. Protect current water sources.	2006-	COR	\$100,000	General
 Monitor for declining water quality 		2011		+100,000	Funds
issues. As development increases insure					Grants
Steps are taken to insure demand issues					
and quality assurance measures are					
developed simultaneously.					
• Protect and secure all water and natural					
resource areas for the future. Maintain a					
continued liaison with area and regional					
water and sewer systems to insure future					
supply sources are preserved.					
• Monitor and update and provide security					
measures for the protection of re-charge					
and storm-water runoff areas. As new					
development takes place enforce and					
maintain best management practices to					
prevent erosion of existing land and silt					
build up in local state waters.					
• Protect city water sources and Euharlee					
Creek Watershed. Current primary					
drinking water supply consists of two					
wells that provide service to both city and					
county residents. It is essential that a					
coordinated effort be established between					
the City and Polk County to protect and					
insure future water quality.					
3. Secure additional water and natural	A. Secure Aragon Spring or	2006-	COR	\$200,000	General
resources for the future.	additional well sites	2011			Funds
					Grants

SUMMAR	Y OF SHORT-TERM WORI	K PROGRA	М		
Top Issues to Address per Planning Category	Project Description	Timeline	Responsible Party	Cost Estimate	Funding Source
Cultural Resources					
1. Pursue additional ordinances that will protect and preserve the Historic Districts of the city. Obtain Downtown Historic District placement on	A. Ordinance development	2008	COR	\$2,500	General Funds Grants
National Registry of Historic Places.	B. Better Hometown	2009- 2011	COR	\$10,000	General Funds Grants
2. Pursue cultural activities and arts.	A. Expand Arts Center (existing)	2006	COR	\$219,000	SPLOST
	B. Develop Cultural Arts Center	2007- 2011	COR	\$500,000	General Funding Long-term financing
	C. Provide increased activities at Art Center	2007- 2011	RCAC	\$100,000	General Funds User Fees
3. Develop plan to designate areas of downtown, for example, retail area, cultural area, and greenspace. Implement and revise ordinances affecting zoning and development to include	A. Better Hometown	2007- 2009	COR	\$10,000	General Funds Grants
Architectural Design Standards, providing strict compliance as well as guidance and specific detail that will guide owners and developers through maintenance, rehabilitation and new construction.	B. Upgrade Seaborne Park to include new entertainment center	2007- 2008	COR, Chamber	\$50,000	General Funds Contribution s

SUMMADY OF SUODT TEDM WODV DDOCDAM

Г

SOMM	IAKT OF SHOKT-TERM WORKT				
Top Issues to Address per Planning Category	Project Description	Timeline	Responsible Party	Cost Estimate	Funding Source
Facilities and Services					
1. Maintain consistency with comprehensive plan's Service Delivery Strategy. Recent and proposed changes in service, funding sources, and annexation policies will need to be reflected in the coming update of the SDS as part of this planning process. Open communication and dialogue with and between entities of Polk County will have to be maintained throughout this planning process.	A.	2006- 2011	All	\$5,000	General Fund
2. Rockmart's Master Plan should include management and maintenance of stormwater management infrastructure and plans.	A. Perform study of city storm water structure and develop future maintenance program	2006- 2009	COR	\$30,000	General Fund
3. Ensure water and sewer services are rehabilitated, maintained and expanded to meet future demands. Cooperation with Polk County to expand city's service outside incorporated area may be needed.	A.	2007- 2011	COR	0	

SUMMARY OF SHORT-TERM WORK PROGRAM

SUMMAI	RY OF SHORT-TERM WORK F	PROGRAM			
Top Issues to Address per Planning Category	Project Description	Timeline	Responsible Party	Cost Estimate	Funding Source
Housing					
1. The City currently has a lack of balance in new housing. Aggressive Planning and Zoning as well as continuous revisions to the development regulations will only encourage diversity of housing types. Current trends include sufficient "starter homes" and multi- family housing. Needs upscale neighborhood development of "gated communities" and residential development that encompasses recreational facilities, such as "tennis, golf course communities".	A. Develop a plan to encourage diversity of housing types.	2007-2011	COR	\$10,000	General Fund
2. Planned or Mix Use developments are needed and that will aid in the success of a growing community by providing those elements that will improve the quality of life of its residents.	A. Continue to encourage planned development contained within existing ordinance	2007- 2011	COR	0	
3. Improve opportunities and condition of Public Housing. Currently, existing Public Housing has undergone numerous renovation	A. Work in conjunction with NWHA	2007- 2011	COR	0	
and do not possess the space to handle the volume of public need. Tax credit housing is available and Somewhat limited for seniors.	B. Encourage development of tax credit housing especially for seniors	2007- 2011	COR	0	

SUMMADY OF SUODT TEDM WODV DDOCDAM

SUMMA	ARY OF SHORT-TERM WORK PRO	OGRAM			
Top Issues to Address per Planning Category	Project Description	Timeline	Responsible Party	Cost Estimate	Funding Source
Land Use					
1. Adopt zoning procedures, development standards that call for planned development. City-developer partnerships address appearance, infrastructure needs, public safety concerns, recreation, transportation issues to make successful projects, blend with community vision, theme. "Best Management Practices" ensure compliance with State, Federal Land Disturbance provisions for buffer areas that protect streams, incentivize greenways.	A. Adopt zoning procedures, development standards that call for planned development.	2007- 2011	COR	0	
2. Provide Aid to Struggling and Blighted areas of the community. Create opportunities for reinvestment and redevelopment through local assistance housing grants from state and federal programs. Encourage private partnerships to reinvest in these areas, improve quality of life.	A. Develop plan to aid and identify blighted and struggling area within cities	2007- 2011	COR	\$2,500	General Fund
3. Need cooperation of City, County officials to implement zoning, sign, development standards that will respect, protect neighborhoods by having same and/or similar standards. Based on report Maximus 2005, this is feasible if aggressively pursued.	A. Intergovernmental cooperation	2007- 2011	All	0	

SUMN	MARY OF SHORT-TERM WORK PR	OGRAM			
Top Issues to Address per Planning Category	Project Description	Timeline	Responsible Party	Cost Estimate	Funding Source
Transportation					
1. Mitigating increasing traffic congestion. Traffic congestion is going to worsen in future years as growth and development opportunities increase. Steps need to be emplaced to slow the increase in congestion including street connectivity, traffic studies requiring the cooperation and coordination of both City and County officials.	A. Work in conjunction with DOT and county plan development for future transportation issues	2007- 2011	All	0	
2. Call for transportation study to access the need for widening and improving traffic flow on Marquette Rd. and Prospect Rd. Study improvements of street connectivity within and between developments.	A. COR perform study on widening Marquette Road	2009- 2011		\$30,000	General Fund
3. Poorly connected or incomplete pedestrian network. City needs to follow through with plan to upgrade rehabilitation and replacement of sidewalk project.	A. Sidewalk rehab Goodyear Village	2007	COR	\$300,000	General Fund SPLOST

SUMMADY OF SUODT TEDM WODK DDOCDAM

Г

Т

Top Issues to Address per Planning Category	Project Description	Timeline	Responsible	Cost	Funding
Top Issues to Multiple per Multimity Category	Troject Description		Party	Estimate	Source
Intergovernmental Coordination					
1. Consistency with Service Delivery Strategies. Recent and proposed changes as well as revisions in service delivery, funding sources and annexation policy will have to be reflected in another update of the SDS as part of this planning effort. Communication, dialogue and spirit of unified cooperation between City and County officials will have to be maintained throughout this planning process.	A. Intergovernmental cooperation	2007-2011	All	0	
2. City and County officials continue to work together to promote tourism within the County that will benefit both entities.	A. Intergovernmental cooperation	2007- 2011	All	0	
3. Special Purpose Local Sales Tax renewal. City officials need to work closely with the County to help ensure that this important source of Capital improvements funding is effectively used and that the dollars spent benefit the majority and ensure a better quality of life for all.	A. Intergovernmental cooperation	2007- 2011	All	0	

SUMMARY OF SHORT-TERM WORK PROGRAM

	SUMMARY OF SHORT-TERM WORK PROGRAM									
Top Issues to Address per Planning Category	Project Description	Timeline	Responsible Party	Cost Estimate	Funding Source					
Other Issues										
1. Need for second fire station and	A. Secure property of station location	2007	COR	30,000	General Fund					
equipment and manpower	B. Contewel Station	2009	COR	300,000	General Fund					
	C. Purchases Power	2009-2011	COR	400,000	General Fund					
	D. Manpower hiring 9 firefighters	2010-2011	COR	360,000	General Fund					

SUMMARY OF SHORT-TERM WORK PROGRAM

SUMMARY OF SHORT-TERM WORK PROGRAM					
Top Issues to Address per Planning Category	Project Description	Timeline	Responsible Party	Cost Estimate	Funding Source
Other Issues					
2. Renovation of Old RHS property for government complex	A. Architectural proposal	2006-2007	COR	\$35,000	General Fund Long term funding
	B. Secure long term financing	2006-2007	COR	3.5 to 5 million	Bond Bank financing

SUMMARY OF SHORT-TERM WORK PROGRAM					
Top Issues to Address per Planning Category <u>Other Issues</u>	Project Description	Timeline	Responsible Party	Cost Estimate	Funding Source
3. Expansion of water sewer utilities	A. Expansion of water	2007-2008	COR	\$2,300,000	General Fund GEFA
	B. Construction of 500,000 gallon clear well	2006-2007	COR	\$700,000	General Fund GEFA ARC Grant
	C. Existing sewer rehab	2007-2008	COR	1.5 – 2.5 million	General Fund SPLOST GEFA Grants

SUMMARY OF SHORT-TERM WORK PROGRAM

City of Rockmart Report of Accomplishment

Economic Development			
Activity	Status	Explanation	
Develop incentive program for attracting new industry.	Completed	Incentive program was updated and provided to the Rockmart Development Authority and the Joint Authority of Polk County in 2006	
Focus industrial development recruitment efforts towards industries which use products or services offered by existing industry.	Underway	Current Marketing efforts on Speculative buildings and properties are being focused with existing industry and support industries daily	
Initiate and implement downtown development and renovation projects.	Underway	Completion of the Downtown Streetscape project in 2005 has attracted interest and has resulted in renovation. Historic Registry Designation has been applied for and awaiting approval.	
Promote scenic sites for tourism and other economic development.	Underway / ongoing	Streetscape, Silver Comet Trail, Rockmart Riverwalk projects all completed in 2005. Phase II of Streetscape currently being designed and awaiting approval GDOT.	

Natural and Historic Resources			
Activity	Status	Explanation	
Support Georgia Forestry Commission efforts in fire protection and forestry management.	Underway	The City of Rockmart does not have a significant amount of Forest land but works with and in conjunction with the GA Forestry Commission Polk County to adhere to best management practices	
Study ordinance protecting areas defined as environmentally sensitive including but not limited to wetlands, ground water recharge, and water supply watershed areas.	Underway	Currently undergoing study of groundwater recharge areas, watershed assessments and other environmentally sensitive areas.	
Incorporate survey data into city's land use maps	Underway	City staff, elected officials and public input from public hearings have input into our 2006 Comprehensive and Land Use Plan that will be submitted in October 2006 to DCA for approval	

Nominate eligible properties and districts to the National Register/Georgia Register of Historic Places. Consider a multiple property nomination approach with a downtown commercial district as a high priority.	Underway & Pending	Currently awaiting approval and designation from the GA Historic Preservation Group on our Downtown designation and placement on the registry.
Evaluate the Rockmart Streetscape Plan for its impact on historic resources before implementation. The plan should identify the negative impacts and then attempt to resolve the problems or short-comings.	Completed	
Form a local preservation organization to initiate a community awareness program and to act as a local historic preservation advocate.	Not Accomplished	Progress in this area will be sought upon receiving approval of our National Registry project currently submitted
Form a broad-based task force or study committee, officially recognized by the city, to launch a public awareness campaign for creating locally designated historic districts and establishing a local design review process.	Underway	Current Zoning and Planning Commission activities are addressing these awareness needs currently
Support the establishment of a heritage education program in the county school system.	Not Accomplished	Current activities initiated county wide has been the support of the Keep Polk Beautiful

Community Facilities and Services			
Activity	Status	Explanation	
Upgrade and expand existing city services including, but not limited to water, recreation, and fire protection.	Underway	Current plans being developed for the expansion and upgrade of both water and sewer treatment and collection systems. Fire department exploring and seeking property for second fire station location	
Remove outdated portion of existing water treatment plant.	Underway	Plans have been submitted to EPD awaiting approval of water plant expansion and construction of a new additional clearwell	
Enhance the arts center.	Underway	Currently under construction is a 6,000 SF addition to the Art Center which is scheduled for completion in the late fall of 2006	
Explore and implement all existing state and federal beautification programs.	Completed / Ongoing	Standard codes affecting all areas of construction and beautification are approved to meet the State of Georgia latest approved versions	

Develop storm water control areas for Euharlee Creek.	Ongoing	Current and active study being done through a Storm Water Assessment for our area of Euharlee Creek
Develop a capital improvement plan.	Ongoing	The city has begun developing and identifying new strategies of capital improvements. Water, sewer as well as public safety. In 2006 completed a major IT upgrade city wide

Housing		
Activity	Status	Explanation
	Underway /	Current DCA CDBG
	Completed	project in WARD 3 is
Pursue housing grants for blighted areas.		closing out its final
		construction project.
		Project should be completed and closed with DCA by December 2006

Land Use			
Activity	Status	Explanation	
Concentrate an effort to initiate uniform building inspection codes that are consistent for Rockmart, Aragon, and Polk County. This is not an effort to combine separate building inspection departments, but rather provide uniform enforcement within Polk County and the cities.	Not Accomplished	Efforts were made to accomplish this task, however, the various entities did not feel comfortable in combining staff due to the complexity or lack of regulations and compatible zoning standards.	
Create a sign ordinance.	Completed	The City has approved and implemented a comprehensive sign ordinance in 2003	

Summary

Sunlight streaming through pine needles, cows grazing in a pasture, brick buildings with cars surging in and out at 7 am and 4 pm; these mental pictures describe a subjective concept that is key to Northwest Georgia and to Polk County and its cities. That concept is rural quality of life. It is why some residents drive hours back and forth to work in Atlanta. It is why people move from Alaska and Michigan and Pennsylvania to live and work in this area. It is what is bringing increasing numbers of residents into the area. However, at the same time, local governments are facing the unwelcome prospect of change due to loss of jobs for skilled labor and rising residential growth.

Another facet of life in Northwest Georgia is agriculture. Many residents grew up on the farm or continue to raise livestock, and many retirees are coming back to their agricultural roots as hobby farmers. Land prices are rising and development pressures threaten farming operations. Some endure. The values of patience, conservation and diligence that make this country and its people strong were learned through hot summers and cold winters outdoors on these farms. If agriculture is lost in this area, the definition of what it means to live in rural Northwest Georgia will change forever.

Industry has made this region, in a sense. Artisans created the first tufted bedspreads and hung them on their clotheslines for tourists driving up from Florida to the Northeast to see and buy. Demand rose, mass production made the tufted bedspreads available to a mass market, and the technology was applied to rugs as well. From this came the carpet industry that we know today. Textile mills also created and sustained the Northwest Georgia economy. These industries, however, face increasing pressures and job losses has already occurred. Will industry continue to be a major employer, and if not, do residents have the job skills to enter other areas?

These challenges have been brought to the forefront as local governments have updated their comprehensive plan in order to maintain their Qualified Local Government status. Current Department of Community Affairs requirements call for a partial update, the Community Agenda, to be submitted by the recertification date. To that end, local governments of Polk County and its cities and towns worked with the Coosa Valley Regional Development Center to identify stakeholders, gather community input, and complete the Community Agenda.

Though the county and its cities stand separately, in completing the Community Agenda each local government walked a parallel path and reached a similar summit. From that summit, they viewed the long-term future of their community. Their beautiful rural vista faced developmental pressures. If protective changes were not made, that cherished view could be overlaid with unplanned residential growth, continued jobs loss, and declining quality of life. Having seen the need and having heard the concerns of the community, local governments developed a strategic community vision and a tactical five-year work program.

The Coosa Valley Regional Development Center has served the Northwest Georgia area through working with local governments to provide well-planned, well-suited, and well-funded projects that benefit the local community and the Coosa Valley region. Staff at the RDC has a combined total of one hundred and forty five years of experience in planning. This translates into a thorough knowledge of local conditions, needs and resources, combined with solid relationships with local governments.

In working with local governments to create projects in their short-term work programs for the next five years, staff has highlighted those projects where funding sources are available. Staff has the challenge and the opportunity to match needs with funding sources. In suitable areas, partnerships with state, regional, and local governments could provide better results than city or county efforts alone. In jurisdictions, for example, residents would like to walk around the city; sidewalks are lacking. Sidewalk connectivity could be partially addressed with city funding. However, a successful application for a Transportation Enhancement grant through the Georgia DOT would allow the City to connect sidewalks throughout the community and maintain them, creating another feature to enhance residential quality of life. Another grant possibility would be the Rural Communities Development Initiative through the USDA, which calls for capacity building in rural communities to enhance economic, housing, and community development. The four counties have indicated a need for economic and cultural resource development and the match between their needs and this grant seems to fit.

Water and sewer infrastructure projects are predominant. Old water lines leak, costing the city or county money. Sewer may be reaching capacity. Water meters may be lacking. The city or county may need a water source and face an extensive water project. These projects are essential, but extremely expensive. One funding source that is suggested is a low-interest loan through the Georgia Environmental Facilities Authority; another proposed source is USDA Rural Development grants, while a third possibility is funding through the Appalachian Regional Commission. The Coosa Valley Regional Development Center is continually working with local governments to match infrastructure needs with funding sources.

The next five years will create challenges and opportunities for local governments as they continue their short-term work program projects. The Coosa Valley Regional Development Center staff are well-positioned to work with local governments to identify funding for these projects and providing planning services, as well as continuing to train a competitive work force, and caring for the aging population of these rural areas.

Other Plans

As this planning process come to a close it is importation to note that there are several other County and Regional plans already in place which helped support this plan and should be considered addendums this plan. Other plans include:

Coosa Valley Regional Development Center - Regional Bicycle and Pedestrian Plan

Coosa Valley Regional Development Center - Regional Comprehensive Plan

Polk County Solid Waste Management Plan

Polk 2026 Goals & Objectives for Community and Economic Development

Future Development Maps

Polk County

And the cities of

Aragon, Cedartown and Rockmart

