




## **COVER SHEET FOR COMMUNITY PLANNING SUBMITTALS**

Jasper, Nelson, and Talking Ro	ck
RC:	NWGRC
Submittal Type:	Comp Plan Amendment (For Review)
Preparer:	□ RC □ Local Government □ Consultant: Specify
Cover Letter Date: 3/2/22	
Date Submittal Initially Received by RC:	10/21/21
Explain Unusual Time-lags or Other Anoma  The amendment is limited to to  Opportunities	lies, when present: he Broadband Element, Goals, Needs, and

Inaccurate/incomplete information, above, and nonconformity with the standards articulated, below, are reportable as performance errors under the terms of the annual DCA/RC contract and may lead to adverse audit findings.

- ALL SUBMITTALS MUST BE TRANSMITTED ELECTRONICALLY USING THE DEPARTMENT'S SHAREPOINT SITE.
- COMBINE <u>ALL</u> INDIVIDUAL IMAGES, DOCUMENTS AND SPREADSHEETS INTO <u>ONE SINGLE, SEARCHABLE PDF</u> (INCLUDING COVER LETTERS, APPENDICES, ETC.), PUT THIS COMPLETED FORM AS THE FIRST PAGE OF THE PDF AND THEN UPLOAD IT.
- REVISED SUBMITTALS <u>MUST INCLUDE THE ENTIRE DOCUMENT</u>, NOT ONLY THE REVISED PORTION.
- EMAILED OR HARDCOPY MATERIALS <u>WILL NOT</u> BE ACCEPTED FOR DCA REVIEW.
- ALL SUBMITTALS MUST BE CHANNELED THROUGH THE APPROPRIATE REGIONAL COMMISSION.



PICKENS COUNTY JOINT COMPREHENSIVE PLAN

2018-2028; **DRAFT AMENDMENT 2021** 

Including the Cities of Jasper, Nelson, and Talking Rock

# BOARD OF COMMISSIONERS PICKENS COUNTY, GEORGIA

Kristopher Stancil, Chairman Jerry R. Barnes, District 1 Commissioner Becky Denney, District 2 Commissioner



Lesa Thomason, County Clerk Phil Landrum, County Attorney

October 21, 2021

Northwest Georgia Regional Commission PO Box 1798 Rome, GA 30162-1798

RE: Comprehensive Plan Amendment Submittal

Pickens County has completed a Broadland Element Amendment of its comprehensive plan and is submitting it with its after for review by the Northwest Georgia Regional Commission and the Department of Community Affairs.

I certify that we have held the required public nearing and have involved the public in development of the plan in an appropriate to our community's dynamics and resources. Evidence of this has be a included with our submittal.

If you have any questions concerning our submittal, please contact Ethan Calhoun, Asst. Planning Director (1706) 295 6485 or ecalhoun@nwgrc.org.

Sincerely,

Kris Stancil, Commission Chairman

**Pickens County** 



City of Jasper 200 Burnt Mountain Road Jasper, GA 30143 Phone: 706-692-9100

<u>Mayor</u> Steve Lawrence

City Manager Sonia Jammes Mayor Pro Tem Kirk Raffield

Council
John B. Foust, Jr
Jim Looney
Anne Sneve
Dr. Sonny Proctor

February 8, 2022

Northwest Georgia Regional Commission PO Box 1798 Rome, GA 30162-1798

RE: Comprehensive Plan Amendment Submittal

Pickens County has completed a Broadband Element Amen ment of its comprehensive plan and is submitting it with this letter for review by the Northwest Corgia Regional Commission and the Department of Community Affairs.

I certify that we have held the required public hearing and have involved the public in development of the plan in a manner appropriate to our community's dynamics and resources. Evidence of this has been included with our submittal.

If you have any questions concerning a r sub hittal please contact Ethan Calhoun, Asst. Planning Director at (706) 295-6485 or ecalhoun@n. c.org.

Sincerely,

Steve Lawrence, Mayor

City of Jasper

October 21, 2021

Northwest Georgia Regional Commission PO Box 1798 Rome, GA 30162-1798

RE: Comprehensive Plan Amendment Submittal

Pickens County has completed a Broadband Element / mendment of its comprehensive plan and is submitting it with this letter review by the Northwest Georgia Regional Commission and the Department of Community Affairs.

I certify that we have held the required public hearing and have involved the public in development of the plan in a manner appropriate to our community's dynamics and resources. Evidence of this has been included with our submittal.

If you have any questions concerning our but that please contact Ethan Calhoun, Asst. Planning Director at (706) 295-6485 or acquiou (@nwgrc.org.

Sincerely,

Sylvia Green, Mayor City of Nelson



Town of Talking Rock 4675 Hwy 136 W Talking Rock GA 30175 706-253-5515 Mayor James W. Bryant, Jr.

Town Clerk Buffy Holcombe Council Members Tony Hawf James W. Bryant, Jr. Melissia Weaver Mary Bregantini

February 16, 2022

Northwest Georgia Regional Commission PO Box 1798 Rome, GA 30162-1798

RE: Comprehensive Plan Amendment Submittal

Pickens County has completed a Broadband Element Amendment of its comprehensive plan and is submitting it with this letter for review by the Nova. The Georgia Regional Commission and the Department of Community Affairs.

I certify that we have held the required part hearing and have involved the public in development of the plan in a manner appropriate to cur com nunity's dynamics and resources. Evidence of this has been included with our submittal.

If you have any questions concerning a subject tal, please contact Ethan Calhoun, Asst. Planning Director at (706) 295-6485 (cealhoung wgrc.org.

Sincerely,

James W. Bryant, Jr., Mayor Pro Tem

Town of Talking Rock

This Page is left blank for formatting purposes.



# RESOLUTION TO ADOPT PICKENS COUNTY JOINT COMPREHENSIVE PLAN

# Pickens County Joint Comprehensive Plan (2018-2022) including the Cities of Jasper, Nelson, and Talking Rock

Whereas, the Georgia Planning Act of 1989 requires local governments to develop and maintain a comprehensive plan to retain their Qualified Local Government status and eligibility for State permits, grants, and loans; and

Whereas, the Pickens County Joint Comprehensive Plan (2018-2022) including the Cities of Jasper, Nelson, and Talking Rock is now complete; and

Whereas, such Joint Comprehensive Plan Update is approved by the Georgia Department of Community Affairs as meeting Georgia's Minimum Planning Standards and Procedures (effective March 1, 2014); and

Whereas, the second and final public hearing on the draft plan was held on Monday, April 30, 2018, at 6:30 pm at the Pickens County Commission Chamber 1266 East Church Street Jasper, GA 30143;

Now Therefore Be It Resolved, that the Pickens County Georgia Board of Commissioners, hereby officially adopts the Pickens County Jon Comprehensive Plan (2018-2022) including the Cities of Jasper, Nelson Lalking Rock.

Resolved, this 5th day of June, 2018.

BY:

Robert Jones

Chairman, Picken County Bard of Commissioners

ATTEST:

Lisa Thomason, County Cark

Pickens County



Mayor John Weaver

Mayor Pro Tem John Foust Council
Tony Fountain
Dr. Sonny Proctor
Kirk Raffield
Anne Sneve

#### A RESOLUTION TO ADOPT THE

Pickens County Joint Comprehensive Plan (2018-2022) including the Cities of Jasper Nelson, and Talking Rock

Whereas, the Georgia Planning Act of 1989 requires local governments to develop and maintain a comprehensive plan to retain their Qualified Local Government status and eligibility for State permits, grants, and loans; and

Whereas, the Pickens County Joint Comprehensive Van (2018-2022) including the Cities of Jasper, Nelson, and Talking Rock is now completed and

Whereas, such Joint Comprehensive Plan Upd As is approach by the Georgia Department of Community Affairs as meeting Georgia's Minimum Planking Standards and Procedures (effective March 1, 2014); and

Whereas, the second and final public hearing on a draft plan was held on Monday, April 30, 2018, at 6:30 pm at the Pickens County Commission. 's Chambers, 1266 East Church Street Jasper, GA 30143;

Now Therefore Be It Resolved, that the City Council of Jasper, Georgia hereby officially adopts the Pickens County Lint Comp chensive Plan (2018-2022) including the Cities of Jasper, Nelson, and Talking Lick.

Resolved, this 4th day of June 2018.

BY:

John Weaver

Mayor, City of Jacer

ATTEST:

Lisa Hoyle, City Clerk

City of Jasper

#### A RESOLUTION TO ADOPT THE

## Pickens County Joint Comprehensive Plan (2018-2022) including the Cities of Jasper Nelson, and Talking Rock

Whereas, the Georgia Planning Act of 1989 requires local governments to develop and maintain a comprehensive plan to retain their Qualified Local Government status and eligibility for State permits, grants, and loans; and

Whereas, the Pickens County Joint Comprehensive Plan (2018-2022) including the Cities of Jasper, Nelson, and Talking Rock is now complete; and

Whereas, such Joint Comprehensive Plan Update is approved by the Georgia Department of Community Affairs as meeting Georgia's Minimum Planning Standards and Procedures (effective March 1, 2014); and

Whereas, the second and final public hearing on the draft plan was held on Monday, April 30, 2018, at 6:30 pm at the Pickens County Commission s's Chambers, 1266 East Church Street Jasper, GA 30143;

Now Therefore Be It Resolved, that the City Council of Nelso, Georgia hereby officially adopts the Pickens County Joint Compr. density. Man (2018-2022) including the Cities of Jasper, Nelson, and Talking Rock.

Resolved, this day of June, 2018.

BY:

Sylvia Green

Mayor, Oity of Nason

ATTEST:

Tina Monganan, C. Clerk

City of 1 elson



#### A RESOLUTION TO ADOPT THE

Pickens County Joint Comprehensive Plan (2018-2022) including the Cities of Jasper Nelson, and Talking Rock

Whereas, the Georgia Planning Act of 1989 required all governments to develop and maintain a comprehensive plan to retain their Qualified Local Government status and eligibility for State permits, grants, and loans; and

Whereas, the Pickens County Joint Comp tehensi & Plan (2018-2022) including the Cities of Jasper, Nelson, and Talking Rock is now projete; and

Whereas, such Joint Comprehensive Plan Update Approved by the Georgia Department of Community Affairs as meeth Georgia's Min.mum Planning Standards and Procedures (effective March 1, 2014); and

Whereas, the second and final public heaving on the draft plan was held on Monday, April 30, 2018, at 6:30 pm at the Mickel County to Immissioner's Chambers, 1266 East Church Street Jasper, GA 30143;

Now Therefore Be It Resol. It that the City Council of Talking Rock, Georgia hereby officially adopts the Picker. The Comprehensive Plan (2018-2022) including the Cities of Jasper, Nelson, and Talking Rock.

Resolved, this day of Julie, 2018.

BY:

Randy Banks

Mayor, Town of Talking Rock

ATTEST:

City Clerk, Town of Talking Rock









# TABLE OF CONTENTS

ACKNOWLEGEMENTS	1
INTRODUCTION	2
JOINT COMMUNITY GOALS	6
COMMUNITY-WIDE VISION	6
JOINT POLICIES	9
PICKENS COUNTY OVERVIEW	13
LAND USE IN PICKENS COUNTY	16
CITY OF JASPER OVERVIEW	19
LAND USE IN JASPER	20
CITY OF NELSON OVERVIEW	21
LAND USE IN NELSON	24
TOWN OF TALKING ROCK OVERVIEW	25
LAND USE IN TALKING ROCK	28
CHARACTER AREAS	29
PICKENS COUNTY CHARACTER AREAS	29
JASPER CHARACTER AREAS	54
NELSON CHARACTER AREAS	69
TALKING ROCK CHARACTER AREAS	78
FUTURE DEVELOPMENT MAPS	85
PICKENS COUNTY	85
CITY OF JASPER	86
CITY OF NELSON	87
TOWN OF TALKING ROCK	88
BROADBAND ELEMENT	89
IMPLEMENTATION PROGRAM	94
PICKENS COUNTY	96
CITY OF JASPER	108
CITY OF NELSON	122
TOWN OF TALKING ROCK	131
APPENDIX	136
APPENDIX A: COMMUNITY SURVEY RESULTS	136
APPENDIX B: COMMUNITY DATA PROFILE	147
APPENDIX C: REGIONALLY IMPORTANT RESOLIRCES MAP	160



This page is left blank for formatting purposes.

## **ACKNOWLEGEMENTS**

#### **PICKENS COUNTY**

**Board of Commissioners** Kris Stancil. Chairman

Jerry Barnes **Becky Denney** 





#### **CITY OF JASPER**

#### **Steve Lawrence**

Mayor

#### **City Council**

Jim Looney, Mayor Pro Tem

John Foust

Kirk Raffield

**Sonny Proctor** 

Anne Sneve



#### **CITY OF NELSON**

Sylvia Green

Mayor

ncil

ueen, *Ma* or Pro Tem

y Richl



#### **TOWN OF TALKING ROCK**

#### **Randy Banks**

Mayor

#### **Town Council**

James Bryant, Jr.

**Tony Hawf** 

Jeremiah Stone

Andrea Watson

Melissa Weaver

#### **EHOLDER COMMITTEE**

**Leonard Adams** Phil Anderson Miller Andress Gail Arp Jami Barkley **Ron Barnes** Jerry Bland Ray Bower

Bill Cagle **Roy Dobbs Grant Grimes** Adriana Gutierrez Stephen Hall Marie Hyde Dennis Lagatta Chris Leake

Sandra Leavens Tim Logan Lea Logan Ben Lohman Jim Looney Miranda McDowell Amelia McIntyre Andrea Miller

Bill Miller Tina Monaghan Greg Moore Gerry Nechvatal Richard Osborne Roger Schultz Ralph Streeter Will Tate

Lee Thrasher **Lonnie Waters** Robert Willingham Larry Wilson **Green Suttles** 

## INTRODUCTION

Pickens County and the Cities of Jasper, Nelson, and Talking Rock have joined together in an effort to meet the challenges ahead, working together with their citizens, elected officials, professional staff, business leaders, and property owners to prepare the *Pickens County Joint Comprehensive Plan Update 2018-2023*.

#### WHY WE PLAN

Comprehensive planning is an important management tool for promoting a strong, healthy community. Comprehensive Plan provides a vision, shared by all, t describes the future of the community. It protects private property rights and also encourages supports economic development. The plan can be used to promote orderly and rational developm Pickens County and the cities of Jasper, Nelson Talking Rock can remain physically attract e and economically viable while preserving in and historic resources. The₄ provides the tool to become more anfident about where development will occur, wh it will happen, and how the costs of d relopment will be met. Planning also her County and its the municipalities invest their mone, ely in infrastructure such as roads, water and sewer, schools, parks and green space, and other facilities to maintain and improve the quality of life for the residents of Pickens

## **PURPOSE**

County.

The Comprehensive Plan represents the community's vision, goals, key needs and opportunities that the community intends to address, and an action plan highlighting the necessary tools for implementing the comprehensive plan. In addition, it outlines

#### **COMMUNITY SNAPSHOT**

#### **JOINT Needs & Opportunities**

- Job Growth and diversity
- Downtown revitalization
- Increase Utilities Service

#### **Population Trends**

Area	1990	2000	2014
Pickens County	14,510	23,359	29,997
Jasper	1,991	2,548	3,744
Nelson	470	653	1,342
Talking Rock	62	65	65

Source: U.S. Census 1990-2014

#### **Population Projection**

	2015	2020	2025	2030
	2013	2020	2025	2030
Pickens	30,218	31,781	33,262	34,610
Source: Gov	vernor's Offi	ce of Plannir	g and Budge	et




Figure 1: Wordle created from the Community Survey asking citizens how they would describe Pickens County

desired development patterns and supporting land uses with a future development map for unincorporated Pickens County and the municipalities of Jasper, Nelson, and Talking Rock. The Comprehensive Plan serves the purpose of meeting the intent of the Georgia Department of Community Affairs' (DCA) "Standards and Procedures for Local Comprehensive Planning," as established on March 1, 2014. Preparation in accordance with these standards is an essential requirement in maintaining status as a Qualified Local Government. State law requires Pickens County and its municipalities to update their respective comprehensive plans by June 30, 2018. This plan fully updates the Pickens County Comprehensive Plan 2008-2028 adopted in 2013 by the Pickens County Board of Commissioners and the mayor and city councils of Jasper, Nelson, and Talking Rock. the 2013 plan, this 2018 update will serve as the a comprehensive plan for unincorporated Pickens Cou and the municipalities of Jasper, Nelson, and Talking Rock.

# HOW DO WE GET THERE? WHERE DO WE WANT TO BE? WHERE ARE WE NOW?

# COMMUNITY PARTICIPATION AND INVOLVEMENT

Creating a functional comprehe defining a common vision for the future evelopment of the community. A community vision verall image of what the community w nts to be and how it wants to look at some point in the fu se. It is the starting point for creating a plan and actions to plement the plan. A successful visioning process requires meaningful participation from a wide range of community stakeholders.



Figure 2: Article written and published by the Pickens County Progress

Pickens County residents, property owners, business owners and other stakeholders contributed to the production of the *Comprehensive Plan*. Due to the participation involved in the process, the *Comprehensive Plan* should generate local pride and enthusiasm about the future of the county and each city encouraging citizens to remain engaged in the development process in order to ensure that each local government implements the plan.

## **PUBLIC HEARINGS**

The initial public hearing was held at the Pickens County Commissioner's chambers in the City of Jasper on May 2, 2017 and was very well attended. Several articles were published in the local paper to ensure public awareness of the plan and process as well as the understanding that public input is not only preferred but, in fact, a keystone in creating an effective plan. The second and final public hearing was held at the same location on Monday April 30, 2018.



Figure 3: The initial public hearing in Jasper May, 2017

#### **COMMUNITY SURVEY**

Immediately following the initial public hearing the Northwest Georgia Regional Commission worked wi Pickens County planning officials to create a community survey in order to gather initial infor prior to the initial stakeholder meeting. The surve once created, was uploaded to the internet via a smartphone friendly survey software and, e hyperlinks were posted on several local gov websites and social media accounts. stom U created and posted in the local ne r along with a hard copy of the survey which citize ouid fill out and mail-in. Email blasts were omote the survey which remained offine for proximately one month. Once the survey and the response s halted data was processed the plank re pleased to see that 734 surveys had been conpleted. The results generated from this survey process can be found in Appendix A.



Figure 4: Fourth joint Stakeholder meeting in Jasper

#### Survey offers chance for new ideas

The people of Pickens County have an opportunity at the moment that they actually have almost any time — to voice or opinions on the future of the county.

"Public comment" appears on most meeting agendas, but rarely is it taken advantage of.

We'd commend Commission Chair Rob Jones for running a particularly open government with meetings that encourage interaction with anyone who shows the people of the properties of the strength of the short survey out. Let's see what the consensus is around here regarding something happen lies a step called consensus — what do the majority of your one, a consensus must be reckoned with.

Figure 5: Article written and published by the Pickens County Progress

#### Should city and county combine water/sewage systems?



Figure 6: Article written and published by the Pickens County Progress

## STAKEHOLDER MEETINGS

Each government appointed members from their locality who displayed the leadership, ambition, and visionary capabilities to guide the community towards a mutual destination. These community stakeholders develop symbiotic relationships that will create not only a document but also a vested interest in the plans successful administration. Pickens County and the municipalities of Jasper, Nelson, and Talking Rock appointed a diverse group of community leaders who volunteered to attend bi-monthly scheduled meetings at the Pickens County administration building in the City of Jasper.



Figure 7: Joint Stakeholder's Meeting in Jasper

## Pickens County Joint Comprehensive Plan I sout Results Summary data of input from residents / property owners / business owner / owners / business owner / owners / business owner / owners / ow

May 2017 to January 2018
Results from 2017 survey (743 responses); stakeholders mtgs (4); numerous adj. dual en ails/phone calls/face-to-face discussions

OPIC OF INTEREST	MAJORITY VIEW	SIGNIFICANT MINORITY VIEW
ontributing factors to	Scenic views and natura was	Friendly neighbors
ickens area quality of life	Overall safe place to live	Outdoor activities (hunting, fishing, hiking)
•	Small town atmosy re	Good fire, police, EMS protection
actors holding back	Lack of entertainment it ages	Population increasing too rapidly
ickens area from having	Lack of career opportunities	Too much traffic
n exceptional quality of life	Lack of loce Yestaux	Loss of natural scenic character
There you would take	Burnt dountain / overlo / scenic spots	Woodbridge Inn restaurant
ut-of-town visitors	Dow Jasper	61 Main restaurant
	Downto Salking Rock	Tate House
rojects you would support	Invest in the do www.s	Improve public education
improve the Pickens area	Improve public pa	Improve transportation infrastructure
-	Recruit more local usinesses	Increase & improve water & sewer infrastructure
conomic Development	Promote quality jobs - mostly retail/service here	Technical college, if improved, could help development
-	Promote flexibility/openness to diversified businesses	Options for alcohol-related businesses not fully utilized
	(agri-business; tourism; industrial; institutional)	Perception that it may be difficult to do business here
	Promote development based on assets/resources	Proximity to ATL has goods/bads (fairly close to jobs and
	(airport, hospital, hwy515, railroad, safe place, schools)	retail/services/restaurants but dollars spent out of town)
	Promote area as senior retirement destination	Promote area as a less regulated, more conservative, saf-
	Promote full-service community with adequate	patriotic alternative to many Metro ATL communities
	jobs, entertainment, parks, schools	Inferior broadband/telecom coverage discourages devt
	Consider holistic approach to having all necessary	Improve Gateway to Jasper along W. Church St
	infrastructure in place to promote commercial growth	Develop a new light industrial park & promote manuf.
		Adopt architectural control standards, especially Jasper

Figure 8: Exert drafted from input gathered during the previous four joint stakeholder meetings presented at fifth joint stakeholder meeting

## JOINT COMMUNITY GOALS



The purpose of the Community Goals element is to lay out a road map for the community's future, developed through a very public process of involving community leaders and stakeholders in making key decisions about the future of the community. The community goals are the most important part of the plan, for they identify the community's direction for the future, and are intended to generate local pride and enthusiasm for the future of the community, thereby leading citizens and leadership to act to ensure that the plan is implemented.

## **COMMUNITY-WIDE VISION**

The Community Vision section paints a picture of what Pickens County desires to become complete descriptions provides the development patterns envisioned. This s tion begins with the vision statement for Pil County and our municipalities along with act steps and guiding policies. Each jurise the county will have more specific goals their land use section that inclus Development Map with supporting chater area descriptions.



Figure 9: Wordle created from community survey asking citizens what they would like Pickens County to be like in twenty years

## VISION STATEMENT

Pickens County and our municipalities are a proud and vibrant community that work to promote sustainability and self-sufficiency. We embrace our history while coming together as a community to promote economic growth and development, protect our natural and cultural resources, and build a successful future for our children through actions listed below:



## **Economic Development**

- Actively promote and pursue new and innovative businesses to diversify and strengthen our local economy, while simultaneously investing in and retaining a high-quality environment for our existing businesses
- Partner with private providers to Achieve Broadband Connectivity Everywhere in Pickens County.

## Housing

- Promoting a diversified housing stock for our current and future residents of all socioeconomic tiers while protecting the character of existing neighborhoods from inappropriate development
- Encourage infill housing within unfinished residential developments as well as neighborhood revitalizates especially in areas where blighted properties are common



## **Transportation**

- Providing a variety of walkable eight ds with sidewalks, greenway trails, and bike lanes in appropriate locations
- An inclusive community that fees a variety of public transportation opportunities or its residents, with special attention given to those disadvantaged by age, income, or special needs













## **Natural and Cultural Resources**

 Embrace our history by supporting the preservation of historic resources and neighborhoods for the coming generations to enjoy



Figure 10: Historic Tate Mansion in Pickens County

- Strongly enforce codes and ordinances to ensure our community remains clean, comfortable, nice, peaceful, and most of all family-friendly
- Continue to support our technical college that, through its attractive programs and an enriching educational environment, produces a skilled workforce for our community and region



Figure 11: Grandview Lake in Pickens County

## **Community Facilities and Services**

- Become community rich with neighborhood parks and trail systems that provide recreational opportunities for our residents and visitors
- Research and pursue resources related to water and sewer service areas to better plan for need expansions regarding service areas or system capacity where it is found to be feasible at a second



Figure 12: Pickens County Fire Department's Yellow Creek Fire Station

#### **Land Use**

 Guiding future development who informed and use plans that take into account the partection of our natural resources, reduce spracking revelopment, and determine where future growth is or is not suitable by considering the Smart Growth goals below:



#### **Healthier, Safer Communities**

A central goal is to improve the quality of neighborhoods where we live. Our efforts will make our communities healthier, safer, more convenient, more attractive, and more affordable.

## **Protecting the Environment**

Neighborhoods designed to reduce our dependence on automobiles also reduce our impact on the environment. By creating streetscapes that encourage walking and biking, we create opportunities for individuals to reduce their carbon footprint. Reducing environmental impacts may also occur through promotion of recycling throughout the community and strong enforcement of best management practices for erosion and sedimentation control.

#### **Better Access, Less Traffic**

Mixing land uses, clustering development, and providing multiple transportation choices helps us to encourage healthier lifestyles, manage congestion, pollute less, and save energy.

#### Thriving Cities, Suburbs, and Towns

By guiding development to areas already served by water and/or sewer service, we maximize our investments in transportation, schools, libraries, and other public services. Our public dollars can serve the community where people live today.

#### **Shared Benefits**

Building a comprehensive transportation system and locating jobs and accessible housing within reach of each other expands opportunities for all income levels.

#### **Lower Costs, Lower Taxes**

Taking advantage of existing infrastructure keeps taxes down Convenient transportation choices also reduce our household transportation costs, leaving fancties with more money for other needs.

## **Keeping Open Space Open**

Protecting our natural resources creates healthier and ad cleaner drinking water. From forests and farms to wetlands and wildlife, let us pass on to our a tren the landscapes we love.

## **JOINT POLICIES**

Policies are adopted to provide ongoin guidance and direction to local officials. They provide a basis for making decisions in Imparating the comprehensive plan, including achieving the Community Vision and appropriately addressing the Community's Needs and Opportunities.

These policies have been review of a ld approved by Pickens County and each of the municipalities: City of Jasper, City of Nelson, and Town of Talking Rock.

## 1. Economic Development

- 1. Pickens County and its cities will support an on-going, coordinated economic development program resulting in a diversified economic base, which will raise income levels.
- 2. We will encourage re-investment in older, declining commercial corridors.
- 3. We will support and assist existing businesses and industries to grow and expand in the county and cities.

- 4. We will enhance the historical, aesthetic, and economic vitality of our downtowns and other existing commercial areas to create a unique atmosphere for shopping, entertainment and cultural activities.
- 5. We will support the development and promotion of tourism opportunities that utilize our mountain resources, marble mining heritage, and other historic events and places.
- 6. We will work with various state and federal agencies as well as local providers in order to improve broadband access throughout Pickens County, Jasper, Nelson, and Talking Rock.

## 2. Housing

- 1. We will support affordable housing opportunities to ensure that all those who work in the community have a viable option to live here.
- 2. We will stimulate infill housing development if existing neighborhoods.
- 3. We will encourage development of housing opportunities that enable residents to live close to their places of employment.
- 4. We will support the development of housing apportunities and choices that allow people upward mobility from rental transfer to nome-ownership.
- 5. We will support opportunities for "axing in place" and other housing needs.

## 3. Infrastructure and a ilitie

- 1. We will continuously plant of develop an adequate and economical supply of water and sewer service to most the rowth and development needs of the county and incorporated areas
- 2. We will continue evaluate public water and sewer service demands, and program system improvements in eas of the county and cities where development is planned.
- 3. We will support the development of private wastewater treatment facilities in planned communities where appropriate.
- 5. We will ensure that new development does not cause a decline in existing levels of service for the community's residents and employers.
- 6. We will limit development within the county to areas that can be reasonably served by public infrastructure.
- 7. We will ensure that public facilities and services needed to accommodate future development are provided concurrent with new development.

- 8. We will coordinate the provision of public facilities and services with land use planning to promote more compact nodal development in areas identified on the Future Development Map.
- 9. We will consider and support all alternative finance mechanisms (impact fees, special improvement districts, SPLOST, grants, etc.) necessary to provide needed public infrastructure and services.
- 10. We will support the development of neighborhood parks as well as larger county parks.
- 11. We will continually evaluate fire protection needs and program system improvements where needed.

## 4. Transportation

- 1. We will continually improve the transportation strem to provide for the safe and efficient movement of people and goods with in the count, and cities and with adjoining counties.
- 2. We will target transportation improvements a support desired development patterns for the community (recognizing that ready available) of transportation creates demand for and development in adjacent area.
- 3. We will design and reconstruct roadways using context sensitive design considerations that enhance community against as and minimize impacts on the environment and our historic resources.
- 4. We will plan our new and) a reconstructed roadways to include consideration of multiple functions, including a destrian facilities, parking, bicycle routes, public transit (if applicable) as we as local vehicular circulation.
- 5. We will promote connections between subdivisions) in the non-rural areas of the county.
- 6. We support the creation of a community-wide greenway or multi-use path network for pedestrians and cyclists.

## 5. Natural and Cultural Resources

- 1. We will support Federal and State protection measures that preserve water quality and endangered species habitat.
- 2. We will encourage the preservation of fragile mountain ecology and scenic views.
- 3. We will ensure safe and adequate water supplies through protection of ground and surface water resources.

- 4. We will promote the benefits of open space and tree preservation in all developments.
- 5. We will support the preservation of important historic resources in the county.

## 6. Land Development

We will embrace the following Smart Growth Goals and Principles for shaping our land use and development activity.

#### **Principles**

Our Smart Growth goals will be implemented via the following principles.

- 1. Provide a variety of transportation choices.
- 2. Mix land uses.
- Create a range of housing opportunities and choices.
- 4. Create walkable neighborhoods.
- 5. Encourage community and stakeholder collaboration
- 6. Foster distinctive, attractive communities who a strong sense of place.
- 7. Make development decisions predictable, fair and cost effective.
- 8. Preserve Open Space, farmland, natural areas.
- 9. Strengthen and direct development towards sisting communities.
- 10. Take advantage of compact build lesign and efficient infrastructure design.

## 7. Intergovernmental Coordination

- 1. We will seek opportunities to stare services and facilities with neighboring jurisdictions when mutually and
- 2. We will work jointly managing ing jurisdictions to develop solutions on multijurisdictional issues such as watershed protection, stormwater management and environmental protection.
- 3. We will share informat, with other jurisdictions when making decisions that are likely to impact them.
- 4. We will provide input to other jurisdictions when they are making decisions that are likely to impact our jurisdictions.
- 5. We will coordinate with the Pickens County Board of Education in regard to decisions to build new school facilities and the use of schools as community facilities.
- 6. Local public safety officials will work cooperatively with E.M.A staff to administer the Pickens Hazard Mitigation Plan 2013. The Emergency Management Agency (E.M.A.) is the local arm of Federal Emergency Management Agency (F.E.M.A.) and Georgia Emergency Management Agency (G.E.M.A.) each of which are part of the Office of Homeland Security.

## PICKENS COUNTY OVERVIEW

## Geography

Interstate 575/Highway 515 corridor and located in the foothills, of the Appalachians. The three incorporated cities of Jasper, Nelson, and Talking Rock along with several unincorporated communities such as Tate, Marble Hill, and Hinton are also located within Pickens County. The County was created by land derived from Cherokee and Gilmer Counties.

## **History**

Pickens County, founded in 1853, is a community rich in history ranging from the Cherokee Indians to the Industrial Revolution and much more. Although it was named after Andrew Pickens, a Revolutionary War hero, Pickens County's history primarily revolves around the marble industry and railway. The county sits on a sea of the sought after stone most of it Georgia white, but also some the relational marble. The mining of this marble has been occurring in Pickens County since the 1530's, applying it for the

Lincoln Memorial, the U.S. Cap of Building, and still today for imbstores for the U.S. Military, as well as to se in pharmaceuticals, agriculture, cosmetics, and other properties. Marble has been the building material of choice for structures in the county, as well, such as the historic Tate House, the Pickens County Courthouse, and the historic Tate Elementary School, the only school in the U.S. built of marble.



Total Are 233 square miles

Highest elevation: The 3,288 foot summit of punt Oglethorpe, the southernmost peak in the Blue Ridge Mountains and, for a number of years, the southern terminus of the Appalachian Other notable peaks: Sharp Top Mountain and Sharp Mountain. One of the best viewpoints of Sharp Top Mountain is from Grandview Lake Dam on Grandview Road. Source: Pickens County Government Website

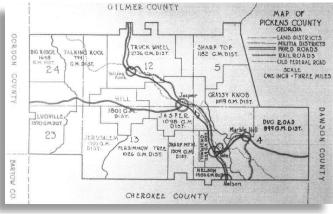


Figure 13: Historic map of Pickens County

## **Educational Assets**

Pickens County boasts strong community assets such as its healthcare systems and award-winning public schools. The nation's Head Start program was, in fact, pioneered here in Pickens County. Upon graduation, students may learn employable skills at Chattahoochee Technical College's Appalachian campus in Jasper, or go just a few miles away to earn college degrees at such quality institutions as Reinhardt University or the University of North Georgia.



Figure 14: Chattahoochee Tech located in Jasper, Photo courtesy of Pickens Chamber of Commerce

## **Healthcare System**

Piedmont Mountainside Hospital anchors the area's healthcare systems and contributes to the community' focus on wellness. Pickens County ranks as the 32 healthiest of Georgia's 159 counties by the Report Wood Johnson Foundation's County Health Rankings for 2017. Pickens County residents are also served by the Pickens County Health Department, which ensure that even the needlest citizens can receive quality, low cost or no cost healthcare.



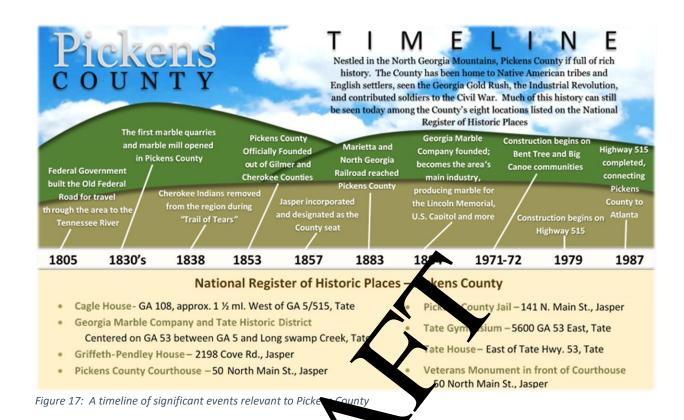
Figure 15: Piedmont Mountainside Hospital

## Other Community (1981)

Although much of Pickens county would be classified as rural character, great place to shop dine, and lodge can be found with only a brief compute. Social events and festivals such as *Jeep Fest* and the *Marble Fest* tend to draw rather large crowds from around the region and state. Given the abundance of natural land in Pickens County there are many locations that provide great locations for passive recreation opportunities to hike, bike, camp, and fish.



Figure 16: Marble Fest in Downtown Jasper, Photo courtesy of Pickens County Chamber of Commerce






Figure 18: Photo from inside Blue Ridge Marble Co. in Nelson. Photo courtesy of Pickens County Marble Museum



Figure 19: Historic Tate Train Depot, recently restored and relocated

## LAND USE IN PICKENS COUNTY

## **Summary of Land Use**

The predominant land use throughout Pickens County continues to be rural in nature, which is due primarily to the lack of interstate access, mountainous terrain, current agricultural practices, and limited water and wastewater infrastructure. This overall rural character, however, is also the prevailing trait throughout the northwest Georgia region for many of the same reasons. Areas of greater population density throughout the county are mostly centralized within or surrounding Pickens' three municipalities due to infrastructure availability such as sewer and water. These areas of higher population density are also where commer activity is typically focused. There unincorporated areas within the county that have be developed as large planned communities such as Big Canoe and Bent Tree which both display a co density of residential development along with amount to serve these private developments. population density and commercial land seen surrounding the County's a ors like State Route 515, and Highways 108, 13 and 53. There are several crossroad communit. throughout the county, although lacking incorporated status, display uch a traits of a community center the Tate, Blaine, Marble Hill. and Hil Communities. Commercial/industrial activity in Pickens County is generally seen along the primary corridors such as state highways 515, 108, 136, and 53.



Fig. 20: Yiew of Sandy Bottom Farms from the Tax Jansion



Figure 22: Vacant store near the City of Nelson



Figure 21: Imerys Marble processing plant in the Marble Hill Community



Figure 23: Panoramic view of Sharp Top Mountain in Pickens County

## Land Use Analysis Methodology

This land use analysis relied heavily on GIS to identify a map current conditions, with a base map of the watersheds and ground water recharge areas sourced the 2012 Northwest Georgia Regional Reso located in Appendix C. Development of land and Ire of services via infrastructure are heavily influe ed by the contour of the land which varies great roughout Pickens astev ater and drinking County's mountainous terrain. , ianu uevelopment water systems optimize downslope is less expensive on flat land, modity in Pickens erce co. County; and central travel corridors ten ollow ridge lines. Arguably, the most significant challenge for Pickens County's



future, not unlike state and a shall challenges, is the management of its water. As previously stated, access to drinking water who e a limiting factor on the county's growth while obligations to manage wastewater and stormwater can quickly become crippling government costs, passed along to businesses, residents, and tourists therefore making the county an expensive place to live and conduct business. The land use conversation revealed the need for continuing to direct future growth in areas already supplied with water and wastewater services, while encouraging future development to be impact conscious in its footprint and connections. In prioritizing new development on vacant lots already served by water and sewer and prioritizing redevelopment in both established residential and commercial centers, both county government and future residents benefit from cost savings while natural resource impacts are minimized. Unmanaged development patterns can also worsen traffic and erode natural amenities highly valued among residents. As a result, the following character areas reflect strategies which leverage existing infrastructure and established neighborhoods while accommodating growth in more natural or rural expanses through moderation and character specific approaches.

This Land Use Plan supports the Community's Smart Growth Goals identified previously:

- PROTECT AND PRESERVE NATURAL RESOURCES-Protecting the Environment
- TARGET GROWTH- Keeping Open Space Open
- LEVERAGE AND PROMOTE EXISTING AND NEW ASSETS- Thriving Cities, Suburbs, and Towns
- CREATE CONNECTIONS- Better Access, Less Traffic, and Shared Benefits
- MAINTAIN FISCAL VIABILITY- Lower Costs, Lower Taxes

# Overview of Character Area Planning

2013 Comprehensive The Plan used development maps with character areas to describe an plan land use in the county. Character area planning combines form and function to define distinct areas community and move the community toward it The goal is to identify overall patter development, not just individual land uses on lot-by lot basis. A character area has unique character, holds hen given potential to develop into a e are planning and guidance, or must be red for in special ways because of its partial development issues. Character area planning consideration to geographical features, like floozplains and existing greenspace, when planning future development. The 2013 Comprehensive Plan also followed the Transect Model, where character areas run the gamut from the least developed, most rural area. "Greenspace/Conservation", to the most developed "Industrial" areas. Future development maps graphically guide managers in planning commercial, industrial, residential, and recreational development with the geography and existing land uses in mind.




Figure 24: Pickens County High School

## CITY OF JASPER OVERVIEW

## Geography

Perched on a ridge a little east of the geographic center of Pickens County sets the City of Jasper. Since the City's humble beginnings it has expanded its boundaries immensely. This growth is primarily attributed to the commercial and industrial development made possible by the railway and more recently State Route 515. Due to Jasper's placement on the ridge, one can enjoy a view of the surrounding mountains from almost anywhere inside the city.



## **History**

The City of Jasper, founded in 1857 as the County's seat, was named after the Revolutionary War herd Se William Jasper. As with most historically communities, the railroad brough opportunity for commerce that nad ot previously The railroad was the existed. s conduit for importing equipment and supplies as w exporting the heavy marble products from the unt s mines and the county seat, Jasper milling operations. Ban became the central business district within Pickens County facilitating both comme cial and residential development. Jasper's overall growth can be most attributed to the creation and capacity of its water and sewer utilities. As the use of the railroads decreased in recent decades, creation of the Appalachian Regional Highway (State Route 515) has allowed economic prosperity to continue in the City of Jasper.



Figure 25: Historic Kirby-Quinton Cabin restored and relocated to downtown Jasper



Figure 26: Fully Functional Historic Jasper Water Tower

# **Other Community Amenities**

Jasper is by far the largest and most dynamic city within Pickens County boasting a busy historic downtown, diverse residential housing stock, and ever-growing commercial corridor. Much of the growth and development in Jasper, as stated previously, was made possible by the City's water and sewer infrastructure. Being the County's seat Jasper is home to many of the previously mentioned assets such as Chattahoochee Technical College, Piedmont Mountainside Hospital, and the location of Marble Fest. Jasper also has several recreational assets such as its main city park located on Pioneer Road, Peace Park, and Lee Newton Park offering a pond, two playgrounds, obstacle course, grills, tennis courts, bathrooms and walking trails.



Figure 27: Jasper's City Park, located on Pioneer Road



Figure 28: Peace Park, located in downtown Jasper

# LAND USE IN JASPER

# Summary of Land Use

One will observe more diverse land teristics within the City of Jasper than anywher alse in Pickens County. This is not unusual given the Jasper is both the largest municipality with Rickens County as well as the County's seat. Land use character valies from the city's historic downtown, historic and modern residential neighborhoods, industrial, and modern "big box" commercial development along or near State Route 515. The City's ability to serve its citizens and land owners public water and wastewater utilities created opportunities for increased density and high intensity uses not found in most areas of the Pickens County. By promoting their utilities the City of Jasper has the ability to continue to increase its incorporated boundaries prudently as prospective development occurs. analytic methodology and character area style of land use planning for the City of Jasper followed the same technique as noted in initial Pickens County section.



Figure 29: Historic Marker interpreting the Old Pickens County Jail in downtown Jasper

# CITY OF NELSON OVERVIEW

# Geography

Along Pickens County's southern border with Cherokee County the City of Nelson lies just east of center. The City's incorporated boundaries span beyond Pickens' borders into Cherokee County creating a dual jurisdictional city. South on old 5 lies the City of Ball Ground and North is unincorporated Tate. The North end of I-575 and South end of State Route 515 are at the County line just to the Southwest of Nelson.



# **History**

The City of Nelson is named after John Nelson, early landowner, farmer, and rifle maker. Nelson is served through its downtown by the Georgia Northeastern Railroad, and by the former route of State Route 5 along its Main Street. A railroad line built in 1883 from Atlanta through the valleys and mountain passes of Pickens County to Tate and Nelson made possible the development of large marble quarries. One of the larges, parble veins in the world is in Pickens Count, running at least four miles long. It is chalf-mile deep and almost that wide in places. Over 50 percent of the



Figure 30: Marble being shipped via rail from Blue Ridge Marble Co.

monuments in Washington D.C. are made from Pickens County marble milled here in Nelson. Many stone cutters and other workers who migrated from either Italy or Scotland in the early years of the industry settled in Nelson to work in the area's marble industry. Today, the Georgia Northeastern Railroad operates between Tate, and the CSX Interchange at Elizabeth (Marietta) five days a week. The Georgia Marble rail lines at Tate, Marble Hill, and the Blue Ridge Scenic Railroad at Blue Ridge, Georgia are also operated by GNRR.

Truly an International City, Nelson was home to approximately 50 Italian families brought to Nelson by the Georgia Marble Company because of their skilled craftsmanship in marble carving and sculpting. They worked here side by side with other Nelson residents to craft some of the

most widely recognized structures in America, and even around the world today. Some of these include headstones at Arlington National Cemetery, the East front to the U.S. Capital Building, The Lincoln Memorial, the Russian Embassy, The New York Stock Exchange, The Federal Reserve Bank, and St. Peters Cathedral in the Loop Downtown Chicago. The Structural Division in Nelson was formed early in the industry's history to handle the many requests for structural marble. At the Nelson facility the marble was/is shaped into panels, columns, floor



Figure 31: Marble Lathe inside Blue Ridge Marble Co.

tiles and all special needs specified by the architect. The structural Division has seen many architectural styles come and go over the past century, architectural and type of design old or new.

#### Other Notable Amenities

The City of Nelson's city park and baseball field nature trail, and marble museum are currently its most notable amenities. The Marble Museum is located in the Nelson City Hall. The Museum into des a warround exhibit of examples of fine marble and chows the history of marble mining in Pick as County. All historical photos included in the doctor ent were provided by the Nelson M rble Museum.



Figure 32: Exhibits on display inside the Pickens County Marble Museum and Nelson City Hall

# **Community Vision Statement**

The City of Nelson will retain its traditional small community roots while continuing to evolve into a dynamic, active town adjacent to the fast-growing suburbs of Cherokee County by utilizing the following implementation strategies:

 Work with the Chamber of Commerce to promote a variety of commercial and industrial uses depending on location and demand.



Figure 33: City limits sign in Nelson

- Work cooperatively with Pickens County and Cherokee County officers to maintain a safe community with clean streets and properties and structurally sound residences. If desired, consider contracting with service providers for an increased level of code enforcement.
- Continually maintain and increase parks & recreation facilities as well as community center facilities.
- Work with Cherokee Water & Sewer Authority representatives to plan for continual maintenance and, where possible, upgrades to existing water lines.
- Plan for whether or not future annexations and rezonings for higher uses (residential to commercial or residential to industrial examples) may be appropriate. Consider whether or not, depending on ability to install an adequate septic system, rezonings for increased residents. density may be appropriate.
- Continually maintain and, where appropriate add sidewalks throughout the appropriate



Figure 34: Nelson's nature trailhead



Figure 35: Baseball Field at Nelson's City Park

# LAND USE IN NELSON

# **Summary of Land Use**

Nelson is a small, rural community with city limits that extend from southern Pickens County into northern Cherokee County. Old Highway 5 runs north-south through Nelson and connects the city to Tate to the north and Ball Ground to the south. The downtown contains a few small commercial enterprises and a large marble stone processing plant, which dominates the downtown area. There are newer subdivision developments as well as older, deteriorating housing in the city. The city has no sewer services, and water is provided by the Cherokee County Water Authorit Public safety services are provided to Nelson through agreements with Pickens County and Cherokee 🕰 The City constructed a new city hall in 2002. The city also owns a 7 acre park, which contains a ball field, playground, a multi-purpose court and walkin analytic methodology and character area style use planning for the City of Nelson wed the technique as noted in initial Picker Courty section.



Figure 36: Georgia Marble Co. milling facility, ocated behind Nelson's City Hall

# **Development Patterns**

The future development pattern should seek to:

- Preserve the historical contex of Nelson's early development and its association with the marble mining and processing industry.
- Increase commercial and industrial development along Old Highway 5.
- Improve the downtown area with improved sidewalks, street lighting, and other features.
- Increase and improve park and community center facilities in the city.
- Maintain a rural village atmosphere.



Figure 37: Nelson's City park playground

# TOWN OF TALKING ROCK OVERVIEW

#### **GEOGRAPHY**

he Town of Talking Rock is nestled in the foothills of the North Georgia Mountains between the cities of Ellijay and Jasper in Pickens County. Happily, the third smallest town in the state of Georgia, Talking Rock has not changed much since its beginning in 1883, when the train was the lifeline of the town.



#### **HISTORY**

Talking Rock's history is rich with stories about the Trail of Tears, the Civil War, the railroad, and the Great The origination of the town's name is unclear and many interesting stories regarding its derivation. individuals believe that it's from the ng ise of he water folling over the rocks in our beautiful creek like the ave a talk with a story of folks sitting for a spell on a rock to neighbor. Still others believe that the ame ginated with the local Indians. The railro d played a tal part in the lives of the residents by providing source or shipping cotton grown in the community, mail do ery, and travel to other parts of the state. The once busy depot saw an average of four trains a day. In more recent years the town has purchased two historic rail cars which rest on a former spur track in front of the town hall and parallel to the modern railway. The town's plan is to restore the railcars with the purpose of interpreting historic transportation related to the town's history. The town's historic schoolhouse, seen in figure 39, has been restored and is now yet another asset to the vintage aesthetics of the town center.



Figure 39: Historic Talking Rock Schoolhouse



Figure 38: Hollyhocks Antiques on Hwy 136 in Talking Rock

#### **Other Notable Amenities**

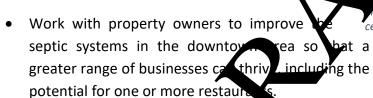
While it may be lacking a bustling central business district the Town of Talking Rock's town center has several notable assets such as the general store, a landmark antique shop, and a large passive recreation park adjacent to Talking Rock Creek which draws individuals and families from across the area. Talking Rock is also the location of Heritage Days, an annual festival that draws an impressive crowd year after year.



Figure 40: Heritage Days 2016, Photo courtesy of the Pickens County Progress

# **Community Vision Statement**

Talking Rock will remain a rural town that retains its historical characteristics. The downtown area, including the popular park along Talking Rock Creek, will continue to be a dynamic, scenif destination for residents and visitors by adhering to the following implementation strategies:





- Provide assistance to property owners to preserve and rehabilitate historical buildings.
- Develop and implement a streetscape plan (lighting, landscaping, sidewalks, pavilion or stage, etc.) in the downtown area to accommodate festivals and other events.



gure 41: Historic caboose in Talking Rock's town



Figure 42: Bluegrass band performing during the Town's annual Heritage Days Festival

- Refurbish railroad cars for greater use as a tourist attraction.
- Support and promote positive community events at the park building, fire station, area churches, and other nearby facilities.
- Work cooperatively with business representatives and landowners for development and redevelopment for agri-business and agri-tourism in all areas of the community.
- Support and promote continual maintenance and expansion of the park.

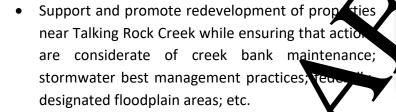




Figure 43: Talking Rock Creek bank erosion within the Town's park



Figure 44: Historic building along GA. Highway 136 in Talking Rock



Figure 46: View of the extensive handicap accessible nature trail within the Town's park



Figure 45: Covered picnic area and sanitary facilities located in the town park

# LAND USE IN TALKING ROCK

# **Land Use Summary**

Talking Rock was once located on a major highway, but the modern primary arterial corridor State Highway 515 bypasses the town. An active rail line also passes through the town center. A small historical commercial district exists in the center of the town along State Highway 136. Several downtown buildings have been renovated and are now occupied by antique stores and other tourist oriented businesses. The town has been promoting its historical heritage and is seeing renewed interest in historic preservation development opportunities. Other land uses in the older sections



yure 47: View of Talking Rock's town center the rail crossing along GA. Highway 136

town include low density residential, public uses, and the town park. The park serves as a focal point and destination for residents and visitors are prov. Tourism-oriented businesses also operate in the nearby Talking Rock gateway intersection of Antioch Church Road and State Highway 136. The town is served by the Pickens County Water Authority, but Talking Rock lacks a centralized sewer system that would facilitate the analysis desire for light commercial growth and sustainability opportunities.

# **Development Pattern**

The future development pattern show seek to:

- Preserve the historical context of Tah. ig Rock's early development.
- Maintain a rural village a cosphere with a clearly defined town center subunded by low density residential uses and open space.



Figure 48: Business occupying historic structure in Talking Rock's town center along GA. Highway 136

# CHARACTER AREAS

# PICKENS COUNTY CHARACTER AREAS

# ARTERIAL COMMERCIAL CORRIDOR

#### Vision

A major transportation corridor, State Highway 515 and its surrounding parcels promote the free and efficient flow of traffic and goods and serve as an attractive gateway to Pickens County and the City of Jasper.

#### **Narrative**

State Highway 515 is the community's regional commercial corridor containing a mix of highway oriented businesses, large scale auto dealers, big box retailers, the Piedmo Mountainside hospital, multifamily residential the county airport, and the Airport Technology Business Park. Future development the hospital may include medical facilitie, one or more hotels, senior care facilities, dining services. State Highway 515 prov easy means of access # **5** the surrounding communities whose in abitants want to shop, dine or enjoy ther a nenities. The success of this area dependent ability of the city and county governments to cooperate and coordinate planning for this area. In this corridor, too, is the Pickens County Airport, located just west of the intersection of Highway 515 and Highway 53, with a 5000-foot full-service general aviation airport offering 24hour fueling, flight planning and hangar storage for private and business aircraft, and support for law enforcement, military training, Civil Air Patrol, flight training, aerial photography and surveys. A 17-acre extension of airport property is designed for commercial aircraft hangar development to attract businesses whose



Piedmont Mountainside Hospital



Development located at the Hwy. 53 and 515 intersection.



Looking north on Hwy. 515

operations require access to airport facilities. The runway accommodates general aviation traffic, including typical business jet aircraft. Local general aviation airports are recognized engines of business and economic development. With the extension of the runway to 5,500 feet, the leasing of parcels for construction of commercial hangars, the planned addition of T-hangars to meet the demand for private aircraft storage, the expansion of on-field businesses offering aircraft maintenance and other services and the anticipated construction of a new terminal facility, the airport is poised to attract new business and generate enhanced economic activity for the community.

#### **Development Patterns**

The development pattern should seek to:

- Improve traffic flow and minimize traffic congestion at intersections by promoting interparcel access and development of a system of connecting streets and/or frontage roads between major intersections.
- Accommodate a mix of uses that serves both local and regional markets.
- Provide adequate buffers between commercial uses an edjacent residential areas.

# **Primary Land Uses**

A mixture of primarily retail, restaurants, services offices, and institutional uses. High-density residential and/or senior residential may be appropriate. Proposals for industrial development would be reviewed based on a specific proposal and not on a speculative basis (for properties in unincorporated Pickens, we describe and use districts)

# **Implementation Strategies**

- Review and modify, if necessary City and County buffer requirements between commercial and residential areas.
- Review and modify, if necessity or dards for new commercial developments including exterior finish material, roof pitch signage, and landscaping.
- Prepare a plan for developing a system of connecting streets, frontage roads and other interparcel connectivity along the consideration to minimize excessive driveway cuts directly on the Highway.
- Extend water and sewer services, where necessary, to growth areas of the corridor.
- Explore incentives for existing development to retrofit to updated design standards.

- Sense of Place
- Growth Preparedness
- Regional Cooperation
- Regional Identity

# BENT TREE AND BIG CANOE AREA

#### Vision

Bent Tree and Big Canoe are unique, creative, and imaginative places that provide a mix of uses that result in live, work, play arrangements and lifestyles while preserving the county's scenic and unique environmental resources.

#### **Narrative**

Bent Tree and Big Canoe, planned multi-use gated developments, are home to permanent as well as seasonal residents. These developments include homes and facilities dating from the 1970s to the present and have not yet been fully built-out. Bent Tree and P.B. Canoe are recognized throughout Georgia and be ond as quality developments that contribute to the qualt. If life of Pickens County. Each community has thousands on residences, scenic mountain views, and beat a fivater features. Although the majority of Big Canoe is in Picken County, a significant portion of the community is across the line in Dawson County. Due to the lignificative of these developments, Bent Tree and P.B. Canoe may influence the development of pearby are so An example



Fig 75-49: Entrance at Bent Tree



Figure 50: Scenic View from within Bent Tree

is a cluster of commercial establishments wear the north entrance of Big Canoe. There may also be significant conservation reas present, such as the Potts Mountain area on the east side of Steve Tate Highway.

# Development Patterns The development pattern should seek to:

 Preserve rural character, scenic views and environmentally sensitive resources. Cluster residential development in a conservation subdivision design that incorporates significant amounts of open space and natural conservation areas.

Preserve natural hydrology and drainage ways.

Figure 51: Covered Bridge inside Big Canoe

- Limit grading and clearing.
- Preserve sufficient tree canopy during project development and building construction.

- Carefully design new road way construction to minimize scenic and environmental impacts.
- Utilize natural features for stormwater management.
- Provide a mix of housing types to meet the diverse needs of the population.
- Incorporate traditional neighborhood design that offers a mix of neighborhood commercial, civic, institutional and public gathering places within walking distances of residential areas. Assure that all public facilities and services (roads, utilities, fire protection, recreation, solid waste, etc.) serving new development and redevelopment are adequate to accommodate the population.



Figure 52: Example of an entrance at Big

 Plans within the gates of Bent Tree and Big Canoe may be dependent on covenants and association approvals


# **Primary Land Uses**

- Mixed residential uses and densities (dependence upon the availability of centralized sewer)
- Neighborhood commercial.
- Civic and institutional uses.
- Parks and recreation
- Open space and greenways.

# Implementation Strates

- Review and revise, if new ry, the County's Suburban Residential Private Community (SRPC) land use (zoning) district.
- Review and revise, if he essary, he County's development regulations related to planned communities.
- Encourage use of Conservation Design subdivision principles.
- Utilize Stormwater Better Site Design Standards from the Georgia Stormwater Management Manual to conserve natural areas, reduce impervious surfaces, and better integrate stormwater treatment in site planning and design. Support the development of private, centralized sewer services.
- Work cooperatively with Bent Tree and Big Canoe representatives on possible future signage and landscaping in nearby areas to improve gateways corridors to these communities, including Cove Road and Steve Tate Highway.
- Work cooperatively with representatives of new developments near these communities, such
  as new commercial and redeveloped commercial on Steve Tate Highway, to encourage
  quality design features in architecture and site design.

- Heritage Preservation
- Sense of Place
- Open Space and Wildlife Preservation
- Environmental Protection



# **BLAINE**

#### Vision

Blaine will remain a low-density crossroads community, presenting both residential and commercial opportunities. The clearly defined roadbed of the Old Federal Road, and the site of Fort Newnan, an Indian removal fort will be preserved, marked, and interpreted as significant Cherokee heritage sites, along with the adjacent cemetery. The old Blaine Store and the Masonic Lodge will remain important community landmarks, and will continue to serve the community.

#### **Narrative**

Blaine, near the site of the Cherokee village of Sanderstown, has long been the center of a small, rural community in the vicinity of the intersections of Hwy. 136 and Swan Bridge Rd, and Hwy. 136 and Antioch Church Road. Much of the area's character is defined by low-density development interspersed among woods and fields. The old Blaine Store is a defining feature of the area, as is the roadbed of the Old Federal Road (the Trail of Tears), which runs alongside the current Hwy. 136 and is clearly defined as a deep, linear threes in the ground.



Figure 1: Blaine Store near the Highway 136 and Swan Bridge Road inters tion

# **Development Patterns**

The development pattern show seek to:

- Preserve the Blaine Store, the jed of the Old Federal Road, and the site of Fort Newnan, along with the associated cemetery, as defining features of the area.
- Maintain the low-density development pattern, and conserve open space.

# **Primary Land Uses**

- Low density, single-family residential (ER, RR, SR county land use districts)
- Agriculture (AG, SA county land use districts)
- Neighborhood commercial (NC county land use district)

# **Implementation Strategies**

- Coordinate with property owners to define the parameters of Fort Newnan and the associated cemetery; protect them along with the roadbed of the Old Federal Road; and, promote them together as significant Cherokee heritage sites.
- Continue to recognize the location of Sanderstown, and recommend that developers take account of the possibility of Indian burial sites and significant archaeological remains.
- Continually maintain and, where necessary, upgrade county water lines in the Blaine area.
- Plan for a Blaine area park to include, if appropriate, playground equipment, a walking area, and/or other facilities.
- Work cooperatively with business representatives and landowners for development and redevelopment for agri-business and agri-tourism in the area.
- Support and promote area community events.



# EAST PICKENS CONSERVATION AREA


#### Vision

The county's most significant scenic views and environmentally sensitive area are preserved to maintain the County's image as the "Gateway to the Mountains".



#### **Narrative**

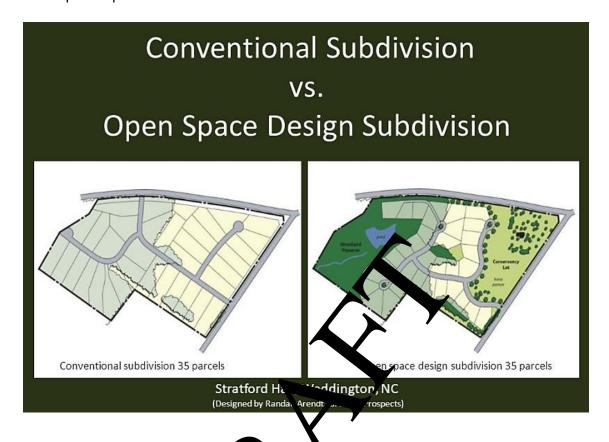
This area includes the high mountain ridges, steep slopes and stream valleys of eastern Pickens County. The higher elevations within the area qualify as "Protected Mountains" under the State Mountain Protection Act. Many of the streams and lakes contain endangered fish species, whose habitats can be negatively impacted by development activity. Because of the scenic qualities this area is an attractive location for



second home/retiree dealopments is well as permanent resident homes. Concerns about development in the area including wat in quality due to erosion from home construction and road construction; loss of trees; impact on scenic views; and new commercial retail, which may not be appropriate in this low-intense development area. The intent of this character area is to maintain scenic views, tree cover, and water quality that contribute to the community's character as the "Gateway to the Mountains." Since 2000, thousands of acres in East Pickens have been saved for conservation green space by nonprofits as well as the county government. Public, private, and nonprofit (open to public) trails are present in the area. Numerous residents have stated that the area's scenic views, wildlife, and outdoor activities are contributing factors to the community's quality of life. When asked where residents would take out-of-town visitors, many residents stated that they would show visitors scenic spots on and adjacent to Burnt Mountain Road, Cove Road, Grandview Road, and Monument Road. In addition to scenic areas and conservation green space, tourism-related businesses and retreat centers are present.

# **Development Pattern**

The development pattern should seek to:



- Protect steep slopes, scenic views and environmentally sensitive areas by maintaining low density development.
- Encourage new residential development in a conservation subdivision design that incorporates significant amount of op h space and natural conservation areas.
- Connect new conservation subdivisions to create the opportunity for a countywide network of greenways.
- Limit grading and clearing.
- Preserve natural hydrology and drainage ways.
- Preserve existing trees and sufficient canopy cover during development activity.
- Carefully design roadway construction to minimize scenic and environmental impacts.
- Utilize natural features for stormwater management

## **Primary Land Uses**

Greenway and Conservation Areas (county AG land use district)

- Undeveloped land left in a natural state
- Low-intensity single-family residential (county SA, ER, RR land use districts)
- trails (hiking, equestrian, non-motorized bike trails, etc. that do not conflict with one another)
- Tourism related businesses, event centers, and other facilities that would need conditional use approval

#### **Implementation Strategies**

- Maintain large lot size requirements for properties that do not use conservation / open space design development.
- Provide incentives to encourage use of Conservation Design subdivision principles.
- Utilize Best Management Practices for any land disturbance activities, including tree harvesting and utility construction
- Utilize Stormwater Better Site Design Standards from the Georgia Stormwater Management Manual to conserve natural areas, reduce imperious suffaces and better integrate stormwater treatment in site planning and design
- Promote the use of conservation easements and conhelp preserve environmentally sensitive land
- Utilize the Georgia Land Conservation Program as a source of grants, low interest loans and tax incentives for preservation of count space.
- Continually maintain city and county water lines serving the East Pickens area.
- Promote the East Pickens area as a nior retirement destination and work cooperatively with development representations new velopment proposals related to seniors.
- Work cooperatively with private and nonprofit groups with proposals for land conservation.
- Maintain standards for small free tanding signs as an example, new freestanding signs on local (non-State) roads in East Pickens should not exceed 10 feet and should not exceed 32 square feet in size.
- Plan for addition of educational signs in the Burnt Mountain overlook area informing visitors of the area's historic (original start of the Appalachian Trail), environmental, and scenic significance.

- Sense of Place
- Open Space Preservation
- Environmental Protection
- Growth Preparedness

# **FOOTHILLS CROSSROADS**

#### Vision

This crossroads area is developed as a village center that provides a variety of commercial services in support of surrounding residential development. Development contributes to the rural scenic and mountain architectural characteristics of the area.

#### **Narrative**

This crossroad community is a commercial area that serves the surrounding population including the residents of the Marble Hill community and population of nearby Big Canoe - a major second home/retiree home development. Population growth will continue to occur in the area and increase the demand for convenience goods and services. The area surrounding this crossroads is also characterized by rural scenic views with Figure 53 foothill mountain characteristics.



Figure 53: \ thills Shopping Center

# **Development Patterns**

The development pattern should sek to

- Provide a range of businesses serve the Marble Hill and East Pickens area (retail, restaurants, institutional features, on the services, etc.)
- Establish sidewalks and bike paths to connect the commercial center to residential developments that are any to occur.
- Limit the size and height of a as an example, freestanding signs over 15 feet tall and over 50 square feet in size may be excessive on the two-lane roads in this area.
- Landscape parking lots for new developments to provide shade and reduce impervious surfaces.
- Preserve the beautiful rural quality of the area immediately surrounding the area.
- Encourage compatible architectural styles that maintain local characteristics of surrounding developments.
- Reduce driveway cuts on Steve Tate Highway, SR 53, and Yellow Creek Road by promoting inter-parcel access and connecting roads.

# **Primary Land Uses**

- Mixed land use consisting of commercial retail and services, offices and low density residential off the main roads (county NC and HB districts on main roads such as Steve Tate Highway and Hwy 53; county ER, RR, and SR districts for properties on adjacent smaller roads)
- Public-semi-public institutional uses (Schools, churches, and civic uses.)

#### **Implementation Strategies**

- Develop a neighborhood park for the Foothills area to include, depending on local needs, playground equipment, walking areas, and/or other facilities.
- Work cooperatively with private and/or nonprofit groups who may wish to add signage in the Foothills area directing visitors to nearby places such as Big Canoe; churches; Gibbs Gardens; etc.
- Continually maintain and, where necessary, upgrade county water lines serving the Foothills area.
- Encourage new multi-use paths that could be used by setrians, cyclists, golf carts, etc.
- Work cooperatively with business representatives to constar tourism-related uses in this scenic mountain area.

- Sense of Place
- Open-space Preservation
- Appropriate Businesses
- Growth Preparedness

# **HINTON**

#### Vision

Hinton will continue to serve the surrounding area as a rural village center composed of a variety of low-intensity residential, commercial, and agricultural uses while accommodating growth. The agricultural and residential uses create Hinton's character while the need for a commercial core and the intersection create the location.

#### **NARRATIVE**

Hinton has historically been the center of a broad rural area surrounding the intersection of Hwy. 53, Carver's Mill Rd, Hwy. 136, and Bradley Rd. The character of the area is primarily determined by its open spaces and agricultural uses. The commercial uses in Hinton are geared toward supplying goods towards farmers and general merchandise to residents. Several aesthically unique and interesting buildings (primarily the feed & seed, and the old store) are central in defining the character of the area at the heart of the intersection. The Hinton fire community center, and nearby churches also serve as anchors for the area. The act the intersection are surrounded bad fringe of rural residential dev (interspersed with agricultural uses gradually gives way to (interspersed with limit residenti use).



**Hinton stores** 



Church facilities at Hinton.

# **Development Patterns**

Hinton is a model of a rural,

The development pattern should seek to:

• Maintain the historic, rural commercial crossroads pattern of development.

sicultu al village center.

Maintain historic building characteristics, setbacks and uses.

#### **Primary Land Uses**

 Mixed land uses with neighborhood/agricultural commercial at the center, surrounded by low-density residential, surrounded by agriculture. (AG, SA, ER, RR, SR, NC county land use districts) • Variety of Commercial, depending on specific request, may be acceptable on the arterial Highway 53 corridor in the Hinton Area (NC, HB county land use districts).

# **Implementation Strategies**

- New commercial development should be agriculture-related and/or neighborhood focused retail or services unless located on Highway 53, where various commercial uses may be acceptable.
- Support and promote positive community events at the community center, fire station, area churches, and other nearby facilities.
- Work cooperatively with business representatives and landowners for development and redevelopment for agri-business and agri-tourism.

• Continually maintain and, where necessary, upgrade county water lines serving the Hinton



### MARBLE HILL



Figure 55: Looking southeast along GA. Highway 53

#### Vision

The Marble Hill area includes much of southeas Pickens County. The vision for this area is to retain its historic significance of marble heritage and to grow with new development and redevelop single-family housing with a variety of sice rand

#### **Narrative**

Marble Hill, along with Nelson and te, has historic Figure 56: Industrial marble plant in the Marble Hill roots in activities related to the area's marble

roads that reference the community's heritage related to quarries. The area also inclu-

religious institutions (Four Mile Znurch Road) and historic routes (Lawson Federal Road). The area has variable topography and variety of land cover that help to make it picturesque. State Highway 53 serves as the main arterial route through the area, and includes industrial, commercial, and other uses. Yellow Creek Road also serves as a major collector route connecting East Pickens with North Cherokee County.



Figure 57: Part of Georgia's Old Federal Road in the Marble Hill area

#### **Development Patterns**

The development pattern should seek to:

- Preserve the beautiful rural quality of the area.
- Encourage continued development and redevelopment of various uses along the arterial State Highway 53.
- Maintain low density residential pattern and open space characteristics of the majority of the area.



Figure 58: Marble Hill U.S. Post Office

#### **Primary Land Uses**

- Commercial along Highway 53 (HB, NC county land use districts) with the possibility of industrial (I county land use district)
- Along Yellow Creek Road, primarily single-family restricted (RR, ER, SR county land use districts) with the possibility of commercial (HP, AC county and use districts)
- Single family residential (RR, ER, SR county land se districts) on and adjacent to local roads

#### **Implementation Strategies**

- Repair existing sidewalks and install lew sidewalks where needed.
- Work cooperatively with the namber of commerce to encourage to ism building upon its historical manuscry naracter.
   Encourage agri-t urism an eco-tourism building upon the sonic character of this area.
- Maintain standards limiting size and height for new freestanding signs, especially on all local (non-State designated) roads.



Figure 59: Yellow Creek Fire Station in the Marble Hill area

- Continually maintain and, where necessary, upgrade county water lines serving the area.
- Consider possible new park land in the area with a playground, walking area, and/or other facilities.
- Work cooperatively with business representatives and landowners to encourage positive redevelopment of existing buildings and vacant lots.
- Consider new gateway landscaping, signage, etc. welcoming visitors driving into the county from Dawson County and Cherokee County.

- Heritage Preservation
- Sense of Place
- Open-space Preservation
- Traditional Neighborhoods
- Appropriate Businesses



Figure 60: Huber industrial marble operation in the Marble Hill area



# RURAL DEVELOPMENT AREA

#### Vision

The Rural Development area represents "traditional" rural Pickens County. While the rest of Pickens County is growing rapidly, this area should retain its less-developed, rural, open space characteristics and maintain them for future generations.

#### **Narrative**

The Rural Development area includes western and northern Pickens County and consists of predominantly rural, less-developed land that is suited for agricultural, forestry and large-lot residential uses. Development in the area should respect the county's farming and forestry tradition and maintain its rural characteristics. This area also lacks a high level of public water, road surfaces and other public services that are needed to support more intense development. If subdivision of land for residential purposes occurs in this area, environmental (floodplain, steep slope, stormwater versus county or city water lines, soil type and other septiments.



Figure 61: Ty, Lagricultural and residential development in Pural Pickens C unty

area, environmental (floodplain, steep slope, styrmwater, etc.) and infrastructure (well water versus county or city water lines, soil type and other septic considerations, road conditions, etc.) should be carefully reviewed.

# **Development Pattern**

The development pattern stands seek to:

- Protect farmland, op space, and environmentally sensitive areas by maintaining low density development.
- Preserve the economic viability of agriculture, livestock production and forestry activities in Pickens County.
- Limit grading and clearing.
- Preserve natural hydrology and drainage ways.
- Carefully design roadway alterations and new road construction to minimize scenic and environmental impacts.
- Preserve rural character, viewsheds, and natural features/resources.
- Utilize natural features for stormwater management



Figure 62: Antioch Church in Pickens County

Accommodate low-intensity uses

#### **Primary Land Uses**

- Agricultural (AG, SA county land use districts)
- Forestry (AG county land use district)
- Low density single-family residential (ER, RR county land use districts)
- Recreational facilities
- Convenience goods and service establishments at strategic locations along major collector and arterial roads, especially State routes (NC, HB county land use districts)



Figure 63: Remnants of a former dwelling along Pleasant Union Road in Pickens County

# **Implementation Strategies**

- Utilize Best Management Practices for land disturbance activities, including harvesting and utility construction
- Utilize Stormwater Better Site Design Standards from the Georgia Cormwater Management Manual to a scarce natural areas, reduce impervious surfaces and better integrate stormwater treatment in site planning and design.
- Promote the use of concretion easements and conservation tax credits by landowners to help preserve viable farmland



Figure 64: Twin Mountain Lake in Pickens County

- Utilize the Georgia Land Conservation Program as a source of grants, low interest loans and tax incentives for preservation of agricultural land.
- Support and promote positive community events at community centers such as fire stations area churches, and other facilities.
- Work cooperatively with business representatives and landowners for development and redevelopment for agri-business and agri-tourism.
- Continually maintain and, where necessary, upgrade county and city water lines serving the area.

- Sense of Place
- Open Space Preservation
- Environmental Protection
- Heritage Preservation



# SUBURBAN INFILL AREA

#### Vision

This area is envisioned to become an extension of the broader Jasper community. Quality of life is enhanced by improved street connectivity, sidewalks, and trails (pedestrian, bike, golf cart, etc.) to provide alternative ways to get to parks, schools, and neighborhood commercial areas.

#### **Narrative**

These are areas around the city of Jasper that have some development and have the potential to develop further. The area can be generally described as from west of SR 515 to east of SR 53 (Jasper-Tate section), and north to south from Philadelphia Road to south of SR 108. These areas typically consist of single family residences at different price points served by a system of curvilinear streets and cul-de-sacs. Interspersed throughout the area are schools, a county park, a golf course and scattel commercial uses. Some agricultural uses ar also found in the area. The residential areas have typically developed in a leap-flog and tend to lack street connectivity to traffic congestion on collector roa area also contains significant track land with development otential. Without intervention, these areas are kely with low pedestrian orientation, larger lot residential areas with scattered civic buildings and various street patterns.

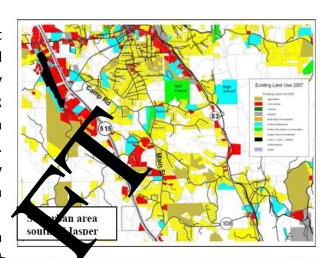




Figure 65: A variety of housing options should be available to offer workforce housing

This area contains a developed public water

system and some sewer utilities, a good road network and other community services that can be economically utilized and rationally extended to potential infill areas. Mixed used, higher density residential development opportunities should be encouraged and optimized in this area in order to minimize the current low density sprawl development patterns that are evident throughout the rest of the county. Encouragement of infill development would result in minimal jobs-to-housing travel distances and commuting times. Residential development should offer a range of housing choices related to size, cost, and housing types in order to increase the availability of affordable housing within the county. Traditional neighborhood development patterns are

encouraged including compact development, and mixed residential uses within walking distances of one another and community amenities such as schools, parks and neighborhood commercial centers.

### **Development Patterns**

The development pattern should seek to:

- Provide a system of streets to improve connectivity between subdivisions as well as to the existing road network.
- Incorporate sidewalks, traffic calming measures, golf cart paths, and biking facilities to provide safe, alternative ways of travel within and between neighborhoods, and to improve connectivity to schools, parks, and neighborhood commercial areas.
- Accommodate infill development that complimes the scale, building setbacks, and the style of existing residential areas.
- Preserve existing mature trees during the development process.
- Preferred
  Discouraged

Figure 66: Example of preferred street design

- Preserve open space and greenway opport inities.
- Accommodate a mix of residential uses.
- Encourage neighborhood commercia uses at strategic locations along collector roads (S. Main Street/Refuge Road, Camp. Sea, una State Routes 53 and 108).

# **Primary Land Uses**

- Mixed residential uses and lensities (dependent upon the availability of centralized sewer).
- Parks and passive recreation a eas.
- Civic and semi-public institutional uses
- Neighborhood commercial

# **Implementation Strategies**

- Develop a plan to improve the water system (with expansions where appropriate) and extend sewer infrastructure to potential infill development areas. Continually maintain existing city and county water lines in the area.
- Develop a plan to assess where additional sidewalks, trails and bike route facilities can be provided.
- Amend development regulations to require all new developments to provide sidewalks.
- Expand/renovate Roper Park and continually investigate possible new park properties.

- Provide incentives to encourage use of "Conservation Design" principles for new subdivision development.
- Revise Jasper ordinances, if necessary, to accommodate higher density, mixed use residential development in the incorporated areas.

- Sense of Place
- Transportation Alternatives
- Traditional Neighborhood Development
- Infill Development
- Housing Choices
- Growth Preparedness



# **TATE**

#### Vision

Tate is a model of the quintessential small southern village. The community includes commercial retail and services; medical facilities; churches; a historic school; and a historic train depot anchored by a crossroads surrounded by single family houses laid out in the form of a traditional neighborhood.

#### **Narrative**

The historic center of marble production in Georgia, Tate has experienced a resurgence thanks to projects such as the public depot renovation and private renovation of historic buildings. The Tate community retains a great deal of charm and historical character. Its setting surrounded by variable topography and variety of land covers helps to make it picturesque. Renovations of older homes and maintenance of an active community group have helped to make in the unique character of the community. The depot and rain the are resources for possible tourism and event approximation.



Figure 67: Historic Tate Methodist Church along Highway 53

# **Development Patterns**

The development pattern should sek to

Preserve the beautiful rurs quanty of the area surrounding Tate

 Maintain historic fuilding se packs, low density residential pattern, and open space characteristics.

# **Primary Land Uses**

- Single family residential (RR, ER, SR county land use districts)
- Institutional uses (Schools, churches, cemeteries, medical clinic, etc.)
- Commercial along the Highway 53 and Highway 108 corridors (NC, HB county land use districts)



Figure 68: Historic Tate Gymnasium

# **Implementation Strategies**

- Repair existing sidewalks and install new sidewalks where needed.
- Work cooperatively with the local chamber of commerce to encourage tourism building upon its historical character. Resources like the Tate House; marble school & gym; and local churches could be used for additional regional events.
- Assist owners of historic properties (Tate House, etc) with acquiring grant funding for Figure 69: Commercial area near Highway 108 and preservation and enhancement.
- Maintain standards limiting size and height for new freestanding signs in this area having two-lane roads.
- Continually maintain and, where necessary, upgrade county water lines serving the Tate area.
- Work with Pickens County Fire personne regarding the possible relocation of the Tate fire station.
- Work cooperatively with representatively pronote the Tate community grow existing and possible new greents and community improvement projects.
- Use the renovated Tate depos an anchor for community events.
- Consider possible new e Tate area with a playground, walking area, and/or nd in other facilities.
- business representatives and landowners to encourage positive Work cooperatively redevelopment of existing fildings and vacant lots.
- Promote the depot and rall line for railroad-related tourism activities and events.

- Heritage Preservation
- Sense of Place
- Open-space Preservation
- Traditional Neighborhoods
- Appropriate Businesses



Highway 53 intersection



Figure 70: Historic Tate Mansion along Highway 53

# JASPER CHARACTER AREAS

# EAST JASPER GATEWAY CORRIDOR

#### Vision

This gateway to the city from the east presents a favorable impression to visitors by maintaining the current mix of uses complemented by improved landscaping and other streetscape amenities.

#### **Narrative**

The section of the Burnt Mountain Road – Cove Road corridor in the City limits of Jasper includes the Appalachian campus of Chattahoochee Technical College; Jasper's City Hall; city park facilities; public housing; other multi-family housing; a public library, and commercial uses. This corridor is the entrance to the city from the east.



Figure 71. hoschee Technical College campus in Jasper

# **Development Patterns**

The development pattern should seek to

- Accommodate a variety of argumes on the Technical College campus, including community events as well as college-specific activities such as classes.
- Maintain the current mix is existing uses and encourage quality redevelopment of buildings and sites.
- Improve sidewalk cond. In along the corridor and extend sidewalks to provide better connections between adjoining residential neighborhoods and the city park and library.
- Add landscaping on public properties and possibly on right-of-ways (where appropriate and not conflicting with site visibility and utilities) to provide shade and reduce impervious surfaces. Encourage redeveloping commercial developments to include added landscaping.

### **Primary Land Uses**

- Public and institutional uses
- Multi-family residential
- Neighborhood commercial uses.

#### **Implementation Strategies**

- Expand the downtown streetscape improvements theme along Burnt Mt. Road to the Cove Road intersection.
- the Determine feasibility of establishing a traffic circle at the intersection of Burnt Mt. Road and Cove Road instead of the current 3way stop.
- Plan for Jasper gateway improvements at the Burnt Mt. Road and Cove Road Figure 72: Example of a traffic circle for consideration intersection for added landscaping and possible signage.



- Review and, where appropriate, revise the Jas ommercial design standards for contributing quality new and redeveloped comparcial s ctures.
- Review and, where appropriate, revise the Jasper development regulations for increased elor ed commercial sites. landscaping and sidewalks for new and re-
- Continually maintain and, where appropriate, ograde Jasper water and sewer lines serving the area.
- Complete an assessment and evaluation c current Jasper city park facilities and, where appropriate, redevelop and/or up rade the area.
- Work cooperatively with b representatives on possible new commercial and redeveloped structures and

#### ves to be pursued **Quality Community**

- Infill Development
- Sense of Place
- Transportation Alternative

#### HISTORIC DOWNTOWN JASPER

#### Vision

The Jasper Downtown area retains its strong sense of place and unique historic characteristics, and remains a viable community focal point for both residents and visitors.

#### **Narrative**

Historic downtown Jasper includes the Central Business District as well as surrounding areas on both sides of Hwy. 53 that contain a blend of commercial businesses, professional offices, the courthouse, and a few historic residential properties. This area has consistent development patterns including traditional building facades, buildings close to the street, and use of sidewalks. Most of the buildings represent historic architecture that



Pickens County Courthouse

gives the downtown a strong sense of place. This art is displayed at various points that utilize marble resources mined in the nearby Tate and Marble pull communities. Maintaining the historic integrity of the downtown will be important to retain the sense of place; signage, exterior changes to buildings and new construct in should honor the existing character. Encouraging a strong mix of uses, including commercial, accountable, services, office, retail) as well as residential (above or behind commercial) will be important for economic vitality. Coordinating events downtown throughout the year help, to make this area dynamic and active.

## **Development Patterns**

The development pattern should seek to:

- Retain and enhance existing building stock with appropriate maintenance and rehabilitation that is consistent with historic characteristics.
- Maintain a mix of uses that continues to attract both residents and visitors.
- Encourage mixed uses within buildings such as residential development of underutilized second floors and sidewalk dining.



Figure 73: View of Jasper's downtown main street

- Continue to utilize the downtown as a focal point for community activities, public art displays, and festivals.
- Maintain a strong connection with adjoining neighborhoods via sidewalks and other pedestrian amenities.

## **Primary Land Uses**

- Mixed commercial including retail, professional offices and services.
- Civic/institutional
- Residential on upper floors as well as behind and adjacent to commercial structures.
- Parks, public gathering places.

## **Implementation Strategies**

- Investigate the feasibility of establishing Historic District.
- Seek designations such as the Better Hone and Main Street programs available through the Georgia Department of Community Affairs.
- Expand downtown streetscape in provements theme to West and East Church a Gets, as well as other side streets.
- Expand parking opportunities.
- Improve gateway landscaping and signage entering into downtown from all directions.
- Continually maintain and, where appropriate, upgrade Jasper water and sewer lines serving downtown.
- Encourage entrepreneurial creativity with uses and facilities downtown. Be flexible in working cooperatively with businesses and others on new ideas for downtown, including new development and redevelopment as well as various uses.



Figure 74: View of sidewalks and streetscapes in downtown Jasper



Figure 75: View of historic Downtown Jasper

# **Quality Community Objectives to be pursued**

- Heritage Preservation
- Sense of Place
- Housing Choices



Figure 76: Historic Wood Bridge in Downtown Jasper



58

### JASPER TRADITIONAL NEIGHBORHOOD AREA

#### Vision

Jasper's traditional neighborhoods provide a variety of housing choices in close proximity to the downtown and other commercial corridors. Accessibility is improved with continual maintenance and additions to the existing network of sidewalk and trails (may be for pedestrians, bikes, and/or golf carts).

#### **Narrative**

Jasper's traditional neighborhoods contain older housing stock and traditional development patterns. These areas consist of moderate to well-maintained single family and scattered multi-family housing. Density is higher due to the presence of sewer services. These neighborhoods are typically served with a grid system of streets and have shallow building setbacks. The neighborhoods are thought as "in-town" due to their proximity and accessibility to the downtown. A few of the neighborhoods contain sidewalks, which accessibility to the downtown. Vacant tracts of are still available. New velop redevelopment may include cluste family homes;

condos; townhouses; senior hasing; and/or apartments.





A variety of housing is available in Jasper's traditional neighborhoods.

## **Development Patterns**

The development pattern should seek to:

- Maintain existing homes and character defining features such as drives, walls, landscaping, and tree cover.
- Promote building rehabilitation that is in keeping with a building's existing architectural style
  and scale and that of neighboring homes.
- Accommodate in-fill development that complements the scale, setbacks and style of adjacent homes.
- Increase pedestrian connectivity between neighborhoods, the downtown, schools, parks, and other activity centers.

Accommodate senior housing, which can be integrated into the existing development pattern
and can benefit from close proximity to the downtown area and other streets containing
commercial uses.

#### **Primary Land Uses**

- Mixed residential uses with a variety of densities (cluster detached single-family homes, condos, townhouses, senior housing, and/or apartments.
- Civic, institutional uses
- Neighborhood commercial on arterial and major collector routes, especially at significant intersections
- Parks, recreational areas

#### **Implementation Strategies**


- Prepare and adopt new residential architectural design standards to assure new development is compatible with old development.
- Repair existing sidewalks and install new sidewalks where needed.
- Improve and increase paths and this (pedestrian, bike, and/or golf cart).
- Plan for acquisition of new and to increase parks and recreation offerings in sper. New park(s) may include pro, ounce facilities, ballfields, trails, tennis courts, and or other facilities.

Figure 77: Traditional Neighborhood dwellings near downtown Jasper

- Pursue Federal and Stat grants and other programs to rehabilitate houses and upgrade houses where needed.
- Encourage senior housing opportunities in close proximity to daily shopping, health and recreation needs.
- Prepare and adopt senior housing design standards to encourage "aging-in-place" that address home and site features that are more functional for the elderly.
- Review and, where appropriate, revise Jasper development regulations regarding new residential development and redevelopment regarding infill.
- Review and, where appropriate, revise Jasper zoning regulations regarding new residential development and redevelopment regarding infill.
- Continually maintain and, where appropriate, upgrade Jasper water and sewer lines serving the area.

## **Quality Community Objectives to be pursued**

- Heritage Preservation
- Sense of Place
- Traditional Neighborhoods
- Infill Development
- Housing Choices



### NORTH JASPER CORRIDOR

#### Vision

This gateway to the city from the north presents a favorable impression to visitors by maintaining this as a viable commercial corridor and industrial area.

#### **Narrative**

This area, located in the City limits of Jasper, consists of North Main Street and areas to the east along the railroad. A mix of residential, commercial and institutional uses are located along the road as it approaches the downtown area. The majority of the industrial uses and more intense commercial uses, including Pioneer Industrial Park, are located adjacent to the railroad to the east. North Main Street is the primary north entrance into the city of Jasper. Since Hwy. 515 opened and became the primary north-south corridor through the county, traffic volumes on North Main have diminis number of vacant tracts are scattered through the corridor. Inconsistent building architecture and materials, mixed size an height signage, and a lack of landscaping corridor. A number of residential subvisions lie adjacent to the corridor with mited street connectivity to North Man treet.



Figure 78: View along North Main approaching wintown Jasper. Note poorly defined driveway



Figure 79: Typical industrial Structure located in Pioneer Industrial Park.

## **Development Patterns**

The development pattern should seek to:

- Preserve the diverse industrial base and fill in vacant tracts within the industrial park.
- Provide adequate buffers between industrial areas and adjacent residential areas.
- Provide sidewalk connections between North Main Street and adjacent residential areas.
- Increase landscaping throughout the area, including parking lots to provide shade, reduce impervious surfaces, buffer parking areas and improve the appearance of individual sites and the entire corridor.
- Clearly define driveway cuts and entrances.
- Provide a mix of uses along North Main Street to serve populations north of the City.

## **Primary Land Uses**


- Industry
- Various commercial (offices, retail, services, etc.)
- Public and institutional uses

#### **Implementation Strategies**

- Seek grants to fund desired streetscape improvements such as improved or extended sidewalks, landscaping, lighting and underground utilities.
- Improve inter-parcel access and street connectivity to adjoining neighborhoods.
- Review and, where appropriate, revise the Jasper commercial design standards for contributing quality new and redeveloped commercial structures.
- Review and, where appropriate, revise the Jasper development regulations for increased landscaping and sidewalks for new and redeveloped commercial sites.
- Continually maintain and, where appropriate, upgrade Jasper water and sewer lines serving the area.
- Work cooperatively with business representatives a possible new commercial and industrial developments.

#### Quality Community Objectives to be ursued

- Infill Development
- Transportation Alternatives



## SOUTH JASPER GATEWAY CORRIDOR

#### Vision

This gateway to the city from the south presents a favorable impression to visitors by maintaining this as a viable commercial corridor while improving overall streetscape appearances.

#### **Narrative**

The East Church Street corridor, located in the City limits of Jasper, is south of the downtown area along State Highway 53. This corridor was once the primary commercial highway leading into Jasper from the south. Since the construction of the four-lane Hwy. 515 west of the city, there has not been a significant number of new buildings constructed along the corridor. There has, however, been much redevelopment and reuse of existing buildings in recent years. The area includes a mix of older commercial establishments, scattered residential uses, the County Administrative Offices, and other public uses. Deep building setbacks, inconsister building architecture and materials, and height of signage, and a lack of land characterize the corridor. The railrost borders the eastern side of the cor lor. A number of vacant tracts are located to the par of the



Figure 80: Recommendations for this corridor include: vegetative streetscapes, underground utilities, and improved pedestrian infrastructure

commercial uses that could be developed for multi-family or other higher density residential development. The presence of some sidewalks and proximity to the downtown also present the potential for pedestrian scale development.

## **Development Patterns**

The development pattern should seek to:

- Maintain viability as a commercial corridor while enhancing overall street appearance through landscaping, sign control, and pedestrian scale lighting.
- Improve sidewalk connections along the corridor and with adjoining residential neighborhoods.
- Landscape parking lots to provide shade and reduce impervious surfaces.

- Encourage upgrades to the appearance of existing older commercial buildings with façade improvement or new architectural elements.
- Encourage shallow setbacks and quality construction for new construction.
- Accommodate a mix of uses that primarily serve the local market demand versus a regional market demand.
- Encourage multi-family or other high density residential to develop on vacant tracts that back up to the commercial uses.

#### **Primary Land Uses**

- Retail, offices, restaurants, and other commercial services
- Industry
- Multi-family or other high density residential
- Public and other institutional uses

#### **Implementation Strategies**

- Seek grants to fund desired streetscape improvements such as improved or extended sidewalks, landscaping, lighting and underground dities.
- Improve inter-parcel access and street connectivity to bining neighborhoods.
- Review and, where appropriate, revision lasper commercial design standards for contributing quality new and redeveloped commercial structures.
- Review and, where appropriate, regise the lasper development regulations for increased landscaping and sidewalks for rew and redeveloped commercial sites.
- Continually maintain and, where propriate, upgrade Jasper water and sewer lines serving the area.
- Work cooperatively with busines representatives on possible new commercial and multifamily developments.

## Quality Community Objectives to be pursued

- Infill Development
- Transportation Alternatives
- Housing Choices

### WEST JASPER GATEWAY CORRIDOR

#### Vision

The Highway 53/ West Church Street corridor connects downtown Jasper to State Highway 515. As the gateway to the City of Jasper, this corridor serves as an extension of downtown providing a mixture of uses to serve residents and visitors alike.

#### **Narrative**

The Highway 53/ West Church Street corridor between Hwy 515 and historic downtown Jasper is the primary entrance to the city. This corridor is characterized by a mix of uses, numerous curb cuts that impede traffic flow, and a lack of landscaping and other streetscape amenities. A mix of signage size and heights also dominate the landscape. The corridor is also proposed for major widening in the near future. To draw people from Hwy. 515 into downtown, as well as serve surrounding neighborhoods, new development and redevelopment along this corridor shou inviting, attractive and contain a mix of uses. can be done by a combination of incentives a requirements to improve landsca lighting, landscaping, signage, Improved public signage will new inform visitors about downtown busin facilities.





## **Development Patter**

The development pattern should seek to:

- Encourage the continued transition of this corridor into a commercial mixed-use link between the core of historic Jasper and the dynamic commercial/retail node on Hwy 515 at the intersection with Highway 53.
- Encourage and, where appropriate, require new and redeveloped buildings to have masonry exterior finish materials.
- Minimize traffic congestion by promoting inter-parcel access and development of a connecting system of streets that connects downtown Jasper with areas surrounding the corridor and Hwy. 515.
- Limit the size and height of signs—as an example, freestanding signs over 20 feet tall and over 100 square feet in size may be excessive on this two-lane road.

- Incorporate streetscape enhancements such as underground utilities, sidewalks, landscaping and decorative streetlights to make it more pedestrian friendly.
- Continually maintain and, where appropriate, upgrade water and sewer capacity in this area.
- Parking lots should be adequately landscaped to provide shade, and reduce impervious surfaces.
- Accommodate a mix of institutional, medical, office, restaurant, retail, and service uses.

#### **Primary Land Uses**

- Retail, restaurants, offices, and other services.
- Institutional uses
- Multi-family residential and senior residential where appropriate

#### **Implementation Strategies**

- Review and, if needed, revise signage at or part the intersection with Hwy. 515 to let the
  traveler know that this is the place they should turn to get to downtown.
- Use signage and/or banners along the contact pull the consumer from Hwy 515 into the town.
- Strategically extend the existing god network from downtown out along the corridor providing connections between usung roads and new access where there was none previously.
- Extend sidewalks on sides of the road the entire length of the corridor.
  - Modify the Jasper Sign a lin ince to limit height, size and location of freestanding signs.
  - > Revise the Jasper Landscaping regulations to enhance tree replacement requirements.
  - Adopt *architectural standards* for Jasper with a masonry requirement to improve the quality and aesthetics of commercial development.
- Consider parking lot lighting requirements for Jasper maximum height standards and requirement that new parking lot lighting face downward (example is shoebox style lighting fixtures).
- Plan for alternative routes with signage giving trucks and other thru-vehicles options to get around West Church Street. Examples include A.W. Lawson Boulevard south of West Church Street and Philadelphia Rd north of West Church Street. If the proposed West Church Street

widening project may not be feasible or may not be completed in the next five years, consider improving the alternate routes with wider shoulders and other road measures.

## Quality Community Objectives to be pursued

- Infill Development
- Sense of Place
- Transportation Alternatives
- Growth Preparedness



## NELSON CHARACTER AREAS

#### **NELSON INDUSTRIAL**

#### Vision

This area is envisioned to retain its industrial and manufacturing character for many years to come. Properties within this character area are largely responsible for Nelson's history and will continue to be a part of its future providing job opportunities, tax revenue, and a way of life for the community.

#### **Narrative**

Although most of the industrial properties within Nelson have existed for many decades, they continue to produce their products consistently



Figu 21: Skilled workforce inside Blue Ridge Marble

and on a large scale. Land used in higher intensity in affacturing, assembly, processing activities where noise, particulate matter, vil. Line smoke, dust, gas, fumes, odors, radiation, or other nuisance characteristics are not contained on site.

## **Development Patterns**

Encourage buffers between industrial structures/uses and residential areas

## **Primary Land Uses**

- Industrial
- Park/Recreation/Conservation

## **Implementation Strategies**

More detailed sub-area planning:

 Have mix of small and large industry appropriately buffered from residential developments

New or revised local development regulations:

• Require percentage of open space on site

#### Incentives:

Tax breaks for incubators and small business for reuse and site cleanup

#### **Public Investments:**

• Install high-speed internet, provide alternative access roads

#### Infrastructure Improvements:

• Maintain and upgrade roads, install traffic lights, improve utilities

## **Quality Community Objectives**

- Infill development
- Sense of place
- Transportation alternatives
- Regional identity
- Heritage preservation
- Open space preservation
- Environmental protection
- Growth preparedness
- Appropriate businesses
- Employment options



### NELSON SUBURBAN NEIGHBORHOOD

#### Vision

This area is envisioned to become an extension of the more recently developed Nelson community. Quality of life is enhanced by improved street connectivity, sidewalks, and trails (pedestrian, bike, golf cart, etc.) to provide alternative ways to get to parks, and neighborhood commercial areas.

#### **Narrative**

These are areas around the city of Nelson that have some development and have the potential to develop further. These areas typically consist of single family residences at different price points served by a system of curvilinear streets and cul-de-sacs.

This area contains a developed public water system but no sewer utilities, and a good road network and other community services that can be economically utilized and rationally extended to potential infill are Encouragement of infill development would result in minimal jobs-to-housing travel

distances and commuting times. Resid ntial divelopment should offer a range of housing an to size, cost, and housing types in order to increa the availability of affordable housing within county. Traditional neighborhood develop. nt patte ns are encouraged including compact developme and mixed residential uses within walking distances of one another and community amenities such as schools, parks and neighborhood commercial centers.



Figure 82: A variety of housing options should be available to of the control of

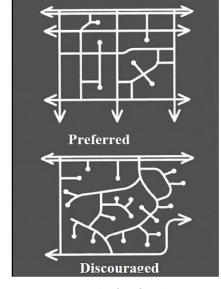


Figure 83: Example of preferred street design

## **Development Patterns**

The development pattern should seek to:

 Provide a system of streets to improve connectivity between subdivisions as well as to the existing road network.

- Incorporate sidewalks, traffic calming measures, golf cart paths, and biking facilities to provide safe, alternative ways of travel within and between neighborhoods, and to improve connectivity to schools, parks, and neighborhood commercial areas.
- Accommodate infill development that compliments the scale, building setbacks, and the style
  of existing residential areas.
- Preserve existing mature trees during the development process.
- Preserve open space and greenway opportunities.
- Encourage neighborhood commercial uses at strategic locations along collector roads.

#### **Primary Land Uses**

- Single Family residential uses
- Parks and passive recreation areas.
- Civic and semi-public institutional uses
- Neighborhood commercial

#### **Implementation Strategies**

- Develop a plan to improve the water system (with expansions where appropriate) to potential full development areas. Continually maintain existing city and county water lines in the area.
- Develop a plan to assess when additional sidewalks, trails and bike route spanities can be provided.
- Amend development regulations require all new developments to provide sidewalls.
- Provide incentives to urage use of "Conservation Design" principles for new subdivision development.



igure 84: Entrance of Laurel Lake community



Figure 85: Example of density and design within the Laurel Lake community. Note the lack of pedestrian infrastructure.

# **Quality Community Objectives to be pursued**

- Sense of Place
- Transportation Alternatives
- Traditional Neighborhood Development
- Infill Development
- Housing Choices
- Growth Preparedness



Figure 86: Cul-de-sac within Laurel Lake Community



### NELSON TRADITIONAL NEIGHBORHOOD AREA

#### Vision

Nelson's traditional neighborhoods provide a variety of housing choices in close proximity to the town center and other commercial corridors. Accessibility is improved with continual additions to the existing network of sidewalk and trails (may be for pedestrians, bikes, and/or golf carts).

#### **Narrative**

Nelson's traditional neighborhoods contain older housing stock and traditional development patterns. These areas consist of moderate to well-maintained single family housing. Density is not high due to the lack of sewer services. These neighborhoods as typically served with a grid system of streets and have shallower building setbacks. The neighborhoods are thought of as "in-town" their proximity and accessibility to the town of Vacant tracts of land are still available. development and redevelopment cluster detached single-family hon and senior housing.



Figure 7: Historic single family detached residence in



Figure 88: Historic single family detached residence under renovation in Nelson. Note the use of marble blocks for the foundation, a common practice within the traditional neighborhood.

## Development Patterns

The development pattern should ask to:

- Maintain existing homes and character defining features such as drives, walls, landscaping, and tree cover.
- Promote building rehabilitation that is in keeping with a building's existing architectural style and scale and that of neighboring homes.
- Accommodate in-fill development that complements the scale, setbacks and style of adjacent homes.
- Increase pedestrian connectivity between neighborhoods, the town center, parks, and other activity centers.
- Accommodate senior housing, which can be integrated into the existing development pattern
  and can benefit from close proximity to the downtown area and other streets containing
  commercial uses.

#### **Primary Land Uses**

- Mixed residential uses with a variety of densities (cluster detached single-family homes, townhouses, and senior housing.
- Civic, institutional uses
- Neighborhood commercial on arterial and major collector routes, especially at significant intersections
- Parks, recreational areas

#### **Implementation Strategies**

- Repair existing sidewalks and install new sidewalks where needed.
- Improve and increase paths and trails (pedestrian, bike, and/or golf cart).
- Pursue Federal and State grants and other programs to rehabilitate houses and upgrade houses where needed.
- Encourage senior housing opportunities in a proximity to daily shopping, health and recreation needs.



ire 89: Example of good pedestrian Infrastructure serving a traditional style residential neighborhood in Jasper

- Prepare and adopt senior housing design standards
  to encourage "aging-in-place" that address home and site features that are more functional
  for the elderly.
- Review and, where appropriate wise welson's development regulations regarding new residential development and development regarding infill.

## Quality Community Objectives to be pursued

- Heritage Preservation
- Sense of Place
- Traditional Neighborhoods
- Infill Development
- Housing Choices

#### **NELSON TOWN CENTER**

#### Vision

The Nelson Town Center area retains its strong sense of place and unique characteristics, and remains a viable community center for both residents and visitors.

#### **Narrative**

Nelson's town center includes the Central Business District as well as surrounding areas on both sides of Kennesaw Avenue that contain a blend of commercial businesses, professional offices, and a few historic residential and industrial properties. This area has a blend of development patterns including non-traditional building facades, and lack of sidewalks. The commercial style buildings lack historic architecture. Encouraging a mix of user, including commercial (restaurants, services, office,

Figure 90: Nelson City Hall along Kennesaw Avenue

retail) as well as residential will be important for long age economic vitality and sense of a community center.

## **Development Patterns**

The development pattern should sek to

- Retain and enhance existing ding/housing stock with appropriate interacte and rehabilitation.
- Promote a mix of uses attract both residents and visitors.
- Develop the downtown as a focal point for community activities, public art displays, and festivals.
- Create a strong connection with adjoining neighborhoods via sidewalks and other pedestrian amenities.



Figure 91: Example of a commercial structure along Kennesaw Avenue near Nelson's City hall

## **Primary Land Uses**

- Mixed commercial including retail, professional offices and services.
- Civic/institutional
- Single Family detached Residential

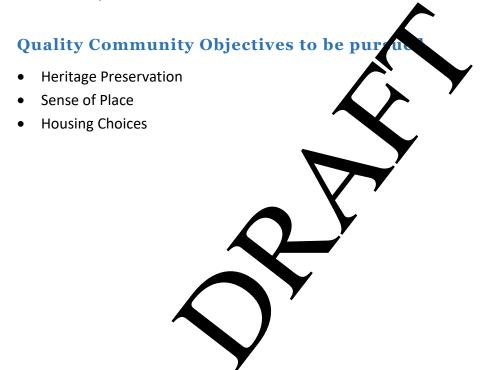
• Parks, public gathering places.

#### **Implementation Strategies**

- Create streetscape improvements to help create a more pedestrian friendly environment.
- Improve gateway landscaping and signage entering into downtown from all directions.
- Encourage entrepreneurial creativity with uses and facilities in the town center. Be flexible in working cooperatively with businesses and others on new ideas for downtown, including new development and redevelopment as well as various uses.



Figure 92: Example of walkable town center residential development in downtown Jasper



## TALKING ROCK CHARACTER AREAS

#### TALKING ROCK SUBURBAN AREA

#### Vision

This area is envisioned to become an extension of the more recently developed Talking Rock community. Quality of life is enhanced by improved street connectivity, sidewalks, and trails (pedestrian, bike, golf cart, etc.) to provide alternative ways to get to parks, and neighborhood commercial areas.

#### **Narrative**

These are areas around the Town of Talking Rock that have some sparse development and have the potential to develop further. These areas typically consist of single family residences at different price points served by a system of county or state roads. Curvilinear streets and cul-de-sacs would be the preferred future design for new residential development in this area.

This area contains a developed public vater system but no sewer utilities, and good road network and other community serves that

can be economically utilized and tional extended to potential infill areas. Encouragement of infill development would result in minimal job to-housing travel distances and commuting times. Resident development should offer a range of housing choices related to size, cost, and housing types in order to increase the availability of affordable housing within the county. Traditional neighborhood development patterns are encouraged including compact development, and mixed residential uses within walking distances of one another and community amenities such as schools, parks and neighborhood commercial centers.



Figure 93: A variety of housing options should be available to offer workforce housing

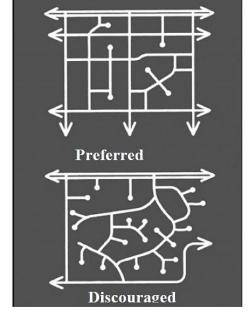


Figure 94: Example of preferred street design

#### **Development Patterns**

The development pattern should seek to:

- Provide a system of streets to improve connectivity between subdivisions as well as to the existing road network.
- Incorporate sidewalks, traffic calming measures, golf cart paths, and biking facilities to provide safe, alternative ways of travel within and between neighborhoods, and to improve connectivity to schools, parks, and neighborhood commercial areas.



Figure 95: Example of a modern suburban community entran

- Accommodate infill development that compliments the scale, building setbacks, and the style a xisting residential areas.
- Preserve existing mature trees during the develop at proce
- Preserve open space and greenway opportunities.
- Encourage neighborhood commercial uses at strength locations along collector roads.

#### **Primary Land Uses**

- Single Family residential uses
- Parks and passive recreation area
- Civic and semi-public institutional use
- Neighborhood commercial

## Implementation Strategies

- Develop a plan to improve the writer system (with expansions where appropriat) to potential infill development areas. Continually maintain existing city and county water lines in the area.
- Develop a plan to assess where additional sidewalks, trails and bike route facilities can be provided to connect residences to the town center.
- Consider amending development regulations to require all new developments to provide sidewalks.



Figure 96: Example of density and design within the Suburban character area. Preferably with pedestrian infrastructure (sidewalks, etc).

 Consider providing incentives to encourage use of "Conservation Design" principles for new subdivision development.

## **Quality Community Objectives to be pursued**

- Sense of Place
- Transportation Alternatives
- Traditional Neighborhood Development
- Infill Development
- Housing Choices
- Growth Preparedness



Figure 97: Cul-de-sac design for the Suburban character area



80

#### TALKING ROCK TRADITIONAL NEIGHBORHOOD AREA

#### Vision

Talking Rock's traditional neighborhoods provide a variety of housing choices in close proximity to the town center and other commercial highway corridors. Accessibility is improved with continual additions to the existing network of sidewalk and trails (may be for pedestrians, bikes, and/or golf carts).



Figure 98: single family detached residence along Highway 136 in Talking Rock

#### **Narrative**

Talking Rock's traditional neighborhoods contain older housing stock and traditional development patterns. Lese areas consist of moderate to well-maintained single family housing. Density is rather low due to the lack of sewer services. These neighborhoods are typically served with a grid system of streets and have shallower building setbacks. The neighborhoods are thought of as "in-town" due to their proximity and accessibility to the historic town center. Vacant tests of land are still available. New development and redevelopment may include aletached single-family homes; and townhouses.

#### **Development Patterns**

The development pattern should seek to

- Maintain existing homes and houric character defining features such as drives, walls, landscaping, and tree cover
- Promote building rehabilitation that is in keeping with a building's existing architectural style and scale and that of ne boring lomes to retain the town's character.
- Accommodate in-fill develope of that complements the scale, setbacks and style of adjacent homes.
- Increase pedestrian connectivity between neighborhoods, the town center, parks, and other activity centers.

## **Primary Land Uses**

- Mixed residential uses with a variety of densities (cluster detached single-family homes, and townhouses.
- Civic, institutional uses
- Neighborhood commercial on arterial and major collector routes, especially at significant intersections
- Parks, recreational areas

#### **Implementation Strategies**

- Repair existing sidewalks and install new sidewalks where needed.
- Improve and increase paths and trails (pedestrian, bike, and/or golf cart).
- Pursue Federal and State grants and other programs to rehabilitate houses and upgrade houses where needed.
- Consider adopting senior housing design standards to encourage "aging-in-place" that address home and site features that are more functional for the elderly.

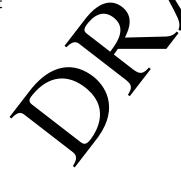


Figure 99: Example of good pedestrian infrastructure serving a traditional style residential neighborhood in Jasper

 Review and, where appropriate, revise Talking Rock's evelopment regulations regarding new residential development and redevelopment regarding fill.

#### Quality Community Objectives to be urrued

- Heritage Preservation
- Sense of Place
- Traditional Neighborhoods
- Infill Development
- Housing Choices



## TALKING ROCK TOWN CENTER

#### Vision

The Talking Rock Town Center area retains its strong sense of place as well as its unique historic characteristics and remains a viable community center for both residents and visitors.

#### **Narrative**

Talking Rock's town center includes the Central Business District as well as surrounding areas on both sides of Highway 136 that contain a blend of commercial businesses, professional offices, and a few historic residential properties. This area has a blend of development patterns including traditional building facades, and lack of sidewalks. The commercial style buildings display histo architecture. Encouraging a mix of uses including commercial (restaurants, services, office, retail) as well as residential vil be important for long range economic stall, and sense of a community center.



Talking Rock Town Hall and Fire Station



This home is an example of several historical structures in Talking Rock.

## Development Patze us

The development pattern should ask to:

- Retain and enhance existing building/housing stock with appropriate maintenance and rehabilitation.
- Promote a mix of uses to attract both residents and visitors.
- Develop the downtown as a focal point for community activities, public art displays, and festivals.
- Create a strong connection with adjoining neighborhoods via sidewalks and other pedestrian amenities.

#### **Primary Land Uses**

- Mixed commercial including retail, professional offices and services.
- Civic/institutional

- Single Family detached Residential
- Parks, public gathering places.

#### **Implementation Strategies**


- Create streetscape improvements to help create a more pedestrian friendly environment.
- Improve gateway landscaping and signage entering into downtown from all directions.
- Encourage entrepreneurial creativity with uses and facilities in the town center. Be flexible in working cooperatively with businesses and others on new ideas for downtown, including new development and redevelopment as well as various uses.



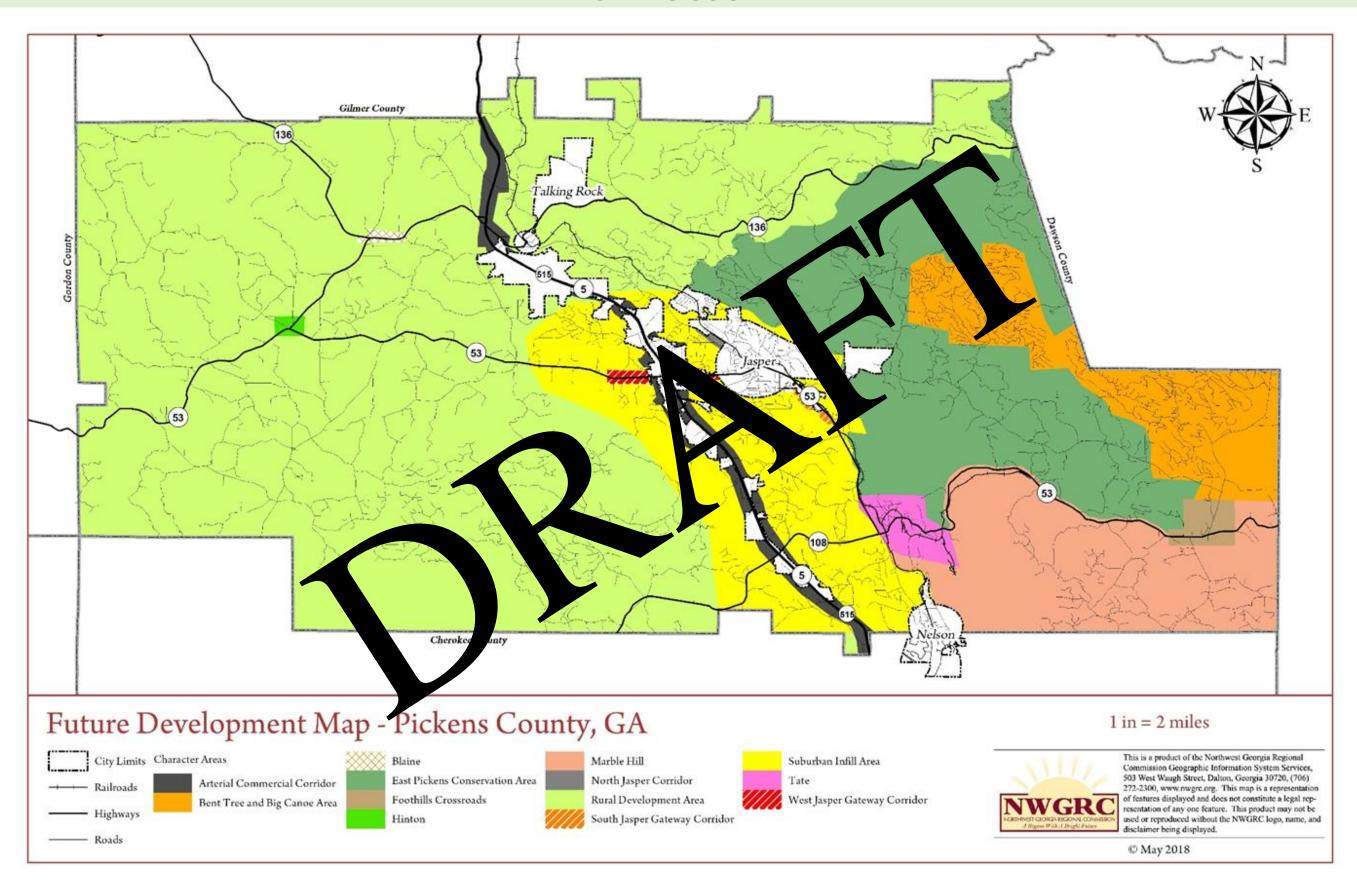
Figure 100: Example of walkable town center researchial development in downtown Jasper

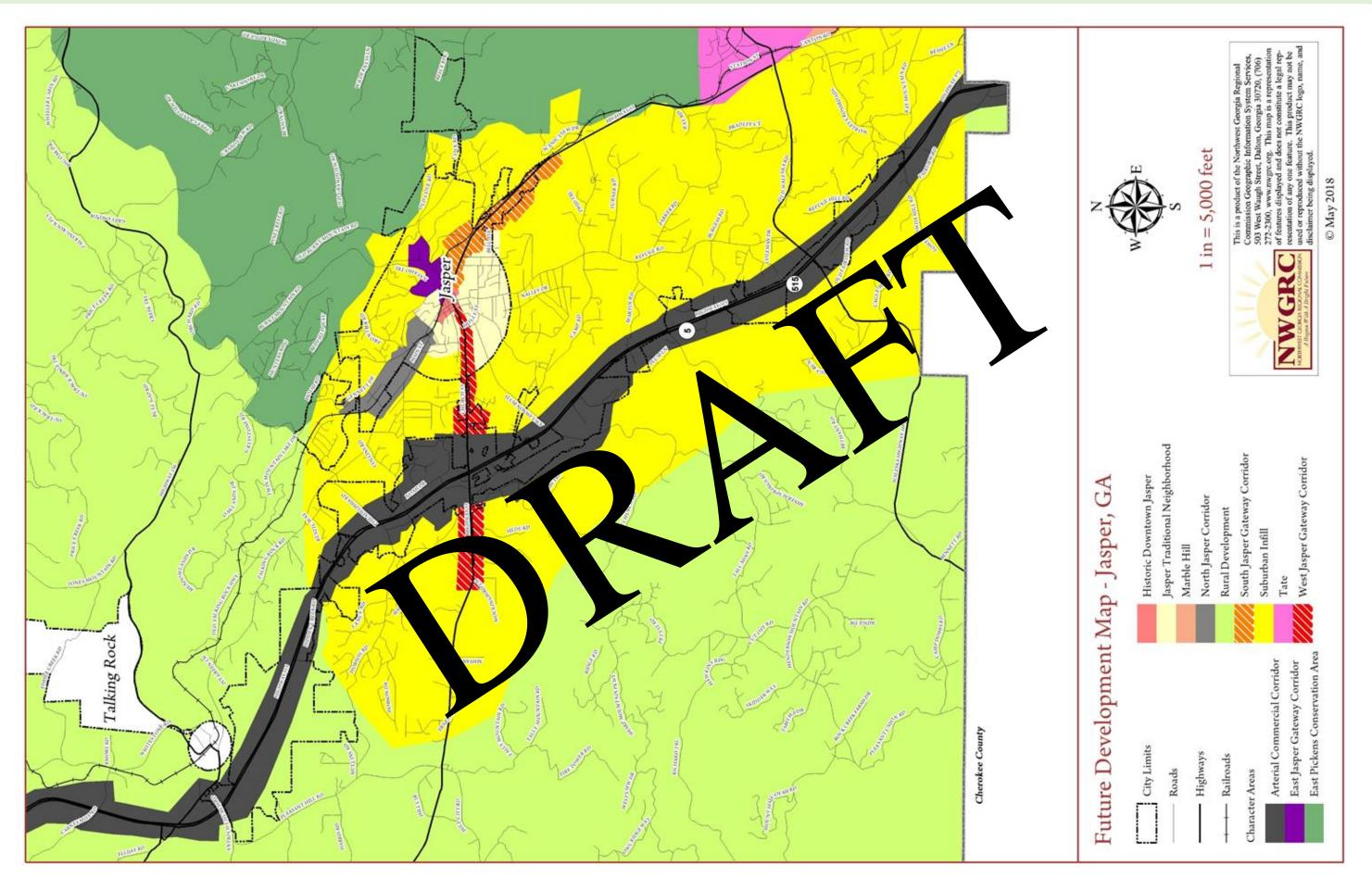
## Quality Community Objectives to be parsued

- Heritage Preservation
- Sense of Place
- Housing Choices

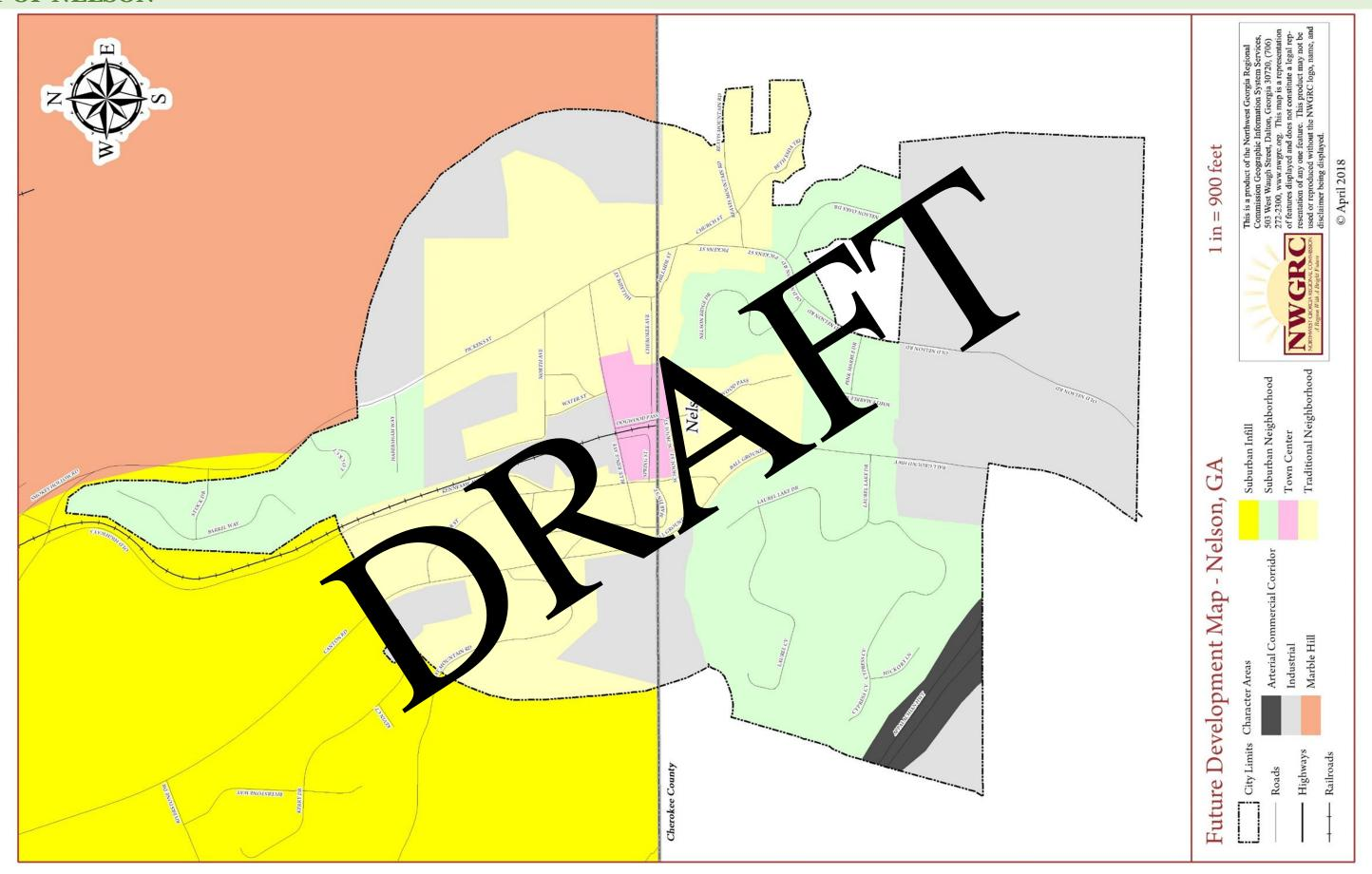


## **PICKENS COUNTY**





## **CITY OF NELSON**





# **BROADBAND ELEMENT**



## Introduction

Access to high-speed Internet has become a necessial business and greatly improves the quality of life to In 2015, the Federal Communications residents. Commission set the definition of high-speed in broadband, at 25 megabits per second for de (downstream) and 3 megabits per second for (upstream). The state of Georgia use benchmark for high-speed Internet 403, which was passed to become "Achieving Connectivity Everywhere (ACE)" oring 8. This Act has allowed for the creation of the orgia Broadband Development Initiative (GBL to help of mmunities bring high speed internet service ever a the most rural areas. Pickens County, Jasper, Nelson, and Taking Rock would like to participate in the Broadband Ready Community program because they see a need to facilitate better Internet connectivity for all residents, regardless of how remote their homes are. Therefore, this broadband element is included in the comprehensive plan, and two work program items have been added for each government.

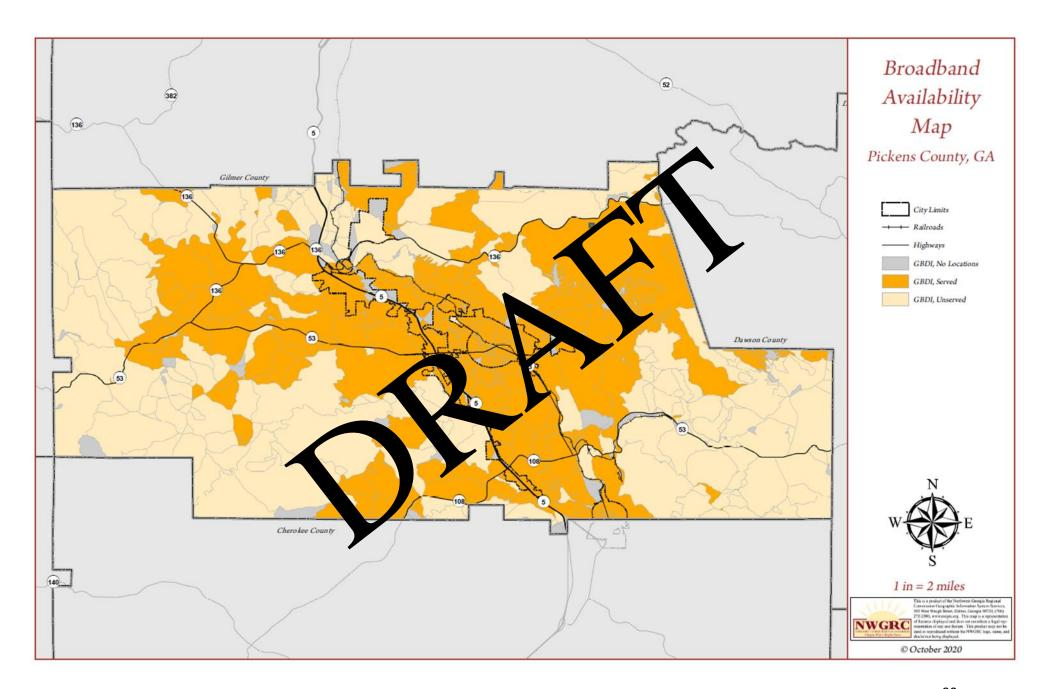


Figure 102: Terrestrial-based fiberoptic cable is the industry standard for enabling broadband



Figure 101: Many professionals in today's workforce work from home and, therefore, rely heavily on broadband access

- The first item is a commitment to pass a broadband ordinance covering the process of providing broadband to all residents, and to signal that Pickens County has taken steps to reduce obstacles to broadband infrastructure investment.
- The second item is to apply for the Broadband Ready Community Designation



#### **GBDI Mapping Methodology**

The GBDI model (see map on pg. 90) is inherently location based. This means that the target broadband service must be available to more than 80% of locations in a census block to be served. Census blocks that did not meet this definition are delineated as 'Unserved'. The map depicts access to broadband, not subscription to broadband. Broadband data is provided by the various Internet Service Providers of Georgia. Location data are from commercially available sources.

#### **Current Service Areas**

According to the GBDI map on page 90, there are a total of 3,464 unserved locations in Pickens County. This figure also shows a total of 16,407 locations that are served, which means that 17% of locations are unserved in Pickens County.

#### **Investment in Unserved Areas**

Broadband infrastructure investment decisions are by ness-case based. They must provide a sustainable and positive in for providers to expand into unserved areas. The GBDI planning team partnered with local government and provider partners on a plan to address unserved areas. Recommended strategies or policies must either lower broadband investment costs or provide manufal assistance to broadband in unserved areas so that they can be corried and become economically self-sustaining.

## **Access to Funding**

Increased Access to Funda. The capill cost to provide broadband services to all unarved areas in Georgia is estimated at over one billion done. The deployment of broadband to unserved areas statewide will require significant access to funding. While a statewide grant program will make an impact to some unserved areas, widescale change could require a broad spectrum of funding incentives and mechanisms.

## **Public-Private Partnerships**

Public-Private Partnerships Public-private partnerships (P3) could play a critical role in bringing sufficient broadband to unserved areas. The legislation currently includes the use of P3 models on GDOT Interstate rights-of-way along Georgia interstates. These partnerships could take a variety of forms and could include coapplying for funding, working with






Figure 103: Many K-12 students rely on internet access in order to complete assignments and homework. If internet access is not available at home, the students must seek out internet access elsewhere.

"Broadband access has become essential to business, education, healthcare, agriculture, and quality of life, yet an estimated 1.6 million Georgians currently lack access to high-speed internet service."

-Gov. Brian Kemp

providers to create carrier neutral locations and facilities, providing greater access to rights-of-way, providing incentives to providers to lower costs, or creating efficiencies to accelerate broadband deployment. Pickens County, Jasper, Nelson, and Talking Rock will appoint a Broadband Committee made up of local leadership as well as private broadband providers in order to strategically determine which unserved areas will be eligible and competitive to apply for broadband funding assistance.

#### **Broadband Model Ordinance**

To assist local governments with the process of developing a useful local ordinance to encourage broadband investment and expansion, GBDI worked in collaboration with local governments and providers to develop a model ordinance. The purpose of the model ordinance is to demonstrate that the local government has taken steps to reduce obstacles broadband deployment. The model ordinance has already been adopted by several communities in Georgia. Tokens County and the municipalities of Jasper, Nelson, and Talk. Rock plan to adopt the Broadband Model Ordinance as an action step to ensure that broadband deployment and the community.



Figure 104: Local internet and phone provider, ETC, technician in the field

### Federal Broadband Programs

The USDA Community Connect Program exists to provide financial assistance in the form of grants religious applicants that will provide, on a "community orient of connectivity" basis, broadband service that fosters a phonoic growth and delivers enhanced education is health case, and public safety benefits. The application windows currently open.



The **USDA ReConnect Program** is designed to bring internet service to parts of rural America that have been traditionally hard to reach by providing grants, loans, or grant/loan combinations to entities seeking to deploy broadband services in unserved or severely underserved regions. Within the USDA ReConnect funding application, projects can be awarded as many as 20 State Activity Points. The Georgia Broadband Office is offering technical assistance to USDA applicants by providing the Georgia Broadband Development Initiative Plan and a letter of support from the Governor.

Both the USDA Community Connect and ReConnect programs base the applicant's eligibility on several factors including the Federal Communication Commission's (FCC) 477 Broadband Map (see figure 105)

### **FCC Mapping Methodology**

The FCC Form 477 Broadband mapping model is based on census block resolution. This means that if the target broadband service is available to at least ONE location (residential or business) in a census block, the block appears served. Populated census blocks that did not meet this definition are delineated as 'Unserved'

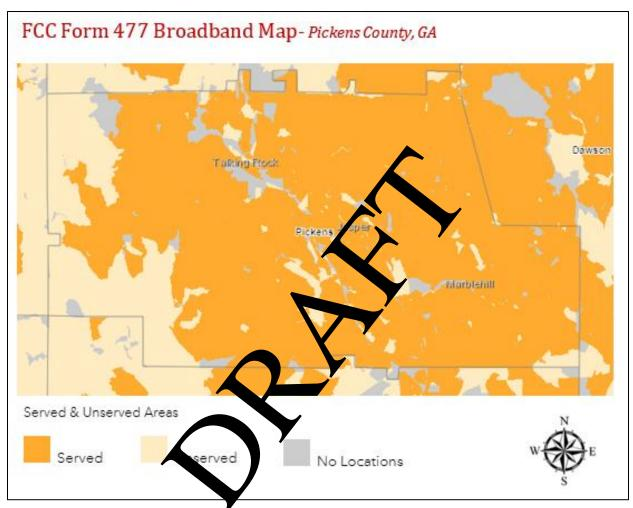


Figure 105: FCC 477 Broadband Map used to determine eligibility for both the USDA Community Connect and ReConnect programs

### **Unserved Areas of Focus**

According to the FCC 477 broadband Map, the amount of served locations within Pickens County is significantly greater than the GBDI mapping model. A close look at the FCC 477 map shows several significant areas as unserved or no locations. The highest concentration of unserved area is seen along the entire far western side of the County. There are also notable unserved areas in and around the Town of Talking Rock and the unincorporated area of Marble Hill. The Pickens County Broadband Committee will assess both the FCC 477 and GBDI Broadband maps in order to determine the most effective strategy for funding infrastructural deployments into the unserved areas. Funding assistance will, most certainly, expedite the deployment of broadband infrastructure in the significantly unserved areas.

# IMPLEMENTATION PROGRAM

### **METHODOLOGY**

#### REPORT OF ACCOMPLISHMENTS

The first step of plan implementation is to conduct a report of accomplishments specific to Pickens County, Jasper, Nelson, and Talking Rock respectively. The report of accomplishments show the results of past planning efforts. The status of each work program item can be found here. Since work programs are updated every five years, the items under consideration here are from the period from 2013-2017. The local government officials reviewed the 2013-2017 work



programs for their respective governments and noted which projects had been completed. If projects were started but not completed, the "Underway" con an was marked and the estimated year of completion was noted. There is no penalty for postpone or dropping a project, since this is a planning document and not a binding legal agreement. However, an explanation is required for postponed or dropped projects. The example, a project may not have been accomplished because voters rejected a ballot measure of fund it. Sometimes an item is dropped because it may have been a new initiative or new mandate) everal years ago, but over time it has become a routine or function of government. It may farked as underway or postponed are carried forward to the work programs in this covernt plan, *Pickens County Joint Comprehensive Plan, 2018-2022*. However, projects are d as "Okaging," annual tasks, or policy statements will not be carried forward to the current 2013-2022 work program

### **NEEDS AND OPYORTU IITIES**

The required SWOT analy which stands for Strengths, Weaknesses, Opportunities, and Threats, is a brainstorming exercise designed for stakeholders to reflect on their community's needs and opportunities. The exercise was carried out by addressing the entire group of stakeholders rather than separating the group by jurisdiction. Stakeholders had been presented the results of the community survey as well as a detailed presentation showing current population and economic trends in order to provide each stakeholder with the basis for an informed discussion during the



initial stakeholder's meeting. The SWOT analysis was conducted during the second stakeholder's meeting. This discussion was broken down into seven categories, (Economic Development, Housing, Community Facilities and Services, Transportation, Natural/Cultural Resources, Land

Use, and Intergovernmental Coordination). One planner facilitated the discussion while the other wrote down the groups responses on a poster board. Stakeholders were given the opportunity to address each category with the SWOT perspective. These sheets were collected by the planners after the second stakeholder meeting and the responses were developed into a list of needs and opportunities which were then published in the Pickens County Progress, emailed to all stakeholders, and further discussed during the following stakeholder meetings. The joint list of needs and opportunities was then brought to each jurisdiction's staff and/or elected officials in order to determine which items could be addressed specific to each community. Some of the more overreaching viewpoints discussed during the stakeholder meetings were better addressed via policy statements and other area specific approaches within the character descriptions rather than the more action provoking items in the following list. This list, along with the character areas and policy statements were reviewed by the stakeholder's committee during the final stakeholder's meeting in April prior to being presented during the second public hearing.

#### **COMMUNITY WORK PROGRAM**

The community work programs represent a list of specific tasks that the governments are willing to attempt accomplishing. Developing the work program from needs and opportunities lists helps to lead the residents and managers from general ideas about issues to creating specific a solve them. It is not a contract document, since many items that go list are dependent on fundig yet been awarded or obtained. Usi possible strategies from Needs and Opportunities, planners work



Figure 106: Vineyards in East Pickens County

program tables. The stakeholder, managers, and other government officials reviewed these work programs. The managers and/or elected officials had final say in the content of the work programs, because they are the officials who run the government. In the tables below incomplete projects can be found from the previous 2013-2017 work program as well as new projects for the 2018-2022 period. However, as stated previously, any items in the previous work program that would be considered a policy statement or an annual practice such as routine maintenance will not be carried forward in the current 2018-2022 work program as these items are not quantifiable projects with a clear beginning and end. In the first (left) column one will note the number which references the specific need or opportunity cited previously in the plan. The second column contains a brief description of the item or project to be carried out, followed by a timeline, an estimated cost, a funding source, and the party responsible for the project's completion.

## **PICKENS COUNTY**

### **REPORT OF ACCOMPLISHMENTS, 2013-2017**

### **Pickens County**

Fickeris County			STATU	s			
WORK PROGRAM ACTIVITY	YEAR	Complete	Underway; Projected Completion Date	Postponed	Dropped	Explanation if postponed or dropped	
ECONOMIC DEVELOPMENT							
Conduct Targeted Industry Analysis.	2015		Ongoing			Policy Statement	
Work with private sector to develop more industrial properties.	2016-2017		Ongoing			licy Statement	
Implement "Entrepreneur Friendly" programs.	2013-2017		Ongoing			Policy Statement	
Develop and implement a Business and Industry Retention Program.	2015		Oling			Policy Statement	
Develop and promote tourism attractions.	2013-2017		On oing			Policy Statement	
Continue to develop and promote the Pickens County Airport	2013-2017		Ong in			Policy Statement	
HOUSING							
Prepare "Senior Housing" Design Guidelines. (activity re-written)	2015		Jerway			Chamber of Commerce working on various design guidelines	
Prepare an affordable housing analysis	2016		•		Х	Varying community views on affordable housing	
Amend development regulations for "Aging in Place"	20. 2014	mplete				Depending on ability to get separate septic systems, multiple residential structures can be built on same property	
TRANSPORTATION							
Implement <i>Transportation Study</i> recommended road improvements	2013-2017		Ongoing			Policy Statement	
Implement <i>Transit Development Plan</i> recommendations	2013-2017		Ongoing			Policy Statement	
Implement sidewalk/bicycle route recommendations of <i>Transportation Study</i>	2013-2017		Ongoing			Policy Statement	

Pic	kens	Cou	ntv

Pickens County	1					
			STATU	S		
WORK PROGRAM ACTIVITY	YEAR	Complete	Underway; Projected Completion Date	Postponed	Dropped	Explanation if postponed or dropped
Conduct a Joint City/County Street Connectivity Study for areas adjoining Jasper	2016			2021		Not sure of status
Amend Subdivision Regulations to require sidewalks in higher density residential areas adjacent to cities.	2015			2021		Varying community views on this possible new requirement.
NATURAL AND CULTURAL RESOURCES			•			
Adopt Storm water Better Design Standards recommended by the Storm Water Management Manual	2014			202		Not required as of Dec 2017
Revise and improve Landscaping and Tree Preservation Ordinance	2016				Х	Varying community views on this type of ordinance
Implement Total Maximum Daily Load Implementation Plans for Talking Rock and Long Swamp Creek	2013-2015	Some aplet	Some ongoi			2004 Talking Rock Creek 2010 Long Swamp Creek Ongoing Talking Rock Creek
Prepare and adopt improved Grading (Cut & Fill) Standards	2/15	Com, te				
Establish a Historic Preservation Commission	2016	<b>\</b>			Х	Varying community views on a possible new commission
Adopt the "Protection Implementation Plan" for the Upper Etowah River Basin	2			2021		Not required as of Dec 2017
COMMUNITY FACILITIES AND SERVICES						
Construct new wastewater treatment facilities	2014-2017		Ongoing			Policy Statement
Expand water system distribution and storage	2013-2017		Ongoing			Policy Statement
Implement County <i>Recreation Master Plan</i> recommendations	2015-2017		Ongoing			Policy Statement

### **Pickens County**

Pickens County						
			STATU	S		
WORK PROGRAM ACTIVITY	YEAR	Complete	Underway; Projected Completion Date	Postponed	Dropped	Explanation if postponed or dropped
Implement County Fire Protection Plan recommendations (stations & equipment)	2014-2017		Ongoing			Policy Statement
Develop a Capital Improvements Plan. (Activity rewritten)	2015				X	Not required as of Dec 2017
Implement Solid Waste Management Plan operations (Activity rewritten)	2013-2017		Ongoing	<b>(</b> )		Statement
Construct a new solid waste convenience center	2016			Y	X	Not needed as of Dec 2017
Implement a comprehensive GIS system that is functional for all departments	2014-2015	Completed				
Complete improvements to the emergency communications system (911) in un-served portions of Pickens County	2014-2015	Dispata ire roveme s complete				
INTERGOVERNMENTAL COORDINATION						
Revise and maintain Service Delivery Agreements	13	Cor plete 2013	Ongoing 2017-18			Policy Statement
Continue participation in Northwest Georgia Regional Water Resources Partnership and Etowah River Basin Group	2013-20		Ongoing			Policy Statement

### PICKENS COUNTY NEEDS AND OPPORTUNITIES

#### ECONOMIC DEVELOPMENT

- **ED1** Identify and address needs for industrial development and redevelopment, including Opportunity Zone management.
- **ED2** Retain existing businesses and industries in both traditional and trending business sectors.
- **ED3** Recruit and locate business and industry based on assets such as the Airport, logistics, and available skilled workforce.
- **ED4** Opportunities for alcohol-related restaurants and retail can be improved.
- Promote area as a less regulated, more conservative, saft alternative to many Metro Atlanta communities.
- **ED6** Review permit process to create a more business-friendly approach
- ED7 Improve access to Broadband throughout the unserved of underserved areas of the unincorporated County

#### **HOUSING**

- More developments of single-family, large of housing are needed in unincorporated Pickens County.
- H2 Improve the range of affordas, boy consideration one available in unincorporated Pickens County.
- H3 Demand for alternative property and materials is increasing.

#### TRANSPORTATION

- T1 Plan for the Highway 515 growth corridor for regional commercial development.
- T2 Improve East-West routes through Jasper and Pickens County for better traffic flow.

#### NATURAL AND CULTURAL RESOURCES

- **NR1** The arts and cultural heritage need greater visibility in the community.
- **NR2** Protect and preserve greenspace in Pickens County as it is an unreplaceable asset.
- **NR3** Promote private parks including Eagle's Rest, STPAL Bike Park for citizens and tourists.
- **NR4** Seek out best water and environmental management practices.

NR5 Plan for changing water and environmental requirements; Participate in regional water and environmental planning and coordination.

#### **COMMUNITY FACILITIES AND SERVICES**

- **CF1** Improve county facilities, and replace road signage for visibility and to comply with standards.
- **CF2** Improve or repair recreation facilities and parks, and add new parks, openspace and greenspace.
- **CF3** Plan and provide for extension of existing waterlines and water facilities to better provide public water services to citizens and business owners that currently rely solely on costly on-site wells.
- **CF4** Increase efforts for regional water interconnectivity for emergency redundancy and to increase service areas.
- CF5 Develop additional local water reserves to increase the county's current capacity in order to increase and improve the county water service area over the
- Plan for and provide emergency shelters for variety of natural disasters; update and implement Hazard Mitigation Plan.
- **CF7** Plan for and fund public service facilities, training and operations, including fire facilities to improve coverage (high ISO rating in areas).
- **CF8** Improve walkability in communities; use Complete Streets approach to add bicycle and pedestrian facilities where possible.

#### LAND USE

- Review land development, land use optimances, and code enforcement in order to ensure all no ordinances are in conflict and the lall codes/ordinances are in line and up-to-date with state and federal laws and best is stices.
- **LU2** Provide appropriate land use egulations to guide development along commercial corridors and in residential and agricultural areas to: protect and improve street views, ensure adjacent land uses do not conflict, preserve and improve economic property values, and protect the natural landscape throughout the county.

#### INTERGOVERNMENTAL COORDINATION

**IG1** Improve intergovernmental and interagency communication between county, all cities, Chamber, Sheriff's office, GDOT, State DCA, others for service provision and coordination, as well as emergency response.

Need/ Opportunity Code:	Activity Description		2019	2020	2021	2022	Cost Estimate	Funding Source	Responsible Party
	ECONOMIC DEVELOPMENT								
ED1	Work cooperatively with business representatives for new industrial development and redevelopment in the Marble Hill and southeast Pickens area, including annual efforts to report on the Opportunity Zone in the area. Review and, where appropriate, revise allowed industrial uses in chapter 67 of the Pickens County Code of Ordinances.	х	х	×	×	x	\$2,000/yr	Time and effort of staff	Chamber and Planning & Development
ED2	Conduct and continually evaluate business and industrial retention efforts, whether for traditional uses such as manufacturing or for trending uses such as agri-tourism. Review and revise, where appropriate, newer uses that may not be specifically mentioned in chapter 67 of the Pickens County Code of Ordinances.	x		×		×	\$2,000/yr	Time and effort of staff	Chamber and Planning & Development
ED3	Work cooperatively with business representatives or new developments in and around the Pickens Got airport. Review and revise, where appropriate, airportlated business and industrial uses in characteristics. So of the Pickens County Code of Ordinances.		x )	×	х	х	\$2,000/yr	Time and effort of staff	Chamber and Planning & Development
ED4	Review alcohol ordinances and a vivze whether of out changes may be appropriate to end tage and protote legitimate alcohol-related businesses with as restal ants. Review and revise, where appropriate, a later 6 of the Pickens County Code of Ordinances.	х	х	x	x	x	\$2,000/yr	Time and effort of staff	Chamber and Planning & Development
ED5	Promote the county as a less-regulated, more conservative, and safer alternative to many Metro Atlanta communities. Review and revise, where appropriate, chapters 4, 6, 16, 18, 38, and 67 of the Pickens County Code of Ordinances for better promotion.	х	х	x	х	х	\$2,000/yr	Time and effort of staff	Chamber and Planning & Development
ED6	Review and analyze building permit and business license policies to streamline processes and promote a business-friendly culture. Review and revise, where appropriate,	x	x	x	x	x	\$5,000/yr	Time and effort of staff	Chamber and Planning & Development

Need/ Opportunity Code:	Activity Description	2018	2019	2020	2021	2022	Cost Estimate	Funding Source	Responsible Party
	chapters 4, 6, 16, and 18 of the Pickens County Code of Ordinances to help streamline processes.						<u> </u>		
ED7	Adopt the GBDI Broadband Ordinance				X		\$5,000	Staff time and legal fees	NWGRC, Planning and Development
ED7	Apply for the GBDI Broadband Ready Community  Designation				X		<u> 22,000</u>	Staff Time	NWGRC, Planning and Development
ED7	Identify an unserved area as well as a broadband provider and apply for GBDI funds to extend infrastructure to serve said area					×	\$100,000	GBDI, local match, staff time	NWGRC, Development Authority
	HOUSING		Y						
H1	Encourage and promote additional developments single-family residential with septic systems and larg lots in the county. Review and revise, who reprint chapters 38 and 67 of the Pickens County Code Ordinances for increased promote of this goal.	X	×	х	х	х	\$5,000/yr	Time and effort of staff	Planning & Development
H2	Encourage and promote a variety of using types the county for affordability – various sizes, unufactueed housing; modular housing; stick/site-built busing; etc. Flexibility in exterior finish material and ropitch of housing in the county. Review and revise, where appropriate, chapters 38 and 67 of the Pickens County Code of Ordinances for increased promotion of this goal.	х	x	x	х	x	\$5,000/yr	Time and effort of staff	Planning & Development
Н3	Work cooperatively with citizens for alternative housing options such as earthcraft/green building materials; tiny houses; etc. that must be code-compliant as safe, permanent residential structures. Review and revise, where appropriate, chapters 16, 38, and 67 of the	х	х	x	х	Х	\$5,000/yr	Time and effort of staff	Planning & Development

Need/ Opportunity Code:	Activity Description	2018	2019	2020	2021	2022	Cost Estimate	Funding Source	Responsible Party
	Pickens County Code of Ordinances regarding alternative housing definitions, uses, etc.						^		
	TRANSPORTATION								
Т1	Continue to encourage and promote highest and best regional commercial uses on the Hwy 515 corridor. Review and revise, where appropriate, chapters 4, 16, 18, 38, and 67 regarding the regional importance of the Hwy 515 corridor and regulations related to development, uses, signage, etc.	х	Х	<b>~</b>	X	х	\$1 -00/yr	Time and effort of staff	Chamber and Planning & Development
Т2	Review and analyze East-West roads in the greater Jasper area such as Hwy 53, Philadelphia Rd, AW Lawson Blvd, to work cooperatively with Jasper representatives on transportation options and alternatives for persons seeking to smoothly and quickly drive East-West Hough and within the county. Improved signage may be on example of many possibilities that should be reviewed improve traffic flow from one side of the county the other.		x	x	x	x	\$5,000/yr	Time and effort of staff	Roads and Planning & Development departments
	NATURAL AND CULTURAL A OURCES								
NR1	Continue to work cooperatively with groups such as Pickens Arts and Cultural Alliance (PACA and surport and promote expansion of various arts programs. Examples include an active folk school and greater participation in events such as the Cornbread reunion. Continue and enhance activities related to marble/mining heritage including the Marble festival; Native American heritage; and historic preservation. Continue to support existing historic sites (Tate gym, Tate House, etc.) and identify new sites.	Х	X	Х	Х	Х	\$5,000/yr	Time and effort of staff	Chamber and Planning & Development working with PACA and other groups

Need/ Opportunity Code:	Activity Description	2018	2019	2020	2021	2022	Cost Estimate	Funding Source	Responsible Party
NR2	Continue to work cooperatively with private and nonprofit groups to conserve greenspace, including sensitive environmental areas such as creeks, floodplain areas, and steep-slope mountainous portions of the county. Review and revise, where appropriate, chapter 38 of the Pickens County Code of Ordinances regarding environmental and land development matters.	Х	Х	X	×		\$5,000/yr	Time and effort of staff	Chamber and Planning & Development
NR3	Continue to encourage, support, and promote private parks such as Eagle's Rest and the STPAL (Southeastern Trust for Parks and Land) parks.	х	×	х	V	х	\$5,000/yr	Time and effort of staff	Chamber and Planning & Development
NR4	Continue to participate in continuing education sessions each year related to stormwater management; floodplain management; safe dams; best practices in soil erosion sedimentation control; water quality; etc. Review and revise, where appropriate, chapter 38 of the Pickel County Code of Ordinances regarding stormwater management and related matters.	<u>}</u>	x	Х	Х	Х	\$5,000/yr	Time and effort of staff	Planning & Development
NR5	Continue to participate in region evater and environmental groups such as the esawattee Resonal Water & Sewer Authority; Georgia Ru Water Association; North Georgia Water Resot es Partiership; Upper Etowah River Alliance; etc. Review a revise, where appropriate, sections of the Pickens County Code of Ordinances related to water based on changing regulations and policies.	Х	х	Х	Х	Х	\$5,000/yr	Time and effort of staff	Planning & Development and Water departments
	COMMUNITY FACILITIES AND SERVICES								
CF1	Continue current renovations and expansions of the Roads department and Recycling center headquarters on Camp Road. Continue current county wide sign	х	х	х	х	х	\$10,000/yr	Various sources of funding	Roads department

Need/ Opportunity Code:	Activity Description	2018	2019	2020	2021	2022	Cost Estimate	Funding Source	Responsible Party
	replacement. Continue replacing all old 6 inch engineered grade street name signs with new signs, size is determined by speed limit, that meet the current reflectivity standards set forth by the MUTCD. Also continue replacing all road signs in the county that do not meet the current reflectivity or size requirements. These include stop signs, yield signs, stop ahead signs, speed limit signs, etc, just to name a few.								
CF2	Continue renovations to Roper Park on Camp Road, including the pool. Plan for park expansion if nearby property acquisition becomes feasible. Plan for one or more new significant size parks at one or more ends of the county (west, north, or east).	х	×	х	Y	x	\$75,000	Various sources of funding	Parks & Recreation department
Cf2	Implement 2006 County Parks and Recreation Plan	×	×	х	х	х	\$50,000	Various sources of funding	Parks & Recreation department
CF2	Review feasibility of property acquisitions in various at of the county (Blaine, Hinton, Ludville, Martin Hill, Tatetc.) for new small parks and consider partners, with private and nonprofit park property.	×	x	х	х	х	\$200,000	Time and effort of staff	Parks & Recreation department
CF3, CF4	Continue program of targeted, apparriate line extensions such as the Jones Mounta, and line extension. Continue program of working with adjacent counces for regional water interconnectivity, including table future connection with Dawson County (Et awah Water & Sewer Authority) lines.	х	x	x	х	x	\$100,000	Various sources of funding	Water department
CF5	Continue current project for Grandview Lake dam reservoir. Continue to work cooperatively with public and private partners on this project.	х	х	х	х	х	\$50,000	Various sources of funding	Water department
CF6	Continue ongoing project for additional temporary emergency shelters for certain natural and/or manmade disasters/situations. Continue to utilize, evaluate, and revise the Pickens Hazard Mitigation Plan where needed.	х	х	х	х	х	\$100,000	Various sources of funding	Emergency Management

Need/ Opportunity Code:	Activity Description		2019	2020	2021	2022	Cost Estimate	Funding Source	Responsible Party
	Continue ongoing project to have generator back-up capacity for various county facilities. Continue annual emergency management training and certification.						<b>^</b>		and other departments
CF7	Continue current project for new Carlan Rd fire station. Continue project to review possibilities for renovated or relocated Tate fire station. Continue to maintain great services and aim for lower ISO rating in various parts of the county.	x	x	×		х	\$50,000/yr	Various sources of funding	Fire department working with other departments
CF7	Sheriff's office will renovate and reuse a portion of the former Jasper Middle School building(s) and property for a public safety training facility.	х		×		×	\$20,000	Non-tax related income from Sheriff's Dept.	Sheriff's department working with other departments
CF8	Review feasibility of projects to improve existing standard (especially the less than one mile section of Tate between the depot and elementary school add ne sidewalk, multi-use paths, and other similar infrastructure.			Х	Х	Х	\$20,000	GDOT funding	Planning & Development, Parks & Recreation, Roads departments
	LAND USE								
LU1	Review and analyze chapter 38 (land developent) and chapter 67 (land use/zoning) sections of the Pickens County Code of Ordinances for possible needed revisions based on the comprehensive plan	х	х	х	х	х	\$5,000/yr	Targeted and budgeted time and effort of staff	Planning & Development
LU1	Review and evaluate ways to better enforce existing land use rules and regulations in the Pickens County Code of Ordinances. Review and revise, where appropriate, violations sections of various chapters (including 38 and 67) of the Pickens County Code of Ordinances.	Х	х	Х	х	х	\$6,000	Targeted and budgeted time and effort of staff	Planning & Development

Need/ Opportunity Code:	Activity Description	2018	2019	2020	2021	2022	Cost Estimate	Funding Source	Responsible Party
LU2	Encourage and promote commercial development and land use/zoning for commercial on Hwy 515 and Hwy 53, with industrial potential on a parcel-by-parcel basis. Encourage nonresidential development on other state routes to a lesser degree. Review and revise, where appropriate, chapters 38 and 67 of the Pickens County Code of Ordinances regarding this promotional goal.	Х	Х	Х	×		\$5,000/yr	Targeted and budgeted time and effort of staff	Planning & Development
LU2	Encourage and promote residential and agricultural uses and land use/zoning on local (non-State) roads. Review and revise, where appropriate, chapters 38 and 67 regarding this promotional goal.	х	х	x	×	х	\$_,000/yr	Targeted and budgeted time and effort of staff	Planning & Development
	INTERGOVERNMENTAL COORDINATION								
IG1	Continue cooperative agreements for intergovernmental service provision. Continue agreements for back-up service provision in worst-case scenarios. Continue day to day communication with various organization Coordinate positive efforts between the Chamber, county, and cities to promote economic development efforts for new developments, redevelopment dexisting business retention throughout the community.	x	×	x	х	x	\$10,000	Time and effort of staff	Various county departments; Chamber; and cities

## **CITY OF JASPER**

City of Jasper						
	STATUS					
WORK PROGRAM ACTIVITY	YEAR	Complete	Underway; Projected Completion Date	Postponed	Dropped	Explanation if postponed or dropped
ECONOMIC DEVELOPMENT						
	ı		I			
Continue supporting joint City and County Economic Development Council and director	2013-2017	х				Policy Statement
Establish Main Street Program for Downtown Development Authority	2013			~	Х	ck of staff time
TRANSPORTATION						
Implement streetscape improvements on West Church Street	2017		Y	20,40		Project will be completed using future splost funds. City lacked funding for this project.
Implement streetscape improvements on Burnt Mountain Road	2016	X		2020		Project will be completed using future splost funds. City lacked funding for this project.
Implement streetscape improvements on East Church Street	2016			2020		Project will be completed using future splost funds. City lacked funding for this project.
Implement streetscape improvements and install lighting on SR 515 within city limits	201.			2022		Lack of Funding
Construct four lane road and one-way pair on 53 west from SR515 thru Downtown Jasper	2016-2017			2018		Due to gdot project not completed.

Cit	y of Jasper	

City of Jasper			STA	ΓUS		
WORK PROGRAM ACTIVITY	YEAR	Complete	Underway; Projected Completion Date	Postponed	Dropped	Explanation if postponed or dropped
Revise Zoning Ordinance to create Overlay Districts for West Church St., East Church St., and SR 515 to address building setbacks, mixed uses, inter- parcel access, landscaping and lighting	2013			2020		Project will be completed using future splost funds. City lacked funding for this project.
Revise and improve Sign Regulations	2013		2018			Project will be completed using future splost add. City lacked funding for this project.
Enhance traffic flow in Central Business District by creating north and south one way traffic	2015			20.		Public support lacking
Roundabout construction – Burnt Mountain/Pioneer Rd	2015			2019		Project will be completed using future splost funds. City lacked funding for this project.
Roundabout construction Burnt Mountain Rd/Cove Rd	2016		Y	20_2		Project will be completed using future splost funds. City lacked funding for this project.
Roundabout construction Pioneer Rd/Indian Forest Rd	2016			2022		Project will be completed using future splost funds. City lacked funding for this project.
Adopt Architectural Standards with masonry requirement for commercial uses.	2013			2020		We were in a recession and the city did not want to pass rules that would limit growth.
Participate in implementation of County- wide Long Range Transportation Plan	20. 2017				Х	Lack of current funding. Policy statement
Resurface all roads in city limits	2015-2 7		2020			
Gateway at SR 515 and Hwy 53 intersection	2016			2022		Lack of funding.
Gateway at SR 515 and Hwy 108 intersection	2017			2022		Lack of funding.
NATURAL AND CULTURAL RESOURCES						
Revise and improve Landscaping & Tree Preservation Ordinance	2014				Х	Lack of funding.

City	of.	Jası	per

City of Jasper			STA	rus		
WORK PROGRAM ACTIVITY	YEAR	Complete	Underway; Projected Completion Date	Postponed	Dropped	Explanation if postponed or dropped
Relocation of approximately 2,000 trees from local tree farm donated to City	2013-2014	X				
COMMUNITY FACILITIES AND SERVICES						
Expand sewer collection system to planned growth areas	2013-2014	Х				
Expand wastewater treatment plant to 1.56 m.g.d. capacity to reuse capability	2013			119	<b>\</b>	poned due to economic downturn.
Participate in development of Impact Fee program	2016			202		Postponed due to economic downturn.
Construct a water reservoir – land has been purchased, but construction may be nearer to 2035.				2035		Long Range Item
Installation of water and sewer infrastructure on Hwy 515	2013-2017	X				
Expand water treatment plant to 3.0 m.g.d.	2015			2020		Reviewing cost of construction
Build a fire department station on SR 515	2016			2021		
Acquire an aerial platform firefighting vehicle	16			2020		Project will be completed using future splost funds. City lacked funding for this project.
Construct new police precinct on Hwy 515	201			2019		Project will be completed using future splost funds. City lacked funding for this project.
Develop off-road recreational trails, connecting to central business district	2013-2016			2021		Need funding and land acquisition.
Purchase Fire Engine Pumper Truck	2017		2018			
Build 65 ac. Park with hiking trails, picnic	2013	Χ				
INTERGOVERNMENTAL COORDINATION						
Revise or maintain the Service Delivery Strategy Agreements	2013-2017	Х				

### City of Jasper

city of busper						
			STA	TUS		
WORK PROGRAM ACTIVITY	YEAR	Complete	Underway; Projected Completion Date	Postponed	Dropped	Explanation if postponed or dropped
Participate in North Georgia Water Resources Partnership activities	2013-2017			2019		



### CITY OF JASPER NEEDS AND OPPORTUNITIES

#### ECONOMIC DEVELOPMENT

- **ED1** Improve gateways leading into Jasper, including W. Church St, the SR 515 and Hwy 53 intersection, and the SR 515 and Hwy 108 intersection
- **ED2** Renew downtown development efforts led by the Downtown Development Authority to incentivize local retail and restaurants, and housing, through programming, marketing, infrastructure, incentives, and assistance.
- **ED3** Dispose of surplus property with revenues to fund identified shortages.
- ED4 Implement streetscaping, lighting, signage and design projects to improve downtown Jasper's visual appeal and ease of navigation.
- **ED5** Improve access to Broadband throughout the unserved of derserved areas of the City

#### HOUSING

Incentivize multi-family and single family housing at a propriate densities for a variety of incomes and age groups.

#### TRANSPORTATION

- Hwy 515 continues to be a manager tion and should have corridor planning for needed infrastructure and zoning to guide ditional growth.
- Provide needed road improvements to increase visibility and safety, improve traffic flows and mitigate traffic corps sion, including along the Jasper-Tate corridor (SR 53).
- Implement streetscape implements including sidewalks, pedestrian crossings, median islands, striping, signage and lighting, and landscaping.
- **T4** Provide additional parking areas or trailheads to improve access to parks and resources.

#### LAND USE

- **LU1** Adopt architectural control standards to create a cohesive appearance within an area.
- LU2 Update and administer local land use and development regulations to improve how downtown Jasper looks, feels, and works as a great place to shop, eat and relax.

#### **PARKS AND RECREATION**

- **PR1** Improve or repair public sites and parks including landscaping, facilities, parking and access, and connectivity to residential and downtown areas
- PR2 Add new parks, openspace and greenspace with connections to downtown and residential neighborhoods, including Doris Wiggington Park and the Perrow/Pool/Roper greenspace.

#### **COMMUNITY FACILITIES**

- **CF1** Use holistic, planned approach to improve infrastructure in areas where commercial growth, greater residential density or additional private investment is desired.
- CF2 Increase water storage and wastewater treatment capa to and infrastructure to serve areas where growth is desired and to meet future demands
- **CF3** Plan and provide for maintenance and improvement of existing vector and sewer infrastructure.
- Promote orderly growth and development by each liming uniform standards to require that new growth and development pay a proportionate are of the cost of new public facilities needed to serve new development.
- Preserve safe living conditions by fully funding facilities and equipment needed by public services (fire, police, emergency providers)
- **CF6** Ensure signs, streetscapes and trails neet ADA regulations.
- CF7 Map public infrastructure invest. ats.
- CF8 Provide needed public amenits, including restrooms and ADA access

#### INTERGOVERNMENTA COORDINATION

- **IG1** To better anticipate future needs and ensure that resources are available to meet those needs, participate in county-wide, regional, and state planning and coordination efforts
- IG2 Improve intergovernmental and interagency communication between Pickens County, Jasper, Nelson, and Talking Rock, the Chamber, the Sheriff's office, GDOT, State DCA and other agencies.

113

Need/ Opportunity Code:	Activity Description	2018	2019	2020	2021	2022	Cost Estimate	Funding Source	Responsible Party
	ECONOMIC DEVELOPMENT								
ED2	Establish Main Street Program for Downtown Development Authority			Х			10,000	GENERAL FUND	City Manager
ED3	Sell and/or develop properties previously donated to the city and designate funds and/or properties in order to fully fund the city's retirement plan with GMA.		х	~		ハ人	3,000	GENERAL/WATER OR FUNDS FROM SALES	City Manager
CF1	Extend a 10 inch water main from the northernmost 500 gal water tank located at Appalachian Court north to the city limits line located at Antioch Church Road and SR 515		×				\$ 250,000	Water/Sewer Revenue, Cost of Construction Aid, Sale of Leachate, ARC grant, Rural Develepment grant, GEFA loan and/or sale of revenue bonds	Water Dept.
CF1	Add a parallell line of sanitact sewer line at install four pump stations from Philadelphia and north to Antioch Church Road at 1515.		Х				\$ 1,500,000	Water/Sewer Revenue, Cost of Construction Aid, Sale of Leachate, ARC grant, Rural Develepment grant, GEFA loan and/or sale of revenue bonds	Water Dept.
ED4	Paint all poles on Main and directional wayfinding signage	Х					\$ 25,000	2018 operational budget	Public Works
ED4	Lighting for downtown Main Street	Х					\$ 20,000	2018 operational budget	Public Works

CITY OF JASE	'CK								
Need/ Opportunity Code:	Activity Description	2018	2019	2020	2021	2022	Cost Estimate	Funding Source	Responsible Party
PR2	Develop the city property known as the Perrow/Pool/Roper greenspace. If appropriate, depending on a majority consensus, development could be completed by a consultant.	х	х				50,000	General Fund	Public Works
ED7	Adopt the GBDI Broadband Ordinance			<b>4</b>		ハ人	<mark>\$5,</mark> t	Staff time and legal fees	NWGRC, Planning and Development
ED7	Apply for the GBDI Broadband Ready Community  Designation		1		X		\$2,000	Staff Time	NWGRC, Planning and Development
									•
	HOUSING								
H1	Housing Authority to build 20 units on Mary Street		X				\$ 1,000,000	Federal Government	Housing Authority
H1	Review and revise, if major consensus ages, City standards to encourage a stional cond townhouses, and apartments.		Х	Х			\$ 1,000	General Fund	City Manager
									•
	TRANSPORTATION								
T3, CF6	Implement streetscape improvements on West Church Street			Х			\$ 20,000	SPLOST	Public Works
T3, CF6	Implement streetscape improvements on Burnt Mountain Road			Х			\$ 20,000	SPLOST	Public Works

Need/ Opportunity Code:	Activity Description	2018	2019	2020	2021	2022	Cost Estimate	Funding Source	Responsible Party
T3, CF6	Implement streetscape improvements on East Church Street 2023	leav e		Х			\$ 20,000	SPLOST	Public Works
T3, CF6	Implement streetscape improvements and install lighting on SR 515 within city limits					X	\$ 2,000	SPLOST	Public Works
Т2	Construct four lane road and one-way pair on 53 west from SR515 thru Downtown Jasper	Х				ころし	\$30,000 00 - \$50,000,0 00	Federal Government and GDOT	GDOT
LU1	Revise Zoning Ordinance to create Overlay Districts for West Church St., East Church St., and SR 515 to address building setbacks, mixed yes, inter-parcel access, landscaping and lighting			х			\$ 5,000	General Fund	City Manager
LU2	Revise and improve Sign Regulations	X					\$ 2,000	Staff Time	City Manager
CF6	Update all street signage to mee (UTCD regulations		Х				\$ 10,000	SPLOST	Public Works
T2	Enhance traffic flow in Central Business District by creating north and south one way traffic if majority consensus occurs					Х	\$ 50,000	SPLOST	Public Works
Т2	Roundabout construction – Burnt Mountain/Pioneer Rd		Х				\$ 150,000	SPLOST	Public Works

Need/ Opportunity Code:	Activity Description	2018	2019	2020	2021	2022	Cost Estimate	Funding Source	Responsible Party
T2	Roundabout construction Burnt Mountain Rd/Cove Rd					Х	\$ 150,000	SPLOST	Public Works
T2	Roundabout construction Pioneer Rd/Indian Forest Rd					X	\$ 2,000	SPLOST	Public Works
LU1	Adopt Architectural Standards with masonry requirement for commercial uses.			X		、 入	2,000	General Fund	City Manager
T2	Resurface all roads in city limits		1	Х			\$ 6,000,000	SPLOST	Public Works
ED1	Gateway at SR 515 and Hwy 53 intersection				<b>&gt;</b>	Х	\$ 20,000	GDOT	GDOT
ED1	Gateway at SR 515 and Hwy 108 intersection					Х	\$ 20,000	GDOT	GDOT
Т2	Build a decel lane in front of stiddle school Hwy 53 to Holly Street						\$ 50,000	GDOT	GDOT
T2	Improve Appalachian Trail to ham excess state Route 53 traffic	Х					\$ 50,000	SPLOST	Public Works
T2	Resurface Main Street	Х					\$ 100,000	SPLOST	Public Works
т2, т3	Repair and replace traffic lights on State Route 53 (replace with mast arms) at Main St and Sammy McGee Blvd and SR 53	Х					\$ 250,000	GDOT	GDOT

CITY OF JASE	PER								
Need/ Opportunity Code:	Activity Description	2018	2019	2020	2021	2022	Cost Estimate	Funding Source	Responsible Party
Т4	Construct parking from the wood bridge to Old Federal Road					Х	\$ 100-000	SPLOST	Public Works
Т2	Build a connection road from Brock Supply on SR 53 to Industrial Blvd at AW Lawson's pasture				X	<b>\</b>	\$ 000	GA DOT & SPLOST	Public Works
T2	Extend Pine St. to intersect Burnt Mountain Rd. and Pioneer Rd. including a roundabout intersection at Pioneer and Burn Mountain Roads.			×		入	\$ 200,000	SPLOST	Public Works
ED2, ED4, T2	Conduct downtown parking study to determine current and future needs		1				\$ 10,000	SPLOST	City Manager
Т2	Collaborate with GDOT to add a right turn land at the intersection of Camp Road and Hwy.					Х	\$130,000	GDOT	Public Works & GDOT
	COMMUNITY FACILITIES AN' SERVICES								
CF2	Expand wastewater treatment plant of 1.56 m.g.d. capacity to land application/reuse capability		х				\$ 7,000,000	Cost of Construction aid, water & sewer revenues, leachate revenues, ARC grant, Rural Development and other grants, GEFA loans, potential municipal bonds and future designated SPLOST funds	Water Dept.

Need/ Opportunity Code:	Activity Description	2018	2019	2020	2021	2022	Cost Estimate	Funding Source	Responsible Party
CF4	Participate in development of Impact Fee program to better account for current and future community needs			х			\$	Water/Sewer fund	City Manager
CF1, CF2	Construct a water reservoir – land has been purchased, but construction may be nearer to 2035. Conduct strategic planning and development feasibility study identifying needs, resources, and approval strategies.		Long	Range		イト	\$ 50,000,20 0	Cost of Construction aid, water & sewer revenues, leachate revenues, ARC grant, Rural Development and other grants, GEFA loans, potential municipal bonds and future designated SPLOST funds	City Manager
CF1, CF2	Expand water treatment plant to 6.0 H.			х	7		\$ 5,000,000	Cost of Construction aid, water & sewer revenues, leachate revenues, ARC grant, Rural Development and other grants, GEFA loans, potential municipal bonds and future designated SPLOST funds	Water Dept.
CF1, CF5, T1	Build a fire department station on SN 515				Х		\$ 500,000	General Fund, Future impact fee, Future SPLOST	Fire Dept.
CF5	Acquire an aerial platform firefighting vehicle			Х			\$ 1,000,000	General Fund, Future impact fee, Future SPLOST	Fire Dept.

Need/ Opportunity Code:	Activity Description	2018	2019	2020	2021	2022	Cost Estimate	Funding Source	Responsible Party
CF5	Refurbish the city-owned cabin on Liberty Lane to hold new Police Precinct		Х				\$ 10,000	General Fund	City Manager
PR2	Develop off-road recreational trails, connecting to central business district from Arbor Hills Subd to downtown Jasper (approx Woodbridge area)		х		×	<b>\</b>	\$ 50,000	General Fund, Future impact fee, Future SPLOST	Public Works
CF5	Purchase Fire Engine Pumper Truck	х			Y		\$ 750,000	General Fund, Future impact fee, Future SPLOST	Fire Dept.
CF1, CF2	Work with local mining operations (Polycor and Imerys) to obtain raw water locations at Tate, Marble Hill and Whitestone		1				\$ 50,000	WATER/SEWER REVENUE, GEFA ARC GRANT	City Manager
CF3, CF7	GIS mapping system to map all City infrastructe		Х				\$ -	PAID FOR SYSTEM IN 2017 - STILL WORKING ON MAPPING	City Manager
CF8	Build city public restrooms Identify net and follow all state-related state and (healt) life a safety, etc) during construction	Х	Х				\$ 20,000	General Fund	Public Works
PR2, CF6, CF8	Doris Wigington Park: two set Lathrooms, pavilion, and improve signage.			Х			\$ 100,000	Trail Grant from DNR and General Fund dollars	Public Works
PR1, CF6, CF8	Jasper City Park: landscape top of water fall		Х				\$ 5,000	General Fund	Public Works

CITY OF JASE	PER								
Need/ Opportunity Code:	Activity Description	2018	2019	2020	2021	2022	Cost Estimate	Funding Source	Responsible Party
PR1, CF6, CF8, ED2, ED4	Maintain Wood Bridge			х			\$,00	SPLOST	Public Works
CF3	Paint all water tanks (5)		1	×		ベト	\$ 700,000	Cost of Construction aid, water & sewer revenues, leachate revenues, ARC grant, Rural Development and other grants, GEFA loans, potential municipal bonds and future designated SPLOST funds	Water Dept.
	INTERGOVERNMENTAL COORDINATION								
IG1, IG2	Revise or maintain the Service Penvery Stegy Agreements	X					\$ 1,000	Staff Time	Mayor and City Manager
IG1	Participate in the North Georgia Leter Resources Partnership	Х	Х	х	Х	Х	\$ 10,000	Water and Sewer Fund	Water Dept.

# **CITY OF NELSON**

### REPORT OF ACCOMPLISHMENTS, 2013-2017

City of Nelson			STAT	ΓUS			
WORK PROGRAM ACTIVITY	YEAR	Complete Completic Date		Postponed	Dropped	Explanation if postponed or dropped	
ECONOMIC DEVELOPMENT							
Develop an economic marketing feature in a proposed Nelson web site to present a positive pictorial image of Nelson, and provide basic demographic and economic information about Nelson to attract new investment in industrial park. (activity re-written)	2013		X 2019	<b>\</b>		Current City website has been upgraded and is uping along nicely. We are looking into dgeting money to have a professional site developed where more information could be presented to those that visit the site.	
Meet with owners of Lafarge and CW Matthews Company to discuss annexation of quarries and processing plants.	2013				Х	There seemed to be no interest in annexation by these companies at this time.	
Meet with industrial park realtors to coordinate promoting their listings with County Economic Development entities.	2013				х	There was no active interest at the time this was initially presented, however we intend to revisit this now that the economy has improved by way of a policy.	
Meet with each employer in Nelson to identify any assistance the city might offer or issues that need to be addressed.	113	<b>)</b> , ,				While this was completed, this will be an ongoing activity so that the City may keep in touch with the needs of its employers.	
Meet and cooperate with commercial and Industrial property owners to facilitate industrial Park site development. (Activity re-written)  HOUSING	2013		X 2019				
HOUSING							

City of Neison			STAT	ΓUS			
WORK PROGRAM ACTIVITY	YEAR	Complete	Underway; Projected Completion Date	Postponed	Dropped	Explanation if postponed or dropped	
Conduct a bi-annual survey to identify and initiate building code enforcement process as adopted in 2012 by City Council, to bring unsafe or deteriorated properties or structures into compliance.	2014 2016			X	<b>\( \)</b>	This was postponed due to problems with organization and abuse of power by those assigned to these duties. This will be an activity that will be revisited at the Council's request.	
TRANSPORTATION							
Improve drainage on Ray Mountain Road (Activity re-written)	2013	Х		1			
Prepare and adopt a street lighting and sidewalk improvement plan for inclusion in capital improvements program. (Activity re-written.)	2014			Х		This item was postponed due to other projects that required priority as well as a lack of interest at the time.	
Identify, prioritize and recommend streets and roadways to be included in Nelson capital improvements program for resurfacing, patching or repair. (Activity re-written.)	2013	Q	X 2020				
Review feasibility of converting all narrow streets that do not meet minimum widths for two lane traffic, into being signed as one way streets.	2013	×					
Recommend a plan of action to monitor and replace faded traffic signage. Recommend a schedule for bringing traffic signage up to new proposed State signage standards.	2013	х					
NATURAL AND CULTURAL RESOURCES							
Continue to gather and organize information, photos and artifacts documenting the history of Nelson and supporting Marble Industry History Museum. (Activity re-written.)	2013-2017	Х				This is something that the City wishes to continue doing as long as possible. As more items become available, they will be added to the museum.	

City of Nelson								
			STA	rus				
WORK PROGRAM ACTIVITY	YEAR	Complete	Underway; Projected Completion Date	Postponed	Dropped	Explanation if postponed or dropped		
COMMUNITY FACILITIES AND SERVICES								
Identify and relocate to semi-permanent location, (adjacent to City Maintenance building) the current recycling containers. Create a recycling facility that is safe, attractive and easily accessible to the public.	2013			X 2022		The City has been struggling to find a company that will provide recycling service. There was no point in constructing anything until a provider is und.		
Construct a retention wall at the North end of the City Hall parking lot, with attractive and low maintenance landscaping.	2014		X 202	X				
Identify key entrance points into the City of Nelson, and construct and erect "Welcome to Nelson" entrance identification signage.	2014	×						
Renovate and upgrade existing Kiddy Park facility and play equipment. (Activity re-written)	2013							
Construct a picnic table/open shelter, and expand existing half basketball court to regulation High School size half basketball court, at the city water tower property and Pickens Street.	015	"			Х	This item was dropped due to lack of interest for such a project by residents of the City.		
Complete Nelson's construction of phase one of Cherokee County Parks Bond project.	2014	Х						
Recommend capital improvement construction phases for Nelson Master Park Plan development. Phase 2, new covered picnic sites, additional parking and baseball field upgrades. Phase 3, new walking and hiking trails, and additional parking.	2015-2017	X						

			STA	TUS		
WORK PROGRAM ACTIVITY	YEAR	Complete	Underway; Projected Completion Date	Postponed	Dropped	Explanation if postponed or dropped
INTERGOVERNMENTAL COORDINATION						
Coordinate with both Pickens and Cherokee County Economic Development Offices to attract new industrial/commercial investment in and adjacent to the City of Nelson.	2013-2017		х			Policy statement not included in new Community Work Program

### CITY OF NELSON NEEDS AND OPPORTUNITIES

#### ECONOMIC DEVELOPMENT

- **ED1** Improve public access to data, information and the history of Nelson to generate tourism and community pride.
- **ED2** Achieve broadband connectivity everywhere

#### HOUSING

- **H1** Improve housing conditions for senior citizens.
- Preserve, and rehabilitate where needed, existing housing stock especially near the city center area.

#### **TRANSPORTATION**

- Improve walkability and connections from the fity Cenes to other areas of the City; use Complete Streets approach to add bicycle and penetrian facilities where possible
- **T2** Improve safe access to Marble Plant.

#### NATURAL AND CULTURAL RESOURCES

**NR1** Make Nelson's history more viable and access ale for guests and residents.

#### COMMUNITY FACILITY'S AN SERVICES

- **CF1** Improve City Hall paking and grounds.
- **CF2** Senior citizens and all respents peed an accessible center for programs and events.
- **CF3** Gateway entrances to Nelson should reflect the City's history and heritage.
- **CF4** Stormwater improvements are needed to prevent damage to streets and housing.

#### **LAND USE**

- **LU1** Ensure land use ordinances and maps are in compliance with current State law.
- **LU2** Improve public access to City's zoning ordinances, maps and procedures.

#### INTERGOVERNMENTAL COORDINATION

**IC1** Develop partnership with a county for zoning and code enforcement.

### **CITY OF NELSON**

Need/ Opportunity Code:	Activity Description		2019	2020	2021	2022	Cost Estimate	Funding Source	Responsible Party
	ECONOMIC DEVELOPMENT								
ED1	Improve the City's website provide basic demographic, economic, and historical information about Nelson.		Х				\$5,000	General Fund	City Manager
ED1	Meet and cooperate with commercial and Industrial property owners to facilitate industrial Park site development. (Activity re-written)		Х				\$2,000	Staff Time	City Manager
ED7	Adopt the GBDI Broadband Ordinance			1			\$5,000	Staff time and legal fees	NWGRC, Planning and Development
ED7	Apply for the GBDI Broadband Ready Community  Designation						\$2,000	Staff Time	NWGRC, Planning and Development
ED7	Identify an unserved area as well as a broadband provider and apply for GBDI funds to extend infrastructure serve said area			,		X	\$100,000	GBDI, local match, staff time	NWGRC, Development Authority
						1			
	HOUSING								
H1, H2	Identify a specific area within the Counth a concentration of low-income senior caren home concert in order to apply for CDBG grant funding assis with needed home improvements to create said decent housing for the City's aging population and prevent the deterioration of existing housing stock.		x				\$2,000	Staff Time	City Manager, Mayor & Council
H1, H2	Submit a Request for Qualifications (RFQ) to find a qualified grant application author and administrator for the City's CDBG application for existing senior housing preservation and rehabilitation.			Х			\$1,000	Staff Time	City Manager, Mayor & Council

#### **CITY OF NELSON**

Need/ Opportunity Code:	Activity Description	2018	2019	2020	2021	2022	Cost Estimate	Funding Source	Responsible Party
H1, H2	Hire a qualified grant application author to apply for the City's CDBG application for existing senior housing stock preservation and rehabilitation.				Х		\$8,000	General Fund	City Manager, Mayor & Council
	TRANSPORTATION						•		
T1	Improve pedestrian walkability from City Hall to other areas within the City. (Phase 1) Kennesaw Avenue starting at Blue Ridge Avenue to School Street			X			\$70,000	SPLOST GDOT Grant	City Manager, Mayor & Council
T1	Connect the City center to other City areas. (Phase 2) School Street from Kennesaw Avenue to Dogwood Pass				X		\$60,000	SPLOST GDOT Grant	City Manager, Mayor & Council
T1	Connect the community center to other City areas. (Phase 3) Dogwood Pass from School Street back to Blue Ridge Avenue		V			х	\$75,000	SPLOST GDOT Grant	City Manager, Mayor & Council
T1, T2	Create a turning lane at the intersection of Kendel Avenue and Blue Ridge Avenue which will be safer in residents and allow for truck traffic to better eater the Marble Plant.						\$85,000	SPLOST & LMIG	City Manager, Mayor & Council
	NATURAL AND CULTURAL RE. URCES								
	NATURAL AND COLTURAL RE. SRCES	1	1	I	I				City Managan
NR1	Partner with a Historical/Heritage Societ, at all assist in managing and promoting the City's local hatory museum.					Х	\$1,000	Staff Time	City Manager, Mayor & Council
NR1	Create a comprehensive inventory of the contents of the Marble Museum which can be maintained and updated as items are added.				х		\$3,000	Staff Time, General Fund	City Manager, Mayor & Council
NR1	Create a project plan to organize, display, and preserve items housed in the Marble Museum.					х	\$5,000	Staff Time, General Fund	City Manager, Mayor & Council

#### **CITY OF NELSON**

Need/ Opportunity Code:	Activity Description	2018	2019	2020	2021	2022	Cost Estimate	Funding Source	Responsible Party
						•			
	COMMUNITY FACILITIES AND SERVICES								
CF1	Construct a retention wall at the North end of the city hall parking lot, with attractive and low maintenance materials.			х	<b>\</b>		\$12,000	General Fund	City Manager, Mayor & Council
CF1	Develop a feasibility study and preliminary architectural report to develop a community building/senior center.	Х		<b>\</b>	٨		0,000	SPLOST Funding	City Manager, Mayor & Council
CF2	Design and construct a community building/senior center.		1			Х	\$250,000	SPLOST Funding	City Manager, Mayor & Council
CF3	Create a large "Welcome to Nelson" gateway sign at the main corridor entrance of the City representing the City's history and heritage.		K				\$25,000	GDOT Gateway Grant	City Manager, Mayor & Council
CF4	Storm water Improvement Project (Plase 1) a skee Avenue	X					\$70,000	SPLOST & LMIG	City Manager, Mayor & Council
CF4	Storm water Improvement Project (Pk & 2) Kenny aw Ave. between School St. and Spring St.		х				\$100,000	SPLOST & LMIG	City Manager, Mayor & Council
CF1	Identify and relocate to semi-permanent location, (adjacent to City Maintenance building) the current recycling containers. Create a recycling facility that is safe, attractive and easily accessible to the public.					х	\$10,000	General Fund	City Manager
	LAND USE								

#### **CITY OF NELSON**

Need/ Opportunity Code:	Activity Description	2018	2019	2020	2021	2022	Cost Estimate	Funding Source	Responsible Party
LU1	Review and amend the City's zoning ordinances, procedures, and standards to make sure they are compliant with current State Law.			Х			\$4,000	Legal fees and staff time	City Manager & City Attorney
LU2	Partner with NWGRC to update and digitize the City's zoning map.	х					\$1,000	Staff Time	City Manager, City Attorney & NWGRC
LU2	Make zoning map, ordinances, and procedures available digitally via the City's website.			1	<u> </u>	х	2,000	Staff time	City Manager
	INTERCOVERNINATION COORDINATION								
	INTERGOVERNMENTAL COORDINATION								
IC1	Enter into an intergovernmental agreement with a Couto to carry out zoning and code enforcement for the cty.		K			х	TBD, Annual Contract	General Fund	City Manager, City Attorney, Mayor, & Council

### TOWN OF TALKING ROCK

REPORT OF ACCOMPLISHMENTS	, 2013-201	L7				
	,					
Town of Talking Rock						
			STA	TUS		
WORK PROGRAM ACTIVITY	YEAR	Complete	Underway; Projected Completion Date	Postponed	Dropped	Explanation if postponed or dropped
ECONOMIC DEVELOPMENT						
Restore railroad cars for use as tourist attractions and festival events.	2016			2021		Lack of current funding
Continue to sponsor Heritage Days Festival.	2013-2017		On-Going		<b>\</b>	cy Statement
Coordinate with the Pickens County Chamber of Commerce Tourism Committee to market and promote tourist attractions.	2013-2017		On-G			Policy Statement
HOUSING						
No activities identified.				<u> </u>		
TRANSPORTATION						
Review and revise Zoning Ordinance	20 5-2017		2020			
NATURAL AND CULTURAL RESOURCES						
Coordinate with Upper Etowah River Alliance to restore sections of Talking Rock Creek and reduce erosion at town park.	201		On-Going			Policy Statement
Create and conduct a children's environmental program emphasizing water conservation (using creek) and recycling. (activity re-written)	2013				Х	Lack of staff time

#### **REPORT OF ACCOMPLISHMENTS, 2013-2017 Town of Talking Rock STATUS Underway**; **Explanation if postponed or Projected YEAR WORK PROGRAM ACTIVITY** Complete dropped **Postponed Dropped** Completion Date Establish a citizen committee to assemble historic facts that are worthy of publication and dedicated to making the 2014-2015 2020 Town of Talking Rock a tourism destination. **COMMUNITY FACILITIES AND SERVICES** Build handicapped accessible trails in the town park (one-half length is now Lack of current funding 2015 complete) Complete streetscape plan for downtown 2016-2017 202 street, parking areas, and Festival area. Re-grade shop side parking and re-2013 2017 gravel Increase parking at Park Pavilion on the 2020 2013 railroad side to assist ingress and egress Clear debris from drains around town and 2013 re-direct water flow in same Evaluate and implement improvements to Lack of feasibility for the the Town's septic system or possibility 13-2017 Χ foreseeable future connect to Jasper sewage system Replace the wood fence at the Pavilion, 2016 inside the park INTERGOVERNMENTAL COORDINATION Review and revise Service Delivery 2013-2017 2018 Agreements, if necessary.

#### TOWN OF TALKING ROCK NEEDS AND OPPORTUNITIES

#### ECONOMIC DEVELOPMENT

- **ED1** Make Talking Rock's railroad history more visible and accessible as a tourism product.
- **ED2** Create an environment that attracts tourism commercial retail developers/investors to the historic town center
- **ED3** Improve broadband access throughout the Town

#### NATURAL AND CULTURAL RESOURCES

- **NR1** Capture the full narrative of Talking Rock's history.
- NR2 Restore Talking Rock Creek riparian buffer and stabilize the creek, ank.

#### COMMUNITY FACILITIES AND SERVICE

- **CF1** Build more trails that are accessible for all use.
- **CF2** Plan for and provide streetscape improvements for Talking Rock town center.
- **CF3** Ensure parking and other facilities are in place to host events and accommodate visitors.
- **CF4** Improve wastewater treatment, vision for businesses and the town center.

#### LAND USE

**LU1** Ensure zoning ordinance at wap are in compliance with current State law.

#### INTERGOVERNMENTAL COORDINATION

**IC1** Keep service delivery agreements current.

#### CITY OF TALKING ROCK

	ALKING ROCK								
Need/ Opportunity Code:	Activity Description	2018	2019	2020	2021	2022	Cost Estimate	Funding Source	Responsible Party
	ECONOMIC DEVELOPMENT								
ED1, ED2	Restore railroad cars for use as tourist attractions and festival events.				X		\$25,000	SPLOST	Mayor
ED7	Adopt the GBDI Broadband Ordinance			4	X		<del>\$5,000</del>	Staff time and legal fees	NWGRC, Mayor
ED7	Apply for the GBDI Broadband Ready Community  Designation				X		\$2,000	Staff Time	NWGRC, Mayor
ED7	Identify an unserved area as well as a broadband provider and apply for GBDI funds to extend infrastructure to serve said area		Y			X	\$100,000	GBDI, local match, staff time	NWGRC, Development Authority
	NATURAL AND CULTURAL RESOURCES								
NR1	Establish a citizen committee to assemble his ric facts that are worthy of public on and dedicted to making the Town of Talking Roma tourism destination.			х			\$1,000	Staff Time	Clerk and Mayor
NR2	Apply for grant funding to assist with recorning the riparian buffer along the Talking Rock Creek bank travelling through Talking Rock's town park with assistance from NWGRC environmental planners.		х				\$1,000	Staff Time	Mayor, NWGRC, GAEPD
NR2	Restore creek bank vegetative buffer along Talking Rock Creek bank travelling through Talking Rock's				Х		\$10,000	SPLOST	Mayor, NWGRC, GAEPD

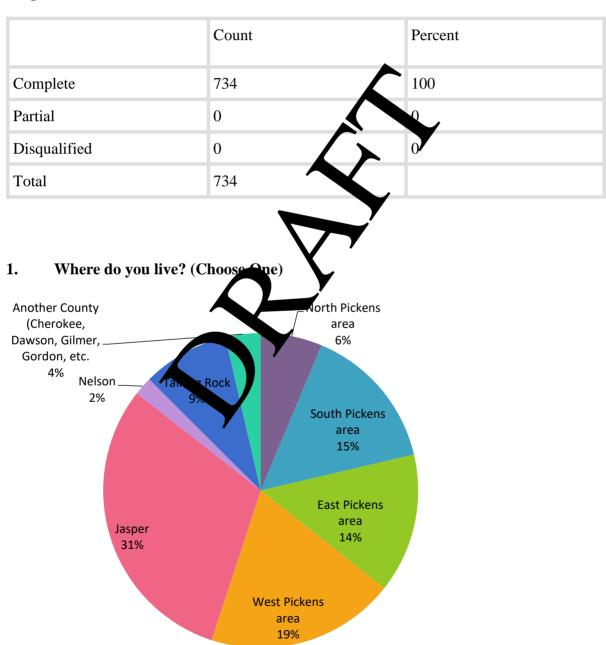
#### **COMMUNITY WORK PROGRAM, 2018-2022 CITY OF TALKING ROCK** Need/ Opportunity Responsible 2019 2020 2021 **Activity Description** 2018 2022 **Cost Estimate Funding Source** Code: Party town park with assistance from NWGRC environmental planners. **COMMUNITY FACILITIES AND SERVICES** Build handicapped accessible trails in the town park CF1 Χ **SPLOST** Mayor (one-half length is now complete) CF2, Complete streetscape plan for downtown street, Χ \$10,000 **SPLOST** Mayor ED2 parking areas, and Festival area. CF3, Increase parking at Park Pavilion on the railroad Χ \$5,000 **SPLOST** Mayor ED2 to assist ingress and egress Create a plan for a joint on-site septic system to CF4, Χ Χ Χ \$10,000 General Fund Mayor serve the town center commercial ED2 town **LAND USE** LU1, Staff Time, Clerk and Review and revise Zoning Ordinance Χ \$5,000 ED2 attorney fees Mayor **INTERGOVERNMENTAL COORDINATION** Clerk, Mayor, Review and revise Service Delivery Agreements, if IC1 Χ Staff Time \$1,000 and Council necessary.

### **APPENDIX**

### **APPENDIX A: COMMUNITY SURVEY RESULTS**

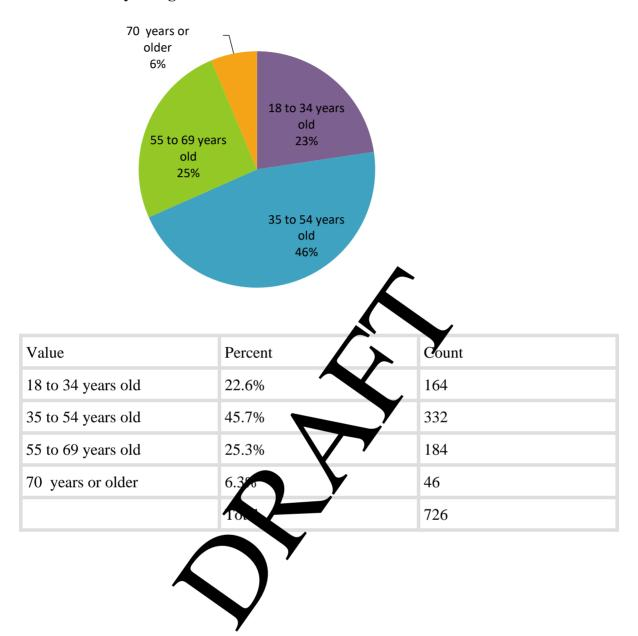
## Results for Pickens County's Comprehensive Plan survey May, 2017

#### **Response Statistics**

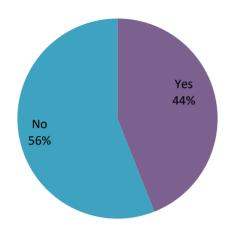


Value	Percent	Count
North Pickens area	6.3%	46
South Pickens area	15.0%	109
East Pickens area	14.3%	104
West Pickens area	19.4%	141
Jasper	30.5%	222
Nelson	1.9%	14
Talking Rock	8.9%	65
Another County (Cherokee, Dawson, Gilmer, Gordon, etc.	3.6%	26
	Total	27

#### 2. What is your age?

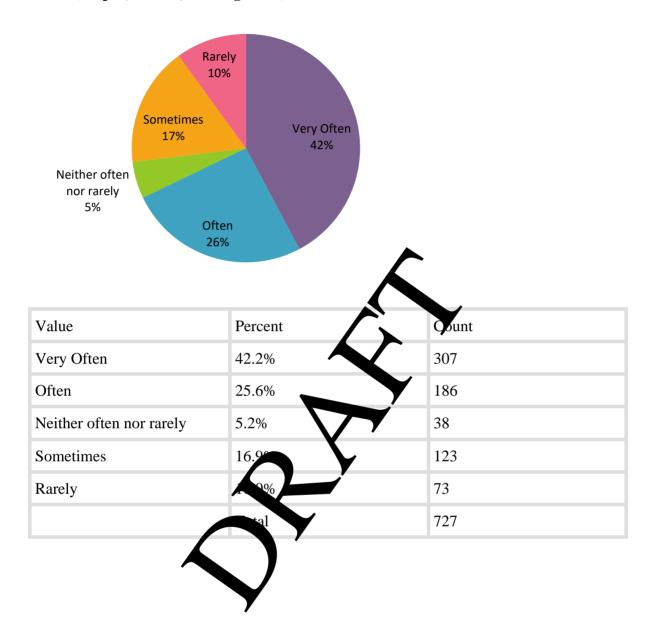


### 3. Are there children (age 17 or younger) in your household?

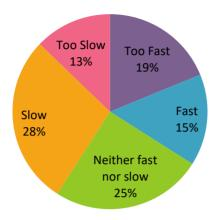


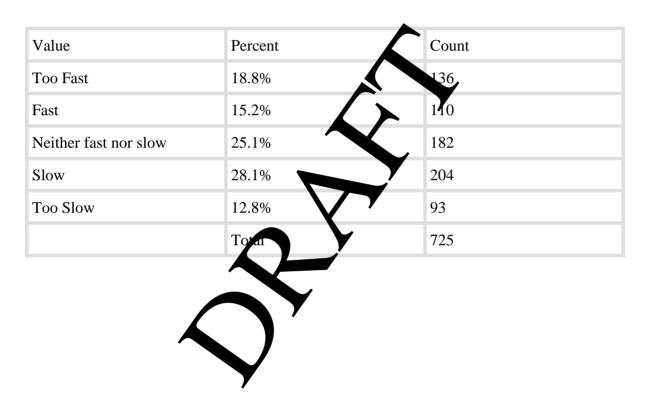
Value	Percent	Count	
Yes	44.0%	20	
No	56.0%	407	
	Total	727	
		<b>~</b> ′	
		<b>Y</b>	
		<b>Y</b>	

## 4. How often do you use a service or buy something in one of the downtowns (Jasper, Nelson, Talking Rock)?

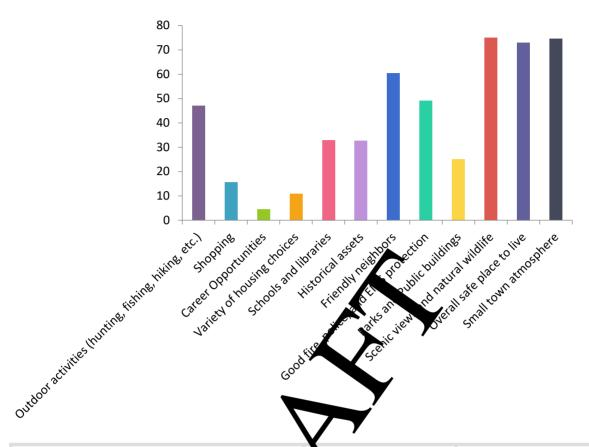


#### 5. How fast is Pickens County (including the cities in the county) growing?



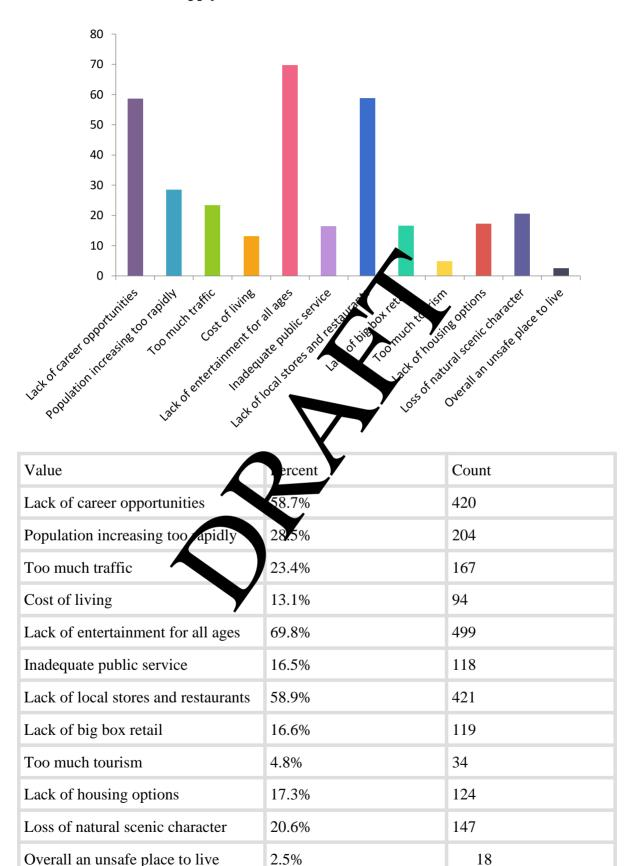


## 6. What do you like about Pickens County (including the cities in the county)? Check ALL that apply.

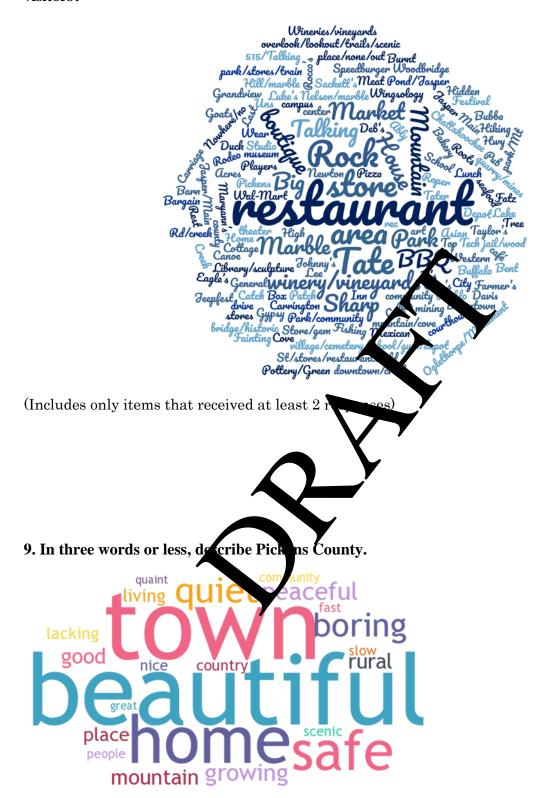


Value	Percent	Count
Outdoor activities (hunting, fishing hiding, etc.)	47.0%	339
Shopping	15.5%	112
Career Opportunities	4.4%	32
Variety of housing choices	10.8%	78
Schools and libraries	32.9%	237
Historical assets	32.7%	236
Friendly neighbors	60.3%	435
Good fire, police, and EMS protection	49.1%	354
Parks and Public buildings	25.0%	180
Scenic views and natural wildlife	75.0%	541
Overall safe place to live	73.0%	526
Small town atmosphere	74.5%	537

## 7. What do you not like about Pickens County (including the cities in the county)? Check ALL that apply.



## 8. Where in Pickens County (including the cities in the county) would you take out-of-town visitors?



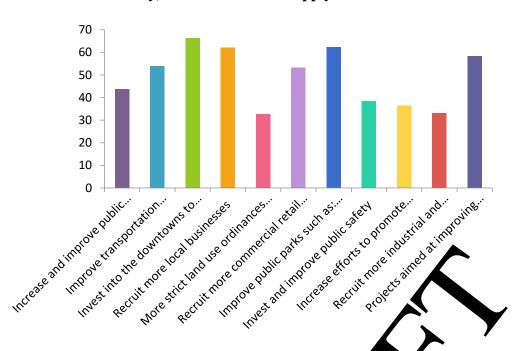
10. In three words or less, what kind of place would you like Pickens County (including the cities in the county) to be in 20 years?



11. In three words or less, what can community leaders (h.ckens County and cities in the county) do to make the community a better place:



## 12. What types of projects would you support in order to reach this goal for Pickens County (including the cities in the county)? Check ALL that apply.



Value	Percent	Count
Increase and improve public water and sewer infraster.	43.7%	309
Improve transportation infrastructure such accepads, intersections, street lighting, etc.	53.9%	381
Invest into the downtowns to preserve history andmarks, improve walkability, increase parking, etc.	66.2%	468
Recruit more local businesses	62.1%	439
More strict land use ordinances to contro future growth	32.7%	231
Recruit more commercial retail and dining businesses.	53.2%	376
Improve public parks such as: parking, trails, signs, and other amenities.	62.2%	440
Invest and improve public safety	38.5%	272
Increase efforts to promote tourism	36.5%	258
Recruit more industrial and manufacturing companies	33.2%	235
Projects aimed at improving education	58.4%	413

#### APPENDIX B: COMMUNITY DATA PROFILE

#### **Population**

The population of Pickens County and the cities within it provide an important view of the people and their characteristics. It can help identify future growth, employment opportunities, housing needs and impact on future land use.

#### **Total Population**

According to the U.S. Census Bureau, Pickens County's 2014 population was 29,997 which gave it a ranking of 57 out of 159 counties in Georgia. The populations of each city in Pickens County are listed below.

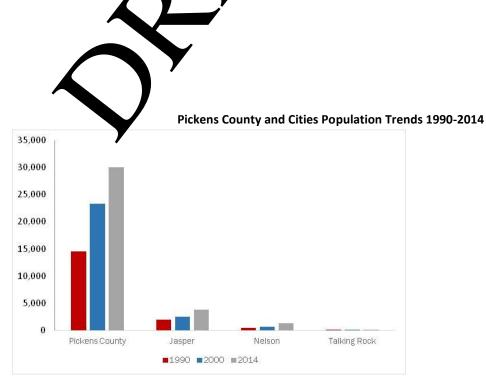
#### **Prior Growth**

Comparing the population changes of each jurisdiction from 1990 to 2014 is show below.

#### Population of Pickens County and Cities 1, 2, 2000, 2014

Area	1990	2000		2014
Pickens County	14,510		23,359	29,997
Jasper	1,991		2,548	3,744
Nelson	470		653	1,342
Talking Rock	62		65	65

Source: U.S. Census Bureau, 130 STF 1; 2000 SF 1; 2014 SF 1



Source: U.S. Census Bureau, 1990 STF 1; 2000 SF 1; 2014 SF 1

#### Population of NWGRC Counties - 1990, 2000, and 2014

Area	1990	2000	2014	
Bartow	55,911	76,019	101,736	
Catoosa	42,464	53,282	65,621	
Chattooga	22,242	25,470	24,939	
Dade	13,147	15,154	16,389	
Fannin	16,061	19,947	23,753	
Floyd	81,251	90,565	96,063	
Gilmer	13,368	23,456	28,829	
Gordon	35,072	44,104	56,047	
Haralson	21,966	25,690	28,641	
Murray	26,147	36,506	39,410	
Paulding	41,611	81,678	148,987	
Pickens	14,432	22,983	29,997	
Polk	33,815	38,127	41,133	
Walker	58,340	61,053	68,218	
Whitfield	72,462	83,525	103,5	
NWGRC	548,289	697,559	877,305	

Source: U.S. Census Bureau, 1990 STF 1; 2000 s 1; 2014 SF 1

#### Projected Groy th

Population projections were prepared by the Governor's Office of Planning and Budget.

#### Pickens County Projected Grow 2015-2050

	2015	2020	2025			20	35	2040	2045	2050
Pickens	30,218	31,781	33,262	V	4,610		,851	37,109	38,498	40,028
Georgia	10,250,112	10,895,213	11,538,707	12,17	456	12,79	5,547	12,412,400	14,043,187	14,709,321

#### NWGRC Projecte Growth 2015-2050

	2015	202	2025		2035	2040	2045	2050
Bartow	103,438	108,763	783	118,274	122,135	125,461	128,371	131,085
Catoosa	66,522		72,2	74,878	77,170	79,250	81,230	83,210
Chattooga	25,171	25,224	25,164	24,926	24,526	24,017	23,465	22,941
Dade	16,5 2	16,575	6,497	16,353	16,149	15,892	15,622	15,393
Fannin	25,9.	24,272	4,425	24,349	24,057	23,656	23,262	22,952
Floyd	96,639	3 546	00,159	101,509	102,514	103,214	103,763	104,392
Gilmer	28,925	26.	30,484	31,094	31,617	32,172	32,866	33,749
Gordon	56,865	59,52	61,912	63,966	65,650	67,045	68,235	69,290
Haralson	28,869	29,774	30,571	31,173	31,537	31,719	31,810	31,871
Murray	39,554	40,152	40,441	40,353	39,847	39,019	37,955	36,739
Paulding	153,654	170,901	189,548	209,745	231,234	253,980	278,266	304,621
Pickens	30,218	31,781	33,262	34,610	35,851	37,109	38,498	40,028
Polk	41,781	43,176	44,315	45,166	45,746	46,136	46,393	46,579
Walker	68,730	69,933	70,790	71,200	71,155	70,777	70,182	69,562
Whitfield	104,496	108,222	111,528	114,277	116,368	117,828	118,760	119,343
NWGRC	885,330	926,085	965,168	1,001,873	1,035,556	1,067,275	1,098,679	1,131,755

Source: County Residential Projections 2015 to 2050. Provided by the Office of Planning and Budget, January 2016 and the Northwest Georgia Regional Commission

#### Households

The U.S. Census defines a household as a group of persons sharing the same housing unit, whether related or not. A household may or may not constitute a family. For example, a single person living alone in an apartment is considered to be a household, but not a family. A family is a household with two or more family members.

The next table illustrates the total number of households and average household size for Georgia, Pickens County, Jasper, Nelson, and Talking Rock. Each jurisdiction gives evidence of slight growth over the decade. Average household size follows the same pattern for each area. With growing populations an increase in households, such as this, is to be expected.

**Total Number of Households and Average Household Size (Persons)** 

Year	Pickens		Jasper		Nelson		Talking Rock		Georgia	
	Number	Size	Number	Size	Number	Size	Number	Size	Number	Size
2000	8,960	2.54	942	2.24	254	2.75	19	2.37	3,281,737	2.71
2010	11,291	2.57	1,484	2.4	478	2.46	27	2.58	4,088,801	2.67

Source: U.S. Census Bureau, 2000, 2010

Study of Census data of household occupancy shows similar unit vacancy for all locations making the average vacancy for the county 17.5%.

#### **Household Occupancy and Tenure for Selected Locations**

Category	Pickens		Jasper		Nelson			Talking Rock		Georgia	
Household Occupancy											
						*					
Total Housing Units	13,692		1,644		51			34		4,088,801	
	Estimate	Percent	Estimate	Percent	Est	PEYCE	ent	Estimate	Percent	Estimate	Percent
Occupied Units	11,291	82.5	1,484	90.3		8	92.1	27	79.4	3,585,584	87.7
Vacant Units	2,401	17.5	160	9.7			7.9	7	20.6	503,217	12.3
				_							
Housing Tenure											
Occupied Units	11,291		1,484		47			27		3,585,584	
Owner Occupied	8,822	78.1	693	46.7	38		79.5	22	81.5	2,354,402	65.7
Renter Occupied	2,469	21.9	791	53.3	9	8	20.5	5	18.5	1,231,182	34.3

Source: S. Census Bureau, 2010

#### **Age Distribution**

The median age of persons living in the 15 counties is 38. Pears. Pickens is older at 42.1 years of age. 2011 Census estimates are used in the table. Pickens County ranks fourth among other counties in the NWGRC region regarding median age.

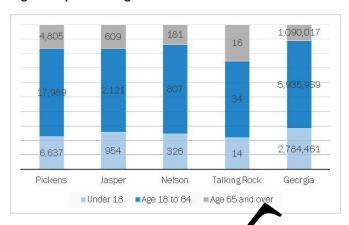
dian Age - or Selected Locations in the NWGRC

Area	Median Age (years)
Bartow	36.2
Catoosa	38.3
Chattooga	39.3
Dade	39.7
Fannin	39.0
Floyd	37.6
Gilmer	42.3
Gordon	36.0
Haralson	38.5
Murray	36.2
Paulding	33.8
Pickens	42.1
Polk	36.2
Walker	39.7
Whitfield	34.0
NWGRC	38.3
Georgia	35.3

Source: U.S. Census Bureau, 2011 Estimates

The chart below has a population grouped by three age segments and shows the percentage for each. They are age under 18, age 18 to 64 and age 65 and over. The results shown in the graph below seem to show similar age group distribution in all areas. However, age 18 to 64 appears to be the largest percentage of individuals by far in every group.

Age Group Percentage for Various Locations - 2010 Census



Source: U.S. Census Bureau,

#### Race

A breakdown of racial groups by number and percent is presented. The racial empositions of the various jurisdictions of Pickens County provide the following statistics:

Race and Ethnicity (Hispanic) Groups – Pickens County Jurisdictions and German 2010

	F	icke	ens	Jas	sper	Nels	son	Talkin	g Rock	Geor	gia
Group	Cour	nt	Percent	Count	Percent	Count	Percent	Count	Percent	Count	Percent
White	28,1	71	95.7	3,471	.1	,210	92.1	64	100	5,413,920	55.9
Black	312	2	1.1	A		59	4.5	0	0	2,910,800	30
Native American	81		0.3	9	0.2	0	0	0	0	21,279	0.2
Asian	119	)	0.4			7	0.5	0	0	311,692	3.2
Pacific Islander	7		0.0.	0		0	0.0.	0	0	5,152	0.1
Other	396	6	1.7	80	2.2	14	1.1	0	0	19,141	0.2
2 or more races	345	5	1.2	40	1.1	24	1.8	0	0	151,980	1.6
TOTAL	29,43	31	100	3, 4	100	1,314	100	64	100	9,687,653	100
Hispanic (Ethnicity)	819	)	2.8	138	3.7	15	1.1	0	0	853,689	8.8

Source: U.S. Census Bureau, 2010

The table below illustrates median age changes from 2010 to 2014 as well as how those changes affected Pickens County and the state of Georgia. The county has historically hosted an older population since the mountains are a popular location for the elderly to retire. In 2014, all races and ethnicities labeled below were close in age with a median age of 44.4 among them all.

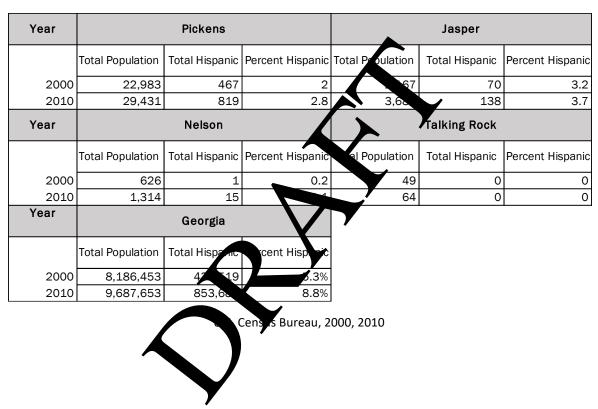
#### Median Age by Race

Location	Year	All	White	Black	Hispanic
Pickens	2010	40.8	41.5	27.6	41.8
	2014	44.4	44.5	45.3	44.6
Georgia	2010	35.3	39.2	31.7	25.3
	2014	37	39.3	32.3	25.7

Source: U.S. Census Bureau 2010, and 2014

Growth of the Hispanic population in Pickens County has remained below the state level's percentage.

Hispanic Population in Selected locations - 2000 and 2010 Census



#### **Education Attainment**

Employee pay and therefore living standard most often are related to educational attainment. A higher education level of the local population may attract companies that need more skilled workers. The following information examines Pickens County and its 14 sister counties. The municipality's data is also given. To view progress made in improving education in the planning area, there is information since 2000. The least educated group, those with less than a 9<sup>th</sup> grade education, has been on a decline. Those with a college degree or higher have also steadily improved. Unfortunately, neither group has yet reached the Georgia percentages.

#### Educational Attainment in NWGA and Pickens County-Census Estimated Data 2010 - 2014

Subject	Bartow	Catoosa	Chattooga	Dade	Fannin	Floyd	Gilmer	Gordon	Haralson	Murray	Paulding
EDUCATIONAL ATTAINMENT											
Population 25 years and over	65,807	43,846	17,655	11,055	17,877	63,085	20,331	36,097	19,008	25,689	90,989
Less than 9th grade	4,146	1,754	1,766	633	1,430	5,677	1,829	4,331	1,710	3,339	2,729
9th to 12th grade, no diploma	8,160	5,262	3,531	1,547	2,145	8,201	2,643	5,415	2,661	4,881	7,279
Highschoool Graduate (includes equivalency	24,809	13,592	6,709	3,869	6,872	20,176	6,709	12,633	7,253	9,505	32,756
Some college, no degree	1,361	10,523	2,825	2,432	3,218	13,878	4,269	7,219	3,626	4,624	20,927
Associate's degree	3,948	4,384	1,059	774	1,430	4,416	1,423	2,165	1,145	1,284	6,369
Bachelor's degree	7,128	4,384	1,059	1,327	1,609	7,159	2,236	2,887	1,718	1,284	13,648
Graduate or Professional degree	3,948	2,631	529	553	898	5,046	1,219	1,805	950	1,027	7,279
Percent highschool Graduate or higher	81.3%	83.4%	68.1%	80.3%	79.9%	77.9%	77.5%	73.7%	76.4%	68.8%	89.0%
Percent bachelor's degree or higher	17.3%	18.5%	8.5%	16.2%	17.7%	18.6%	16.9%	13.9%	13.8%	8.6%	23.3%

Subject	Pickens	Polk	Walker	Whitfield	NWGRC	NWGRC%	Georgia%
EDUCATIONAL ATTAINMENT							
Population 25 years and over	21,295	26,817	47,170	64,680	571,401	100.00%	100.00%
Less than 9th grade	13,628	2,413	3,301	9,702	58,388	10.2%	5.6%
9th to 12th grade, no diploma	2,342	4,022	6,603	10,348	75,040	13.1%	9.4%
High school Graduate (includes equivalency)	6,815	10,190	17,542	18,757	198,187	34.6%	28.6%
Some college, no degree	4,259	5,368	10,377	12,936	107,842	18.8%	21.1%
Associate's degree	1,490	1,370	30.	3,234	37,792	6.0%	7.0%
Bachelor's degree	3,194	1,877	717	821	60,048	10.3%	17.9%
Graduate or Professional degree	1,703	1,609	2,358	3, 30	35,435	6.2%	10.4%
High School Graduate or Higher	82.5%	75.2%	79 3%	68.5%	77%	77%	85%
Bachelor's degree or higher	23.7%	12.7%	4.3%	14.3%	16%	16%	28%

Source: U.S. Census Bureau, 2010-2014 American Community Survey

#### Pickens County Educational Attainment of Persons Age 25 and Older as a % of Population

Level	2000	2010	2014	Georgia 2014
Less Than 9th				
grade	11.7	7.3	6.5	5.6
High School, no				
Diploma	18.1	1.4	11	9.4
High School				
Graduate	33.1	32.6	32	28.6
College, no				
degree	18.3	19.3	19.8	21.1
College, Degree				
or higher	18.8	27.5	30.7	35.3

#### Jasper Educational Attainment of Persons Age 25 and Older as a % of Population

Level	2000	2010	2014	Georgia 2014
Less Than 9th				2014
grade	17.1	9.7	3.5	5.6
High School, no				-
Diploma	16.4	17.8	13 1	9.4
High School				
Graduate	29	33	\$6.3	26
College, no				
degree	19.2	16 6	25	21.1
College, Degree				
or higher	18.4	22.9	31.6	35.3

Nelson Educational Attainment of Pers ins . ige 2. and Older as a % of Population

	Level	2000	010	2014	Georgia 2014
	Less Tha 9th				
	grade	10.0	7.1	7.7	5.6
	High School, h				
			8	10	9.4
	High Scho				
_	Graduate	29.6	23.9	27.7	28.6
	College, no				
	agree	16.3	23.2	31	21.1
	Colleg				
	or his ner	23.3	37.7	23.6	35.3

Talking Rock Educational Attainment of Persons Age 25 and Older as a % of Population

Level	2000	2010	2014	Georgia
				2014
Less Than 9th				
grade	23.8	9.8	14	5.6
High School, no				
Diploma	28.6	19.7	8	9.4
High School				
Graduate	31	50.8	42	28.6
College, no				
degree	16.7	19.7	22	21.1
College, Degree				
or higher	0	0	14	35.3

When the Pickens County graduation rate is compared to that of the state, its graduation rate is much higher.

2014 High School Graduation Rate

Area	Rate
Pickens County	85.1%
Georgia	72.5%

Source: Georgia Department of Education 2014 4-yr Cohort Graduation Rate

To give a partial picture of what the graduates do upon leaving high school, rates for Georgia public college entrance from the county indicates the same rate as the state.

**2010 Students Entering Post-Secondary Education** 

Area	Rate
Pickens County	63%
Georgia	61%

Source: Governor's Office of Stude t Achie ment

#### **Income**

Per capita income or income per person is calculated by taking a measure of all sources of income and dividing the entire income by the total number of persons in a geographic area. Pickens County say an increase from 2000 to 2014.

Per Capita and Income for Selected Areas

AL		2014
Bartow	\$26,574	26,922
6 40050	\$22,691	\$28,446
Chattooga	\$18,350	\$23,205
Dade	\$21,162	\$26,374
anin	\$21,769	\$28,195
Flo,	\$23,707	\$32,331
Gilmer	\$20,274	\$28,469
Gordon /	\$22,336	\$27,970
Haralson	\$21,384	\$28,273
Murray	\$20,160	\$24,568
Paulding	\$24,262	\$34,152
Pickens	\$26,966	\$35,425
Polk	\$19,097	\$25,740
Walker	\$22,028	\$26,506
Whitfield	\$25,618	\$28,588
NWGRC	\$23,170	\$29,199
Georgia	\$28,541	\$34,747
United States	\$30,319	\$39,937

Source: U.S. Bureau of economic Analysis

Household income is the income of all the members of the household. Median is the middle number of a sorted list of numbers. The county amount was more than the region and the state. The most recent numbers show Pickens at \$1,105 more than Georgia.

#### Median Household income levels in the NWGRC Region

2014 ACS 5-Year Estimates are in 2014 inflation-adjusted dollars.

NWGRC estimates based on household income distribution data

Source: U.S. Census Bureau, Census 2000 SF3; 2010-2014 American Community Survey

	Median Hou	sehold Income
Area	1999	2014
Bartow	\$43,660	\$48,306
Catoosa	\$39,998	\$50,180
Chattooga	\$30,664	\$32,496
Dade	\$35,259	\$44,992
Fannin	\$30,612	\$35,441
Floyd	\$35,615	\$41,046
Gilmer	\$35,140	\$39,581
Gordon	\$38,831	\$42,414
Haralson	\$31,656	\$41,482
Murray	\$36,996	\$34,478
Paulding	\$52,151	\$61,153
Pickens	\$41,387	\$50,452
Polk	\$32,328	\$39,121
Walker	\$32,406	\$39,688
Whitfield	\$39,377	\$40,081
VGRC	\$38,560	\$42,862
Get 'a	\$42,433	\$49,347

A look at how household income is distributed by income ranges below. Centage of household income for each range is shown for each jurisdiction. Over half of the County's population (56.3%) is making \$5,000-\$75,000. The amount is lower than that of the state's (60.2%). In the top range of households (\$200,000 or nare) the county's average is much higher than the state's.

#### Household Income Dis riby on Facentage: 2015

	Less than \$10,000 to		to	\$15,000 to	\$25,000 to	\$35,000 to	
Area	\$10,00	4,999		24,999	\$34,000	\$49,999	
Pickens	.5%	1	.7%	9.4%	9.5%	15.7%	
Jasper				18.2%	8.1%	12.3%	
Nelson	2.3%	21	.6%	11.5%	5.8%	9.3%	
Talking Rock	7%	1	.5%	26.9%	0.0%	19.2%	
Georgia	12.	9	.3%	18.2%	14.2%	11.5%	

	\$50,000 to	\$75,000 to	\$100,000 to	\$150,000 to	\$200,000 or
Area	74,999	\$99,999	\$149,999	\$199,999	more
Pickens	1/%	14.5%	14.5%	5.2%	4.6%
Jasper	20.6%	7.0%	6.6%	12.3%	1.4%
Nelson	19.0%	17.9%	8.9%	2.3%	1.4%
Talking Rock	19.2%	3.8%	3.8%	7.7%	0.0%
Georgia	16.3%	10.5%	6.3%	0.5%	0.5%

Source: U.S. Census Bureau, 2010-2015 American Community survey

#### **Poverty**

Poverty thresholds are set by the Census Bureau and vary by family size and composition. Pickens County has a slightly higher percentage than that of the region and the State. The same results are seen in the 2000 census as well

#### Poverty Estimates for NWGRC - 2010

Area	Estimate of all ages in		Estim perce people ages in p	nt of oa all	Estimate of people age 0-17 in poverty		noonlo ago 0 17		Estimate of related children age 5-17 in families in poverty		Estimated percent of related children age 5-17 in families in poverty	
	2000	2010	2000	2010	2000	2010	2000	2010	2000	2010	2000	2010
Bartow	7,494	14,369	9.5	14.5	3,214	5,765	14.5	21.9	2,079	4,051	13	20.90
Catoosa	5,219	9,039	9.6	14.3	1,935	3,228	13.8	20.6	1,281	2,124	13	18.50
Chattooga	3,464	4,922	14.3	20.5	1,160	1,648	19.8	28.8	789	1,109	19.1	26.70
Dade	1,733	2,535	11.8	16.3	515	781	14.3	22.3	353	537	13	20.60
Fannin	2,843	4,262	14	18.2	923	1,252	21.8	28.2	616	905	20	27.30
Floyd	11,670	17,634	13.3	19.1	4,401	5,971	19.7	26.3	2,880	4,136	18	25.30
Gilmer	3,185	4,454	13.2	15.9	1,209	1,755	20.7	28.8	791	1,185	19.6	26.50
Gordon	5,006	10,045	11.1	18.5	1,930	3,804	16.3	26.3	1,275	2,470	15	23.50
Haralson	3,802	5,868	14.7	20.7	1,476	2,030	21.9	28.7	988	1,373	20.4	26.20
Murray	4,228	7,491	11.3	19.1	1,825	2,849	17.5	27.2	1,213	1,900	17	24.90
Paulding	5,143	12,468	5.8	8.8	2,256	5,175	8.3	12.2	1,487	3,376	8	10.80
Pickens	2,402	3,939	9.9	13.6	962	1,456	16.9	22.4	651	995	16	20.90
Polk	5,226	9,065	13.8	22.1	2,056	3,381	20.7	31.3	1,410	2,208	20	29.30
Walker	7,339	11,970	12.1	17.8	2,785	4,121	18.4	25.9	1,844	2,862	17	24.30
Whitfield	8,796	20,507	10.3	20.2	3,737	7,914	15.8	27.4	2,473	4,976	15	23.90
NWGRC	77,550	138,568	10.9	16.3	30,384	51,130	16.1	23.1	20,130	34,207	15	21.20
Georgia	1,006,329	1,698,004	12.3	18	386,095	613,581	17.5	25	252,32	406,975	16	23.00

Source: U.S. Census Bureau, Small Area Estimates Branch, Small Area Income & Putty Estimates

Including the cities, poverty statistics yields the percentages in the table below Each city shows a slightly different rate from one another compared to the county averages. Nelson has the highest root by rate of all the communities in Pickens County.

Percentage of Persons and Fundamental Low Poverty Level – 2014

Category	Pickens	Jasper	Y '	Nelson	Talking Rock
All People	14.6		7.7	22.1	6.7
All Families	8	<b>V</b> —	3.3	16.6	0
Children under 5	29.2		3	36.1	0
People 65 and over			18.4	9.6	9.1

Source: D. Census Breau, 2010-2014 American Community survey

Pickens County has one school system: Pickens County Schools. Comparing the school systems in Pickens County with other school systems in the NWGRC region is shown in the table below. Pickens County Schools rank 16<sup>th</sup> among poverty rates in the region in order from highest to lowest rate.

#### Poverty among Children Ages 5-17 Years Living in Families:

**NWGRC Area School Districts, 2011** 

District Name	Population are 5 to	Percentage of
	17 years	population 5 to 17
		in poverty
Bartow County	3,828	24.20%
Bremen City	389	30.50%
Calhoun City	912	30.60%
Cartersville City	976	26.90%
Catoosa County	2,216	18.70%
Chattooga County	920	24.20%
Chickamauga City	92	14.80%
Dade County	556	21.40%
Dalton City	2,003	29.80%
Fannin County	1,101	33.60%
Floyd County	2,383	22.90%
Gilmer County	1,770	39.30%
Gordon County	1,770	24.80%
Haralson County	1,936	25%
Murray County	1,001	25.90%
Paulding County	2,010	15.60%
Pickens County	4,919	23.70%
Polk County	1,122	30.70%
Rome City	2,37	30%
Trion City	2 09	43.2 %
Walker County	167	24.80%
Whitfield County	200	20.50%

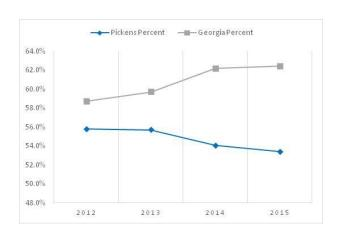
Source: U.S> Census Bureau, Small Area Incoh. and Poverty Estimates

An indicator of poverty among school children is their eligibility to receive flee or reduced price meals. Pickens County student percentages remained below state averages over the years, and have continued to decrease.

Students Elitible to eceive free or Reduced Price meals

Location	Data Type	2012		2013	2014	2015
Pickens	Percent		55.8%	55.7%	54.1%	53.4%
Georgia	Percent -		58.7%	59.7%	62.2%	62.4%

urce: Georgia Department of Education



#### **Employment**

#### **Unemployment in NWGRC Region and State**

	Year								
Location	2009	2010	2011	2012	2013				
Bartow	5.70%	8.40%	11.50%	12.40%	11.50%				
Catoosa	6.30%	9.10%	10.40%	11.40%	10.10%				
Chattooga	9.80%	12.30%	12.40%	8.90%	8.90%				
Dade	6.60%	9.00%	10.80%	11.30%	10.60%				
Fannin	8.40%	13.00%	16.70%	15.20%	15.50%				
Floyd	8.40%	11.00%	13.10%	14.30%	13.80%				
Gilmer	7.70%	10.10%	10.90%	9.90%	11.60%				
Gordon	8.00%	9.40%	10.40%	10.80%	9.80%				
Haralson	12.30%	13.00%	16.50%	14.00%	13.60%				
Murray	11.00%	11.00%	15.10%	15.10%	13.60%				
Paulding	9.20%	11.00%	11.40%	11.60%	10.90%				
Pickens	8.90%	11.20%	12.00%	11.10%	10.40%				
Polk	9.80%	13.90%	16.00%	15.40%	12.50%				
Walker	10.70%	13.40%	13.30%	12.50%	10.90%				
Whitfield	9.20%	10.50%	12.30%	12.50%	13.40%				
Georgia	8.40%	10.20%	11.90	11.90%	11.10%				

Source: U.S. Census Community Sur ey 2 39-2013

# Industry Data for Pickens County and Sities – 2014

Industry	Pickens		ner		Nelson		Talking Rock	
	Estimate	roent	Estimate	rcent	Estimate	Percent	Estimate	Percent
Civilian employed population 16 years and over	12,678	100	1, 47	100	617	100	34	100
Agriculture, forestry, fishing, hunting and mining	272	2/6	0	0	13	2.11	0	0
Construction	270	10.02	132	8.01	20	3.25	8	23.53
Manufacturing	1 50	10.65	148	8.99	45	7.29	0	0
Wholesale Trade	65	2.88	32	1.94	6	0.97	4	11.76
Retail Trade	7,	14	327	19.85	11	1.78	3	8.82
Transportation, warehousing, and utilities	736	5.81	89	5.4	47	7.62	3	8.82
Information		2.01	67	4.07	4	0.65	0	0
Finance, insurance, real estate, rental and leas.	854	4.58	93	5.56	68	11.02	0	0
Profesional, scientific, manager ent,	1 240	10.64	242	14.60	58	9.4	3	8.82
administrative, and waste mana, ant	1,349	10.64	242	14.69	56	9.4	3	0.02
Educational services, health care and sial	2,080	16.41	289	17.55	147	23.82	5	14.71
assistance	2,080	10.41	209	17.55	141	23.02	5	14.71
Arts, entertainment, recreation, acomodatio	923	7.28	160	9.71	38	6.16	0	0
Other services, except public administration	526	4.15	33	2	39	6.32	7	20.59
Public administration	528	4.16	75	4.55	21	3.4	1	2.94

Source: U.S. Census Bureau, 2010-2015 American Community Survey 5-year Estimates;

#### Percentages extrapolated by NWGRC

The table below lists the largest private employers within Pickens County as well as the surrounding area. Note that employers are listed alphabetically by area not by the number of employees.

**Largest Private Employers of Pickens County and Surrounding Area** 

Employers Within Pickens County	Employers near Pickens County	Location
Amicalola Electric Membership Corp	Engineered Floors, LLC	Gordon
Bojangles	Gold Kist Inc.	Gilmer
Ingles Markets, Inc.	Mohawk Carpet Distribution LP	Gordon
Lexington Precision Corporation	North Georgia Eye Care	Gordon
Piedmond Mountainside Hospital, Inc.	Northside Hospital	Cherokee
Royston, LLC	Publix Super Markets, Inc.	Cherokee
The Home Depot	Shaw Industries Group, Inc	Bartow
The Kroger Company	Shaw Industries Group, Inc	Gordon
United Technology Group, LLC	The Kroger Company	Cherokee
W almart	W almart	Cherokee

Source: Georgia Department of Labor 2015

#### **Commuting**

Worker Flow Patterns for NWGRQ ounties 2013

Area	Worker Inflow		Interior Flow	Wo ker Outflow	
	Employed in Area	Employed in Area/Living Outside Area	Empl 1/Living in A.	Living in Area	Living in Area/Working Outside Area
Bartow	30,108	17,686	12,4.	41,043	28,621
Catoosa	12,899	8,572	4,326	26,593	22,267
Chattooga	5,608	2750	2 858.	8,258	5,380
Dade	31,364	1,920	<b>15,</b> 4	5,174	3,930
Fannin	4,930	2,725	2,205	7,819	5,614
Floyd	32,687	16,361	16,326	31,044	14,718
Gilmer	6,489	,773	2,716	10,035	7,319
Gordon	17,251	,727	7,524	18,194	10,670
Haralson	6,172		2,399	11,027	8,628
Murray	8,772	5,448	3,324	16,966	13,642
Paulding	20.246	848	8,368	56,927	48,559
Pickens	6,753	3, 37	3,016	10,979	7,963
Polk	10,619	5,239	5,380	16,846	11,466
Walker	10,910	5,905	5,005	21,446	16,441
Whitfield	539	30,159	22,380	37,928	15,548

Source: U.S. Zensus Bureau, 2013 Inflow/Outflow Report

# APPENDIX C: REGIONALLY IMPORTANT RESOURCES MAP

