



Talbot County • Junction City • Talbotton • Woodland

# Comprehensive Plan 2015 - 2035



THIS PAGE INTENTIONALLY LEFT BLANK

CITY OF GENEVA

P O BOX 66 301 SCHOOLHOUSE ROAD GENEVA, GA 31810 706-269-3113

Mayor Thomas Whisnant

City Clerk Johnnie Owens

#### RESOLUT90N

WHEREAS, the Georgia General Assembly did enact, and subsequently amend, the Georgia Planning Act of 1989 to institute local comprehensive planning in communities throughout the state, and

WHEREAS, said Act requires local government to prepare, maintain and 0periodically update a state approved local comprehensive plan to be eligible for certain state-issued grants, loans and permits, and

WHEREAS, the City of Geneva has been notified by appropriate cognizant authority that its most recent effort to update the local comprehensive plan did adequately address the minimum standards and procedures promulgated by the Georgia Department of Community Affairs to ensure compliance with said Act.

NOW BE IT THEREFORE RESOLVED, by the Geneva City Council that the Geneva Comprehensive Plan 2014-2018 be adopted.

Duly considered and approved by the Geneva City Council in session this \_\_\_\_\_\_ day of October, 2015.

CITY OF GENEVA CITY COUNCIL

Mayor

ATTEST nui Quers V Clerk

Council Wanda Callier,

ier, Council Linda Person,

Council Grene Lamar

SEAL

# Geneva Comprehensive Plan Update

2015

# **Geneva Vision Statement**

The vision for Geneva is to serve as a bedroom community for the Columbus MSA. The Geneva City Council will achieve this goal by providing its citizens a well-balanced community consisting of quality residential, commercial, institutional and recreational development with well-maintained efficient utility infrastructure. This vision will be supported by the following planning goals:

- Maintain the desired character of the city through traditional neighborhood development, providing sufficient designated areas to accommodate expected demand for commercial and residential growth.
- Seek sufficient and desirable growth by attracting businesses that will balance employment needs with retail and service offerings to meet the needs of citizens.
- Connect all development, when feasible, by bike and pedestrian infrastructure and recreational areas readily available to everyone encouraging a healthy life-style for all citizens.
- Ensure that a fiscal balance is maintained between residential and commercial development and available public services and facilities to include utilities, recreational areas, and general governmental services needed to accommodate planned growth.
- Encourage residential development that meets the housing needs of city residents as well as providing a range of housing types and styles. Single-family development will be the corner stone of residential development.
- Ensure that development is done in a manner that serves to preserve environmentally sensitive features such as floodplains, wetlands, groundwater recharge areas, streams, view sheds, and natural topography.
- Preserve the city's historic and cultural resources that provide valuable information about the proud history of the city and a sense of place for its residents. Use the history, beauty, charm, and recreational opportunities to attract visitors.
- Partner with the County and neighboring jurisdictions to complete projects, accomplish goals and promote fiscal responsibility that benefit the city, county and region.



#### **Priority Projects**

- 1. Expand City Hall for use as Multi-Purpose Center
- 2. Paving Smaller Roads/ Improve Road Drainage
- 3. Water Tank Needs Repairs
- 4. Grand Water Recharge Ordinance

**RIVER VALLEY REGIONAL COMMISSION** 

# Geneva Goals

- Promote and maintain a stable economic environment for Geneva.
- Increase Public awareness of natural resources and conservation.
- Protect and enhance natural places in Geneva so they may exist into the future.
- Increase public awareness of historic preservation and historic resources.
- Protect and enhance Geneva's historic places so they may exist into the future.
- Maintain an efficient and reliable transportation system.
- Maintain an efficient and reliable public water system.
- Maintain an environmentally sound water and sewerage system program to protect the public safety, health and welfare.
- Arrange for essential public safety and emergency services to protect the public health, safety and welfare of Geneva residents.
- Provide for and maintain an efficient, reliable and environmentally healthy solid waste program.
- Provide essential recreational facilities that are well-maintained and accessible to all residents.
- Provide essential governmental facilities that are well-maintained and accessible to all Geneva residents.
- Promote Geneva as a healthy, attractive and efficient community.
- Maintain an open and cooperative relationship with surrounding jurisdictions and concerned entities.

# TABLE OF CONTENTS

	3
COMMUNITY INVOLVEMENT	4
Purpose Identification of Stakeholders	
Citizen Notification and Public Meetings	4
Creative Work Sessions Public Hearings	
Plan Development Time Frame	6
COMMUNITY DATA, NEEDS AND OPPORTUNITIES	7
Population	7
Community Facilities	8
Transportation	9
Housing	12
Economic Development	14
Natural Resources	19
Cultural Resources	27
Intergovernmental Coordination	28
LAND USE	
Existing Land Use	
Existing Development Patterns	
Future Land Use	34
Areas Requiring Special Attention	34
COMMUNITY NEEDS AND OPPORTUNITIES	41
Quality Community Objectives	41
COMMUNITY VISION AND POLICIES	43
Geneva Vision Statement	43
REPORT OF ACCOMPLISHMENTS	63

COMMUNITY WORK PROGRAM
------------------------

APPENDIX: ESRI Retail Market Potential Analysis	71
APPENDIX: Maps	76
APPENDIX: Creative Work Session	84
APPENDIX: Public Hearings and Public Meetings	91
APPENDIX: Leadership Team and Stakeholders	106

#### **Organization of the Comprehensive Plan Update**

The State of Georgia updated the Minimum Standards and Procedures for Local Comprehensive Planning in 2013 (O.C.G.A. 110-12-1). These updates included a list of required elements and optional elements each community was encouraged to use to supplement their comprehensive planning efforts.

Elements required by the state for each community include:

- Community Involvement--An initial and final public hearing;
- Community Goals—A review of the community's vision and goals;
- Needs and Opportunities--A list of potential community needs and opportunities;
- Land Use—An analysis of the community's existing development patterns; and
- Community Work Program--the community's action plan for the next five years.

While not included in the Comprehensive Plan Update document, renegotiation of the community's Service Delivery Strategy is also required as part of the process.

Other elements encouraged by the state to supplement the community's comprehensive planning efforts include:

- Economic Development—Encouraged for communities seeking to improve economic opportunities for their citizens (Only required for communities included in Georgia Job Tax Credit Tier 1);
- Capital Improvements—Only required for governments that charge impact fees;
- Transportation—Recommended for communities with automobile congestion problems, parking problems, or that are interested in adding alternative transportation facilities (Only required for governments that have a portion of their jurisdiction included in a Metropolitan Planning Organization); and
- Housing—Encouraged for communities with concentrations of substandard housing or a jobs-housing imbalance (Only required for HUD CDBG Entitlement Communities).

The Geneva Comprehensive Plan Update consists of the following elements: Community Vision and Goals, Community Needs and Opportunities, Community Land Use, Community Economic Development and Community Work Program. The Comprehensive Plan is intended to be a policy guide relating to land use, community infrastructure, housing and economic development activities. This document should generate local pride and enthusiasm, engage interest in the implementation of the comprehensive plan, and become a handbook to guide daily decision making for the local government officials and community leaders.

# **Community Involvement**

#### Purpose

The comprehensive planning process, at its inception and culmination, is a vision for the future. The ultimate aim of the process is to develop a strong community. In order to achieve that objective, a meaningful comprehensive planning process must solicit and integrate the input of community citizens, government officials, and staff. The result will be a well-balanced comprehensive plan addressing the issues of today, the opportunities of tomorrow, and outlining the steps necessary to bring about positive change over the next twenty (20) years. The intent of the Geneva Comprehensive Plan Update process is to encourage as much public participation, open dialogue and communication as possible; seeking to build consensus among Geneva residents that will result in better government decisions and greater community agreement with those decisions.

#### **Identification of Stakeholders**

The Geneva City Council appointed a leadership team at the beginning of the process. This group consisted of a combination of elected officials and local citizens. The leadership team developed a list of stakeholders from whom to solicit input regarding the comprehensive plan update (See Appendix for Leadership Team and Stakeholder Lists).

Public Group Work Sessions held for all communities.

#### Citizen Notification and Public Meetings

Numerous public meetings were held to gain input into all elements of the Comprehensive Plan Update. Various media were used to get citizens involved in the planning process. Public notices were placed at local gathering places. Advertisements were run in the newspaper. The leadership team, civic leaders, stakeholders and local residents were also contacted by email and by phone to assist with citizen involvement opportunities (See Appendix for Documentation).



Leadership Team members from all communities updated Land Use Maps.

#### **Creative Work Sessions**

Three Creative Work Sessions were held to involve youth in the comprehensive planning process. The primary goals of these sessions were to encourage youth to see, comprehend and think.

- 1. To encourage youth to recognize what they see around themselves every day.
- 2. Comprehend how those buildings and places developed.
- 3. To encourage youth to make connections between things that might not ordinarily seem related.

These sessions were held in conjunction with a Government class at Central High School in Talbot County. Students from each jurisdiction in the county used maps, photographs and narratives to identify relationships between physical assets, physical liabilities, places that are important to the community and infrastructure needs. For their final task, students were asked to design what they wanted their community to look like in twenty years (See Appendix for Documentation).



Students in the Government Class .



Students represented all communities.

#### **Public Hearings**

The State of Georgia Minimum Standards and Procedures for Local Comprehensive Planning in 2013 (O.C.G.A. 110-12-1) require that two (2) public hearings be held in association with the development of a community's Comprehensive Plan Update. The initial public hearing was held February 2, 2015 to inform the public that the planning process was underway, to go over the plan's timeline, and inform the public on how they can help the planning process. Attendees were also given an opportunity to comment on Geneva's potential Needs and Opportunities (See Appendix for Documentation).

A final public hearing was held August 6, 2015 at the Talbot County Board of Commissioners Office. The purpose of the meeting was to allow citizens to review and comment on the Comprehensive Plan Update. All draft documents and maps were available for review. Staff was positioned at various stations to take comments. Displays, comment cards, handouts, and other information materials were distributed. All comments were collected at the conclusion of the meeting and were summarized and addressed in a timely manner. A deadline of August 20, 2015 was given for formal written comments.

		Plar	n Develo	opment	Time Fi	rame			
Plan Element	Dec 2014	Jan 2015	Feb 2015	Mar 2015	Apr 2015	May 2015	Jun 2015	Jul 2015	Aug 2015
Plan Process Meeting									
Initial Public Hearing									
Needs and Opportunities									
Community Goals									
Land Use									
Economic Development									
Transportation									
Housing									
Community Work Program									
Service Deliver Strategy									
Final Public Hearing									
RC Review									
DCA Review									

# **Community Data, Needs and Opportunities**

The Comprehensive Plan is intended to be a policy guide relating to land use, community infrastructure, housing and economic development activities. An analysis of data is included in this document to assist with plan development. This section includes information regarding population, community facilities, transportation, housing, economic development, natural and cultural resources and intergovernmental coordination. All planning documents included in the comprehensive plan were considered in the evaluation of the community policies and activities.

#### **Population**

While Talbot County and Geneva's population have decreased in the past 25 years, the projected population for Geneva over the next twenty plus years is expected to grow marginally. The current trends of industrial development in northeast Muscogee County and continued utilization of Fort Benning should result in stabilization of the population or a slight increase. It is believed that as the State of Georgia's Metropolitan areas continue to grow many residents will choose to relocate to smaller communities to experience a better quality of life and escape the

Community	1990	2000	2010	2014	Percent Change Since 2010
Geneva	182	107	105	100	4.7% decrease
<b>Junction City</b>	182	180	177	167	5.6% decrease
Talbotton	1,046	1,033	970	893	7.9% decrease
Woodland	552	358	408	372	8.8% decrease
Talbot County	6,524	6,498	6,865	6,369	7.2% decrease
State of Geor- gia	6,478,216	8,186,453	9,687,653	10,097,343	4.2% increase

#### Table 1: Talbot County and Cities Population: 1990-2010

Sources: U.S. Census Bureau, 1990, 2000, 2010, American Factfinder, River Valley RC Staff

Population Projections: 1990-2030							
Community	1990	2000	2010	2015	2020	2030	
Geneva	182	107	105	116	120	124	
Junction City	182	180	177	195	203	211	
Talbotton	1,046	1,033	970	942	929	917	
Woodland	552	358	408	391	381	372	
Talbot County	6,524	6,498	6,865	6,724	6,642	6,561	
State of Georgia	6,478,216	8,186,453	9,687,653	10,097,343	11,326,787	13,154,530	

#### Table 2: Talbot County Total Population Projections 1990-2030

Sources: U.S. Census Bureau, 1990, 2000, 2010, American Factfinder, ESRI Business Analyst, River Valley RC Staff

#### **Community Facilities**

Community Facilities are the most direct connection between the citizens, the elected government, and the public servants. Often times, the loss or lack of service is the only time the public acknowledges the infrastructure exists.

Another aspect of community facilities is that new visitors often judge a community by the appearance or availability of services. An efficient system is both economical for existing residents and an incentive to attract new residents. If the public facilities are well-maintained and attractive, potential residents are encouraged to become part of the community and participate in the growth of the area.

Taxpayers also wish to have revenue utilized in the best possible way. They demand that the money is well spent and that they receive the services they demand. The following sections are descriptions of Geneva's community facilities.

Geneva owns the following buildings: City Hall, the water tower and associated well buildings, and the fire department.

The number one priority for the Geneva City Council is to renovate the City Hall for use as a community center.

Regarding critical facilities, Geneva operates one water system. Geneva's water system has two wells and has capacity for current and future demand.

#### Identified Needs and Opportunities

#### Needs:

- Uneven levels of development need of redevelopment (Downtown/ Surrounding Neighborhoods).
- Growth limited due to infrastructure in Geneva (water).
- Diversify job base.

#### **Opportunities:**

- Adequate water facilities in Geneva for commercial, industrial and residential growth.
- Increase of local job opportunities which will require less access to transportation.
- Work with educational institutions on job training and adult education programs.
- Continued development of local education system.

#### Transportation

Geneva is bisected by the Norfolk Southern Railroad. The rail line divides the city into northsouth sections. Just north of the rail line and running parallel to it is GA Hwy 96, the Falline Freeway. GA Hwy 96 is a major route from Columbus to Macon and points east.

The existing street network in Geneva is capable of handling current and future traffic volumes. While there are a total of 491.7 miles of roads in Talbot County, approximately, 26 miles of these roads are considered city streets and 134 are state routes. Some of these are located in Geneva. There are currently no local road standards or regulations regarding road development.

A public airport is located 22 miles away in Butler, Georgia. This facility offers a 5,002 ft. asphalt runway with lights, a second 2,400 ft. turf runway with no lights, no aircraft tie down, and no hanger. The nearest commercial air service is at Columbus Metropolitan Airport which is served by Delta. There are several grass air strips in the county. These are all privately owned and are used primarily for agricultural purposes.

Talbot County operates a rural public transportation program which serves the entire county. Residents of Talbot County and each municipality make appointments to use this service. The county operates four vans, which are all handicap equipped.

#### Identified Needs and Opportunities

#### Needs:

• Maintaining existing paved city roads and dirt roads.

#### **Opportunities:**

• Promote the Talbot Transit System.

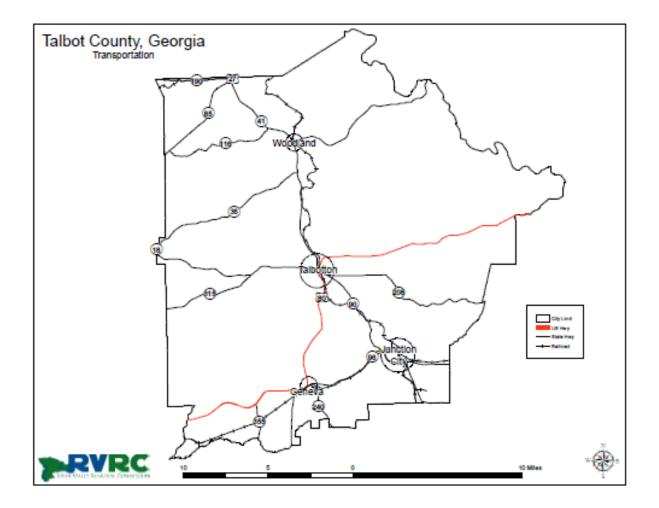


Table 7: Talbot C	County Road Data
ROADS BY FUNCTION	LINEAR MILES
Unpaved	173.1
Interstate	0
State Route	133.9
County Road	331.3
City Street	26.4
Total Mileage	491.70

Source: Georgia County Guide 2015

Table 6: Freight Railroad Systems Operating in Talbot County							
Freight railroads	Rank	Length	Location	Operating			
CSX Transporta- tion	Class 1	33.62 miles	Junction City Talbotton Woodland	CSXT			
Norfolk Southern	Class 1	21.30 miles	Geneva Junction City	Norfolk Southern Company			

Source: Georgia State Rail Plan 2015



Nancy Hanks Train in Talbot County (Courtesy of the Vanishing Georgia Collection, Georgia State Archives)

#### Housing

Housing data was taken from several different sources, and it is important to recognize discrepancies in the data used. For the county, the most recent and best information came from the 2013 American Community Survey data. However, that level of data on housing was not available for the cities and ESRI Business Analyst estimates were used to access numbers in the cities.

The housing stock in Geneva consists of a mixture of traditional single family stick-built homes, as well as manufactured and mobile home units. There are no high density multi-family units like apartments in Geneva. While the county as a whole is growing in housing numbers, Geneva has lost housing units. The number of rental units has remained steady over the past five years and the number of owner-occupied structures has grown. The vacancy rates have been climbing slightly, and with only marginal population growth, it will be reasonable to expect more vacancy in the future.

Manufactured or mobile home units continue to be an important source of affordable housing for many residents in Geneva. In Talbot County, as a whole, housing costs have been relatively low when compared to the region and the state. Talbot County's median housing value in 2013 was \$76,500, as compared to the State's median 2013 value of \$109,896. This 2013 housing value is up from \$51,300 in 2000. From a cost burden standpoint, Talbot County has a significant percentage of its population, both homeowners and renters, who pay more than 30% of their income on housing. In Talbot County, 42% of home owners are cost burdened and 40% of renters are cost burdened. This is also a statewide issue with 34.9% of owners and 53.4% of renters cost burdened in Georgia.

#### **Identified Needs and Opportunities**

<u>Needs:</u>

- Availability of affordable, quality housing.
- Increase of mobile home units in the last twenty (20) years.
- Presence of dilapidated and abandoned structures; aesthetically challenged real estate.

#### **Opportunities:**

- Continued construction of additional, affordable, and adequate housing.
- Diversify housing mix from predominantly single-family, site built and manufactured housing units to quality multi-family and single-family attached (town house, condomini-ums).
- Increase home ownership opportunities.
- Accessory units like garage apartments or mother-in-law units are allowed under existing regulations.

Table 6. Table county and Manicipanty Characteristics										
	Occupancy Characteristics: 2010-2014									
Jurisdiction		Talbot County		Geneva		Junction City		Talbotton		dland
Year	2010	2013	2010	2014	2010	2014	2010	2014	2010	2014
Housing Units Vacant	662	687	13	16	20	23	75	82	42	53
Housing Units Owner Occupied	2,135	2,036	37	43	55	60	231	270	115	124
Housing Units Renter Occupied	547	646	11	10	11	14	153	113	53	36
Total	3,344	3,369	61	69	86	97	459	465	210	213

**Table 8: Talbot County and Municipality Characteristics** 

Source: U.S. Bureau of the Census – 2009-2013 American Community Survey, ESRI Business Analyst, River Valley Regional Commission staff

	Geneva: Types of Housing Units: 1990-2014							
Category	1990 2000 2010 2014							
TOTAL Housing Units	77	61	45	37				
Single Units (detached)	54	37	23	15				
Single Units (attached)	0	2	1	1				
Double Units	0	0	0	0				
3 to 9 Units	0	0	0	0				
10 to 19 Units	0	0	0	0				
20 to 49 Units	0	0	0	0				
50 or more Units	0	0	0	0				
Mobile Home or Trailer	23	22	24	24				
All Other	0	0	0	0				

#### Table 9: Geneva Recorded and Projected Number Housing Units: 1990-2014

Source: U.S. Bureau of the Census, River Valley RC Staff 2009

#### **Economic Development**

The economic development data used for this section was only available for the county as a whole and not available for the individual cities.

Talbot County has a median household income of \$29,689 with 2,805 households and a population of 5,434 over the age of 18 (ESRI Business Analyst, 2015).

Talbot County had a 2014 unemployment rate of 7.9% according to Georgia Department of Labor statistics. This is slightly better than the 8.4% unemployment rate for surrounding counties, but worse than the state and national rates of 7.2% and 6.2% respectively. There are a total of 2,834 people in the labor force in Talbot County. Most work in the service sector (43.1%), followed by the government sector (21.2%), retail trade (7.8%), manufacturing (7.8%) and mining (7.6%) (ESRI Business Analyst, 2015).

What is particularly unique about Talbot County is how many people travel out of the county daily to work. According to ESRI Business Analyst, the daily net out-migration from the county is 1,522 people. Only 16.6% of the labor force in Talbot County actually work in Talbot County. The vast majority, 81.1%, work outside the county. The remaining 2.3% work outside the state. This statistic has profound planning implications indicating that transportation to employment centers is critical and that more effort needs to be put forth to attract employers to the county.

The Comprehensive Economic Development Strategy (CEDS) for the River Valley region notes three projects for Talbot County to attract employment. These include a Technology and Work-force Development Center, a series of Infrastructure improvements to the existing Industrial Park, and the Development of the Fall Line Industrial Park, including site work and infrastructure improvements.

According to the Georgia Department of Labor, the top 10 employers in Talbot County are Cedar Cove, Inc; Clifford Lee and Associates; ESP, Inc; Harold Hugh Oliver; Junction City Mining, LLC; Junction City Quarry; RCI Services, LLC; RL Bishop and Associates, Inc; Talbot State Bank; The Peoples Bank of Talbotton.

Workers Age 16+ by place of work	2009-2013 ACS Estimate	Percent
Total	2,346	100%
Worked in State and County of Residence	389	16.6%
Worked in State and Outside County of Residence	1,902	81.1%
Worked Outside State of Residence	55	2.3%

#### **Table 10: Talbot County Workers**

Source: ESRI Business Analyst 2015

SIC Codes	Percentage of Workforce
Agriculture and Mining	7.6%
Construction	3.0%
Manufacturing	7.8%
Transportation	2.9%
Communication	0.0%
Utility	1.6%
Wholesale Trade	2.5%
Retail Trade	7.8%
Finance, Insurance, Real Estate	2.2%
Services	43.1%
Government	21.2%

Table 11: Workers by Employment Type

Source: ESRI Business Analyst 2015

Table 12:	Unemploymen	t
-----------	-------------	---

Time Period	Labor Force	Employed	Unemployed	Unemployment Rate
March, 2015	2,835	2,612	223	7.9%
February, 2015	2,828	2,604	224	7.9%
January, 2015	2,860	2,615	245	8.6%
December, 2014	2,817	2,622	195	6.9%
November, 2014	2,825	2,629	196	6.9%
October, 2014	2,835	2,628	207	7.3%
September, 2014	2,831	2,618	213	7.5%
August, 2014	2,831	2,602	229	8.1%
July, 2014	2,867	2,614	253	8.8%
June, 2014	2,851	2,612	239	8.4%
May, 2014	2,835	2,608	227	8.0%
April, 2014	2,804	2,597	207	7.4%
March, 2014	2,832	2,612	220	7.8%

Source: Georgia Department of Labor

#### **Retail Market Potential Analysis**

The ESRI Retail Market Potential Analysis for Talbot County depicts various consumption patterns and buying trends of the population. Spending categories in this report include the purchase of apparel, automobiles, groceries, beverages, etc. Every categorical expenditure is ranked by a Market Potential Index (MPI) number which portrays the "relative likelihood of adults in the specified trade area to exhibit certain consumer behavior or purchasing pattern compared to the U.S." (ESRI Business Analyst Retail Market Potential, 2015). In this report, an MPI of 100 is considered the U.S. average. An index ranking below 100 indicates that Talbot County residents spend on average less on those items than other U.S. residents. An index ranking above 100 indicates the opposite. That is, Talbot County residents spend more on those items. With an MPI of 124, Talbot County residents spent more on regular cola in the last six months than the average U.S. resident. With an MPI of 130, Talbot County residents spent more on cigarettes at a convenience store in the last 30 days than the average U.S. resident. With an MPI of 59, fewer Talbot County residents spent money on home mortgages. With an MPI of 66, fewer Talbot County residents have a retirement savings plan than the average U.S. resident. (For the full ESRI Retail Market Potential Analysis for Talbot County, see the Appendix)

#### Job Tax Credit Programs

Talbot County is a Tier 1 County in regards to the Job Tax Credit Program as determined by the Georgia Department of Community Affairs (See Appendix for Maps). The Job Tax Credit Program (O.C.G.A. § 48-7-40.1) provides additional benefits to specified census tracts or additionally designated areas which are considered to be less developed or have a higher rate of poverty.

The military zone designation was added in the 2004 Legislative Session through the passage of House Bill 984. This amendment provides for census tracts which are located adjacent to a military base and have pervasive poverty of at least a 15 percent poverty rate, as reflected in the most recent decennial census, to receive the highest benefit level allowed under the Job Tax Credit Program. It also provides for the credit to be available to any business of any nature, as long as all other program requirements are met. An amendment was made in the 2008 Legislative Session to provide for the job creation threshold to be reduced from 5 jobs to 2 jobs (www.dca.ga.gov/economic/DevelopmentTools/programs/militaryZones.asp). Two of Talbot's three census tracts were designated as Military Zones in 2012. These census tracts include the City of Geneva and the City of Junction City. This designation makes businesses in these geographic areas beneficiaries of the extended Job Tax Credit Program (See Appendix for Maps).

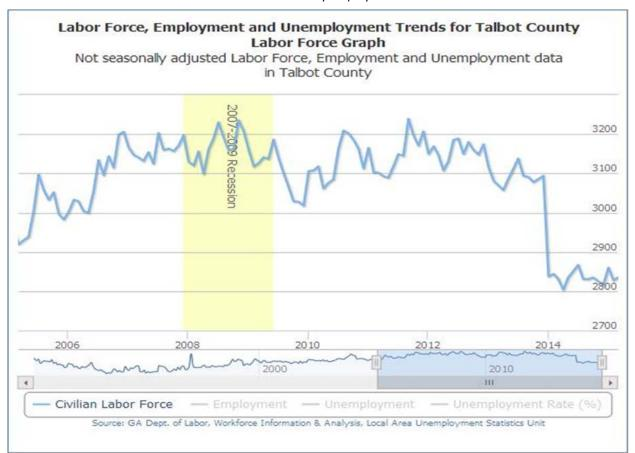
#### **Identified Needs and Opportunities**

#### Needs:

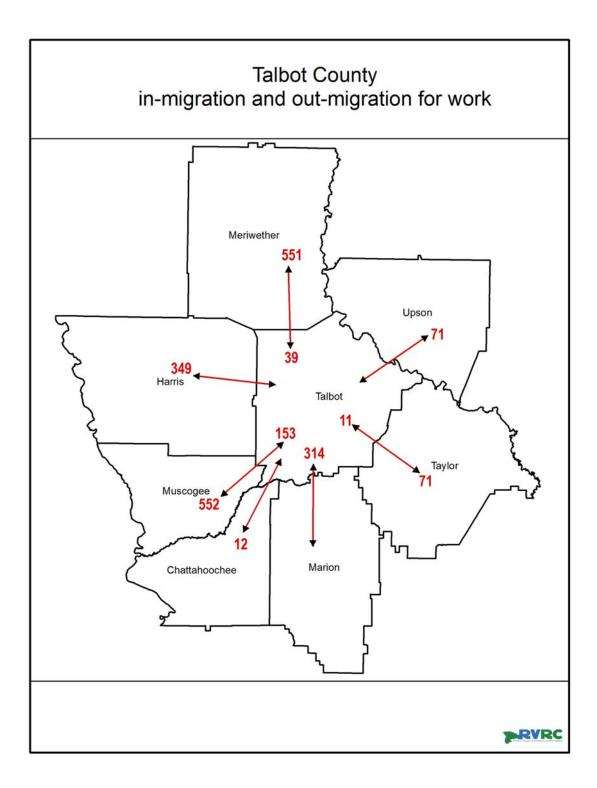
- Uneven levels of development need of redevelopment (Downtown/ Surrounding Neighborhoods).
- Growth limited due to infrastructure in Geneva (water).
- Diversify job base.

#### **Opportunities:**

- Adequate water facilities in Geneva for commercial, industrial and residential growth.
- Increase of local job opportunities which will require less access to transportation.
- Work with educational institutions' on job training and adult education programs.
- Continued development of local education system.



#### Table 13: Talbot County Employment Trends



#### **Natural Resources**

Geneva should expand appropriate infrastructures to meet development needs and minimize the effects on sensitive areas. The Natural and Cultural Resources of Geneva are fundamental components in the development of the city and should be included in the planning process. Geneva should develop educational programs to promote conservation and protection of important resources for all segments of society. Geneva, Talbot County and the other municipalities should also strengthen and improve existing regulations regarding development in sensitive areas.

#### Water Resources Planning

Talbot County realizes the importance of their location in the Upper Flint River Watershed and understands the significant role current and future development plays in water quality. Talbot County participated in the regional water planning efforts of the Upper Flint River Water Planning Council as mandated by state law in 2008 "to manage water resources in a sustainable manner to support the state's economy, to protect public health and natural systems, and to enhance the quality of life for all citizens." (*Upper Flint Regional Water Plan*, September 2011) Talbot County continues to support the regional water planning process by maintaining an active presence on the regional water council and by making water policy issues a priority in government decisions.

#### Water Supply Watersheds

Geneva is located in the Upatoi Creek Watershed. This watershed drains into the Chattahoochee River. This watershed provides habitat for an abundance of flora and fauna as well as areas critical for recharging the Cretaceous-Tertiary Aquifer (See Appendix for Maps).

#### Groundwater Recharge Areas

Geneva is located in a very important groundwater recharge area. It is located over the Cretaceous-Tertiary Aquifer system. The Cretaceous-Tertiary aquifer system, which includes the Providence and Clayton aquifer systems, is an interconnected group of sub-systems that developed in the Late Cretaceous sands of the Coastal Plain Province. (Donahue, <u>Groundwater</u> <u>Quality in Georgia for 2002</u>). Geneva is considered to be a medium pollution susceptibility area (See Appendix for Maps).

Geneva, Junction City, Talbotton and Talbot County should partner with one another to adopt and implement the environmental planning criteria developed by the Georgia Department of Natural Resources for the protection of groundwater recharge areas.

#### Wetlands

The National Wetlands Inventory conducted by U.S. Fish and Wildlife Services discovered wetlands in Geneva. However, none of the wetlands identified are considered to be significant. As a result, special protection measures for these wetlands are not needed at this time.

Geneva realizes the importance of wetlands and the many benefits their protection provides. This includes flood protection, water quality improvement, and recreation. The Georgia Environmental Protection Division has not required Geneva or any of the other municipalities within the county to adopt the Wetlands Protection Ordinance, and they have not done so (See Appendix for Maps).



Sarracenia rubra: endangered flora in



Shoal Spider Lilies along the banks of the Upper Flint River

#### **Flood Plains**

Flood plains are primarily found in the central section of Talbot County and along the Flint River. Any development should be closely monitored in areas that are subject to flooding. Geneva has been mapped for flood prone areas under the Federal Emergency Management Agency program. FEMA did not identify any flood prone areas in Geneva, therefore, the city does not participate in the National Flood Insurance Program (See Appendix for Maps).

#### Soil Types

Talbot County's geology is unique in that it lies along the Fall Line, a transition zone between the Piedmont Crystalline Rock and the Coastal Plain Sedimentation Rocks. As a result, soil classifications found in the northern part of the county are completely different in permeability and usage than those found in the southern part of the county.

The primary soil classifications for Geneva are Lakeland, Norfolk and Vaucluse. The Lakeland series consists of very deep, excessively drained, rapidly permeable soils that formed in sandy marine sediments. The Vaucluse series consists of very deep, well drained soils with a moderately slow permeability. The Norfolk soil series consists of very deep, well drained soils with moderate permeability (See Appendix for Maps).

#### **Mineral Resources**

Talbot County's location on the Fall Line also indicates a wide variety of rocks and minerals. Talbot County straddles two of Georgia's five physiographic provinces: the Piedmont Plateau and the Atlantic Coastal Plain. The Piedmont Plateau is composed of metamorphic and igneous crystalline rocks while the Atlantic Coastal Plain is underlain by sedimentary rocks including limestone, clays of various kinds, sand and gravel. Geneva is located in the Coastal Plain (See Appendix for Maps).



**Junction City Mining** 

#### **Slopes**

Characteristics of Geneva's topography are broad valleys. Slopes within the city limits are generally less than 15%. Erosion and sedimentation control measures should be implemented on slopes that are suitable for development in order to minimize adverse impacts (See Appendix for Maps).

#### **Protected River Corridors**

The Flint River has been designated as a protected river corridor under the River Corridor Protection Act (O.C.G.A. 12-2-8). This river flows along the eastern boundary of the county. Land along the Flint River performs a variety of critical functions related to water resources, which include controlling floods, trapping sediments, filtering out toxins and excess nutrients, and supporting rich assortments of wildlife and plant species. Uncontrolled development along the Flint River Corridor could lead to contamination of the water, thus having an adverse impact on the fishing, recreation, and drinking quality of the water.



Flint River

#### Prime Agricultural and Forest Land

There is no prime agricultural land in Geneva. However, farmland needs to be protected from encroachments. Although the farming sector is small, it does add to the local economy as well as the scenic quality of the city and the county.

The forested areas of Talbot County and Geneva are both aesthetically and ecologically valuable in the provision of natural beauty, wildlife habitat, and the maintenance of water quality. The forestland provides a haven for wildlife. The hunting and fishing industries are increasingly important in the economic sector. Geneva should require that forestry activities be consistent with best management practices established by the Georgia Forestry Commission in order to ensure the scenic and environmental value of this large land area.

	Number of Farms	Total Acreage	Acres of Harvested Cropland	Percent Crops Harvested	Forestland Total Acreage	Acres of Harvested Timber
Talbot County	90	33,885	2,040	0	212,100	34,300
River Valley Region	4,588	1,002,225	420,520	-	2,360,200	509,800
Georgia	42,257	9,620,836	3,609,788	-	24,164,200	4,731,300

#### Table 13: Talbot County Agricultural Trends

Source: Georgia County Guide (data is from 2012)

#### Plant and Animal Habitats

The Georgia Department of Natural Resources tracks endangered flora and fauna. This information is available only on a county level.



Asclepias rubra: endangered flora in Talbot County.



Red Cockaded Woodpecker: Endangered species with habitat in Talbot County

#### **Comprehensive Plan**

Talbot County has many areas that support rare or endangered plants and animals. According to the Georgia Department of Natural Resources, there are several known endangered or threatened plant and animal species in Talbot County. State and federally designated endangered plant and animal species are listed in the following tables.

Plant Occurrences		
Scientific Name	Common Name	
Asclepias rubra	Red Milkweed	
Chamaecyparis thyoides	Atlantic White-cedar	
Croomia pauciflora	Croomia	
Helenium brevifolium	Bog Sneezeweed	
Hymenocallis coronaria	Shoals Spiderlily	
Listera australis	Southern Twayblade	
Magnolia pyramidata	Pyramid Magnolia	
Myriophyllum laxum	Lax Water-milfoil	
Nestronia umbellula	Indian Olive	
Panax quinquefolius	American Ginseng	
Pityopsis pinifolia	Sandhill Golden-aster	
Sarracenia rubra	Sweet Pitcherplant	
Silene polypetala	Fringed Campion	
Smilax leptanthera	Catbrier	
Stylisma pickeringii var. pickeringii	Pickering's Morning-glory	
Tradescantia roseolens	Rosy Spiderwort	
Triadenum tubulosum	Broadleaf Marsh St. Johnswort	
Trillium reliquum	Relict Trillium	

#### Table15: Talbot County Endangered Species

Source: NatureServe Explorer



Panax quinquefolius: endangered flora in Talbot County



Magnolia pyramidata: endangered flora in Talbot County.

#### **Comprehensive Plan**

Animal Occurrences				
Scientific Name	Common Name			
Crotalus adamanteus	Eastern Diamond-backed Rattlesnake	reptile		
Cyprinella callitaenia	Bluestripe Shiner	fish		
Desmognathus aeneus	Seepage Salamander	amphibian		
Elimia boykiniana	Flaxen Elimia	mollusk		
Elimia curvicostata	Graphite Elimia	mollusk		
Elliptio arctata	Delicate Spike	mollusk		
Elliptoideus sloatianus	Purple Bankclimber	mollusk		
Etheostoma parvipinne	Goldstripe Darter	fish		
Eumeces anthracinus pluvialis	Southern Coal Skink	reptile		
Eurycea chamberlaini	Chamberlain's Dwarf Salamander	amphibian		
Gopherus polyphemus	Gopher Tortoise	reptile		
Graptemys barbouri	Barbour's Map Turtle	reptile		
Haliaeetus leucocephalus	Bald Eagle	bird		
Heterodon simus	Southern Hognose Snake	reptile		
Lithobates capito	Gopher Frog	amphibian		
Lythrurus atrapiculus	Blacktip Shiner	fish		
Micropterus cataractae	Shoal Bass	fish		
Micrurus fulvius fulvius	Eastern Coral Snake	reptile		
Moxostoma lachneri	Greater Jumprock	fish		
Moxostoma sp. 1	Apalachicola Redhorse	fish		
Myotis austroriparius	Southeastern Myotis	mammal		
Necturus beyeri complex	Gulf Coast Waterdog	amphibian		
Notropis hypsilepis	Highscale Shiner	fish		
Percina crypta	Halloween Darter	fish		
Picoides borealis	Red-cockaded Woodpecker	bird		
Pituophis melanoleucus mugitus	Florida Pine Snake	reptile		
Plethodon websteri	Webster's Salamander	amphibian		
Procambarus acutissimus	Sharpnose Crayfish	crustacean		
Procambarus versutus	Sly Crayfish	crustacean		
Pteronotropis euryzonus	Broadstripe Shiner	fish		
Quadrula infucata	Sculptured Pigtoe	mollusk		
Villosa villosa	Downy Rainbow	mollusk		

### Table16: Talbot County Endangered Species

Source: NatureServe Explorer

#### Major Park, Recreation and Conservation Areas

While there are no major park, recreation or conservation areas in Geneva, Talbot County has many recreational resources as a result of its location along the Pine Mountain Ridge and the Flint River. There are three Wildlife Management Areas (WMA's) and many scenic sites and viewsheds (See Appendix for Maps).

#### Wildlife Management Areas

The Big Lazer Creek WMA/PFA is located at the point the Big Lazer flows into the Flint River. The park totals 5,864 acres, with a 250-acre fishing lake on Gum Creek. The area is known for its deer, turkey, and small game populations as well as an abundance of bream, crappie and bass. Also located at the Big Lazer WMA are a 100-meter rifle and pistol ranges, and four primitive camping areas.

The Sprewell Bluff Outdoor Recreation Area and WMA is a 1,372 acre park located along the Flint River. It offers a number of amenities including a boat ramp, picnic area and three mile hiking trail. Recreational access extends to hunting and fishing. Shoal bass and cat-fish are abundant.

The Chattahoochee Fall Line Wildlife Management Area opened in 2014. The 10,800 acre tract extends from southern Talbot County into northern Marion County. This WMA offers opportunities for hiking, camping and birdwatching. It will also serve as a demonstration site for longleaf pine ecosystem restoration providing habitat for both game and non-game species of wildlife and endangered species like the red-cockaded woodpecker and the go-pher tortoise.

#### Scenic Sites and Viewsheds

The natural resources available in Talbot County, combined with its rural character, result in many scenic sites and viewsheds. In addition, the numerous creeks and streams that traverse the county create hills and valleys, providing beautiful views for the visitors and residents of the county to enjoy.

There are many highways and roads in Talbot County that are considered scenic resources. Northern Talbot is an area characterized by rolling farmland, historic farmhouses, and barns scattered throughout the area. Roadways such as Pleasant Valley, Chalybeate Springs, Bonnie Hawkins, Oak Mountain Ridge, Po Biddy, Ellison Pound, and Hwy 208 showcase the pleasant pastoral scenery offered in the county. South of the Fall Line, Juniper Pond Road also has a tranquil landscape.



Big Lazar WMA in Talbot County.



Sprewell Bluff Outdoor Recreation Area.

#### **Comprehensive Plan**

#### **Identified Needs and Opportunities**

#### Needs:

- Management planning for significant community resources is needed.
- There is no on-going and active education about resource conservation and protection for the public, local elected officials, developers, economic developers, etc.
- Make development entities aware of community resources.
- Make sure the public has adequate access to regulatory guidelines concerning natural and cultural community resources.
- Historic resource conditions are endangered and/or declining.
- The community has one potentially contaminated brownfield/greyfield properties.

#### **Opportunities:**

- Actively educate the public, local elected officials, developers, and economic developers about resource conservation and protection.
- Improve, enhance, and promote Talbot County's natural and cultural resources.
- Guide new development away from important resources to conserve resources and minimize waste.
- Strengthen and enforce resource protection regulations.
- Set aside environmentally sensitive areas of the community, such as stream banks, floodplains, or steep hillsides from development.
- Continue to enforce best management practices as part of the development process.
- Adopt appropriate site design guidelines for development on sensitive areas (e.g. steep slopes, wetlands).
- Develop programs that encourage brownfield/greyfield redevelopment.



Desmognathus aeneus: Endangered species in Talbot County.



Tradescantia roseolens: Endangered species (Photo courtesy of Mark Hutchinson)

#### **Cultural Resources**

In 2004-05 a comprehensive survey of Talbot County historic resources was completed. That survey identified 581 resources fifty years old or older in the county. From that survey, over 50% were identified as being individually eligible for the National Register of Historic Places. The 2004-05 survey also identified 10 areas with large concentrations of historic resources that would be eligible for the National Register of Historic Places as districts: Geneva, Junction City, Woodland, Ypsilanti, Po Biddy, Prattsburg, O'Neal, Flint Hill, and Box Springs.

As of January 2015, there are ten individual historic properties and one historic district listed in the National Register of Historic Places in Talbot County. None of these are located in the City of Geneva.

Eight of the Listed National Register Properties are residential resources: the Frederick A. Bailey, House, the Newton P. Carreker House, the Lockhart--Cosby Plantation, the John Frank Mathews Plantation, the David Shelton House, the George W.B. Towns House, Weeks -Kimbrough House, and The Elms. The LeVert Historic District also contains residential resources.

Proposed Eligible National Register Historic Districts in the Cities of Geneva, Junction City, and Woodland would contain residential resources. Prattsburg, Po Biddy, O'Neal, Flint Hill, Box Springs and Ypsilanti are unincorporated communities with concentrations of residential and agricultural resources.

Geneva understands the significance of cultural resources and place high importance on conservation of the area's history, tradition, and culture through preservation. Geneva also knows the benefits of preservation are far-reaching, and can lead to increased heritage tourism, growth in small businesses because of available locations, and a sense of community.

While governmental support is present, the level of community support is low. An organization is needed to sponsor National Register listings; to oversee the application for survey funds; to maintain an inventory of local historic resources and attempt to preserve endangered resources. Also, steps need to be taken to steer development away from cultural resources within Geneva.



Antebellum Plantation Home in Talbotton



Zion Episcopal Church



Ford Building, Chamber of Commerce Office

#### Identified Needs and Opportunities

#### Needs:

- Management planning for significant community resources is needed.
- There is no on-going and active education about resource conservation and protection for the public, local elected officials, developers, economic developers, etc.
- Make development entities aware of community resources.
- Make sure the public has adequate access to regulatory guidelines concerning cultural resources.
- Historic resource conditions are endangered and/or declining.
- No Historic Preservation Commission or Historic Preservation Ordinance.

#### **Opportunities:**

- Actively educate the public, local elected officials, developers, and economic developers about resource conservation and protection.
- Improve, enhance, and promote Talbot County's cultural resources.
- Guide new development away from important resources to conserve resources and minimize waste.
- Strengthen and enforce resource protection regulations.
- Continue to enforce best management practices as part of the development process.

#### **Intergovernmental Coordination**

Coordination between jurisdictions provides local governments an opportunity to inventory existing communication mechanisms and processes that have profound impacts on the success of implementing local government's goals and objectives.

Opportunities exist between neighboring jurisdictions such as Harris County, Marion County, Chattahoochee County, Muscogee County, Taylor County and Fort Benning. In order to reduce issues and take advantage of the potential opportunities, Geneva should maintain open communication and dialogue with all neighboring jurisdictions.

Furthermore, Geneva should strongly consider the impact of regional environmental conservation issues related to the longleaf pine ecosystem and endangered habitats of the gopher tortoise and red cockaded woodpecker. Partnering with neighboring jurisdictions to ensure conservation of natural resources can spur growth in the outdoor recreation industry and could be a powerful economic engine for local communities.

Geneva should also encourage the sharing of resources among local governments. This will foster fiscal responsibility and ensure proper execution of needed improvements.

City officials must be actively involved in regional planning activities with the River Valley Regional Commission and other regional organizations and entities. Confirming that all elected officials, government staff, authority members and other appointed officials are certified by the appropriate agencies according to state law will mean that local people have access to the latest information, tools and best management practices that benefit the community. Lastly, the Service Delivery Strategy, Pre-Disaster Mitigation Plan and Comprehensive Plan should be updated regularly. The SDS update will be completed in conjunction with this update of the Comprehensive Plan. The current Pre-Disaster Mitigation Plan is also underway with an estimated completion date of October 2015.

#### Identified Needs and Opportunities

Needs:

- Important to keep line of communication open with Harris, Marion, Chattahoochee, Muscogee, and Taylor Counties.
- Coordinate closely with neighboring counties and cities in meeting state and federal storm water management requirements.
- Actively participate in regional planning efforts.

#### **Opportunities:**

- With projected growth for area counties and cities, an opportunity exists for communities to develop stronger working relationships and to share resources when necessary.
- The Service Delivery Strategy will need to be updated as part of the Comprehensive Plan full update process.
- Participate in the semi-annual Tribal Consultation facilitated by Fort Benning.



River Valley Regional Council Meeting

#### **Existing Land Use**

The proper mix of land uses ensures that a community is both viable and sustainable. It is a daunting task to limit new development in order to maintain a certain type of lifestyle. No one really wishes to limit growth at the expense of potential income. At the same time, no one desires to have a scene of the old west boomtowns, based solely on the production of certain products and wealth, without regard for tomorrow. Many difficult decisions must be made concerning how a community desires to encourage and improve the economic environment while creating a safe, healthy living environment for the citizens.

Often times, the balance between the residents and business community are at odds. The community decision makers are asked to weigh the past, present, and future desires and demands when making choices about the uses of the land within a jurisdiction, neighborhood, or even a parcel.

The following section includes the results of how the decision makers of Geneva would like to see their communities use the land. The information reflects zoning decisions, ordinances, and public input.

#### **Existing Development Patterns**

An analysis of existing development patterns provides an understanding of how land is used at a specific point in time. An existing land use map is the first step in gaining an understanding of not only what types of land uses exist and where they are but also how they interact. The purpose of this section is to map and review existing land use in Talbot, look at areas in need of attention, areas in need of protection, and areas with development opportunities.

Geneva is located in the southern sector of the county. Geneva's residential lots are larger and have a higher percentage of agricultural, forestry, fishing and hunting land than that other municipalities in Talbot County. However, much of this land is vacant and/or undeveloped. The city is primarily residential in nature (139.92 acres). City streets and highways cover approximately 45.5 acres of transportation/communication/utilities land in the city. Agricultural and undeveloped land lay on the perimeter of the city; they make up 64% of all land. The acreage of agricultural/forestry land is 303.75. Currently, the City of Geneva does not have park or industrial land. The city's public facilities and commercial sections are located in the central part of town.



Much of Talbot County is planted in timber

Existing Land Use Definitions Table		
Existing Land Use	Definition	
Residential	The predominant use of land within the residential category is for single- family dwelling units organized into general categories of net densities.	
Multi-Family Residential	The predominant use of land within the residential category is for duplex and multi-family dwelling units organized into general categories of net densities.	
Agriculture/Forestry	This category is for land dedicated to farming (fields, lots, pastures, farmsteads, specialty farms, livestock production, etc.), agriculture, commercial timber or pulpwood harvesting.	
Commercial	This category is for land dedicated to non-industrial business uses, in- cluding retail sales, office, service and entertainment facilities, orga- nized into general categories of intensities. Commercial uses may be located as a single use in one building or grouped together in a shop- ping center or office building. Communities may elect to separate office uses from other commercial uses, such as retail, service or entertain- ment facilities.	
Industrial	This category is for land dedicated to manufacturing facilities, pro- cessing plants, factories, warehousing and wholesale trade facilities or other similar uses. This category includes landfills.	
Mining	This category is for land dedicated to mining or mineral (solids, liquids, and gases) extraction activities or other similar uses.	
Parks/ Recreation/ Conservation	This category is for land dedicated to active or passive recreational us- es. These areas may be either publicly or privately owned and may include playgrounds, public parks, nature preserves, wildlife manage- ment areas, national forests, golf courses, recreation centers, land in a land trust or similar uses.	
Public/Institutional	Community facilities excluding utilities. This category includes certain state, federal or local government uses and institutional land uses. Ex- amples include government building complexes, police and fire stations, libraries, prisons, post offices, schools, military installations, colleges, churches, cemeteries, hospitals, etc.	
Transportation/ Commu- nication/ Utilities	This category includes such uses as major transportation routes, public transit stations power generation plants, railroad facilities, radio towers, cell towers, telephone switching stations, airports, port facilities or other similar uses.	
Undeveloped/ Vacant	This category is for lots or tracts of land that are served by typical urban public services (water, sewer, etc.) cut have not been developed for a specific use or were developed for a specific use that has been aban- doned.	

## Identified Needs and Opportunities

## Needs:

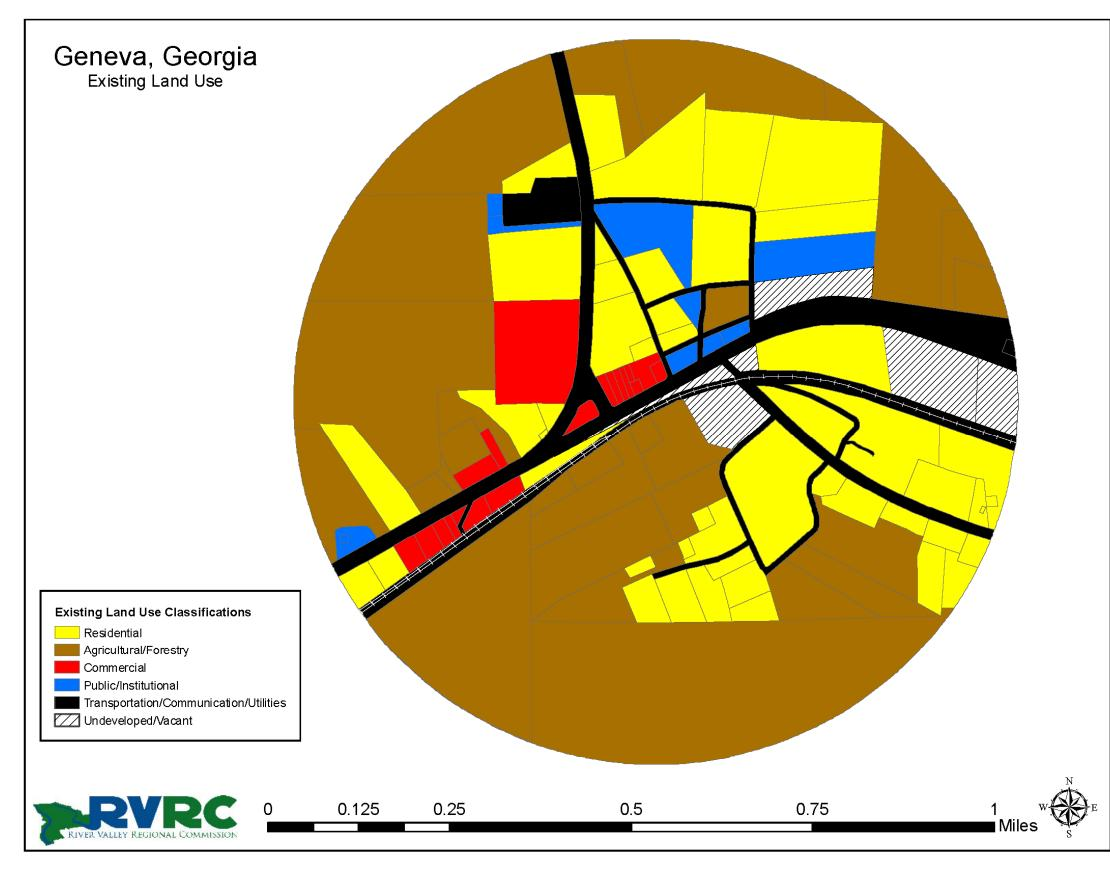
- No ordinance to regulate aesthetics of development in highly visible areas.
- Excessive number of dilapidated structures both site built and mobile homes
- Determine if any brownfields exist and connect developers to the federal and state incentives for cleaning up brownfield sites.
- Aid to deteriorating areas in an effort to create opportunities for reinvestment and redevelopment in deteriorating areas.
- Identify and promote infill development opportunities.

## **Opportunities:**

- Reserve land for industrial and commercial growth. Include adequate space for the growth of employment-related uses, within the Future Land Use Plan/ Development Maps.
- Work with developers, land owners, and conservation groups to preserve open space around the county and in the cities.
- Encourage traditional neighborhood development. Traditional neighborhoods should be required when developing adjacent to or within a historic district.
- Protect natural resources within developments. Promote the use of the conservation/ cluster subdivision development. Adopt a stream buffer ordinance and create an incentive to create greenway connections. Consider adopting a Slope Protection Ordinance.

Geneva, Georgia	Acreage
Agriculture/ Forestry	260.37
Commercial	18.55
Public/ Institutional	16.09
Industrial	0.00
Residential	133.13
Multi-Family Residential	0.00
Transportation/ Communications/ Utilities	53.18
Parks/ Recreation/ Conservation	0.00
Undeveloped/ Vacant	20.42
Total	501.74

## **Existing Land Use Table City of Geneva**





## **Future Land Use**

An analysis of probable future development patterns is based on an understanding of how local officials and citizens want land used. The first step in this process is the development of a future land use map. Such a map allows analysis of existing and potential resources, current and possible land uses and where and how they may interact. Due to the decrease in population, there should be only limited pressure placed on Talbot County's infrastructure and public facilities caused by future development. Talbot County has the community facilities and infrastructure capacity to handle future needs.

This section will map and review proposed land use in Talbot County, look at areas in need of attention, areas in need of protection, and areas with development opportunities.

## **Areas Requiring Special Attention**

## Significant Natural Resources

The natural environment places certain opportunities and constraints on the way land is used. Soil conditions, slopes, flood frequency and wetlands all affect where development can safely and feasibly occur. Geneva contains several significant environmental features including floodplains, groundwater recharge areas and a protected river corridor.

Geneva is located over an area that is considered to be a Most Significant Groundwater Recharge Area in Georgia. The recharge area found in Geneva is considered to have a medium risk of susceptibility to pollution. Geneva, Talbot County, Junction City and Talbotton should partner with one another to adopt and implement the environmental planning criteria developed by the Georgia Department of Natural Resources for the protection of groundwater recharge areas.

Soil types within Geneva are mostly comprised of Lakeland, Vaucluse, and Norfolk soil associations and are were generally considered adequate for development.

## Significant Cultural Resources

There are many cultural resources in Geneva and Talbot County in general. These historic resources add to the sense of community and heritage. A survey completed in 2005 identified 581 resources fifty years old or older in the county. From that survey, over 50% were identified as being individually eligible for the National Register of Historic Places. The 2004-05 Survey also identified 10 areas with large concentrations of historic resources that would be eligible for the National Register of Historic City, Woodland, Ypsilanti, Po Biddy, Prattsburg, O'Neal, Flint Hill, and Box Springs.

Geneva understands the significance of cultural resources and place high importance on conserving the area's history, tradition, and culture through preservation. The Geneva City Council prioritizes the conservation of the area's history, tradition, and culture through preservation. They also recognize the benefits of preservation are far-reaching, and can lead to increased heritage tourism, growth in small businesses because of available locations, and a sense of community and tradition.

Future L	and Use Definitions Table Geneva
Future Land Use	Definition
Residential	This category is established to maintain those areas of Geneva which are residential in character and use. This district provides areas for development of residential uses. The residential district is established to preserve land areas for single-family detached dwelling units to include all types of housing units.
Agriculture/Forestry	The agricultural/forestry category is established to maintain those areas with land characteristics, such as soil moisture, temperature and content suitable for farming, forestry operations and other agricul- tural uses from encroachment by untimely and unplanned residential, commercial or industrial development; to permit the continuation of agricultural uses in areas where development is anticipated, but where the present application of zoning controls for future, more in- tensive uses would be unreasonable and premature. Certain agricul- tural uses are referred to as a conditional use and are subject to ap- proval by the planning commission.
Commercial	The commercial category is established to provide suitable areas for a broad range of retail, wholesale and service uses. General compat- ibility with abutting different uses is required, this may be achieved through buffering, screening and/or development plan review. Devel- opment in this area should be located on arterial streets or collector streets.
Industrial	The industrial category is established to provide areas for the devel- opment of industrial and assembly plants and their related activities. It is also the intent of this district that noise, odor, dust and glare asso- ciated with uses permitted in this district be confined within buildings so as to minimize the effects upon adjacent development and uses. It is also the intent of this district that traffic generated by uses permitted including raw materials, finished products and employees, be minimal but that transportation facilities and routes be easily accessible. De- velopment in these districts should be served by sanitary sewer or have provision for on-site disposal.
Parks/ Recreation/ Conservation	This category is for land dedicated to active or passive recreational uses. These areas may be either publicly or privately owned and may include playgrounds, public parks, nature preserves, wildlife manage- ment areas, national forests, golf courses, recreation centers, land in a land trust or similar uses.
Public/Institutional	Community facilities excluding utilities. This category includes certain state, federal or local government uses and institutional land uses. Examples include government building complexes, police and fire stations, libraries, prisons, post offices, schools, military installations, colleges, churches, cemeteries, hospitals, etc.
Transportation/ Communication/ Utilities	This category includes such uses as major transportation routes, pub- lic transit stations power generation plants, railroad facilities, radio towers, cell towers, telephone switching stations, airports, port facili- ties or other similar uses.

## Areas Where Development is Likely to Occur or Areas Where Development May Outpace Availability of Facilities and Services

Talbot County and its cities have experience population decline over the last thirty years. Thus, growth pressures are currently minimal. Growth in Talbot County is most likely to occur in the municipalities and on the fringes of the municipalities with access to water and direct access to state routes.

In Geneva, most anticipated development will occur along U.S. 80. In addition to direct access to this highway, this area has access to the Geneva Water. Geneva is ideal for families and individuals seeking lower land and housing prices while still maintaining access to employment opportunities within a short commute to Muscogee, Harris and Troup Counties. All these areas are experiencing modest development. However, it is not believed that the development will outpace the availability of Geneva community facilities (See Appendix for Maps).

## Areas with Significant In-fill Development Opportunities

These areas are portions of the county that are likely to experience infill development in the coming years. Within municipalities, infill development should be concentrated in the existing downtowns. This development will be in the form of new businesses and additional retail development. Prominent intersections also provide prime areas in which vacant lots could be developed into new businesses. Infill development in established neighborhoods is also very likely. Building homes on vacant lots within existing neighborhoods will increase the density of the area, saving the cities the cost of expanding and maintaining infrastructure often associated with new neighborhood developments.

In the City of Geneva, the area most likely to experience new development is along U.S. 80 adjacent to the existing post office and fire station. This portion of town receives a decent amount of traffic as residents and visitors use U.S. 80 to travel between communities in the area. Residential development will most likely occur as infill development scattered throughout the city (See Appendix for Maps).

## Brownfields

In general terms, brownfields are abandoned or underused industrial or commercial properties where redevelopment is complicated by actual or perceived environmental contamination. There is no requirement on size, location, age or past use for brownfields. Some examples of brownfields include abandoned gas stations and unused former manufacturing plants.

Some issues involving brownfields include the potential to cause harm to the population and the environment, reduction in employment opportunities and tax revenue, increase illegal dumping and graphite and reduction in the property value for the surrounding area. Redeveloping brownfields can restore property to productive use, increase property values, improve public health and the environment, utilize existing public infrastructure, and increase job opportunities and local tax revenues.

The City of Geneva has three potential brownfields. The first, located at the intersection of U.S. 80 and Philips Lane, was a gas station that caught fire and was destroyed. Two additional brownfields were identified off of Magnolia Street and School House Road (See Appendix for Maps).

## Areas of Disinvestment

All communities have areas of disinvestment or areas in need of improvement and Geneva is no different. As these areas grow and develop, market forces will usually lead to improvements within them. However, in some cases, a public/private partnership will be needed to facilitate the necessary improvements. Within the city there are several areas that could benefit from development or redevelopment. These are mostly residential areas and are characterized by manufactured or stick built homes that are in great need of rehabilitation. Overgrown vegetation and poor maintenance of the street and drainage conditions often exacerbate the perception of blight.

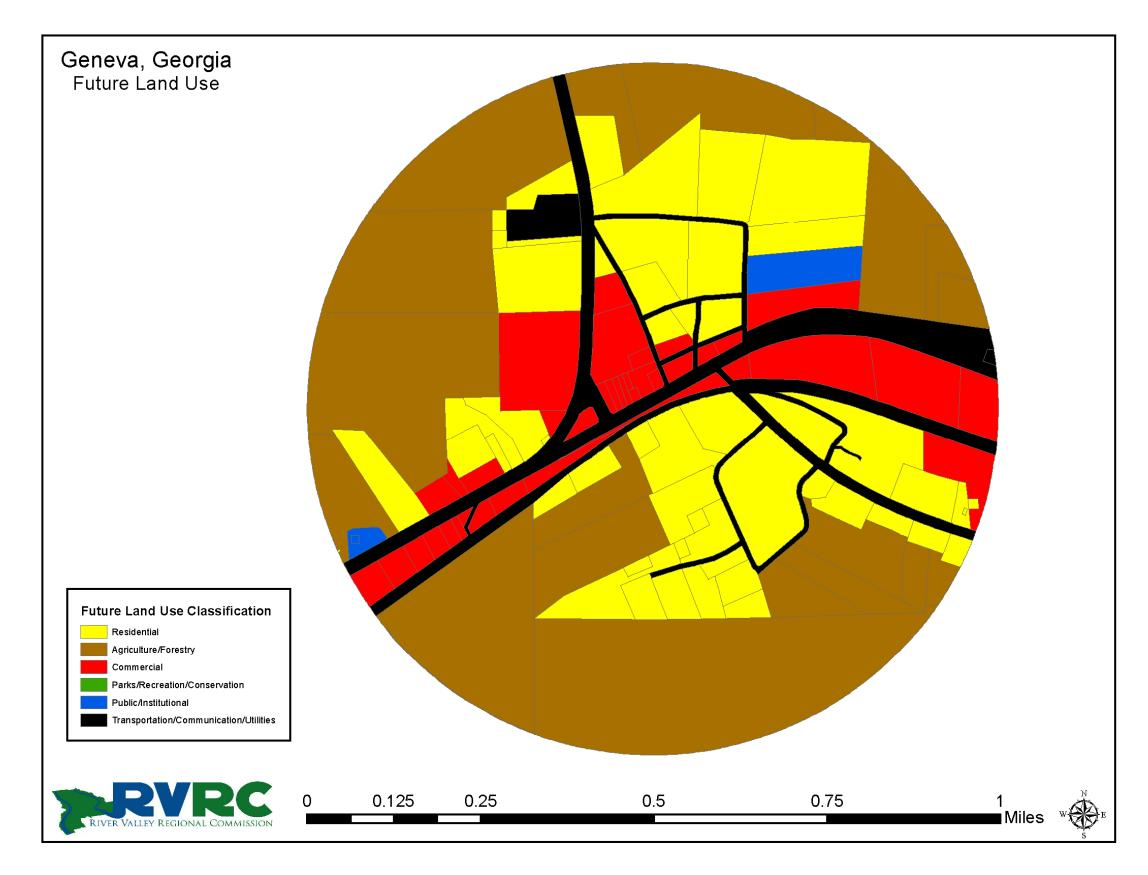
In the City of Geneva the area concentrated around Pine Circle and Spring Street has the greatest need for improvements. According to the 2010 Census, 6.7% of individuals living in Geneva live below the poverty level. Out of the four cities, Geneva has the smallest percentage of the population that is impoverished. However, by reinvesting in communities and creating a better quality of life through jobs, educational opportunities and recreational options these numbers can be reduced, and thus help to promote the long term development of Geneva and Talbot County (See Appendix for Maps).



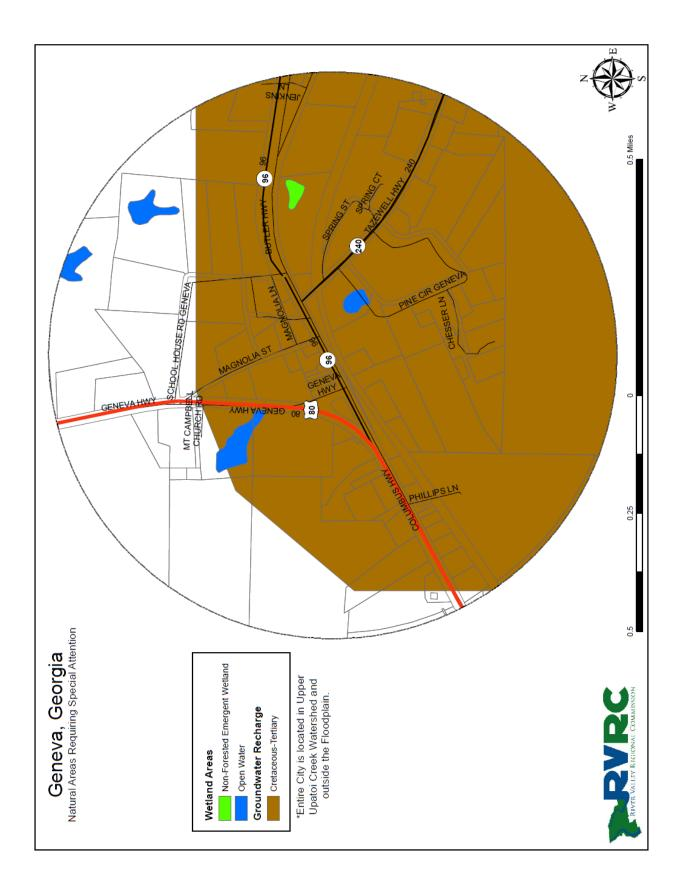
Neglected maintenance can lead to neighborhood blight

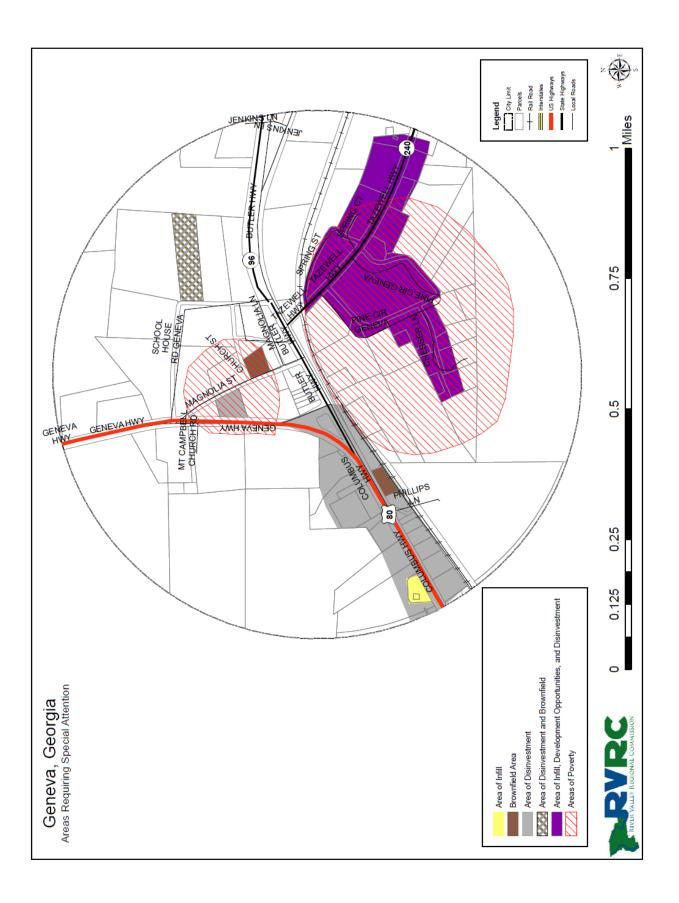


Example of a Brownfield









## **Community Needs and Opportunities**

## **Quality Community Objectives**

Talbot County has reviewed the Georgia Department of Community Affairs' Quality Community Objectives. These objectives were adopted to guide this Comprehensive Plan Update and the future growth, development and redevelopment of Talbot County. These objectives will assist community leaders in making local government decisions that affect the county's future land use patterns, environmental and historical resources, and economic development. These objectives will provide the framework needed in order to make well-informed decisions.

## **Economic Prosperity**

Encourage development or expansion of businesses and industries that are suitable for the community. Factors to consider when determining suitability include job skills required; long-term sustainability; linkages to other economic activities in the region; impact on the resources of the area; or prospects for creating job opportunities that meet the needs of a diverse local workforce.

## **Resource Management**

Promote the efficient use of natural resources and identify and protect environmentally sensitive areas of the community. This may be achieved by promoting energy efficiency and renewable energy generation; encouraging green building construction and renovation; utilizing appropriate waste management techniques; fostering water conservation and reuse; or setting environmentally sensitive areas aside as green space or conservation reserves.

## Efficient Land Use

Maximize the use of existing infrastructure and minimize the costly conversion of undeveloped land at the periphery of the community. This may be achieved by encouraging development or redevelopment of sites closer to the traditional core of the community; designing new development to minimize the amount of land con-sumed; carefully planning expansion of public infrastructure; or maintaining open space in agricultural, forestry, or conservation uses.

## Local Preparedness

Identify and put in place the prerequisites for the type of future the community seeks to achieve. These prerequisites might include infrastructure (roads, water, sewer) to support or direct new growth; ordinances and regulations to manage growth as desired; leadership and staff capable of responding to opportunities and managing new challenges; or under-taking an all-hazards approach to disaster preparedness and response.

## Sense of Place

Protect and enhance the community's unique qualities. This may be achieved by maintaining the downtown as focal point of the community; fostering compact, walkable, mixed-use development; protecting and revitalizing historic areas of the community; encouraging new development that is compatible with the traditional features of the community; or protecting scenic and natural features that are important to defining the community's character.

## **Regional Cooperation**

Cooperate with neighboring jurisdictions to address shared needs. This may be achieved by actively participating in regional organizations; identifying joint projects that will result in greater efficiency and less cost to the taxpayer; or developing collaborative solutions for regional issues such as protection of shared natural resources, development of the transportation network, or creation of a tourism plan.

## **Housing Options**

Promote an adequate range of safe, affordable, inclusive, and resource efficient housing in the community. This may be achieved by encouraging development of a variety of housing types, sizes, costs, and densities in each neighborhood; instituting programs to provide housing for residents of all socio-economic backgrounds; or coordinating with local economic development programs to ensure availability of adequate workforce housing in the community.

## **Transportation Options**

Address the transportation needs, challenges and opportunities of all community residents. This may be achieved by fostering alternatives to transportation by automobile, including walking, cycling, and transit; employing traffic calming measures throughout the community; requiring adequate connectivity between adjoining developments; or coordinating transportation and land use decision-making within the community.

## **Educational Opportunities**

Make educational and training opportunities readily available to enable all community residents to improve their job skills, adapt to technological advances, or pursue life ambitions. This can be achieved by expanding and improving local educational institutions or programs; providing access to other institutions in the region; or coordinating with local economic development programs to ensure an adequately trained and skilled workforce.

## **Community Health**

Ensure that all community residents, regardless of age, ability, or income, have access to critical goods and services, safe and clean neighborhoods, and good work opportunities. This may be achieved by providing services to support the basic needs of disadvantaged residents; instituting programs to foster better health and fitness; or providing all residents the opportunity to improve their circumstances in life and to fully participate in the community.

## **Geneva Vision Statement**

The vision for Geneva is to serve as a bedroom community for the Columbus MSA. The Geneva City Council will achieve this goal by providing its citizens a well-balanced community consisting of quality residential, commercial, institutional and recreational development with well-maintained efficient utility infrastructure. This vision will be supported by the following planning goals:

- Maintain the desired character of the city through traditional neighborhood development, providing sufficient designated areas to accommodate expected demand for commercial and residential growth.
- Seek sufficient and desirable growth by attracting businesses that will balance employment needs with retail and service offerings to meet the needs of citizens.
- Connect all development, when feasible, by bike and pedestrian infrastructure and recreational areas readily available to everyone encouraging a healthy lifestyle for all citizens.
- Ensure that a fiscal balance is maintained between residential and commercial development and available public services and facilities to include utilities, recreational areas, and general governmental services needed to accommodate planned growth.
- Encourage residential development that meets the housing needs of city residents as well as providing a range of housing types and styles. Single-family development will be the cornerstone of residential development.
- Ensure that development is done in a manner that serves to preserve environmentally sensitive features such as floodplains, wetlands, groundwater recharge areas, streams, view sheds, and natural topography.
- Preserve the city's historic and cultural resources that provide valuable information about the proud history of the city and a sense of place for its residents. Use the history, beauty, charm, and recreational opportunities to attract visitors.
- Partner with the County and neighboring jurisdictions to complete projects, accomplish goals and promote fiscal responsibility that benefits the city, county and region.

## **Community Goals and Policies**

Geneva has adopted the following policies to provide ongoing guidance and direction to officials for making decisions consistent with achieving the city's vision and addressing identified needs and opportunities. These policies will guide the Geneva City Council in future development decisions. The framework for decisions to be made about the future development of Geneva by investors and public officials will be provided by these policies. This section is organized with a broad community goal statement followed by policies for guidance.

## **ECONOMIC DEVELOPMENT**

Goal: Promote and maintain a stable economic environment for Geneva.

#### OBJECTIVE

Support and encourage the growth of existing business and industry in Geneva.

#### POLICIES

- Partner with the County Extension Office in encouraging, promoting and aiding the farming community.
- Continue to endorse support programs for timber and farming enterprises.
- Partner with the Talbot County Chamber of Commerce in conducting a periodic check with local business and industry.

## POLICIES

- Support the Talbot County Chamber of Commerce and Talbot County Development Authority through active participation and financial contributions.
- Support efforts of Talbot County Chamber of Commerce to work with developers to construct additional housing that will support expansion of the economic base.
- Identify and encourage those businesses that are compatible with Geneva policies and its resources to locate within the city.
- Work with the Talbot County Chamber of Commerce and Talbot County Development Authority to attract clean industries and businesses that are environmentally friendly and enhance the quality of life for Geneva residents.
- Encourage and support the creation of an Entrepreneur Program to develop additional locally owned businesses which are compatible with the resources of the city and are environmentally friendly and enhance the quality of life for all Geneva residents.
- Expand and support existing adult literacy programs available to the residents of Geneva.
- Provide efficient transportation services to area jobs, technical colleges and universities.

### OBJECTIVE

Encourage and support the diversification of the economic base in Geneva.







## **ECONOMIC DEVELOPMENT**

Goal: Promote and maintain a stable economic environment for Geneva (cont.).

### OBJECTIVE

Encourage and support the diversification of the economic base in the county.

**OBJECTIVE** 

Develop and support training and

educational programs to prepare the

city population for the work

environment.

#### POLICIES (cont.)

- Develop and enforce land use controls to provide for better utilization of the city's economic development potential.
- Continue development of necessary infrastructure to enable local business and industry to expand and to market to out-of-area enterprises.
- Develop a tourism program to attract tourist related industry and enterprises.

- Support the continued expansion of the vocational and technical programs offered at the local high school.
- Cooperate and support the workforce development initiatives promoted by the Valley Partnership and the River Valley Regional Commission.
- Encourage increased frequency of computer and Adult Education/Vocational Education classes.
- Expand broadband infrastructure and access to technology.



LPN student training



Technical College student learning HVAC repair

## **ECONOMIC DEVELOPMENT**

# Goal: Promote and maintain a stable economic environment for Geneva (cont.).

#### OBJECTIVE

Increase tourism potential of Geneva.

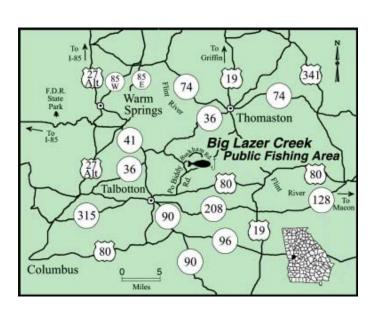
#### POLICIES

- Support and encourage the establishment of tourist related businesses, such as , "bed and breakfast" inns, stores and restaurants for eco-tourists and outdoor recreation enthusiasts..
- Promote and expand cultural heritage driving tours around the county.
- Encourage eco-tourism and outdoor recreation pursuits in conjunction with the Flint River and the WMA's.
- Partner with Talbot County, Junction City, Talbotton and Woodland to develop a county-wide Tourism Plan.





Example of a family camping



**Comprehensive Plan** 

Goal: Increase Public awareness of natural resources and conservation.

## OBJECTIVE

Broaden efforts to educate public and elected or appointed officials.

#### POLICIES

- Partner with the Chattahoochee Fall Line Conservation Partnership and other organizations that focus on natural resources conservation to develop educational programs for property owners and local schools.
- Inform elected and appointed officials of local conservation activities.
- Identify and protect significant natural resources.
- Recognize developers who present projects incorporating conservation efforts with incentives.
- Encourage and assist the formation of private citizens groups into conservation monitoring / promotion organizations.
- Identify conservation organizations and establish lines of communication/education.

#### OBJECTIVE

Market significant natural resources through a tourism program.

- Enhance natural resources and scenic views.
- Coordinate efforts with other organizations with shared interests
- Identify, designate, and acquire those natural resources considered to be significant.







Example of signage for significant natural resources and sites

Goal: Protect and enhance natural places in Geneva so they may exist into the future.

## OBJECTIVE

Identify natural resources and keep information current.

#### POLICIES

- Share information with state and regional agencies and organizations to insure inclusion in planning activities.
- Consider designation of conservation districts.

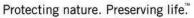
OBJECTIVE Support the conservation of natural resources.

- Assist in securing grant funds.
- Make property owners aware of state and federal financial incentives for natural resource conservation.
- Develop local/regional financial incentives for conservation such as grant funds, land trust, revolving loan funds, and tax abatements.
- Develop local designation and award programs to encourage good conservation practices.











Goal: Increase public awareness of historic preservation and historic resources.

#### OBJECTIVE


Broaden efforts to educate public and elected/appointed officials.


#### POLICIES

- Develop heritage education program in local schools.
- Inform elected and appointed officials of local historic preservation activities.
- Identify and protect historic properties.

#### OBJECTIVE

Market historic places in a heritage tourism program.





- Protect and enhance historic properties.
- Coordinate efforts with other organizations with shared interests.
- Nominate eligible properties to the National Register of Historic Places.



Kids experiencing heritage education class.

Goal: Protect and enhance Geneva's historic places so they may exist into the future.

## OBJECTIVE

Identify historic resources and keep information current.

#### POLICIES


- Share information with state and regional agencies and organizations to ensure inclusion in planning activities..
- Nominate eligible properties to the National Register of Historic Places.
- Support retention of Regional Historic Planner Program.
- Consider designation of conservation districts.

#### OBJECTIVE

Support rehabilitation of historic properties.

#### POLICIES

- Assist in securing grant funds for eligible properties.
- Make property owners aware of state and federal financial incentives for rehabilitation of buildings on the Georgia Register and the National Register of Historic Places.
- Develop local/regional financial incentives for preservation such as facade grants, land trust, revolving loan funds, and tax abatements.



Example of identification signage for historic areas



Workers Restoring Historic Windows

#### **Comprehensive Plan**

Goal: Maintain an efficient and reliable transportation system.

#### OBJECTIVE

Improve the street system to promote safe, efficient and well-maintained access to property in the city.

#### POLICIES

- Provide for well-maintained paved street access to residents and businesses in the city.
- Develop and enforce written specifications governing the construction, maintenance and ownership of unimproved and improved roads.
- Develop a maintenance schedule for roadways and drainage ditches throughout the city.
- Partner with Talbot County and other neighboring jurisdictions on road and stormwater infrastructure maintenance.




Aerial View of Geneva

## Goal: Maintain an efficient and reliable public water system.

#### OBJECTIVE

Maintain the public water system to continue to serve the current and future population.

- Continue the water system maintenance program to increase efficiency and operational longevity.
- Encourage those water system extensions that would support or encourage new development in areas appropriate for such activities.
- Work with the county on water supply problems.



Example of a water tower

Goal: Maintain an environmentally sound sewerage system program to protect the public safety, health and welfare.

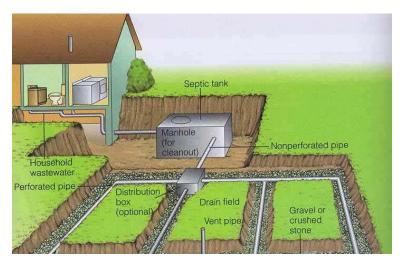
#### OBJECTIVE

Protect the public safety, health and welfare by insuring the appropriate means of providing sewer to residents of Geneva.

- Maintain and update population density controls and minimum lot size requirements to insure the safe placement of septic tank systems.
- Work with local health agencies to insure that all residential and commercial establishments meet the minimum requirements for individual septic tanks.
- Study the need and feasibility of public sewer or allowing private package treatment facilities in areas with appropriate densities.



Georgia Department of Public Health



Septic System Design Example

Goal: Arrange for essential public safety and emergency services to protect the public health, safety and welfare of Geneva residents.

#### OBJECTIVE

Provide Geneva residents with expedient reliable, and professional public safety and health care services.

- Continue to coordinate with the Talbot County's Sheriff's Department to provide regular and essential law enforcement and protection for Geneva residents.
- Continue to coordinate with the Talbot County EMS to provide timely medical emergency services
- Continue to support and maintain the volunteer fire department in Geneva.





Example of fire fighters at work

Goal: Provide for and maintain an efficient, reliable and environmentally healthy solid waste program.

#### OBJECTIVE

Provide for an environmentally sound and reliable solid waste program.

- Encourage and promote efforts for recycling to meet the state mandated 25% per capita reduction of solid waste.
- Continue to coordinate with Talbot County to follow the goals and objectives of the Talbot County Solid Waste Management Plan.
- Continue joint solid waste disposal program between the city and the county.



Example of park clean up volunteers



Example of recycle bins at public park



Goal: Provide essential recreational facilities that are wellmaintained and accessible to all residents.

OBJECTIVE<br/>Provide Geneva residents with public<br/>recreational opportunities and<br/>facilities.POLICIES6Investigate potential sites for the construction of a city<br/>park and/or community facilities.6Continue to coordinate volunteer efforts for organized<br/>recreational activities for the residents of Geneva.



Example: Athletic Field



Example: Playground and Park



Example: Pedestrian-Biking Trail

Goal: Provide essential governmental facilities that are well-maintained and accessible to all Geneva residents.

#### OBJECTIVE

Provide residents with well-designed and maintained governmental buildings and facilities in appropriate places that meet the needs of local residents.

- Maintain the existing city hall facility in good condition.
- Maintain the fire department in good condition.



## LAND USE

# Goal: Promote Geneva as a healthy, attractive and efficient community.

#### OBJECTIVE

Maintain and enhance the character of Geneva as an attractive area in which to live and invest.

- Prohibit the systematic neglect of structures that leads to blight and decay of the city and its countryside.
- Encourage all land uses to be located, sited and designed to carefully fit local surroundings, protect and enhance the quality of the environment and maintain the character of the area.
- Maintain and protect Geneva's residential neighborhoods from non-residential traffic and competing incompatible land uses.
- Improve sign visibility and use, promote safety and enhance the positive image of the city.



Code Enforcement Officer



Example: Residential Neighborhood



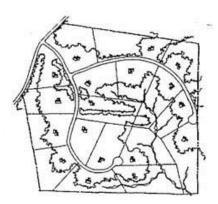
Neglected maintenance can lead to neighborhood blight

## LAND USE

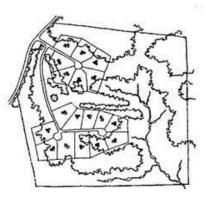
Goal: Promote Geneva as a healthy, attractive and efficient Community (cont.).

#### OBJECTIVE

Make balanced and efficient use of land appropriate with the city's public policy system, resource base, and the health, safety and welfare of its citizens.



Example: Typical Subdivision Site Plan



Example: Conservation Subdivision Site Plan

- Encourage and promote land use and development that respects natural limitations of flood plains, steep slopes, wetlands and limiting soil types.
- Encourage the use of flood prone areas for extensive recreation and other appropriate open space uses.
- Promote moderate density clustered housing that includes open space that retains natural landscape character as an amenity.
- Conserve and maintain shared green spaces for recreation and natural resources preservation in expanding residential neighborhoods.
- Review all proposed transportation rights-of-way, utilities extensions and land uses and development to assure they are consistent with overall city policies and will fulfill the express function, purpose and character for which they are proposed and planned.
- Enforce the Geneva Zoning Ordinance to reflect the city's policy toward growth, development and the use of land and other resources.
- Develop, adopt and enforce subdivision regulations to reflect the city's policy toward development and the design and the installation of utilities and other public facilities.
- Provide adequate land area for growth and development by implementing city policies and plans and constructing and maintaining public utilities and services.

## LAND USE

Goal: Promote Geneva as a healthy, attractive and efficient community (cont.).

#### OBJECTIVE

Make balanced and efficient use of land appropriate with the city's public policy system, resource base, and the health, safety and welfare of its citizens.

#### POLICIES (cont.)

- Develop, adopt and enforce subdivision regulations to reflect the city's policy toward development and the design and the installation of utilities and other public facilities.
- Provide adequate land area for growth and development by implementing city policies and plans and constructing and maintaining public utilities and services.

#### OBJECTIVE

Operate and maintain a sound and efficient system to plan for, guide and assist Geneva's continued development in accord with city plans and policies.



- Create a repository for ordinances, such as a file for originals and a loose-leaf notebook for working copies.
- Support and encourage modern and compatible residential, commercial and industrial development and the efficient use of local land resources through appropriate application of city ordinances and regulations for subdivision of land and control of use and development within Junction City.
- Pursue, promote and encourage formal relationships with Talbot County regarding growth and development concerns, including but not limited to: Comprehensive planning, zoning, subdivision regulations, public works standards, building and occupancy permits, extension of public water and sanitary sewer services, storm drainage, annexation and other related matters.
- Pursue, promote and encourage coordination of the plans of all public boards, agencies, commissions and other authorities in Geneva, in accord with city policies and programs, to enhance mutual understanding and improve decision making.
- Fully and impartially enforce all applicable city codes and regulations throughout Geneva.

## INTERGOVERNMENTAL COORDINATION

Goal: Maintain an open and cooperative relationship with surrounding jurisdictions and concerned entities.

#### OBJECTIVE

Encourage more communication and participation with various adjacent jurisdictions and entities.

- Continue to execute service provisions agreements in a timely manner.
- Continue to settle any disputes or disagreements in a cordial and organized manner.
- Partner with Talbot County, Junction City, Talbotton, Woodland and other neighboring jurisdictions to complete projects, accomplish goals and promote fiscal responsibility that benefit the county, the cities and the region.
- Participate in the semi-annual Tribal Consultation process facilitated by Fort Benning.
- Participate in regional planning efforts promoted by the River Valley Regional Commission and other regional organizations.



Public group work session for comprehensive plan

## **Report of Accomplishments**

Со	mmunity F	acilities
Activity	Status	Explanation
Look at creating a capital improvements pro- gram to assess community facility project needs, cost and revenues.	Currently Underway	No work has been completed on this item; however, the City still considers it a priority.
Expand Information Technology Program with- in Talbot County and its cities (regional).	Currently Underway	No work has been completed on this item; however, the City still considers it a priority.
Create a street tree ordinance that requires new development to plant shade bearing trees appropriate to climate	Not Accomplished	This is not a priority for Geneva. It will be removed from the Community Work Program.
Adopt a street tree ordinance that requires new development to plant shade bearing trees that are appropriate to our climate.	Not Accomplished	This is not a priority for Geneva. It will be removed from the Community Work Program.
Develop a community center that will host community programs such as health programs for seniors, head programs for youth, and serve as a community transit facility.	Currently Underway	No work has been completed on this item. The City still considers the development of a community center a priority.

Ecor	nomic Deve	elopment
Activity	Status	Explanation
Promote Tourism in Talbot County and its Cities	Currently Underway	The City partners with the Talbot County Chamber to accomplish this goal. This item is not actionable. It will
Support community investment in infrastruc- ture and buildings within Talbot County and its	Currently Underway	This item is not actionable. It will be added to the Com- munity Policies and Goals.
Maintain and expand upon public facilities (water, sewer, etc.) within Talbot County and	Currently Underway	No work has been completed on this item; however, the City still considers it a priority.
Diversify the job base within Talbot County and its cities.	Currently Underway	This item is not actionable. It will be added to the Com- munity Policies and Goals.
Provide education opportunities to learn about the development process.	Currently Underway	The Talbot County Chamber of Commerce has spon- sored small business workshops with SBA and DCA.

	Housing	7 2
Activity	Status	Explanation
Continue to apply for affordable housing grants and housing redevelopment grants in an effort to balance housing cost and housing quality in an effort to construct affordable quality hous-	Currently Underway	No work has been completed on this item; however, the City still considers it a priority.

	Land Us	se
Activity	Status	Explanation
Study effective land use planning for Talbot County, including brownfield and greyfield redevelopment.	Currently Underway	There is at least one potential brownfield/greyfield in the City. The City still considers land-use planning for these sites a priority.
Continue to apply for grants to make neces- sary improvements to the County and cities infrastructure, including sewer, water and drainage.	Currently Underway	This is a duplicate item. It will be removed in the next Community Work Program.
Work with developers, landowners, and con- servation groups to protect natural resources and preserve open space around the County and in the cities by encouraging conservation subdivisions, traditional neighborhood devel- opment and stream buffers, etc. Look at ex- isting ordinances in an effort to create desira- ble development pattern.	Currently Underway	No work has been completed on this item; however, the City still considers it a priority.
Develop a guidebook that illustrates the type of development wanted within the community in Talbot County and its Cities.	Not Accomplished	This is not a priority for Geneva. It will be removed from the Community Work Program.

Natural	and Histor	ic Resources
Activity	Status	Explanation
Identify contaminated properties (brownfield and greyfields). If any identified, promote re- development. Connect developer to federal and state incentives for cleaning up brownfield	Currently Underway	This is a duplicate item. It will be removed in the next Community Work Program.
Protect historic resources within Talbot County	Currently	No work has been completed on this item; however,
and its Cities.	Underway	the City still considers it a priority.
Consider a Conservation Cluster Subdivision	Not	This is not a priority for Geneva. It will be removed
Ordinance.	Accomplished	from the Community Work Program.
Develop local land conservation program or work with state and national land programs to preserve environmentally important areas	Currently Underway	Land currently in the Fort Benning ACUB program was purchased by The Nature Conservancy and gifted to the State of Georgia for use as a WMA.
Adopt a tree replanting and tree preservation	Not	This is not a priority for Geneva. It will be removed
ordinance for new development.	Accomplished	from the Community Work Program.

**Community Work Program** 

Geneva (	Com	Jmu	Init	N N	ork	Geneva Community Work Program 2015 - 2020		
		ပိ	hm	unu	ţ	Community Facilities		
Activity		<u>-</u> Ц	Time Frame	0 0		Responsible Party/Partners	Cost Estimate	Funding Source
	2010	2017	2018 2017	2019	2020			
Create a capital improvements pro- gram to assess community facility project needs, cost and revenues.	^	×				City of Geneva	\$ 15,000	15,000 City Revenue USDA
Ensure that city staff has access to			×	~		City of Geneva	\$ 20,000	20,000 City Revenue Service Pro-
up-to-date technology and programs to allow effective communication be-						Service Providers		viders GA Technolo-
tween the city, its citizens and neigh- boring jurisdictions.								gy Authority
Expand City Hall for use as a com- munity center.				×		City of Geneva RVRC	\$ 250,000	250,000 City Revenue USDA
Pave city roads and improve storm- water runoff with drainage facilities.					×	City of Geneva Talbot County	\$ 50,000	50,000 City Revenue T-SPLOST
Repair/Upgrade the water tank and apply for grants to maintain and expand upon water system in the City.				×		City of Geneva Talbot County RVRC	\$ 400,000	400,000 City Revenue CDBG GEFA USDA

	<u> </u>	00	nor	nic	De	Economic Development		
Activity		· "	Time Frame	e Je		Responsible Party/Partners	Cost Estimate	Funding Source
	2015	2017	2017	2019	2020	2020		
		^	×			City of Geneva	\$ 1,000	1,000 City Revenue
Provide updated images in the GA						Chamber of Commerce		
Camera Ready database						RVRC		
						GDEcD		
Deciminate information about educa-		^	×			City of Geneva	\$ 2,000	2,000 City Revenue
tional opportunities related to busi-						Chamber of Commerce		EDA
ness development provided by local						Development Authority		SBA
and regional development organiza-						RVRC		
tions.						Valley Partnership		

				Ĕ	Housing	ing			
Activity			Time Frame	e e			Responsible Party/Partners	Cost Estimate	Funding Source
	2015	2016	2017	2013	2019	2020			
Apply for affordable housing grants and housing redevelopment grants in order to construct affordable quality housing.				×			City of Geneva RVRC	\$500,000	\$500,000 City Revenue CDBG USDA

				La	Land Use	Jse		
Activity			Time	Ð		Responsible	Cost	Funding
			Frame	ne		Party/Partners	Estimate	Source
	2015	2016	2017	2018	2020 2019			
Identify contaminated properties (brownfield and greyfields). Develop land use plan and financial package for redevelopment.		×				City of Geneva Chamber of Commerce Development Authority RVRC Valley Partnership	\$10,000	City Revenue DCA EPD
Provide information to developers, landowners, and conservation groups regarding the improtance of natural resources, green space, tra- ditional neighborhood development and stream buffers.				×		City of Geneva RVRC Chatt Fall Line Cons Partnership Nature Conservancy DNR GFC	\$5,000	City Revenue Nature Con- servancy DCA DNR
Review and update the zoning ordi- nance, building codes and other de- velopment regulations to create de- sirable development patterns and ensure compliance with state law.			×			City of Geneva RVRC DCA	\$ 10,000	10,000 City Revenue DCA
Adopt a Groundwater Recharge Or- dinance.		×				City of Geneva RVRC EPD	\$ 10,000	10,000 City Revenue DCA

Na	Itura	ala	bd	His	tor	Natural and Historic Resources		
Activity		Fra	Time Frame			Responsible Party/Partners	Cost Estimate	Funding Source
2015	2016	2017	2018 2017	2019	2020	,		
				×		City of Geneva	\$10,000	City Revenue
Inventory filstoric resources in the						RVRC		DNR
						DNR		DCA
		×				City of Geneva	\$5,000	<b>City Revenue</b>
								Nature Con-
						RVRC		servancy
ers regarding land corriservation and						Chatt Fall Line Cons		
preservation pest management prac-						Partnership		DCA
1068.						Nature Conservancy		DNR
						DNR		

		-	ter	log	/ern	Intergovernmental		
Activity		- LL	Time Frame	U U		Responsible Party/Partners	Cost Estimate	Funding Source
	2015	2017	2018	2019 2018	2020	1		
Ensure all elected officials, govern- ment staff, authority members and other appointed officials are certified by the appropriate agencies accord- ing to state law.		×				City of Geneva	\$ 5,000	5,000 City Revenue

		-	Iter	. <u></u> <u></u> <u></u>	veri	Intergovernmental		
Activity		<u>с</u> п	Time Frame	e e		Responsible Party/Partners	Cost Estimate	Funding Source
	2016	2017	2017	2019 2018	2020 2019			
Review and update the local govern- ment Service Delivery Strategy.		^	×			City of Geneva RVRC DCA	\$ 100	100 City Revenue DCA
Review and update the Pre-Disaster Mitigation Plan.	×					City of Geneva RVRC GEMA	\$ 20,000	20,000 City Revenue GEMA FEMA
Participate in the Plan Assessment Meetings between all local govern- ments in Talbot County.		^	×			City of Geneva RVRC DCA	\$ 100	100 City Revenue DCA
Partner with the School Board either through monetary donation or per- sonal participation by local elected officials or government staff to imple- ment a youth leadership class.				×		City of Geneva Board of Education Chamber of Commerce	\$ 1,000	1,000 City Revenue BOE Chamber

Appendix: ESRI Retail Market Potential Analysis



Talbot County, GA 14 Talbot County, GA (13263) Geography: County

Demographic Summary		2014	201
Population		6,730	6,49
Population 18+		5,434	5,28
Households		2,805	2,72
Median Household Income		\$29,689	\$36,12
	Expected Number of	Percent of	
Product/Consumer Behavior	Adults/HHs	Adults/HHs	ME
Apparel (Adults)			
Bought any men's clothing in last 12 months	2,365	43.5%	9
Bought any women's clothing in last 12 months	2,243	41.3%	9
Bought clothing for child <13 years in last 6 months	1,548	28.5%	10
Bought any shoes in last 12 months	2,714	49.9%	1
Bought costume jewelry in last 12 months	868	16.0%	1
Bought any fine jewelry in last 12 months	1,120	20.6%	1
Bought a watch in last 12 months	625	11.5%	1
Automobiles (Households)	0.005	04.004	
HH owns/leases any vehicle	2,296	81.9%	
HH bought/leased new vehicle last 12 mo	161	5.7%	
Automotive Aftermarket (Adults)			
Bought gasoline in last 6 months	4,650	85.6%	1
Bought/changed motor oil in last 12 months	3,470	63.9%	1
Had tune-up in last 12 months	1,567	28.8%	-
	-,		
Beverages (Adults)			
Drank bottled water/seltzer in last 6 months	3,247	59.8%	
Drank regular cola in last 6 months	3,094	56.9%	1
Drank beer/ale in last 6 months	1,700	31.3%	
Cameras (Adults)	1 004	20.10	
Own digital point & shoot camera	1,094 216	20.1%	
Own digital single-lens reflex (SLR) camera			
Bought any camera in last 12 months	379	7.0%	
Bought memory card for camera in last 12 months	261	4.8%	
Printed digital photos in last 12 months	230	4.2%	1
Cell Phones (Adults/Households)			
Bought cell phone in last 12 months	1,658	30.5%	
Have a smartphone	1,662	30.6%	
Have an iPhone	488	9.0%	
Number of cell phones in household: 1	1,060	37.8%	1
Number of cell phones in household: 2	817	29.1%	
Number of cell phones in household: 3+	575	20.5%	
HH has cell phone only (no landline telephone)	889	31.7%	
Computers (Households)			
HH owns a computer	1,512	53.9%	
HH owns desktop computer	1,098	39.1%	
HH owns laptop/notebook	919	32.8%	
Spent <\$500 on most recent home computer	336	12.0%	
Spent \$500-\$999 on most recent home computer	353	12.6%	
Spent \$1,000-\$1,499 on most recent home computer	146	5.2%	
Spent \$1,500-\$1,999 on most recent home computer	48	1.7%	
Spent \$2,000+ on most recent home computer	62	2.2%	

Data Note: An MPI (Market Potential Index) measures the relative likelihood of the adults or households in the specified trade area to exhibit certain consumer behavior

or purchasing patterns compared to the U.S. An MPI of 100 represents the U.S. average. Source: These data are based upon national propensities to use various products and services, applied to local demographic composition. Usage data were collected by GfK MRI in a nationally representative survey of U.S. households. Esri forecasts for 2014 and 2019.



Talbot County, GA 14 Talbot County, GA (13263) Geography: County

2			
	Expected Number of	Percent of	
Product/Consumer Behavior	Adults/HHs	Adults/HHs	MPI
Convenience Stores (Adults)			
Shopped at convenience store in last 6 mos	3,187	58.6%	97
Bought brewed coffee at convenience store in last 30 days	618	11.4%	74
Bought cigarettes at convenience store in last 30 days	926	17.0%	130
Bought gas at convenience store in last 30 days	1,964	36.1%	109
Spent at convenience store in last 30 days: <\$20	255	4.7%	57
Spent at convenience store in last 30 days: \$20-\$39	374	6.9%	76
Spent at convenience store in last 30 days: \$40-\$50	535	9.8%	129
Spent at convenience store in last 30 days: \$51-\$99	196	3.6%	79
Spent at convenience store in last 30 days: \$100+	1,557	28.7%	124
Frank - to income ( A doub - )			
Entertainment (Adults) Attended a movie in last 6 months	2,425	44.6%	74
Went to live theater in last 12 months		44.6%	
	238		35
Went to a bar/night club in last 12 months	477	8.8%	51
Dined out in last 12 months	1,435	26.4%	59
Gambled at a casino in last 12 months	474	8.7%	59
Visited a theme park in last 12 months	618	11.4%	63
Viewed movie (video-on-demand) in last 30 days	191	3.5%	23
Viewed TV show (video-on-demand) in last 30 days	202	3.7%	30
Watched any pay-per-view TV in last 12 months	545	10.0%	77
Downloaded a movie over the Internet in last 30 days	155	2.9%	43
Downloaded any individual song in last 6 months	728	13.4%	65
Watched a movie online in the last 30 days	354	6.5%	48
Watched a TV program online in last 30 days	361	6.6%	49
Played a video/electronic game (console) in last 12 months	453	8.3%	73
Played a video/electronic game (portable) in last 12 months	206	3.8%	85
Financial (Adults)			
Have home mortgage (1st)	1,009	18.6%	59
Used ATM/cash machine in last 12 months	1,550	28.5%	59
Own any stock	210	28.5%	50
	166	3.1%	53
Own U.S. savings bond Own shares in mutual fund (stock)	166	3.1%	41
Own shares in mutual fund (stock) Own shares in mutual fund (bonds)	166	1.6%	
Have interest checking account	85	1.6%	33 55
-	1,024	18.8%	67
Have non-interest checking account		36.5%	
Have savings account	1,984 525	9.7%	68
Have 401K retirement savings plan			66
Own/used any credit/debit card in last 12 months	2,949 559	54.3% 10.3%	73
Avg monthly credit card expenditures: <\$111	243		87
Avg monthly credit card expenditures: \$111-\$225		4.5% 3.4%	69
Avg monthly credit card expenditures: \$226-\$450	183		53
Avg monthly credit card expenditures: \$451-\$700	166	3.1%	56
Avg monthly credit card expenditures: \$701-\$1,000	93	1.7%	39
Avg monthly credit card expenditures: \$1,001+	205	3.8%	41
Did banking online in last 12 months	721	13.3%	38
Did banking on mobile device in last 12 months Paid bills online in last 12 months	208	3.8%	37
Faid bills online in last 12 months	1,076	19.8%	4/

Data Note: An MPI (Market Potential Index) measures the relative likelihood of the adults or households in the specified trade area to exhibit certain consumer behavior or purchasing patterns compared to the U.S. An MPI of 100 represents the U.S. average. Source: These data are based upon national propensities to use various products and services, applied to local demographic composition. Usage data were collected by GfK MRI in a nationally representative survey of U.S. households. Esri forecasts for 2014 and 2019.



Talbot County, GA 14 Talbot County, GA (13263) Geography: County

Deaduat/Consumon Robentian	Expected Number of	Percent of	мр
Product/Consumer Behavior	Adults/HHs	Adults/HHs	MP
Grocery (Adults) Used beef (fresh/frozen) in last 6 months	4,109	75.6%	10
Used bread in last 6 months	5,290	97.4%	10
Used bread in last 6 months Used chicken (fresh or frozen) in last 6 mos		97.4%	10
	3,870		
Used turkey (fresh or frozen) in last 6 mos	1,329	24.5%	13
Used fish/seafood (fresh or frozen) in last 6 months	3,077	56.6% 84.4%	10
Used fresh fruit/vegetables in last 6 months	4,586		9
Used fresh milk in last 6 months	4,845	89.2%	9
Used organic food in last 6 months	1,106	20.4%	10
Health (Adults)			
Exercise at home 2+ times per week	1,150	21.2%	7
Exercise at club 2+ times per week	253	4.7%	3
Visited a doctor in last 12 months	4,107	75.6%	10
Used vitamin/dietary supplement in last 6 months	2,491	45.8%	8
Home (Households)		07.04	
Any home improvement in last 12 months	763	27.2%	9
Used housekeeper/maid/professional HH cleaning service in last 12			
Purchased low ticket HH furnishings in last 12 months	307	10.9%	7
Purchased big ticket HH furnishings in last 12 months	452	16.1%	7
Purchased bedding/bath goods in last 12 months	1,517	54.1%	10
Purchased cooking/serving product in last 12 months	602	21.5%	8
Bought any small kitchen appliance in last 12 months	440	15.7%	7
Bought any large kitchen appliance in last 12 months	348	12.4%	9
Insurance (Adults/Households)			
Currently carry life insurance	2,403	44.2%	10
Carry medical/hospital/accident insurance	2,955	54.4%	8
Carry homeowner insurance	2,226	41.0%	8
Carry renter's insurance	226	4.2%	5
Have auto insurance: 1 vehicle in household covered	906	32.3%	10
Have auto insurance: 2 vehicles in household covered	647	23.1%	8
Have auto insurance: 3+ vehicles in household covered	575	20.5%	9
Pets (Households)			
Household owns any pet	1,688	60.2%	1
Household owns any per	667	23.8%	10
Household owns any dog	1,469	52.4%	13
	1,405	52.470	-
Psychographics (Adults)			
Buying American is important to me	3,141	57.8%	1
Usually buy items on credit rather than wait	661	12.2%	10
Usually buy based on quality - not price	956	17.6%	
Price is usually more important than brand name	1,774	32.6%	11
Usually use coupons for brands I buy often	1,089	20.0%	10
Am interested in how to help the environment	1,167	21.5%	13
Usually pay more for environ safe product	706	13.0%	10
Usually value green products over convenience	745	13.7%	13
Likely to buy a brand that supports a charity	2,112	38.9%	1
Reading (Adults)			
Bought digital book in last 12 months	203	3.7%	
Bought hardcover book in last 12 months	994	18.3%	
Bought paperback book in last 12 month	1,412	26.0%	
Read any daily newspaper (paper version)	1,689	31.1%	1
		20.6%	
Read any digital newspaper in last 30 days	1,118		(

Data Note: An MPI (Market Potential Index) measures the relative likelihood of the adults or households in the specified trade area to exhibit certain consumer behavior or purchasing patterns compared to the U.S. An MPI of 100 represents the U.S. average. Source: These data are based upon national propensities to use various products and services, applied to local demographic composition. Usage data were collected by GfK MRI in a nationally representative survey of U.S. households. Esri forecasts for 2014 and 2019.

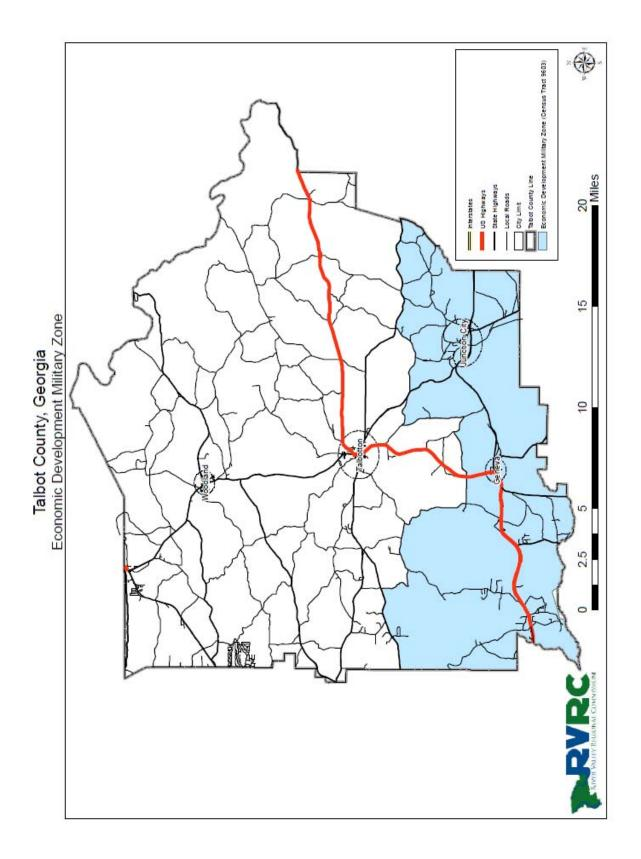


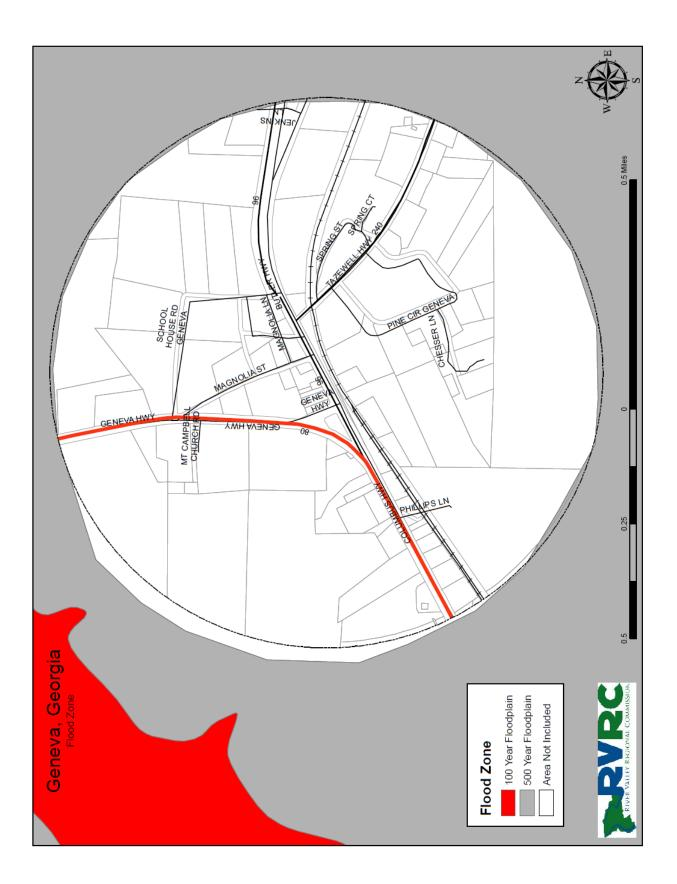
Talbot County, GA 14 Talbot County, GA (13263) Geography: County

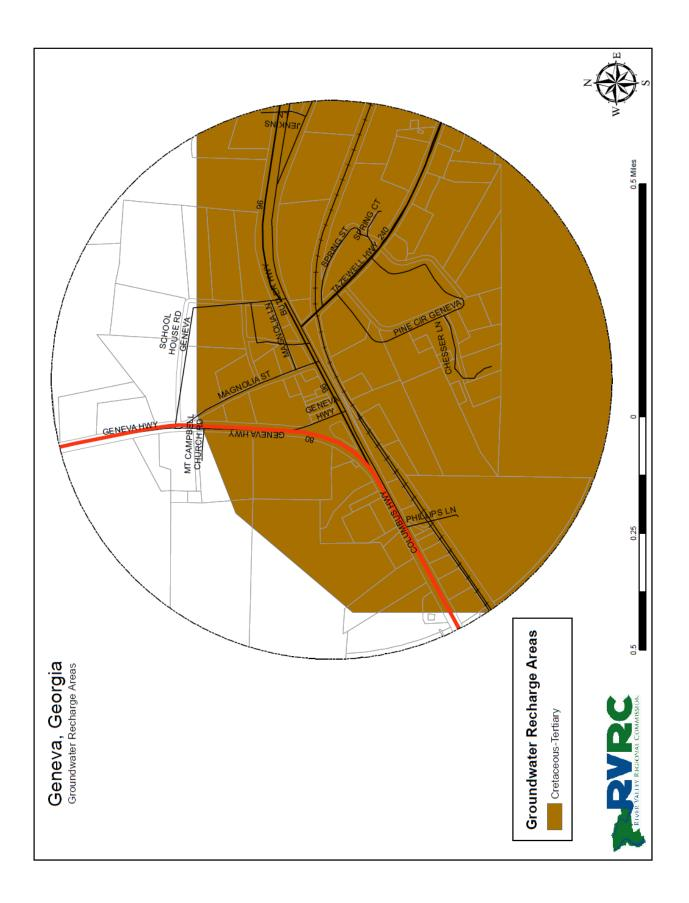
Product/Consumer Behavior	Expected Number of Adults/HHs	Percent of Adults/HHs	MPI
Restaurants (Adults)	Adults/ HHS	Adults/ HHS	MPI
Went to family restaurant/steak house in last 6 months	3,703	68.1%	90
Went to family restaurant/steak house in last 6 months Went to family restaurant/steak house: 4+ times a month	1,331	24.5%	85
Went to fast food/drive-in restaurant in last 6 months	4,839	24.5%	99
Went to fast food/drive-in restaurant 9+ times/mo	2,193	40.4%	100
Fast food/drive-in last 6 months: eat in		40.4%	92
	1,815	33.4% 5.9%	
Fast food/drive-in last 6 months: home delivery	321		75
Fast food/drive-in last 6 months: take-out/drive-thru	2,732	50.3%	107
Fast food/drive-in last 6 months: take-out/walk-in	647	11.9%	61
Television & Electronics (Adults/Households)			
Own any e-reader/tablet	537	9.9%	47
Own any portable MP3 player	1,107	20.4%	61
HH owns 1 TV	611	21.8%	108
HH owns 2 TVs	691	24.6%	94
HH owns 3 TVs	517	18.4%	86
HH owns 4+ TVs	596	21.2%	108
HH subscribes to cable TV	821	29.3%	58
HH subscribes to fiber optic	24	0.9%	13
HH has satellite dish	1,499	53.4%	209
HH owns DVD/Blu-ray player	1,577	56.2%	91
HH owns camcorder	244	8.7%	56
HH owns portable GPS navigation device	464	16.5%	60
HH purchased video game system in last 12 mos	120	4.3%	46
HH owns Internet video device for TV	65	2.3%	53
Turned (Adulta)			
Travel (Adults) Domestic travel in last 12 months	1,611	29.6%	59
	378	7.0%	
Took 3+ domestic non-business trips in last 12 months			56
Spent on domestic vacations in last 12 months: <\$1,000	413 228	7.6%	68 70
Spent on domestic vacations in last 12 months: \$1,000-\$1,499	228		
Spent on domestic vacations in last 12 months: \$1,500-\$1,999		1.7%	49
Spent on domestic vacations in last 12 months: \$2,000-\$2,999	113		54
Spent on domestic vacations in last 12 months: \$3,000+	118	2.2%	40
Domestic travel in the 12 months: used general travel website	186	3.4%	49
Foreign travel in last 3 years	410	7.5%	32
Took 3+ foreign trips by plane in last 3 years	87	1.6%	37
Spent on foreign vacations in last 12 months: <\$1,000	93	1.7%	41
Spent on foreign vacations in last 12 months: \$1,000-\$2,999	55	1.0%	33
Spent on foreign vacations in last 12 months: \$3,000+	73	1.3%	27
Foreign travel in last 3 years: used general travel website	126	2.3%	42
Nights spent in hotel/motel in last 12 months: any	1,376	25.3%	61
Took cruise of more than one day in last 3 years	243	4.5%	51
Member of any frequent flyer program	260	4.8%	29
Member of any hotel rewards program	272	5.0%	35

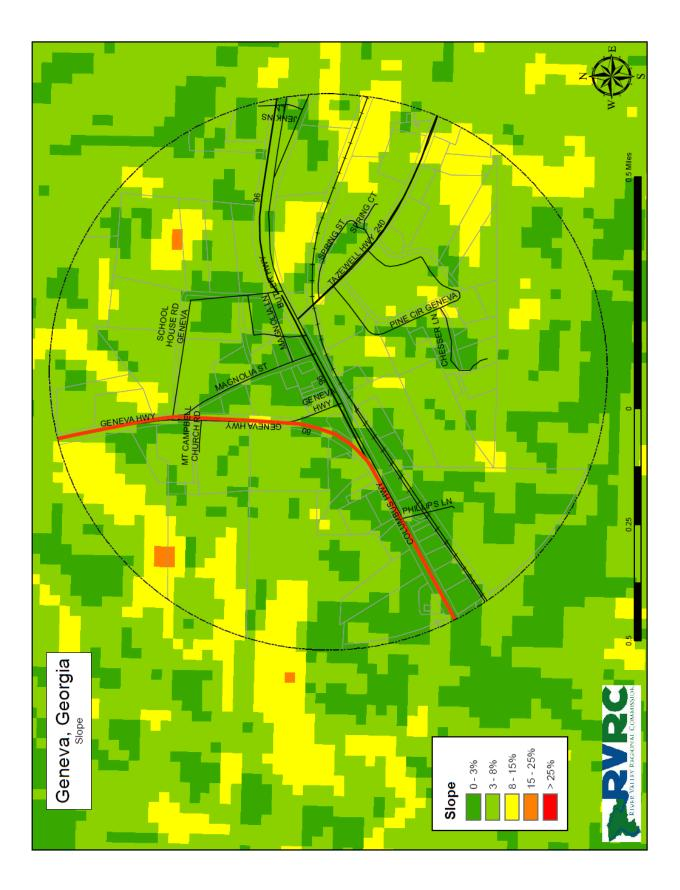
Data Note: An MPI (Market Potential Index) measures the relative likelihood of the adults or households in the specified trade area to exhibit certain consumer behavior or purchasing patterns compared to the U.S. An MPI of 100 represents the U.S. average. Source: These data are based upon national propensities to use various products and services, applied to local demographic composition. Usage data were collected by GfK MRI in a nationally representative survey of U.S. households. Esri forecasts for 2014 and 2019.

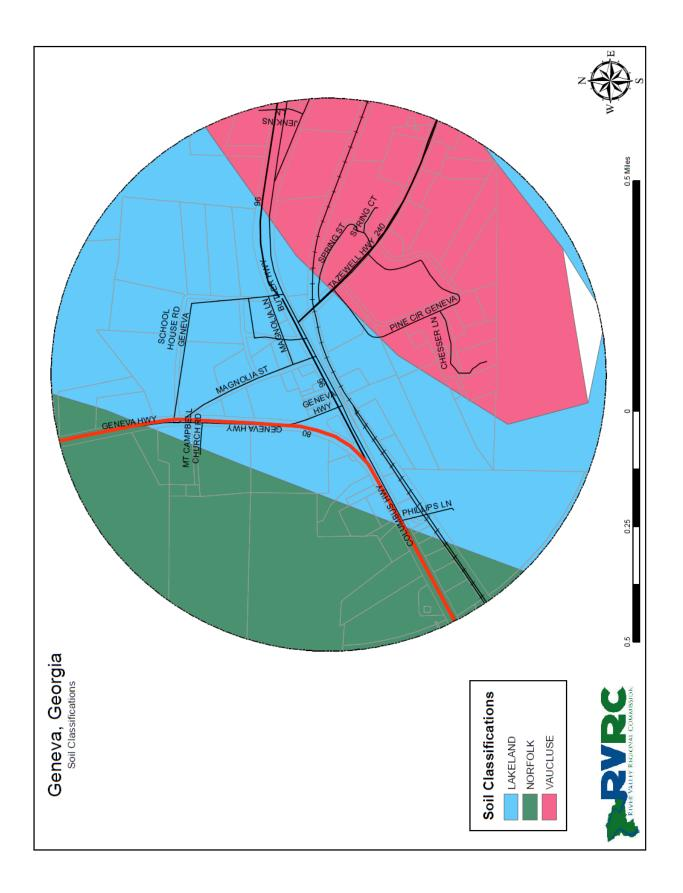
Appendix: Maps

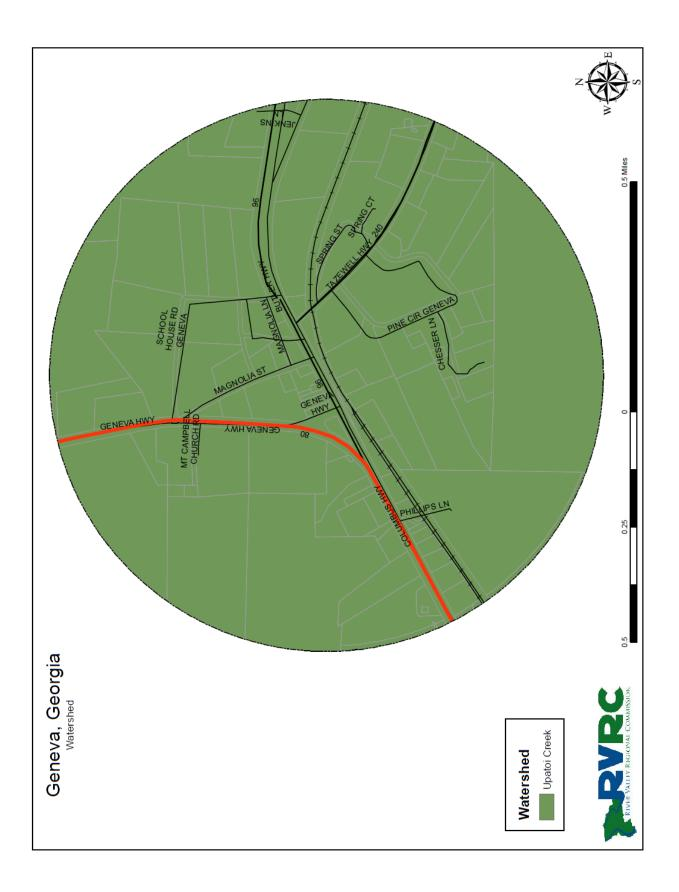


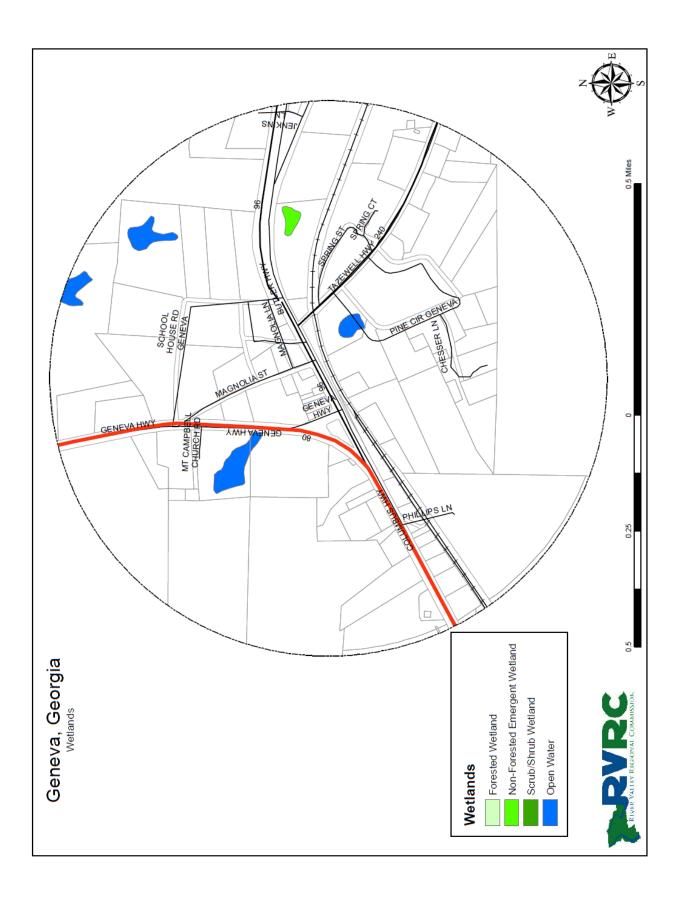












Appendix: Creative Work Session

# Talbot County Comp Plan 2015GENEVAJUNCTION CITY• TALBOTTON• WOODLAND

### **Talbot County High School Creative Work Session 1**

Existing Means of Transportation Car School bus Walking/Jogging Talbot County Transit

<u>Desired Means of Transportation</u> Bus Taxi

<u>Current Activities</u> Sports Parties/hanging out with friends Walking Hunting/Fishing Horseback riding Studying Sleeping Riding 4-wheelers Going to the Big Chic

Potential Activities Movies Swimming Skating/Skate Park Bowling Teen Center Grocery Store4 YMCA/Gym Walmart Shopping Center Restaurants—all economic levels Obstacles to Potential Activities Abandoned houses/buildings Crime Money for the people/government Absentee property owners Community Support for schools Better policing Vacant/undeveloped property Better maintained roads/buildings Better community leadership Not enough rental properties Grocery Store

#### **Comprehensive Plan**

# **Talbot County Comp Plan 2015**

Talbot County High School Creative Work Session 2

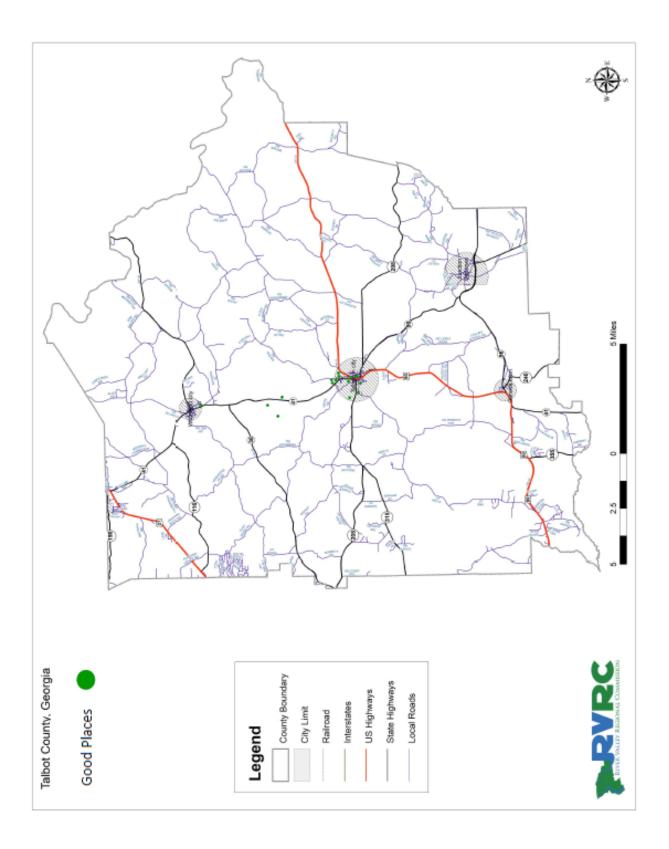
GENEVA • JUNCTION CITY • TALBOTTON

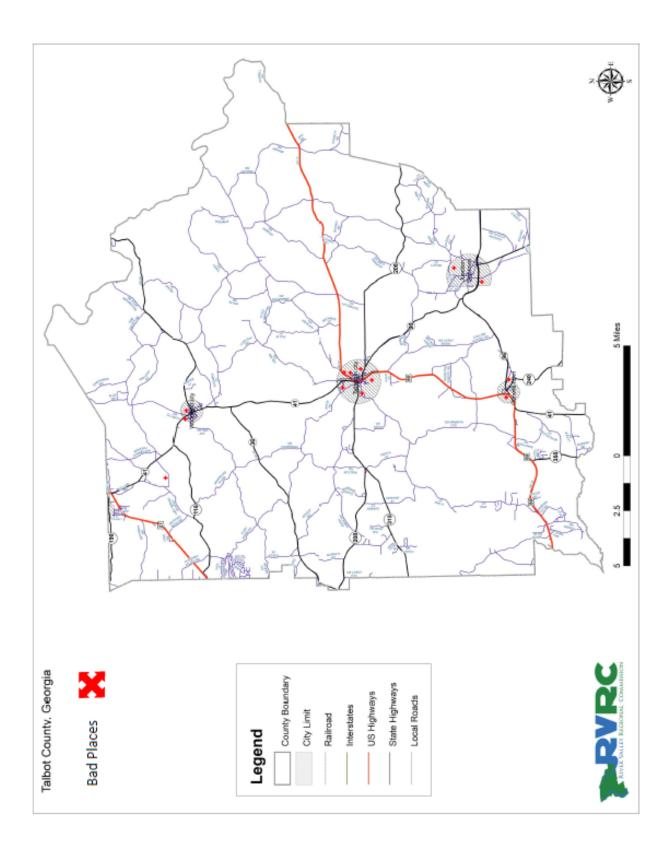
<u>What makes this building good?</u> School—education Church—helps you make good decisions Senior Center—Place for people to go to be active and social Rec Center—Place for people to go to do activities Doctor/Dentist— Store—get necessities Socialize


What makes this building bad? No businesses Abandoned buildings Potholes in roads Nuisance properties not cleaned-up Perception of crime—loitering Rec Center—not maintained/not many activities/closed when you want to go Perception of crime—better policing/crime prevention Medical Office—hours need to be extended

What makes this building important? Medical Facility— School and Library—education Rec Center—keep teenagers out of trouble Bank—employment center/a place for people to keep and get money Post Office—mail Transit Bus—reliable transportation Park—a place for kids to play Courthouse—judicial system at work Rehabilitated buildings—ready for business

WOODLAND








# Geneva, Georgia





**Comprehensive Plan** 

**Appendix: Public Hearings and Public Meetings** 

•		i will hold nmission ehensive	brief the e suggee- submitted the con- hort Term nd a final portion of	to provid- d employ- ity or age. Lage shall 706-665- boum with	
	5	Talbot County and the cities of Geneva. Junction City, Talbotton and Woodland will hold a joint public meeting on Monday, February 2 at 6:00 p.m. at the Board of Commission office located at 74 West Monroe Street, Talbotton, GA 31827 to review Comprehensive Plan Update activities and a schedule of completion.	The public is invited to attend this meeting. The purpose of this meeting is to brief the community on the corritents of the plan, provide opportunity for residents to make suggestions, additions or revisions, and notify the community of when the plan will be submitted to the Regional Commission for Review. We will receive community comments on the contents of the Comprehensive Plan, which includes the Future Land Use Map, Short Term Work Program Report of Accomplishments, a new Short Term Work Program and a final list of Issues and Opportunities and Goals and Objectives as well as any other portion of the plan to be submitted to the Regional Commission and the state.	Talbot County, Geneva, Junction City, Talbotton and Woodland is committed to provid- ing all persons with equal access to its services, programs, activities, education and employ- ment regardless of race, color, national origin, religion, sex, familial status, disability or age. Persons with special needs relating to handicapped accessibility or foreign language shall contact the Talbot County Clerk. The County clerk, Carol Ison, can be reached at 706-665- 3220. For more information about the public hearing, please contact Allison Slocum with the River Valley Regional Commission at 706-256-2910.	-
	PUBLIC MEETING	y, Talbotton a p.m. at the F A 31827 to re	rpose of this unity for resid of when the a community Future Land ort Term Wo ives as well a rud the state.	d Woodland ns, activities, sex, familial s cessibility or cessibility or please conta please conta 0.	
+{ lesto	EIM	, Junction Cit ary 2 at 6:00 Talbotton, G/ ompletion.	The public is invited to attend this meeting. The purpose of this community on the contents of the plan, provide opportunity for resis tions, additions or revisions, and notify the community of when the to the Regional Commission for Review. We will receive community tents of the Comprehensive Plan, which includes the Future Land Work Program Report of Accomplishments, a new Short Term Wo list of Issues and Opportunities and Goals and Objectives as well the plan to be submitted to the Regional Commission and the state.	Talbot County, Geneva, Junction City, Talbotton and ing all persons with equal access to its services, program ment regardless of race, color, national origin, religion, se Persons with special needs relating to handicapped acc contact the Talbot County Clerk. The County clerk, Carol 3220. For more information about the public hearing, p the River Valley Regional Commission at 706-256-2910.	
	IIC	Talbot County and the cities of Geneva, Junction a joint public meeting on Monday, February 2 at 6: office tocated at 74 West Monroe Street, Talbotton, Plan Update activities and a schedule of completion.	end this mee the plan, pro- and notify the or Review. W Plan, which i omplishment es and Goals es and Goals	unction City, ass to its serv r, national or elating to hat elating to hat erk. The Cour about the pul mmission at	
22, 2015	<b>N</b>	and the citie eting on Mor 74 West Mor tites and a s	invited to att a contents of r revisions, a commission fi prehensive 1 eport of Acc Opportunitie bmitted to th	y, Geneva, J th equal acco of race, colo ocial needs n t County Cle information d Regional Col	
JANUARY	PI	albot County it public mee blocated at 7 Update activ	he public is runnity on the additions o e Regional C of the Com c Program R f Issues and alan to be sul	lalbot County II persons wi t regardless ons with spe act the Talbo 0. For more River Valley I	
TALBOTTON NEW ERA - THURSDAY, JANUARY 22, 2015		a joit office Plan	T comments to the tents Word list o	Person 322 322 the	
W Era - J	SION SION	APE and tools	strane Teek	2191	
OTTON NE	LANCE SELECTION Vaid Emboration Later Sale, sub-	NE 2015 FORD ESCAPE ost and	北山山区部	File Needs Call File Needs Call File File File 1011 h 706-648-21	
TALE	Test.	2015 F	An and the desire of the terms of the desire	le Needs N F 1 n - 706-64	
Page 2-A		N	as low	E LION	
$\mathbf{P}_{\mathbf{s}}$					2

**92** 

**Comprehensive Plan** 

Geneva

Tablot County and Cohes Comprehensive plan 157 Public Harring. 6:00 p. M.D. Public Heaving Attendeds Mame Jonry & anove Loono 200 865-8482 Jame Harris J. 404 245-7400 Jim Friberg 706-582-6175 harry Lie 766-601- 3394 Lee Benefield 478-952 - 0014 Jyschosky (706) 5826087 Betty Ainder Jehnster (706) 582-6115 Variere Neuero 106 329-8764 Nociard 1978 y Mart. Jon



# Talbot County Comp Plan 2015 GENEVA • JUNCTION CITY • TALBOTTON • WOODLAND

### AGENDA

Talbot County and Cities Comprehensive Plan Work Session May 7, 2015 Talbot County Chamber of Commerce 6:00 p.m.

Develop Community Needs and Opportunities Review 2010 Issues and Opportunities List Review Findings from Central High School Creative Work Session Review Supplemental Planning Recommendations Discuss 2015 Needs and Opportunities

Develop Community Goals Develop Vision Statement List Community Goals Develop Community Policies

Adjourn

# Talbot County Comp Plan 2015 GENEVA • JUNCTION CITY • TALBOTTON • WOODLAND

May 7, 2015

Name Contact Information 1. Charles & Chris Williamson Springs 706-269-3139 Box arol Ison 2. 706-573-1917 tonytama ca yahoo com ONIVA AMAR 3. rainen770 DAOL, Car 451-14 4 Prings bt 5. St W (cray'a) raight 6. the ora Cits @mail\_ Mil 7. POVIO or georce . W. S. lard rodrio 6 8. 9. 10. 11. 12. 13. 14. 15. 16. 17. 18. \_ 19. \_\_\_\_\_ . 20.

Page 8-A

H 680 TALBOTTON NEW ERA - THURSDAY, MAY 14, 2015

# **Upcoming Events of Interest**

#### Class of '66 Reunion

The 1966 Class of Ruth Carter High School will be celebrating their 50th Class Reunion with a Cruise April 2016. If interested, please contact Myrtlene Trice Perryman at (404)349-5225 or email myrtlenep@yahoo.com.

#### **TCSAA** Anniversary

Talbot County Schools Alumni Association (TCSAA) is gearing up for its 10th year reunion; June 12 thru 14 2015. This event will include meet & greet (6/12/15), parade & dinner dance (6/13/15) and breakfast (6/14/15). All events with the exception of the parade will be held at the Columbus Convention & Trade Center.

We are excited about this special occasion and need your help in making sure of its success. Make sure you tell your family members, classmates, friends (etc.) We have updated information under our face book page: Darryl Copeland Talbot County Schools Alumni Association for your up to date viewing.

#### VBS at Geneva Bapt.

Geneva Baptist Church located at 25 Magnolia Street in Geneva (706-269-3619 www:genevabaptistchurch.org) invites all children ages 3-4 that have not attended school and children who have completed PreK through the 6th grade (as of 6-1-2015) to Vacation Bible School June 14 at 5 to 8 p.m. and June 15th thru June 17th from 9 a.m. to noon. Register: at the church, by phone, or on-line.

#### Library Board Meets

The Talbot County Library Board of Trustees will meet at the Talbot County Library on Thursday, May 14 at 6 pm. The public is welcome to attend.

The Pine Mountain Regional Library Board of Trustees will meet at the Manchester Public Library on Thursday, May 21 at

6:30 pm. The public is welcome to attend.

#### VBS at Calvary

Pastor Greg Upshaw and the Calvary Baptist Church in Manchester will host Vacation Bible School June 1 through June 5 at 6 p.m. each evening.

#### Men's Day at Calvary

Calvary Baptist Church in Manchester will be hosting Men's Day on Sunday, June 7 at 2 p.m. The Rev. Ricky Wright of Junction City Baptist Church will be bringing the message.

#### Friends and Family

Calvary Baptist Church in Manchester will hold a Friends and Family Day on June 13 at 6:30 p.m. The guest speaker will be Pastor Anthony Melson of Behtal Heard Baptist Church. Everyone is invited.

#### CHS Class of 1979

Central's Class of 1979 will meet to make reunion plans on Saturday, May 16, 2015 in the Central cafeteria at 4:00 p.m. The Central cafeteria is located at 945 North Washington Avenue, Talbotton, GA. For more information, call 678-544-7571.

#### CHS Class of 1979

Central's Class of 1979 will meet to make reunion plans on Saturday, May 16, 2015 in the Central caleteria at 4:00 p.m. The Central cafeteria is located at 945 North Washington Avenue, Talbotton, GA. For more information, call 678-544-7571

#### Ordination Services

Pastor Sherry Jones and Rockola Ministries, Woodland GA will observe Deacon-Ordination Services for Brother James Willis on Sunday, May 24th, at 11:30 am. Guest speaker will be Rev. Alfred Bunkley. You are cordially invited to share in this blessed occasion.

#### Pastor Anniversary

Announcing the 18th Anniversary Celebration of Pastor Aaron Williams the 2nd week of June at the Shiloh Missionary Baptist Church on GA Hwy 116, Shiloh, GA.

A Pre-Anniversary Revival will be held Wednesday - Friday, June 10-12 at 7:00 pm. The Messengers for the week are the Sons & Daughters of Shiloh.

The celebration will culminate with worship services on Sunday, June 14, 2015.

Our special guests are:

11:00 am -- Rev. S.T. Curtis and the Spring Hill Community Baptist Church 3:00 pm -- Rev. M. Davis

and the Greater Ephesus Baptist Church For further information,

For further information, please call Charlie Mae Ferrell at 706-325-6607 or Dea. Charlie Worthen at 706-846-3094.

#### Comp Plan Workshop

The next 2015 Talbot County Comprehensive Plan Workshop meeting with the River Valley Regional Commission will be held May 21, 2015 at 6:00 pm at the Talbot County Chamber of Commerce Building at 95 Washington Avenue in Talbotton, GA.

This goals set for this work session are to continue developing a vision statement for each community in Talbot County and to discuss community land use and developing future land use maps for each community.

The Comprehensive Plan meetings are open to the public and all Talbot County residents are invited to attend.

#### FDR State Park

Junior Ranger Camp has been set for 8 a.m. to 8 p.m. Wednesdaythrough Friday, June 3-5. Held Open to children ages eight to 12. Activities include swimming, art projects, camp ties. There is a fee of \$75 per participant. For more information contact the state park office.

Programs at F.D. Roosevelt State Park are open to the public and while many are free, there is a \$5 parking fee.

For more information about any of the programs, call 706-663-4858.

F.D. Roosevelt State Park is located near Pine Mountain.

Email news to: john@starmercury.com or fax to (706) 846-2206.

To contact The Talbotton New Era call (706) 846-3188, Items may be faxed to (706) 846-2206. Please do not fax photographs.

Sorry no flyers or items written in all capital letters accepted. Please do not indent or double space between paragraphs and sentences. The New Era does not accept PUB documents. All photographs must be in jpeg format. All photographs must be sent as jpeg files and as high resolution.

Please do not place photographs in Word documents.





# **Comprehensive Plan Meeting**

at

Talbot County Chamber of Commerce Building Talbotton, GA May 21, 2015 at 6:00 p.m.

> Topics to be Discussed: Community Land Use

# Talbot County Comp Plan 2015GENEVAJUNCTION CITY• TALBOTTON• WOODLAND

### AGENDA

Talbot County and Cities Comprehensive Plan Work Session May 21, 2015 Talbot County Chamber of Commerce 6:00 p.m.

Develop Vision Statement List Community Goals Develop Community Policies

Discuss Land Use Issues and Opportunities Review Existing Land Use Maps Develop Future Land Use Maps

Adjourn

# Talbot County Comp Plan 2015 GENEVA • JUNCTION CITY • TALBOTTON • WOODLAND

May 21, 2015

Name Contact Information george. W. Steuber 4. Cive mail. mil George Steuber 1. LAMAR tonylamave YAhoo.com 2. ON MOWOld 706-566-0653 (cell) 3. Johnay 706-275-257 4 Dens 7010-269-3113 706-570-19/06 6. 229 -314-5679 41.11.A 406 329-8764 288 ord 8 106-513-3687 bass 1951@ 9. AINP 155 706-573-8183 gmail.com 10 706-665-3220 tallotcocarolepstel.net 11. ean 706-674-2200 12. 706-674-2700 13. 14. Jank 706-566-2820 15. 16. 17. 18. 19. 20.

TALBOTTON NEW ERA - THURSDAY, MAY 28, 2015

## round "The Springs" By Marjorie Howard

#681

ioner Meeting 6pm Ication Workshop

mprehensive Plan

Class of 2015

Ħ

i, the daughter of Anderson of Box cross the stage in ed her diploma as ly among the Top lass. ed # 4 in her class

her brother, Jak

daughter of Box Springs resident, Ms. Jennifer Rainey, graduated from Kindergarten last week in a ceremony with a Hawaiian Luau theme. The kids had a great time at the ceremony and the party afterward. They showed off their diplomas and are

all excited to be going to first grade. Congratulations to our little ones and may GOD bless them and their parents!

Emergency Readiness - CPR/AED Class

If you are interested in attending a CPR/AED class or learning about ways to live healthier and longer, please call 706 587-8730 and leave a message with your name and telephone number. statement for each community.

Don't be left out - come to the meeting and be an active participant in your community's future.

Comprehensive Plan - Voice for Box Springs Box Springs residents, Mr. Sterling Williams and Mrs. Marjorie Howard attend-ed the River Valley Regional Commission's Talbot County Comprehensive Plan meeting held at the Chamber of Commerce Headquarters in Talbotton on May 21, 2015 to discuss proposed land use opportunities for each of the municipalities and unincor-porated areas of Talbot County, including the Box Springer area Box Springs area.

Their goal of the River Valley Regional Commission is to work with the city and county leaders and interested citizens to develop a ten year development and growth plan for our County.

The meetings are free and open to the public.

The next one will be held on June 4, 2015, 6:00 pm at the Chamber of Commerce build-ing in Talbotton.

One of the actions scheduled is to develop a vision statement for each community. Why not be an active participant in shap

ing your community's future?



KEEPING THE STORY ALIVE - Paul Bulloch founded the Old South Farm Museum in 1996 and many folks have learned much about how farming was done many years ago.

# **Real and Rural**

Museum Recalls Days of the Fields and the Farmhouse

EDITOR'S NOTE: This is part one of a two part series about Paul Bulloch of Woodland and his Old South Farm Museum that was pub-lished in the April 29 edition of Farmers And Consumers Market Bulletin.

By MARY CATHERINE CROMLEY

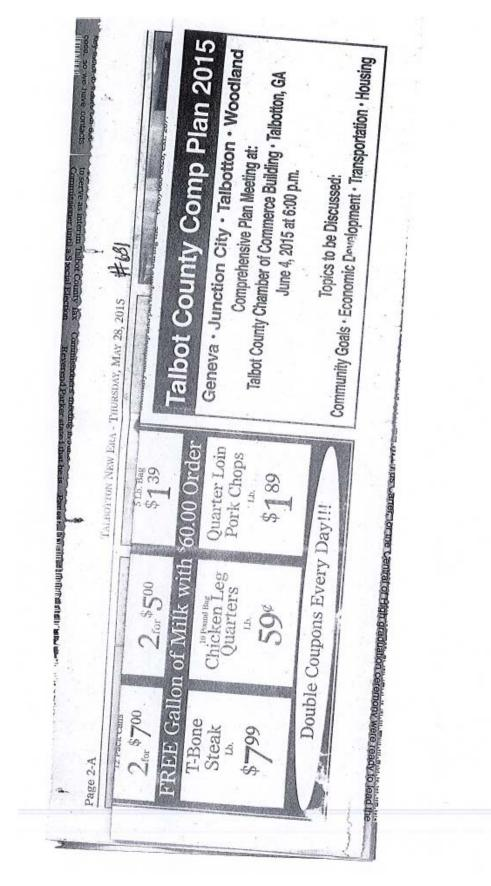
Whether it's the Roaring Twenties or the Swinging Sixties, most everyone feels the pull of a decade past that they were born too late to enjoy.

Something about the pictures, stories and clothes



GLANCE INTO THE PAST - Paul Bulloch points to sev-

**Comprehensive Plan** 



**Comprehensive Plan** 

Geneva

# **Talbot County Comp Plan 2015**

GENEVA • JUNCTION CITY • TALBOTTON • WOODLAND

June 4, 2015

Contact Information 706-573-1917 Name tony AMARQ VANOO. COM 1. 7do-1 enheim emsn. Com NU450 706-741-1076 Leigh-evenheimems, com ranhaim 3. 706-570-1966 pitts6 Baol. ph. 706 329-8764. M. howard. Talbot@gnail.com DLOArd SIVO LASE JOHNSON) 106-587-1859 Islade J39@ hotmail.com LAMAR (706)665-2433 TA / botton BA. 31627 7. 706/577-9396 Valley Healthcare ANG aval 126 566 8315 14Aell Higginbethan 406- 566- 2820 10. Tou 11. <u>George Steuber</u> 12. D. RAINES Jourdan John 706-573-3687 13. 14. 15. 16. 17. 18. 19. 20.

Page 2-A

# 647

TALBOTTON NEW ERA - THURSDAY, JULY 23, 2015

# Paschal Lodge School Supply Give

The Frances Williard Chapter #400 OES and Paschal Masonic Lodge #303 is sponsoring the annual School Supply Giveway.

The event will be held on Saturday, July 25 at 10:30 a.m. at the Masonic Lodge in Talbotton. The Lodge is located across from the Talbot County Department of Family and Children Services office.

There will be free food and school sup-

plies for children in grades kindergarten through 12th grade.

Please bring your children with you to the event.

### Food Distribution

Tri-City Housing Authority in partnering with Feeding the Valley will be distributing

**Public Meeting** 

Talbot County and the cities of Geneva, Junction City, Talbotton and Woodland will hold a joint public meeting on Thursday, August 6 at 6:00 p.m. at the Board of Commission office located at 74 West Monroe Street, Talbotton, GA 31827 to review a draft Comprehensive Plan Update.

The public is invited to attend this meeting. The purpose of this meeting is to brief the community on the contents of the plan and provide opportunity for residents to make suggestions, additions or revisions to the draft Comprehensive Plan Update. We will receive community comments on the contents of the Comprehensive Plan, which includes the Future Land Use Map, Community Work Program Report of Accomplishments, a new Community Work Program and a final list of Issues and Opportunities and Goals and Objectives as well as any other portion of the plan to be submitted to the Regional Commission and the state.

Formal written comments on the draft Comprehensive Plan Update will be accepted until August 17, 2015 at the following address:

River Valley Regional Commission ATTN: Talbot County Comprehensive Plan P.O. Box 1908 Columbus, GA 31902-1908

Talbot County, Geneva, Junction City, Talbotton and Woodland is committed to providing all persons with equal access to its services, programs, activities, education and employment regardless of race, color, national origin, religion, sex, familial status, disability or age. Persons with special needs relating to handicapped accessibility or foreign language shall contact the Talbot County Clerk. The County Clerk, Carol Ison, can be reached at 706-665-3220. For more information about the public hearing, please contact Allison Slocum with the River Valley Regional Commission at 706-256-2910. 300 free food boxes on Wedr 12, 2015. Participants should a.m. to sign in. Boxes are di first come, first served basis.

Tri-City Housing Authori 33 A Martin Luther King Jr., For more information call 706

### Pastor Needed

Greater St. Phillip Metho Talbotton, Georgia is seekin; interested parties please send and/or letter of interest to Talbotton, Georgia 31827. For tion contact Deacon Kevin B 741-6370 or Deacon Sharon Mc 9659.

### **Church Anniver**

Come Out and Help "CHOS their 1st Anniversary on Aug 1s Grove Church in Manchester

Chosen started a movem Jesus Army Movement. JAM of youths and young adults froi es and movements united to forth an awakening of hearts i see the move and power of C be a night of Praise, Worship an It will be an opportunity to presence of God. Our prayer Family, Friends and communi ened and hungry for God by b encounter Jesus.

Please email Choser sen2jam@gmail.com for furthe

### **Church Anniver**

New Birth Church would every body that can tell somet goodness of The Lord. It will July 31, 2015, at 7:30 pm Satur morning at 10:00 am / for a da and Blessings Sunday aug. 2 20 at 80 holt Road under the direc Victoria johnson at New Birth spread the word. We need to s place.

### **Review Panel to**

The Citizens Review Panel Valley Region created Transportation Investment Ac meet August 18, 2015 at 10:30 a. Valley Regional Commission Ic Second Avenue, Columbus, G purpose of the meeting is t progress of projects included in Investment list for th Transportation Special Durneed

# Talbot County Comp Plan 2015 GENEVA • JUNCTION CITY • TALBOTTON • WOODLAND

#### August 6, 2015

Name	Contact Information
1. Leigh Ann Erenheim	706-741-1076
2. Russ Evenheim	706-741-1073
3. SLADE JOHNSON	706 587 1859
4. TONY D. LAMAR	706-573-1917
5. Dr. PAILES TORDAN	706-513-3687
6. July 2. Mon	706-256-2910
7. Carol Ison	706.665.3220
8. Pam Jordan	706-570-1966
9. Paul Ugguboth	706-665-8334
10 U/J	
11	
12	
13	
14	
15	
16	
17	
18	
19	
20	

**Appendix: Leadership Team and Stakeholders** 

Name	Community, Position
Leigh Ann Erenheim	Talbot, EMA
Russ Erenheim	Talbot, EMA
Tony Lamar	Talbotton, Mayor
Joe S. Johnson, Jr.	Talbot, Dev. Auth.
Raines Jordan	Talbot, BOC
Ben Brogdon	Talbot, Fire Chief
Pam Jordan	Talbot, Chamber
George Steuber	
Knox Blackmar	Ft. Benning Talbotton, City Council
Marjorie Howard	Talbot, Elect. Official
Thomas Whisnant	Geneva, Mayor
Vicky Weaver	Woodland, City Clerk
•	Chatt Fall Line Part.
LuAnn Craighton	
Sandra Higginbotham	Talbot, County Mgr.
Carol Ison	Talbot, County Clerk
Joretha Ryles	Talbot, Planning Comm.
Barbara Jones	Junction City, City Council
Jennifer Findley	Talbotton, City Clerk
Dot Bass	Talbot Family Connections
Jennifer Rainey	Citizen
Kenneth Parker	Citizen
Tony Evans	Citizen
Anna Evans	Citizen
James Harris, Jr.	Citizen
Jim Friberg	Citizen
Larry Lee	Citizen
Lee Benefield	Citizen
Betty Jyockosky	Citizen
Linda Johnston	Citizen
Selena Johnes	Junction City, City Council
Pat Smith	Junction City, City Council
Johnnie Owens	Geneva, City Clerk
James Carter	Woodland, Mayor
Brenda Williams	Health Department
Charles Williamson	Citizen
Chris Williamson	Citizen
Sterling Williams	Citizen
Johnny Howard	Citizen
Willis Epps	Citizen
Paul Higginbotham	Talbot, Bldg Official
John Lamar	Talbotton, City Council
Sarah Lang	Valley Healthcare
Jim Tyrell	Citizen
Comprehensive Plan	107