Community Planning Institute

Keeping Main Street Vibrant

Cindy Eidson
Georgia Municipal Association
Georgia Cities Foundation








Enhancing Historic Downtown Canton

Preservation, entrepreneurship, arts and culture, and community-centric activities are cornerstones of economic development within Downtown Canton. Benefiting the entire City, downtown redevelopment creates jobs, attracts investment, increases property values, and generates tourism.

Bricks and Clicks - Newnan













Parklets















Outside Dining







Outside Sidewalk Dining

Review city's ordinance to see if outside dining is allowable and if so, encourage outside sidewalk dining options for restaurants.







Opportunities for Food Trucks













Open Container





Entertainment District


















Trial Results

Restaurant A - 23% increase over 2019

Restaurant B - 7% increase (food sales) and 26% increase (alcohol sales) over 2019

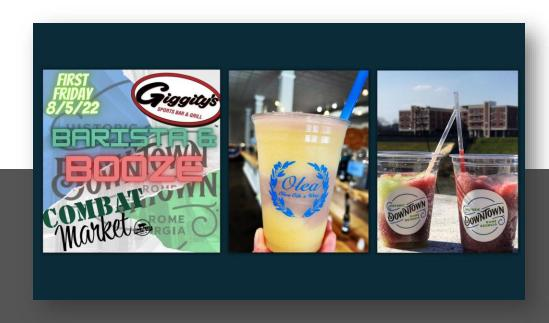




BUSTING THE MYTH

Since we relaxed our alcohol ordinance, alcohol-related arrests have gone down from 2.25/month to 1.25/month

Open Containers = Positive Economic Impact



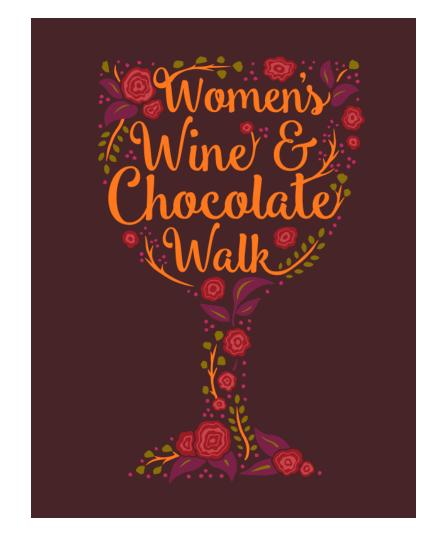
















Downtown Goes Disney





























The Role of Arts and Culture in Equitable Community Development: A Visual Analysis



Add Creative Signage















You absolutely have to have buy-in from the government. And you get that buy-in by having a cohesive vision and implementing it step by step. Without it, you won't have the collaboration you need.

- Ann Ray, Vice Mayor, Hapeville











Thomasville Center for the Arts Thomasville, GA (pop. 18,700)
















SMITTEN ON PAPER

POP UP





5 M 9 U

A TON LOW



THE POP-UP PHENOMENON:

Why It's A Marketing Strategy You Should Definitely Try















Park Space



The rendering below shows Phase IV improvements to Rylander Park. The ideal design would include a large green space that could be used for many different activities. Downtown events could be held here and there would be enough room to accommodate large crowds. The brick patio area would be unaccessible to vehicular thru-traffic, except for utility and supply vehicles. Food trucks could park in these areas, offering a safe and fun place to enjoy gournest street food, read a book, or play on the lawn—right in the heart of downtown American.















Conceptual plans for possible use of the greenspace being purchased by the City of Monroe on S. Madison Avenue. Renderings courtesy of the City of Monroe.

Add Hammocks

- A hammock park is typically attractive to young people and families.
- Provide shade sails to soften area and make it more enjoyable for people.









Trails









Trail systems connect communities and help create a sense of place. The multi-use trail is making your community accessible for both locals and visitors alike and will make the community more marketable for tourism and other forms of economic development and will recruit workforce. In short it will be **transformative**.

Start small and promote the **model mile** (the most eye-catching mile that connects nodes or touches several) to the other nodes: schools, parks, hospitals, neighborhoods, colleges, natural and historical sites.

Consider a field trip to Columbus, Carrollton, Proctor Creek, Arabia Mountain, Conyers, St. Simons, Lagrange to see how those systems, also designed and built by Kaizen Collaborative, PATH Foundation and Nature Bridges, are thriving.

West of Atlanta, the Silver Comet Trail plans to double its 61 miles. This is expected to bring more than 500,000 new tourist visits and \$30 million in new spending to the area.



Connecting Trails to Town

Connect the trail to town! It's the cash registers in town that allow trails to drive an economic impact with lodging/dining.

Trails will offer connectivity across town, but make sure as a local trail explorer that it touches the places you need to go:

- neighborhoods
- schools
- parks
- shops
- attractions and
- work and home

Swamp Rabbit Trail in Greenville, SC does a great job of connectivity and wayfinding. Consider a field trip and see example next slide.
















Rockmart Amphitheater connecting to the Comet Trail and Downtown



Calhoun/Gordan County Rivers to Ridge Master Trail Plan

Activate Water Trail Efforts



Altamaha River Water Trail - 138 miles

GA Coast Ocmulgee River Water Trail – 240+ miles

Hinson Lower Oconee Water Trail – 143 miles





Improving Infrastructure for Future Demands



Citizens, businesses, and visitors need access to a city's infrastructural network to succeed in your city's goals. Transportation, power supply, gas availability, water and sewer, and digital connectivity are part of building a great network for success.












1st Floor Residential





2nd Floor Residential









Downtown Living

Living Downtown Monroe O Login

Historic Buildings with Modern Amenities





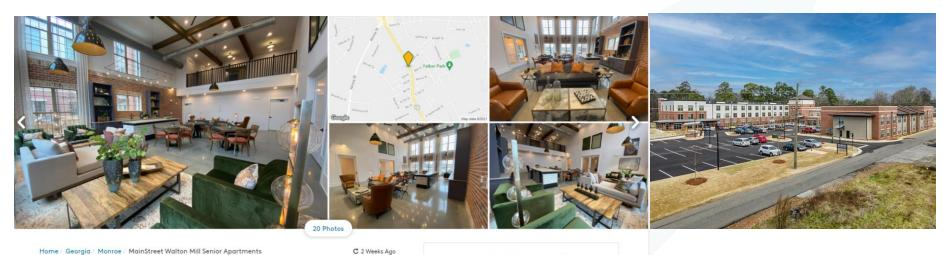
Upper Level Lofts and First Floor Comercial Spaces



It's Your City. Live In It.



MainStreet Walton Mill Senior Apartments



Contact This Property



Think Creatively – Tourist Love New Experiences



















Unique Lodging

Yurts within the state parks, glamping sites in any nature setting, treehouse lodging, railcar lodging and 2nd story downtown lofts in small town America are lodging trends that will set you apart.

Sites to list unique lodging:

- Glampinghub.com
- Tentrr.com
- Airbnb.com

Know what your HMT rate is, who collects it and who isn't collecting it.













RV Parks - Connect to Downtown













HB317

- HB317 went into effect July 1, 2021
- This requires "marketplace facilitators" AirBnB, VRBO, HomeAway, and other short-term vacation rental (STVR) web platforms - to collect and remit both the *local* Hotel-Motel Excise Tax and the *state* \$5 Transportation Fee that had been collected in traditional hotels/lodging establishments
- For most jurisdictions, this will result in newfound HMT revenue in the coming weeks/months
- For some jurisdictions who had been collecting the HMT from property owners, mechanisms will change

Vacant Property Ordinances










Set Policy for Disasters

When is it safe to reopen for visitors (attractions open, staff at work, etc.)?

How do you communicate to the world your "open" status?

How do you repair the destination brand, instill public confidence, encourage positive response/action?

How do you prepare better in future? (What did you learn from this disaster?)





Planning & Migration

- Young, educated employees will seek a less carcentric lifestyle for themselves and their families.
- Trails are becoming an essential component of the effort to retain and attract young residents/workers.
- Employers will follow the work force to towns that get it right.
- Small towns stand to offer the ultimate choice for young millennials as they see the perfect place to live.
- Upgrade school system
- Establish live, work, play, nodes that emulate successful models in large cities





City of Greensboro Oconee Brewing





































GEÖRGIA

economic placemaking
COLLABORATIVE



"PLACEMAKING is how PEOPLE...

collectively and intentionally shaping our World and our future on this planet."

-PROJECT FOR PUBLIC SPACES

















MEET the FACILITATORS



Danny Bivins

Senior Public Service Associate - Carl Vinson Institute of Government



Kaitlin McShea Messich

Public Service Assistant - Carl Vinson Institute of Government



Clark Stancil

Creative Design Specialist - Carl Vinson Institute of Government

Each Community Team is paired up with one of the Collaborative's practitioner Facilitators for the duration of the program.



Katherine Moore

President-Georgia Conservancy



Nick Johnson

Senior Planner -Georgia Conservancy



Ebony Simpson

Planning Outreach & Training Coordinator -Georgia Department of Community Affairs



Annaka Woodruff

ARC Program Manager-Georgia Department of Community Affairs



Program Objectives

PROCESS:

Discovering what a community wants through community-led:

VISIONING

PLANNING

PROJECT DEVELOPMENT

PRODUCT:

Creating **ACTION** and **IMPLEMENTATION** plans for achieving what a community wants beginning with:

ASSET INVENTORY
FIVE PLACEMAKING STEPS



DIVERSITY:

Who is at the table?

EQUITY:

What are the barriers to getting to and staying at the table?

INCLUSION:

Do all feel they belong at the table?

















Meriwether County Gravel Travel









And here it is!! Our city's first crosswalk mural!! A special thanks to The City of Clarkston Mayor & City Council/staff, Georgia State Perimeter Art Program (A huge thank you to the two amazing professors who led this project to success: Professors Lyons Parker-Shockley & Fernando Rochaix, GSU Perimeter talented art students who did an incredible job on the design and painting), the city's community team: Mayor Burks, City Mgr. Qawiy, Dr. Mary Helen O'Connor (GSU Perimeter ...

See more







Cindy Eidson Georgia Municipal Association Georgia Cities Foundation

ceidson@gacities.com

Direct Line: 678-686-6207

Cell: 470-513-5963

