A RESOLUTION OF BURKE COUNTY FOR THE ADOPTION OF THE BURKE COUNTY JOINT COMPREHENSIVE PLAN: 2023-2028

WHEREAS, The Burke County Board of Commissioners, the governing authority of Burke County, GA has prepared the *Burke County Joint Comprehensive Plan: 2023-2028* to replace its prior comprehensive plan and comprehensive plan update and,

WHEREAS, the *Burke County Joint Comprehensive Plan: 2018-2028* was prepared in accordance with the Rules and Procedures of the Georgia Department of Community Affairs; and,

WHEREAS, *Burke County Joint Comprehensive Plan: 2023-2028* has been reviewed by the Central Savannah River Area Regional Commission and the Georgia Department of Community Affairs and found to be in compliance with the "Minimum Standards and Procedures for Local Comprehensive Planning,"

NOW, THEREFORE, BE IT RESOLVED by the Burke County Board of Commissioners that the *Burke County Joint Comprehensive Plan: 2023-2028* is hereby adopted and that a copy of this resolution shall be submitted to the Central Savannah River Area Regional Commission.

Adopted this 12th day of September, 2023

Terri Lodge Kelly, Chairman

Burke County Board of Commissioners

ATTEST:

Merv Waldrop, County Manager

Burke County

A RESOLUTION OF THE TOWN OF GIRARD FOR THE ADOPTION OF The Burke County Joint Comprehensive Plan 2023-2028

WHEREAS, the Girard Town Council, the governing authority of the Town of Girard, GA has prepared the *Burke County Joint Comprehensive Plan 2023-2028* to replace its prior comprehensive plan and comprehensive plan update and,

WHEREAS, the *Burke County Joint Comprehensive Plan 2023-2028* was prepared in accordance with the Rules and Procedures of the Georgia Department of Community Affairs; and,

WHEREAS, the *Burke County Joint Comprehensive Plan 2023-2028* has been reviewed by the Central Savannah River Area Regional Commission and the Georgia Department of Community Affairs and found to be in compliance with the "Minimum Standards and Procedures for Local Comprehensive Planning;"

NOW, THEREFORE, BE IT RESOLVED by the Girard Town Council that the *Burke County Joint Comprehensive Plan 2023-2028* is hereby adopted and that a copy of this resolution shall be submitted to the Central Savannah River Area Regional Commission.

Adopted this 7th day of September, 2023

J. William Cox, Mayor

Town of Girard

ATTEST:

Kimberly H. Reddick, Clerk

Town of Girard

A RESOLUTION OF THE CITY OF KEYSVILLE FOR THE ADOPTION OF The Burke County Joint Comprehensive Plan 2023-2028

WHEREAS, the Keysville City Council, the governing authority of the City of Keysville, GA has prepared the *Burke County Joint Comprehensive Plan 2023-2028* to replace its prior comprehensive plan and comprehensive plan update and,

WHEREAS, the Burke County Joint Comprehensive Plan 2023-2028 was prepared in accordance with the Rules and Procedures of the Georgia Department of Community Affairs; and,

WHEREAS, the Burke County Joint Comprehensive Plan 2023-2028 has been reviewed by the Central Savannah River Area Regional Commission and the Georgia Department of Community Affairs and found to be in compliance with the "Minimum Standards and Procedures for Local Comprehensive Planning;"

NOW, THEREFORE, BE IT RESOLVED by the Keysville City Council that the *Burke County Joint Comprehensive Plan 2023-2028* is hereby adopted and that a copy of this resolution shall be submitted to the Central Savannah River Area Regional Commission.

Adopted this // day of September, 2023

Linda Wilkes-Davis, Mayor

City of Keysville

ATTEST:

Sherell Russ, City Administrator

City of Keysville

A RESOLUTION OF THE CITY OF MIDVILLE FOR THE ADOPTION OF The Burke County Joint Comprehensive Plan 2023-2028

WHEREAS, the Midville City Council, the governing authority of the City of Waynesboro, GA has prepared the *Burke County Joint Comprehensive Plan 2023-2028* to replace its prior comprehensive plan and comprehensive plan update and,

WHEREAS, the Burke County Joint Comprehensive Plan 2023-2028 was prepared in accordance with the Rules and Procedures of the Georgia Department of Community Affairs; and,

WHEREAS, the *Burke County Joint Comprehensive Plan 2023-2028* has been reviewed by the Central Savannah River Area Regional Commission and the Georgia Department of Community Affairs and found to be in compliance with the "Minimum Standards and Procedures for Local Comprehensive Planning;"

NOW, THEREFORE, BE IT RESOLVED by the Midville City Council that the *Burke County Joint Comprehensive Plan 2023-2028* is hereby adopted and that a copy of this resolution shall be submitted to the Central Savannah River Area Regional Commission.

Adopted this 5 day of September, 2023

Wallace Lemons, Mayor

City of Midville

ATTEST:

Sara Kempffer, Clerk

City of Midville

A RESOLUTION OF THE CITY OF SARDIS FOR THE ADOPTION OF The Burke County Joint Comprehensive Plan: 2023-2028

WHEREAS, the Sardis City Council, the governing authority of the City of Sardis, GA has prepared the *Burke County Joint Comprehensive Plan 2023-2028* to replace its prior comprehensive plan and comprehensive plan update and,

WHEREAS, the *Burke County Joint Comprehensive Plan 2023-2028* was prepared in accordance with the Rules and Procedures of the Georgia Department of Community Affairs; and,

WHEREAS, the *Burke County Joint Comprehensive Plan 2023-2028* has been reviewed by the Central Savannah River Area Regional Commission and the Georgia Department of Community Affairs and found to be in compliance with the "Minimum Standards and Procedures for Local Comprehensive Planning;"

NOW, THEREFORE, BE IT RESOLVED by the Sardis City Council that the *Burke County Joint Comprehensive Plan 2023-2028* is hereby adopted and that a copy of this resolution shall be submitted to the Central Savannah River Area Regional Commission.

Adopted this 19 day of September, 2023

Roger Lane, Mayor

City of Sardis

ATTEST:

Jennie Johnson, Clork

City of Sardis

A RESOLUTION OF THE TOWN OF VIDETTE FOR THE ADOPTION OF The Burke County Joint Comprehensive Plan 2023-2028

WHEREAS, the Vidette Town Council, the governing authority of the City of Vidette, GA has prepared the *Burke County Joint Comprehensive Plan 2023-2028* to replace its prior comprehensive plan and comprehensive plan update and,

WHEREAS, the Burke County Joint Comprehensive Plan 2023-2028 was prepared in accordance with the Rules and Procedures of the Georgia Department of Community Affairs; and,

WHEREAS, the Burke County Joint Comprehensive Plan 2023-2028 has been reviewed by the Central Savannah River Area Regional Commission and the Georgia Department of Community Affairs and found to be in compliance with the "Minimum Standards and Procedures for Local Comprehensive Planning;"

NOW, THEREFORE, BE IT RESOLVED by the Vidette Town Council that the *Burke County Joint Comprehensive Plan 2023-2028* is hereby adopted and that a copy of this resolution shall be submitted to the Central Savannah River Area Regional Commission.

Adopted this 27th day of September, 2023

Joseph R. Alley, Mayor Town of Vidette

ATTEST:

Kimberly H. Reddick, Clerk

Town of Vidette

CITY OF WAYNESBORO RESOLUTION NO 2023-09-01

A RESOLUTION OF THE CITY OF WAYNESBORO FOR THE ADOPTION OF The Burke County Joint Comprehensive Plan 2023-2028

WHEREAS, the Waynesboro City Council, the governing authority of the City of Waynesboro, GA has prepared the *Burke County Joint Comprehensive Plan 2023-2028* to replace its prior comprehensive plan and comprehensive plan update and,

WHEREAS, the *Burke County Joint Comprehensive Plan 2023-2028* was prepared in accordance with the 2018 Rules of the Rules and Procedures of the Georgia Department of Community Affairs; and,

WHEREAS, the *Burke County Joint Comprehensive Plan 2023-2028* has been reviewed by the Central Savannah River Area Regional Commission and the Georgia Department of Community Affairs and found to be in compliance with the "Minimum Standards and Procedures for Local Comprehensive Planning;"

NOW, THEREFORE, BE IT RESOLVED by the Waynesboro City Council that the *Burke County Joint Comprehensive Plan 2023-2028* is hereby adopted and that a copy of this resolution shall be submitted to the Central Savannah River Area Regional Commission.

Adopted this 18th day of September, 2023

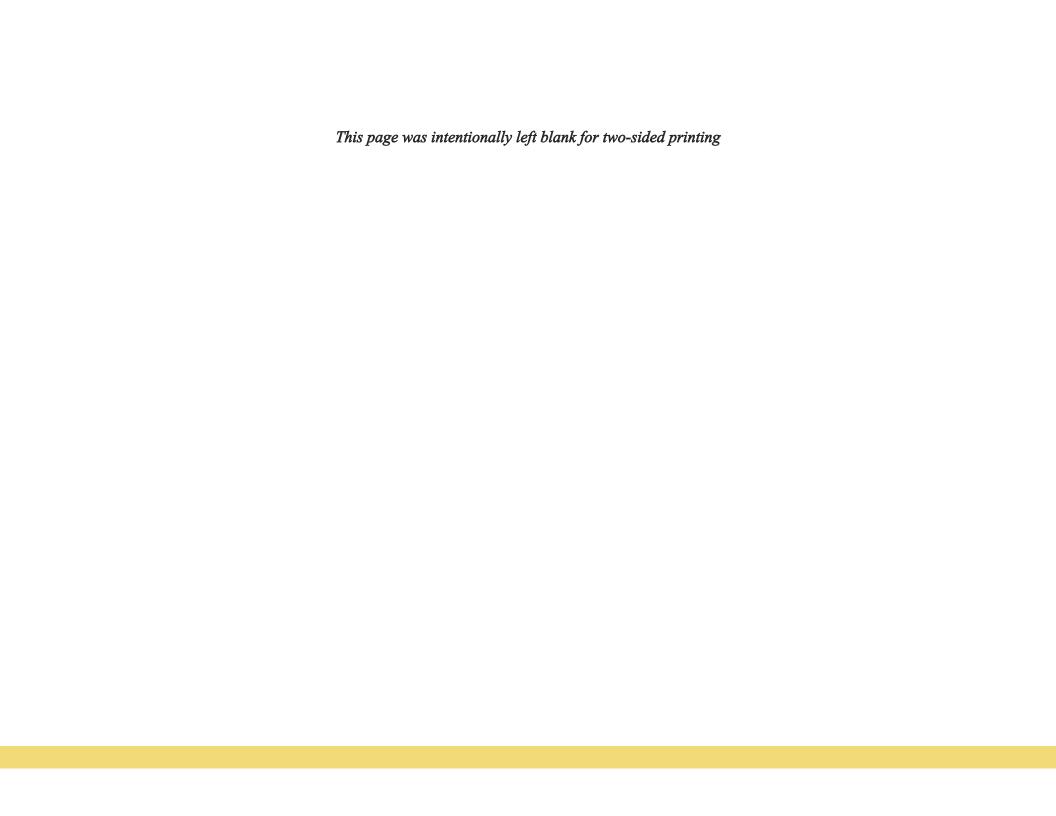
William B. Tinley, Mayor City of Waynesboro

ATTEST:

Valerie Kirkland, City Manager

City of Waynesboro





BURKE COUNTY JOINT COMPREHENSIVE PLAN: 2018-2028

PREPARED FOR:

The Chairman and Burke County Board of Commissioners Burke County P.O. Box 89 Waynesboro, Georgia 30830 Adopted: September 12, 2023

The Mayor and City Council Town of Girard P.O. Box 10 Girard, Georgia 30426 Adopted: September 7, 2023

The Mayor and City Council City of Waynesboro 628 Myrick Street Waynesboro, Georgia 30830 Adopted: September 18, 2023 The Mayor and City Council City of Keysville P.O. Box 159 Keysville, Georgia 30816 Adopted: September 11, 2023

The Mayor and City Council City of Midville P.O. Box 234 Midville, Georgia 30441 Adopted: September 5, 2023 The Mayor and City Council City of Sardis P.O. Box 398 Sardis, Georgia 30816 Adopted: September 19, 2023

The Mayor and City Council City of Vidette 7052 Hwy 24 Waynesboro, Georgia 30830 Adopted: September 27, 2023



Prepared by the CSRA Regional Commission





LOCATION MAP

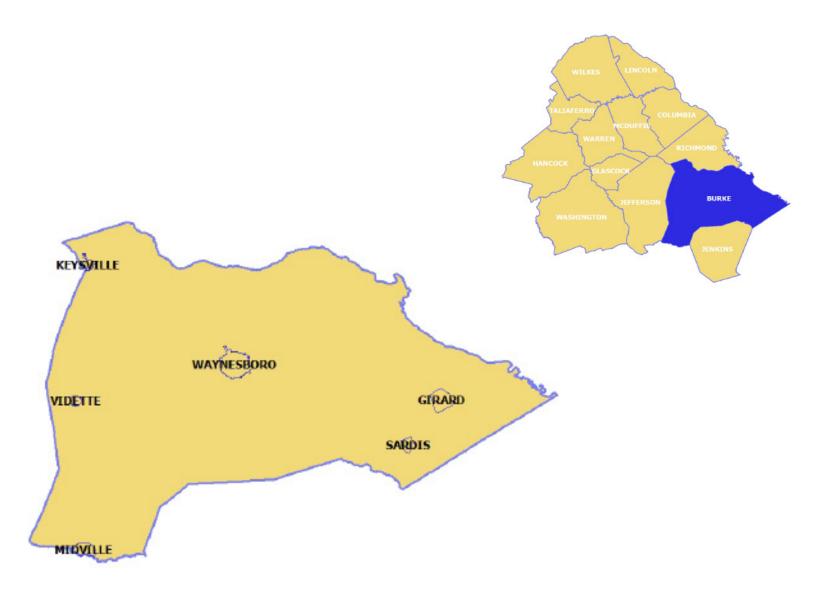




TABLE OF CONTENTS

SECTION AND TOPIC	PAGE #
Introduction	7
An Overview of Burke County History	8
Community Participation	П
Planning Process: Stakeholders	12
Planning Process: Community Meetings and Public Hearings	12
Planning Process: Past Planning Initiatives	13
Planning Process: Service Delivery Strategy	14
Planning Process: SWOT	15
Planning Process: Needs & Opportunities	23
Planning Process: Goals & Policies	26
Plan Components	31
General Demographics	32
Economic Development	37
Housing	45
Community Facilities	55
Natural & Cultural Resources	61
Land Use & Character Areas	67
Broadband	123
Community Work Program	131
Reports of Accomplishment/2013-2018	132
Community Work Programs/2019-2023	167
Appendix App	191



INTRODUCTION

The Burke County Joint Comprehensive Plan: 2023-2028 provides Burke County residents and the jurisdictions of the Town of Girard, City of Keysville, City of Midvlle, City of Sardis, City of Vidette, and City of Waynesboro with a greater vision of a county and cities where the experience to live, work, and enjoy leisure activities can be achieved with the Plan as a guide.

The Plan addresses issues regarding housing, economic development, community facilities, natural and cultural resources, land use, and broadband in a coordinated manner and serves as a guide for how:

- Land will be developed
- · Housing will be improved
- Business and Industry will be attracted
- Resources will be expanded and protected
- Broadband can be explored for deployment

An Overview of Burke County History

When the colony of Georgia was founded in 1733, the area of Burke County was known as the Halifax District. In 1758, Georgia was divided into parishes and the Halifax District became the parish of St. George. On February 5, 1777, St. George Parish became Burke County, one of Georgia's eight original counties. It was named for Edmund Burke, member of the British Parliament, philosopher, and advocate for grievances of the American colonists to be appeased. The county today encompasses 831 square miles, after portions of the original county were incorporated into five surrounding counties. Burke County is the second largest county in Georgia in area.

Native American Indian tribes first inhabited the area. Creek, Cherokee, and Catawba Indians lost their land when they signed treaties with the English in 1733, 1736, and 1758. The first white settlers were "headright settlers," or those granted parcels to the heads of families. Larger families got larger parcels, but most of the farms were small to medium size. Most of the first landowners came from the older American colonies attracted by the Savannah and Ogeechee rivers and Briar (later Brier) and other creeks that offered water and transportation. Georgia lifted the ban on slavery in 1751 and this attracted settlers. Settlers coming from across the Atlantic were mainly Scotch-Irish Protestants.

During the Revolutionary War, there were two engagements in 1779 in Burke County. In January, the Battle of Burke Jail involved Colonel John Twiggs and brothers Colonel William Few and Benjamin Few, along with Patriots and revolutionaries, who defeated 400 British troops. The Patriots won despite being badly outnumbered. The Battle of Briar Creek was a skirmish of British victory.

By the end of the 18th century, with the larger tracts of land accrued for farming and production of cotton with the use of enslaved labor, a plantation system resulted that replaced the small farm. Burke County's economy became based on cotton production as it was in much of the south. Burke County became a producer of green upland cotton. Even though for decades after the Civil War, agriculture continued as the basis of the economy, the Civil War brought an

end to the large farm cotton production and the economy returned to a system of small farms worked by sharecroppers or tenant farm laborers. The mechanization of row cultivation and the cotton gin invention caused many of the farm workers to be replaced and lose their jobs in the early 20th-century. This decrease in the need for labor caused a migration to the large cities where many workers, mainly African-American labor, looked for new work.

On July 31, 1783, Waynesborough was laid out with a grant of 2000 acres in one-acre lots. Commissioners were Thomas Lewis, Sr., Thomas Lewis, Jr., James Duhart, Edward Telfair, and John Jones. Two hundred lots were sold to build the first courthouse. The "village" was named after General Anthony Wayne, nicknamed "Mad Anthony Wayne" for his daring attempts at battle during the Revolutionary War. The City of Waynesborough incorporated in 1883 (later changed to Waynesboro).

In 1788, Bark Camp Church, near Midville, was established on a site of Bark Camp. Prior to the Revolutionary War, Bark Camp was a camp for new migrants to the area.

On December 4, 1864, the Battle of Waynesboro took place. US Brigadier General Judson Kilpatrick and CS Major General Joseph Wheeler were involved in an engagement where Kilpatrick had plans to destroy the Conferedate initiative. Kilpatrick's Union troops pushed Wheeler's Confederate soldiers breaking through into Waynesboro. Wheeler retreated and the victory led the way for Sheman's famous "March to the Sea" to capture Savannah.

In 1864, Bellvue Plantation (one of the few plantation houses that survived the Civil War) was damaged during the Union attack on Burke County when Sherman's troops were involved in a skirmish there on his "March to Sea." Both Union and Confederate troops are buried on the grounds. Bellvue property was a land grant in 1767 to Samuel Eastlake by King George III.

At this point, it is of interest to note that George Washington is said to have spent the night in Waynesboro in 1791 on his Southern tour.



He traveled six miles out of his way to go to the town named after a general with whom he fought.

Burke County claims eight Georgia governor's by birth, residence or marriage: John Houston, governor 1744-1796; Lyman Hall, signer of Declaration of Independence and governor 1783-1784 died at his home at Shell Bluff; Edward Telfair, governor from 1786-1787; Jared Irwin, governor 1796-1798 & 1806-1809; David Emanuel, governor 1801; William Schley governor 1835-1837; Herschel Johnson governor 1853-1857; and Hoke Smith governor 1907-1909 & 1911.

In 1901, Waynesboro began the "Georgia Field Trials" that continue to the present. Waynesboro is known as the "Bird Dog Capital of the World."

The Town of Girard was known as Liberty Hill. It was named for a Revolutionary War General Girard. Girard prospered around the turn of the century being located about seven miles from the Savannah River where commodities were shipped.

Keysville was incorporated in 1890. It had a sawmill and the Augusta Southern railway stopped there. In 1988, Keysville had their first election since 1933, 55 years earlier.

Sardis got it's first railroad in 1911 when the Brinson Railway was extended from Millhaven to Waynesboro. This line became the Savannah & Northwestern, followed by the Savannah & Atlanta, and finally, the Central of Georgia. In 1962, the Central abandoned the section of line between Waynesboro and Sylvania, leaving Sardis once again without a railroad. The brick depot is headquarters for the City's town hall and police department. The city employed an Atlanta mural painter/folk artist to depict scenes of Sardis's history on downtown brick buildings. An historic railroad coal chute and park add to the downtown experience for public use.









COMMUNITY PARTICIPATION

This portion of the Community Participation section of the Plan focuses on The Process of Comprehensive Planning:

The Stakeholder Committee and Participation

Stakeholder Meetings and Public Hearings

Past Planning Initiatives

Service Delivery Strategy

Plan Components

S.W.O.T. Analysis

Needs and Opportunities

Goals & Policies



On October 1, 2018, the Georgia Department of Community Affairs adopted new Minimum Standards and Procedures for local comprehensive planning. The Burke County Joint Comprehensive Plan: 2023-2028 has been put together with the new components of the minimum standards for planning. The new standards have more of an emphasis on community outreach and participation. Planning is about envisioning what citizens want their community to look like and become in the future five to 20 years.

Elected officials, community leaders, and the public have endeavored to look at their prior plans and creatively think forward to determine how they want their communities, cities, and county to become a place where people can comfortably live, work, and have leisure activity with the highest quality of life possible.

STAKEHOLDER COMMITTEE

A Stakeholder Committee was appointed to lead and participate in the kickoff and sustained planning process. Each of the local governments asked one to three appointees to represent their jurisdiction: Burke County, Town of Girard, City of Keysville, City of Midville, City of Sardis, City of Vidette, and City of Waynesboro, city and county managers, administrators, clerks, and the hospital participated.

Following is a list of the Comprehensive Plan Stakeholders: Terri Kelly, Commissioner, Burke County (Plant Vogtle) Merv Waldrop, County Manager, Burke County Adam Flakes, Assistant County Manager, Burke County Scott Lee, Building Official, Burke County Lee Webster, Planning Commission Chair, Burke County Ben Roberts, Planning Commission Member, Burke County Kim Reddick, Clerk, Town of Girard and City of Vidette Linda Wilkes-Davis, Mayor, City of Keysville Sherell Russ, City Manager, City of Keysville Wallace Lemons, Mayor, City of Midville Sara Kempffer, City Clerk, City of Midville Jack McLeandon, City Council, City of Midville Joan Hall, City Council, City of Midville Norma Thorne, City Council, City of Midville Cornelius Davis, City Council, City of Midville

Roger Lane, Mayor, City of Sardis
Jennie Johnson, City Clerk, City of Sardis
Rolene Oliver, Citizen, City of Sardis
William Tinley, Mayor, City of Waynesboro
Valerie Kirkland, City Manager, City of Waynesboro
Trinetta Skinner, Assistant City Manage, City of Waynesboro
Michael Hester, Burke Medical Center Administrator

The CSRA Regional Commission was selected to prepare the new Burke County Joint Comprehensive Plan: 2023-2028.

STAKEHOLDER MEETINGS AND PUBLIC HEARINGS

Meetings with individual municipalities were held in April and May of 2023 to discuss their Report of Accomplishments and asked to indicate if a project was completed, ongoing, postponed, or not accomplished.

A Stakeholders Committee kickoff meeting was held on July 10, 2023 with topics covering such items as why do you want to plan, the plan requirements, past planning initiatives, issues and opportunities, zoning and land use, the process for plan submittal, tentative schedule, and concluding with a S.W.O.T exercise.

The second Stakeholders Committee meeting was held on July 24, 2023 and discussed the results of the public survey, needs and opportunities, and goals and policies. The municipalities also reported projects for their Community Work Program.



For the first public hearing, required for the seven local governments was held as a Joint Public Hearing to announce the Comprehensive Plan and receive citizen input. The public hearing was held June 13, 2023 at the Burke County Courthouse. (See Appendix for Public Notice):

Stakeholder Committee representatives were given a Community Survey to distribute among citizens. Burke County, the City of Waynesboro, and the CSRA RC put a link to the Community Survey on their websites and Facebook page. 455 community surveys were collected with 80% completion rate. (See Appendix for complete Community Survey response).

The second public hearing required for the seven local governments was held as a Joint Public Hearing on August 22, 2023, at the Burke County Courthouse to discuss the contents of the draft Comprehensive Plan. (See Appendix for Public Notice) The public could make final suggestions for revision. The public was informed that the plan must be transmitted to the CSRA Regional Commission for review and then the Georgia Department of Community Affairs would review the Comprehensive Plan for compliance with the new Minimum Standards for Planning.


PAST PLANNING INITIATIVES

Each new Comprehensive Plan is an active document that reflects the community's vision for present and future interaction of concepts and implementation of projects. The document should be amended as conditions change and the need arises for community unification on decisions.

The Burke County Comprehensive Plan: 2007 - 2027, Parts I and II, was prepared by MACTEC Engineering and Consulting, Inc., and was adopted in December 2007. The five-year Short Term Work Program, 2007 - 2011 was included in the Plan.

The former Burke County Comprehensive Plan: 2018-2028, was prepared by the CSRA RC, was adopted in March 2019. The five-year Community Work Program, 2019-2023 was included in the Plan.











SERVICE DELIVERY STRATEGY

The Burke County Service Delivery Strategy was updated in 2018, formally signed by chief elected officials, and verified by the Georgia Department of Community Affairs on July 12, 2018. The CSRA RC assisted with this document.

The state of Georgia's "Service Delivery Strategy Act" (O.C.G.A. 36-70) was adopted in 1997 by the Georgia General Assembly. It required all Georgia counties and incorporated municipalities adopt a joint "service delivery strategy" document by July 1, 1990. The purpose of this Act is for local governments to examine public services, identify overlap or gaps in service provisions, and develop a better approach to allocating the delivery and funding of these services among local governments and other authorities within each county.









S.W.O.T. (Strengths, Weaknesses, Opportunities, and Threats)

This exercise with Stakeholders and Community Survey revealed the committee's perception of the their jurisdiction's strengths, weaknesses, opportunities, and threats. The analysis of this SWOT exercise directly assists in defining needs and opportunities, and ultimately, community goals.

BURKE COUNTY			
	School options		Land inventory
	Plant Vogtle		Highway 25/State Highways
	Proximity to Augusta		Burke Health (Hospital)
STRENGTH	Land Inventory	OPPORTUNITY	Tourism/Events
	Highway 25 and other state highways		Public Schools/Education
	Burke Health (hospital)		Rural Setting/small town/ community
	Small-town community		Affordable Real Estate
	Lack of skilled labor		Gang activity
	Lack of utilities/infrastructure		Poverty
	Broadband access		Mental illness
WEAKNESS	Stagnant industrial development	THREAT	Lack of education
	Citizen apathy/lack of involvement	_	Homelessness/lack of housing
	Lack of housing inventory (affordable)		Unwanted development
	Lack of family entertainment options		Solar Farms
	(example - disc golf)		



BURKE COUNTY			
	Police/Fire/EMS		Cost of living
	Well-maintained roads		Employment Opportunities
	Quality of Life Options		Small/more Business expansion
STRENGTH	Community involvement & Community	OPPORTUNITY	Growing in a positive direction
	Amenities/Events		
	Leadership		Strong tax base
	Affordable/Cost of Living		
	Outdoor and rural amenities		
	Citizen divisions		Citizen Apathy
	Lack of public transportation		Land inventory
	Leadership		Crime/gangs/violence/drugs
WEAKNESS	Lack of maintenance on public parks and	THREAT	Politics/Leadership/Division
	lake		
	Cell service issues		Businesses closing or leaving
	Lack of diversity for food options		Urban sprawl from Augusta
	Lack of government transparency		Employment/Unemployment



GIRARD			
	Small Town		Near Plant Vogtle
	Community Center		Walking Path
	Walking Path		Store
STRENGTH	Store	OPPORTUNITY	Churches
	Churches		Strong tax base
	Affordable/Cost of Living		
	No broadband		No broadband
	Limited room for growth		No employment opportunities
	No big businesses		Need improvements on water works
WEAKNESS	Need improvement for park	THREAT	Neglected properties
	Nothing for tourism		Lack of funds
	Drugs and crime		Influx of people moving in; growth

KEYSVILLE		
	Community/people	
STRENGTH	Location	
	Available Land	
	Water and Sewer System	
WEAKNESS	Lack of Businesses	
	Business growth	
OPPORTUNITY	Animal Shelter	
	Crime	
THREAT	Lack of Funds	
	Incomplete Audits	

MIDVILLE			
	Community/small town		
STRENGTH	Safe, Quiet, Low Crime rate		
	Lack of entertainment		
WEAKNESS	Lack of food options		
	Small, rural area		
OPPORTUNITY	Employment opportunities		
	Crime/violence		
THREAT	Neglect of properties and pets		



SARDIS			
	Small town		Vacant buildings
	Friendly town/Community		Recreation
	TE Park		Grant funding
STRENGTH	Coal Chute Park	OPPORTUNITY	Depot building
	Government Buildings		
	Community Facilities		
	No broadband		Vacant buildings
	Small town / No big business		No broadband
	Infrastructure		Employment opportunities
	No employment opportunities		Water supply- inadequate
WEAKNESS	Lack of housing / No vacant land	THREAT	Crime
	Downtown area		Lack of options for employment
	No zoning		Transportation
	Storm drain issues		Healthcare
	Salaries not competitive		

VIDETTE		
	Small town	
STRENGTH	Small country store	
	Churches	
	No broadband	
	No businesses	
	Not much room for growth	
WEAKNESS	No employment opportunities	
	Nothing for tourism	
	Neglected properties	
	Lack of communication from leadership	
	Lack of funding	
OPPORTUNITY	Small country store	
	Churches	
	No broadband	
	No employment	
THREAT	Need improvements on water works	
	Neglected properties	

WAYNESBORO			
	Utilities		Tourism
	School System		Agri Tourism
	Vibrant Downtown		St George Crossings
	Industries		Parkers
STRENGTH	Augusta Tech	OPPORTUNITY	Armory Apartments
	Greenway trail		Grants (Expansion of 6th Street Park, Sewer,
			Water)
	Gateway entrance		Code enforcement
	Community Facility		Infill housing
	Medical District		Small Town
	Employment Workforce		Dropout Rate
	Aging Utilities		State & federal regulations
	Flood Issues		Unfit housing
WEAKNESS	Dropout Rate	THREAT	Increasing cost
	Sidewalks		Landlord neglect
	Lack of Housing (Workforce; All)		Politics/leadership/law enforcement
	Funding (Revenue w/o raising taxes)		Inflation/taxes rising
	Incentives for landlords		Violence/crime/gang activity/drugs



WAYNESBORO			
	Proximity to Augusta		Internet
	Community		Continuing development of downtown
	Low property Taxes		Education
	Leadership/Emergency Services		Job Opportunities
STRENGTH	Small town/proximity to everything/	OPPORTUNITY	Housing market/land available
	traffic		
	Safety/low crime rate		
	Active Community/Events		
	Amenities/shopping options		
	Poverty		Lack of entertainment for youth
	Lack of entertainment/variety for		Lack of internet access (keeps people from
	shopping		moving/staying there)
WEAKNESS	Internet	THREAT	Planning/usage of tax money
	Workforce/salaries/lack of jobs		Impact from surrounding areas
	Leadership		Other areas coming in for jobs
	Affordable housing for middle class		Growth from augusta pushing out and
			ruining small town vibes
	Lack of transportation		Employment opportunities/growth

NEEDS & OPPORTUNITIES

A list of "Needs and Opportunities" was generated using the results of the S.W.O.T. Analysis and Community Survey over the course of the process for planning of the Burke County Joint Comprehensive Plan. This list of Needs and Opportunities, in conjunction with supporting data, community stakeholders input, and public hearing discussions, displays knowledge of relative community strengths and weaknesses with anticipated or continued challenges.

When analyzing the list of Needs and Opportunities provided on the following pages, the reader should remember that Needs and Opportunities will change through time. These lists were made reflecting what is determined best for Burke County and the municipalities at the present and looking 5-20 years into the future. Some of the preferences are for individual jurisdictions and others are for the collective enhancement of the county as a whole.



NEEDS & OPPORTUNITIES

The community "Needs" (in red) and "Opportunities" (in blue) have been assembled and reviewed as an index of issues regarding economic development, housing, community facilities, natural & cultural resources, and broadband that the community have identified in the community survey.

ECONOMIC DEVELOPMENT

- 1. More options for dining and shopping local to Burke County.
- 2. Bring tournaments to Burke County for all sports.
- 3. Increase family entertainment opportunities.
- 4. Add Bike lanes.
- 5. Promote community events (Boss Hog, fair, DOOR)
- 6. Recruit more restaurants and retail.
- 7. Proximity to Augusta and Vogtle.
- 8. Biking and Marathon events.
- 9. Recruit more manufacturing jobs.

Housing

- 1. More workforce housing options.
- 2. Increase housing stock in County.
- 3. Apply for housing grant opportunities.

COMMUNITY FACILITIES AND SERVICES

- 1. Dog park, Disc Golf, Biking, and walking trails.
- 2. Community Splash Pad.
- 3. Community gathering venue, amphitheater.
- 4. Actively seek funding opportunities for recreational and trail system development.

NATURAL AND CULTURAL RESOURCES

- 1. Make improvements to the lake in Waynesboro as a tourist attraction and recreational venue.
- 2. Market river access for boating and fishing.



NEEDS & OPPORTUNITIES

NATU	RAL AND CULTURAL RESOURCES
3.	Restoring historical Midfield Cemetery. (Restore head stones)
4.	Boat ramp, fishing dock, dredging lake.
5.	Small outdoor amphiheater.
6.	Boat landing with docks.
7.	Actively seek funding for development at natural resources.
BROA	DBAND
1.	Improved highspeed internet.
2.	\$16 million grant for highspeed internet in Burke County.



The following list of community goals and policies is divided by topic representing long-term concepts which should guide day-to-day decision-making for years into the future -- beyond the community work program. Goals are intended to be broad statements of understanding and intent regarding community growth and development. The policies accompanying each goal serve as ongoing guidance and direction for officials to make decisions consistent with achieving that goal. These goals and policies were developed jointly for the county and municipalities.

ECONOMIC DEVELOPMENT

<u>GOAL</u>: Encourage business and industry development, promoting economic vitality and workforce development, investing in innovation, resulting in a robust and resilient economy.

POLICIES

To attract new industries, promote new employment opportunities, and to retain existing businesses, Burke County and each municipality (both jointly and/or independently) will invest in needed infrastructures for these industries.

Expand and improve facilities at the Waynesboro-Burke County Airport to retain existing and attract new business and industry.

To promote and improve the quality of life, all jurisdictions and Chamber of Commerce will work collaborating to provide information regarding cultural and historical sites, festivals, and events.

Continue to improve infrastructure in the Raymond Industrial Development Tract so to attract new industries and jobs

To foster entrepreneurial and business development, each municipality will observe the Regional Economic Development Strategies as outlined in the Comprehensive Economic Development Strategy (CEDS) for the Central Savannah River Area (CSRA).

Promote the expansion of retail activities.

Housing

GOAL: Improve housing within all jurisdictions to provide a better quality of life for residents

POLICIES

To address a lack of workforce housing, Burke County and local municipalities will encourage, promote, and seek out those investments and programs that meet current and future housing needs of workers.

Secure funding to demolish dilapidated housing and repair substandard housing.

To create more affordable housing, when appropriate, each jurisdiction will work to incentivize single-family, multi-family, and senior housing that fit the character within each jurisdiction.

Keep up-to-date housing inventories to assess the condition of housing stock.



COMMUNITY FACILITIES AND SERVICES

GOAL: Improve quality of life, residential safety, and recreational opportunities for residents.

POLICIES

Increase recreational opportunities throughout Burke County.

Continue to maintain parks and recreation facilities, and expand upon these resources to provide further opportunities. A few examples of improvements may be walking tracks, playground equipment, picnic tables, splash pad, fencing, ect...).

Utilize the current Hazard Mitigation Plan.

Maintain and make necessary renovations to community centers and event spaces owned by each jurisdiction.

Pave dirt roads.

Resurface streets in need of repair.

Replace worn out law enforcement and fire protection vehicles.

Update and renovate public buildings and look for opportunities to reuse vacant ones.

Continue to meet on an informal basis with officials and staff of Burke County and other municipalities to discuss various issues.

Install Electric Vehicle (EV) Charging Station.

Collaborate on issues concerning parks and recreation programs and facilities.

Keep Service Delivery Strategy up to date.



LAND USE

GOAL: Improve how each community uses its land in order to support a thriving community

POLICIES

Update land use maps for each incorporated jurisdiction.

Review and update ordinances to reflect each community's preference in how they see their community developing in the future.

Implement character area strategies for master plans to better use land and resources of the communities.

Review Sign Ordinance for inconsistencies with the desired development pattern and amend accordingly.

Amend development regulations to require interparcel access, limit curb cuts, and require sidewalks with new development.

Evaluate the feasibility and outline the potential opportunities and constraints of a Landscape and Buffer Ordinance that would address land-scaping in buffer yards, parking lots, and streetscape.

Amend zoning ordinance to adjust setback and buffer requirements between lots zoned or used for professional purposes and lots zoned or used for low-intensity residential purposes.

Amend zoning ordinance off-street parking requirements to include a minimum number of parking spaces for downtown and nearby neighborhoods for uses in this district as well as preserve the residential front-yard character of offices that surround the hospital.

Adopt new Land Development Code that incorporates new Zoning, Subdivision, and Sign Ordinances.

Incorporate modern standards into Local Development Code to allow for smaller homes and lots.

NATURAL & CULTURAL RESOURCES

GOAL: Promote the natural beauty and cultural landmarks of Burke County

POLICIES

Monitor the status of, and encourage, the preservation of historic resources through Historic Preservation Commissions (examples are Anthony Wayne Hotel, Melrose Hotel, Sardis Depot...)



NATURAL & CULTURAL RESOURCES

GOAL: Promote the natural beauty and cultural landmarks of Burke County

POLICIES

Develop and implement ordinances that protect water resources.

Continue to maintain the story map and add resources when made aware of new historic resources.

Inventory buildings that are older than 50 years, and have not been modified beyond it's original character, and create a story map with their location for tourism purposes.

Secure funding for the restoration / rehabilitation of selected historic buildings within each incorporated area.

Preserve local cemeteries and incorporate local cemeteries in a tourism plan and story map.

Incorporate local churches into a tourism plan and story map.

BROADBAND

GOAL: Continue to seek deployment of broadband within the county and its contained jurisdictions

POLICIES

Work with broadband utility companies throughout Burke County and its jurisdictions.

Seek out funding opportunities to invest in broadband as a critical infrastructure for education, workforce capacities, and the fostering of business development.





PLAN COMPONENTS

This portion of the Plan includes sections both required and elective. Analysis of data will give Stakeholders, elected officials, and citizens a better look at how the county, cities, and communities are declining or growing:

- General Demographics
- Economic Development
- Housing
- Community Facilities
- Natural & Cultural Resources
- Land Use & Character Areas
- Broadband



POPULATION

Location	2010	2020	Change (2010 to 2020)	Percent Change (2010 to 2020)
Girard	156	184	28	15.2%
Keysville	332	300	-32	-10.6%
Midville	269	385	116	30.1%
Sardis	999	995	-4	-0.4%
Vidette	112	103	-9	-8.7%
Waynesboro	5,766	5,799	33	0.5%
Burke County	23,316	24,596	1,280	5.2%
Unincorporated Burke County	15,682	16,830	1,148	6.8%
Georgia	9,687,653	10,711,908	1,024,255	9.5%

Source: U.S. Census 2010, 2020

BURKE COUNTY'S POPULATION

Historic trends in population show that Burke's population grew rapidly from 9,467 in 1790 to 30,165 individuals in 1900. The decades to follow were the subject of several devastating events from the US entering World War I in 1917, the arrival of the boll weevil in 1920-1921, the 1929 Great Depression, and the US entering World War II in 1941. All events that led to shifts in population. From 1900 to 1950, Burke's population went through a step decline, decreasing from 30,165 to only 18,255 individuals. In 1950, post World War II, there was a steady increase in population until 1980. The population had grown from 18,255 to 22,243 individuals. There was a dip in population from 22,243 to 20,596. From 1990 forward to 2020, the population has continued to grow. The 2020 Decennial Census population total was 24,596.

GIRARD'S POPULATION

Girard's population declined steadily from 1930 to 1990, from 300 individuals to 195. By the 2000 Census, there was a significant increase of 16% in population to totaling 227. The 2010 Census showed that from 2000 to 2010 there was dramatic decrease of 31.4%, totaling the population to 156. The 2020 Census numbers reported an increase in population of 15.2%, totaling the population to 184 individuals.

KEYSVILLE'S POPULATION

Keysville's earliest reported Census total was in 1930, with a total population of 378. The 1990 Census total shows that Keysville's population had decreased to 180 in 2000. The population did grow by 84% by the 2010 Census, to a total of 332 individuals. Keysville's population has declined by approximately 10% over the past 10 years. As of 2020 Keysville's reported population is 300.



MIDVILLE'S POPULATION

Midville's demographic data also shows a steady decline in population from a reported 985 individuals in 1920 to only 269 individuals by the 2010 Census. In the last 10 years, Midville has grown in population by 30.1%, placing the total population at 385.

SARDIS' POPULATION

Sardis' population continued to grow from 580 reported individuals in the 1930 Census to 829 by 1960. In 1970, there was a dramatic decrease in population of 22%, totaling the population to 643. In 1980 the population grew by 83.5%, placing the total population at 1,180. The population declined from 1980 to 1990. In 2000 the Census reported total was 1,171, as the population had grown by 5%. Since 2000, the population has gone through another decline. The 2020 Decennial Census reported population was 995.

VIDETTE'S POPULATION

Vidette's had a significant population increase of 75 individuals reported in 1910 to 569 in 1920. By the 1930 Census, the population had declined by 64%, totaling 202 individuals. The population has continued to decline over the years. By the 2020 Census, the population was reported at 103 individuals.

WAYNESBORO'S POPULATION

Waynesboro's polulation trend contrasts the population trends of Burke County, Waynesboro's population historically has remained steady. Except for a 3.3% decrease in population in 1940 and a minute decrease of 1% and 0.8% in 1990 and 2010, Waynesboro's population has continued to grow. The 2020 Decennial Census Results reports Waynesboro's total population at 5,799.



TOTAL NUMBER OF OCCUPIED HOUSEHOLDS

The total number of occupied households in Burke County increased by 1,971 or 25 percent to 9,905 households in 2020, according to the US Census. Unincorporated Burke County increased by 1,034 households or 20 percent to 6,322 households.

The local municipalities of Girard, Midville, Sardis, Vidette and Waynesboro have also seen an increase in housing according to the 2020 Decennial Census from 2010. The local municipalities of Girard, Keysville, Midville, Sardis, and Waynesboro have also seen an increase in housing according to the 2020 Decennial Census from 2000.

TOTAL NUMBER OF OCCUPIED HOUSEHOLDS

Location	2000	2010	2020	Change (2000 to 2020)	Percent Change (2000 to 2020)
Girard	67	73	87	20	22.9%
Keysville	81	100	91	10	10.9%
Midville	125	103	161	36	22.3%
Sardis	353	371	405	52	12.8%
Vidette	47	40	41	-6	-14.6%
Waynesboro	1,973	2,085	2,384	411	17.2%
Burke County	7,934	8,533	9,905	1,971	19.8%
Unincorporated Burke County	5,288	5,761	6,322	1,034	16.3%
Georgia	3,006,369	3,585,584	4,020,808	1,014,439	25.2%

Source: U.S. Census 2000, 2010, 2020

RACE

Location	White	Black or African American	Asian	Some other race	Percent Change (2000 to 2020)
Girard	54.0%	46.0%	0.0%	0.0%	22.9%
Keysville	27.7%	51.9%	0.0%	19.5%	10.9%
Midville	35.8%	56.2%	0.3%	5.0%	22.3%
Sardis	43.6%	55.2%	0.4%	0.0%	12.8%
Vidette	56.9%	43.1%	0.0%	0.0%	-14.6%
Waynesboro	26.5%	69.8%	0.0%	0.0%	17.2%
Burke County	49.4%	47.3%	0.5%	1.2%	19.8%

Source: U.S. Census 2000, 2010, 2020

RACE

The 2020 ACS 5-Year Estimates showed that throughout Burke County as a whole, most people identify as either Black (47.3 percent) or White (49.4 percent), a small percentage identify as Asian (.5 percent) and Other Races (1.2 percent). Using this data, the majority of the population in Girard and Vidette identify as White, while the majority in Keysville, Midville, Sardis, and Waynesboro identify as Black. Midville and Sardis are the only jurisdictions that had any residents identify as Asian, which were .3 and .4 percents respectively. Keysville additionally had 19.5 percent of their residents identify as Some Other Race, while Midville had only 5 percent, and all other jurisdictions had 0 percent.



MEDIAN HOUSEHOLD INCOME

Location	2010	2020	Change (2010 to 2020)	Percent Change (2010 to 2020)
Girard	\$16,250.00	\$27,500.00	\$11,250.00	40.9%
Keysville	\$9,091.00	\$47,500.00	\$38,409.00	80.9%
Midville	\$23,403.00	\$45,978.00	\$22,575.00	49.1%
Sardis	\$20,625.00	\$35,441.00	\$14,816.00	41.8%
Vidette	\$28,333.00	-	-	-
Waynesboro	\$28,219.00	\$40,268.00	\$12,049.00	29.9%
Burke County	\$33,155.00	\$45,699.00	\$12,544.00	27.4%
Georgia	\$66,620.00	\$61,224.00	\$(5,396.00)	-8.8%

Source: U.S. Census Bureau; American Community Survey

MEDIAN HOUSEHOLD INCOME

While the state of Georgia has seen an overall decrease in median household income by 9 percent over the last ten years, Burke County and the cities encompassed within have all seen an increase. This is true of each city except for Vidette, whose American Community Survey 2020 5-Year Estimate data was inconclusive. Burke County median household income increased by 27.4 percent. The largest increase in median household income was seen in Keysville, who saw a spike of 80.9 percent.

POVERTY RATES

Income is another economic indicator which provides useful information for quality of life. The poverty rate table shows the percentage of families and people whose income is below the poverty level. The Poverty Rates chart illustrates the residents living in poverty for Burke county and its jurisdictions between 2000, 2010, and 2020 based on the American Community Survey 5-Year Estimates provided by the U.S. Census Bureau.

Burke County's rate of residents living in poverty decreased between 2000-2020 by 4.8 percent from 23.8 to 19 percent. In 2020, the percentage of residents living in poverty increased in the jurisdictions of Keysville and Waynesboro. The jurisdictions of Girard, Midville, Sardis, and Vidette had reduced poverty rates in the ten-year period.

POVERTY RATES

Location	2000	2010	2020	Change (2010 to 2020)
Girard	24.6%	57.9%	10.1%	-47.8%
Keysville	45.2%	11.4%	24.8%	13.4%
Midville	18.9%	25.2%	21.2%	-4.0%
Sardis	29.2%	44.7%	28.0%	-16.7%
Vidette	36.1%	12.9%	10.9%	-2.0%
Waynesboro	35.3%	29.3%	32.4%	3.1%
Burke County	23.8%	20.0%	19.0%	-1.0%
Georgia	9.9%	11.9%	14.3%	2.4%

Source: U.S. Census Bureau; American Community Survey





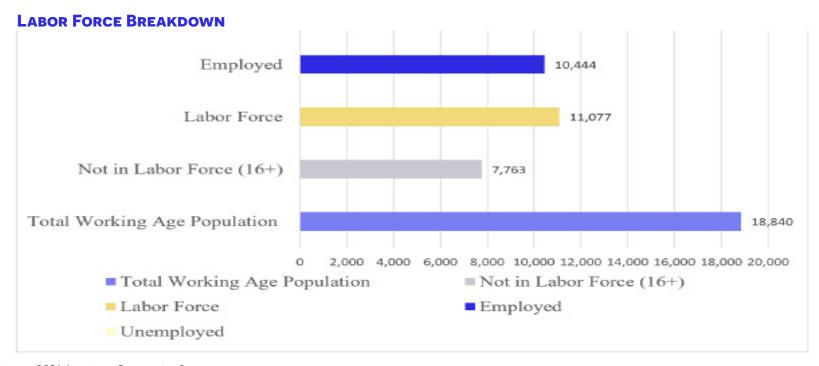




Burke County's economy today is vibrant, and optimistically, may remain so over the next five years, with the expansion of Plant Vogtle. Construction of nuclear core reactors three and four is costly, but is good for Burke County and the quality of life for its citizens. Nearly 7,000 highly skilled employees are working on various parts of the nuclear power plant expansion to increase the generation of electricity for industrial and residential consumption. With this increase in population Burke County's economy has been boosted in nearly all areas requiring increased need of housing and services in the county.

Burke County has two industrial parks -- the Westside Industrial Park and the Raymond Industrial Park tract. The Westside Industrial Park of about 200 acres has water, sewer, and gas infrastructure, and Burke County has filled approximately half of its available tracts. The Westside Industrial Park has been annexed into the city of Waynesboro, however, the Board of Commissioners will continue to assist the Development Authority in preparing the Westside Industrial Park for new businesses. The Raymond Industrial Park tract of 500 acres and is located west of Waynesboro in Burke County . The Raymond Industrial Park is undergoing infrastructure development slowly, and is where new industry may begin to locate that need larger tracts. The Board of Commissioners will continue to work with the Development Authority to provide incentives to bring industry and jobs to our community. Burke County has several large industries of over 100 employees: GE Grid Solutions, Fiamm Energy, and Samson/Galaxy. The larger corporations make products that go hand in hand with the production of electricity. Other thriving industries include Mr. Golf Carts, Ingevity, Legion, and Schwank USA.





Source: 2021 American Community Survey

LABOR FORCE

According to the 2021 American Community Survey, the total population of Burke County was 24,231, with the total working age population of 18,840. Of the working age population, there were 11,077 persons in the labor force. Employed persons are 10,444 and 625 persons or are unemployed. There are 7,763 persons, age 16 and above, of the working age population that are not in the labor force.





ENROLLMENT IN AREA SCHOOLS 2017 - 2023

School	2017	2023	Percent Change			
Burke County High School	1,191	1,104	-7.8%			
Burke County Middle School	989	884	-11.8%			
Blakeney Elementary School	779	720	-8.1%			
SGA Elementary School	264	262	-0.1%			
Waynesboro Primary School	983	997	1.4%			
Public Schools Total Enrollment	4,206	3,967	-0.6%			
Edmund Burke Academy	458	439	-0.4			
Waynesboro Mennonite School	40	56	2.8			
Faith Christian Academy	154	144	-0.6			

Source: Burke County Public School website and niche.com for private schools.



BURKE COUNTY SCHOOLS

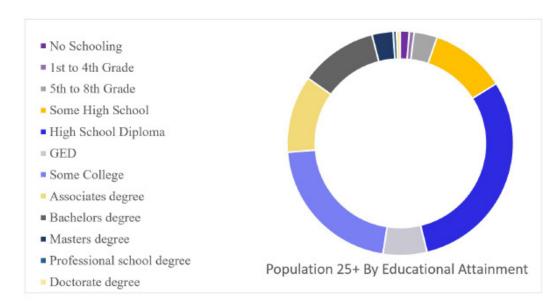
The Burke County Board of Education has five public schools ranging from Kindergarten through grade 12 with an enrollment of 3,967 students beginning with the 2023 academic year. The public schools, located at different sites, include the Waynesboro Primary School (PK - Grade 2), Blakeney Elementary School (Grades 3 - 5), SGA Elementary School (located in Sardis, PK - Grade 5), Burke County Middle School (Grades 6 - 8), and Burke County High School (Grades 9 - 12). The total enrollment of Burke County public schools in 2023 was 4,206 and with a percentage change from 2017 to 2023 of nearly -0.6 percent or a decrease of 239 students.

Augusta Technical College - Waynesboro Campus - prepares students pursuing goals in higher education to become skilled to take their place in the workplace. An associates degree is offered in six areas, accounting, agribusiness, applied technical management, business administration, criminal justice technology, and early childhood care and education.

Diplomas are offered in 11 areas including those listed and in automotive technology, cosmetology, industrial mechanical systems, medical assisting, practical nursing, and welding and joining, and technology. There are technical certificates offered in 14 areas.

There are three private schools, Edmund Burke Academy, offering Pre-Kindergarten through grade 12 with 439 enrollment in 2023. Faith Christian Academy offers K3 through grade 12 with a 2023 enrollment of 144. The Waynesboro Mennonite School offers Pre-Kindergarten through grade 12, with 56 students.

EDUCATIONAL ATTAINMENT



EDUCATIONAL ATTAINMENT

In Burke County, the majority of residents over the age of 25 are a high school graduate or higher (41.6 percent), are a high school graduate or have an equivalency (18.6 percent) or have completed some college but have no degree (10.1 percent). This is according to the 2020 ACS 5-Year Estimates, which considered the educational attainment of 28,458 residents over the age of 25. The number of citizens who completed less than 9th grade or completed a graduate or professional degree are the lowest, respectively 2.7 and 2.3 percent.

Source: U.S. Census Bureau; American Community Survey







Location	2000	2010	2020	Change (2010 to 2020)
Girard	9.4%	2.3%	11.6%	9.3%
Keysville	18.4%	2.4%	3.4%	1.0%
Midville	10.7%	3.6%	0.0%	-3.6%
Sardis	13.0%	20.4%	4.3%	-16.1%
Vidette	0.0%	4.5%	2.4%	-2.1%
Waynesboro	12.8%	8.6%	1.5%	-7.1%
Burke County	9.3%	8.9%	2.5%	-6.4%
Georgia	5.5%	8.8%	3.5%	-5.3%
USA	5.8%	7.9%	3.4%	-4.5%

Source: U.S. Census Bureau; American Community Survey

PLACE OF WORK VS. PLACE OF RESIDENCE

Understanding where residents of Burke County work and live can assist local government officials to make better choices about decisions for community facilities and land uses. According to the 2020 ACS 5-Year Estimates, 54.7 percent of Burke County residents are employed within the county, while 43.2 percent are employed outside of the county. When looking at the jurisdictions within Burke County, 33.8 percent live within one of the places or jurisdictions while 66.2 percent of residents do not live within a specified place or jurisdiction. Of the 33.8 percent of Burke County residents that live within a jurisdiction, 11 percent work within their jurisdiction and 22.8 percent work outside of their home jurisdiction.

UNEMPLOYMENT RATE TRENDS

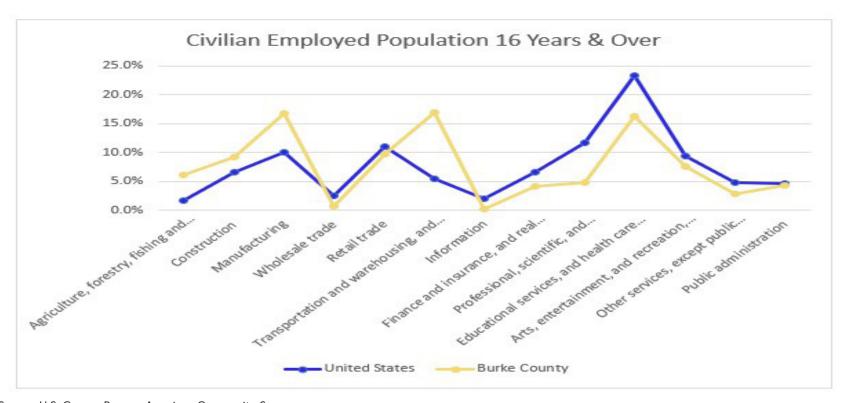
According to American Community Survey data for 2000, 2010, and 2020, the unemployment rate for Burke County has decreased over the past two decades from 9.3 percent in 2000 to 2.5 percent in 2020. This trend has been consistent through most of the cities within Burke County, as Midville, Sardis, Vidette, and Waynesboro have all also seen a decrease in unemployment rate. Girard and Keysville are the only cities that the unemployment rate increased in. Girard increased from 2.3 percent in 2010 to 11.6 percent in 2020, and Keysville increased from 2.4 percent in 2010 to 3.4 percent in 2020.

BURKE COUNTY RESIDENCE VS PLACE OF WORK				
Worked in county of residence 54.7%				
Worked outside county of residence	43.2%			

BURKE COUNTY PLACES' RESIDENCE VS PLACE OF WORK				
Living in a place	33.8%			
Worked in place of residence	11.0%			
Worked outside place of residence	22.8%			
Not living in a place	66.2%			

Source: U.S. Census Bureau; American Community Survey





Source: U.S. Census Bureau; American Community Survey

INDUSTRY CHARACTERISTICS

In 2020, the largest employers in Burke County included Transportation and Warehousing, Manufacturing, and Educational Services and Health Care and Social Assistance, which total employed 50 percent of the civilian workforce 16 years and older in Burke County. The industries with the smallest amount of employees in Burke County include Information and Wholesale Trade, which total employed 1 percent of the Burke County workforce.

Previously, a large amount of employment in Burke County was attributed to Plant Vogtle, but since 2020 that number has been steadily decreasing as the Plant Reactor Three has been completed and is fully functioning. Plant Reactor Four has a projected completion date of 2024, it remains to be seen how this will impact employment and industries in Burke County.



MEDIAN HOUSEHOLD INCOME

While the state of Georgia has seen an overall decrease in median household income by 9 percent over the last ten years, Burke County and the cities encompassed within have all seen an increase. This is true of each city except for Vidette, whose American Community Survey 2020 5-Year Estimate data was inconclusive. Burke County median household income increased by 27.4 percent. The largest increase in median household income was seen in Keysville, who saw a spike of 80.9 percent.

POVERTY RATES

Location	2000	2010	2016	Change (2000 to 2016)
Girard	24.6%	57.9%	37.1%	12.5%
Keysville	45.2%	11.4%	29.4%	-15.8%
Midville	18.9%	25.2%	13.2%	-5.7%
Sardis	29.2%	44.7%	48.1%	18.9%
Vidette	36.1%	12.9%	0.0%	-36.1%
Waynesboro	35.3%	29.3%	37.5%	2.2%
Burke County	23.8%	20.0%	25.9%	2.1%
Georgia	9.9%	11.9%	13.6%	3.7%

Source: U.S. Census Bureau; American Community Survey

MEDIAN HOUSEHOLD INCOME

Location	2010	2020	Change (2010 to 2020)	Percent Change (2010 to 2020)
Girard	\$16,250.00	\$27,500.00	\$11,250.00	40.9%
Keysville	\$9,091.00	\$47,500.00	\$38,409.00	80.9%
Midville	\$23,403.00	\$45,978.00	\$22,575.00	49.1%
Sardis	\$20,625.00	\$35,441.00	\$14,816.00	41.8%
Vidette	\$28,333.00	-	-	-
Waynesboro	\$28,219.00	\$40,268.00	\$12,049.00	29.9%
Burke County	\$33,155.00	\$45,699.00	\$12,544.00	27.4%
Georgia	\$66,620.00	\$61,224.00	\$(5,396.00)	-8.8%

Source: U.S. Census Bureau; American Community Survey

POVERTY RATES

Income is another economic indicator which provides useful information for quality of life. The poverty rate table shows the percentage of families and people whose income is below the poverty level. The Poverty Rates chart illustrates the residents living in poverty for Burke county and its jurisdictions between 2000, 2010, and 2020 based on the American Community Survey 5-Year Estimates provided by the U.S. Census Bureau.

Burke County's rate of residents living in poverty decreased between 2000-2020 by 4.8 percent from 23.8 to 19 percent. In 2020, the percentage of residents living in poverty increased in the jurisdictions of Keysville and Waynesboro. The jurisdictions of Girard, Midville, Sardis, and Vidette had reduced poverty rates in the ten-year period.







Nearly all of Burke County's housing units are occupied because of the expansion of Plant Vogtle and the subsequent need for workforce housing. Whether housing units are single family, multi-unit, or simply an extra room for rent in someone's house, they are occupied. Burke County and the jurisdictions are seeing nearly all of their housing stock occupied. One phenomenon that has arisen is Recreational Vehicle (RV) parks or small temporary housing units that have popped up in unincorporated Burke County and within the jurisdictions that are serving as shelter.

The housing section of the Burke County Joint Comprehensive Plan contains analysis for:

- Total Housing Units
- Median Home Values
- Median Rental Rates
- Renter Occupied Housing
- Vacant Housing
- Affordable Housing Program



TOTAL HOUSEHOLDS

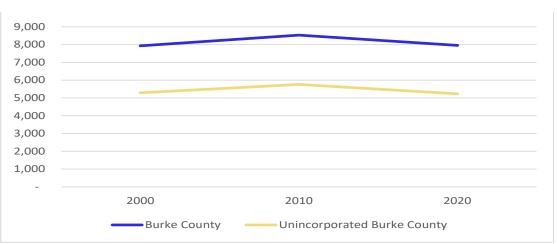
The total number of households in Burke County decreased by 580 or 7.3 percent to 7,953 households in 2020, according to the 2020 American Community Survey 5-Year Estimates. Unincorporated Burke County decreased by 524 households or 10 percent to 5,237 households. Vidette and Midville, respectively, had the greatest percent change in household increase of 51.2 percent for Vidette and 25.4 percent for Midville. Sardis increased by 23 percent, and Keysville increased by only 2 percent. Girard and Waynesboro both saw decreases, with Girard decreasing by 14.1 percent and Waynesboro decreasing by 12.8 percent.

TOTAL HOUSEHOLDS

Location	2000	2010	2020	Change (2010 to 2020)	Percent Change (2010 to 2020)
Girard	67	73	64	-9	-14.1%
Keysville	81	100	102	2	2.0%
Midville	125	103	138	35	25.4%
Sardis	353	371	482	111	23.0%
Vidette	47	40	82	42	51.2%
Waynesboro	1,973	2,085	1,848	-237	-12.8%
Burke County	7,934	8,533	7,953	-580	-7.3%
Unincorporated Burke County	5,288	5,761	5,237	-524	-10.0%
Georgia	3,006,369	3,585,584	3,830,264	244,680	6.4%

Source: U.S. Census Bureau; American Community Survey

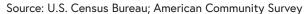







MEDIAN HOME VALUES

Location	2010	2020	Change (2010 to 2020)	Percent Change (2010 to 2020)
Girard	\$37,113.00	\$60,500.00	\$23,387.00	38.7%
Keysville	\$19,984.00	\$-	\$-	-
Midville	\$29,834.00	\$53,200.00	\$23,366.00	43.9%
Sardis	\$54,528.00	\$59,600.00	\$5,072.00	8.5%
Vidette	\$48,248.00	\$-	\$-	-
Waynesboro	\$82,934.00	\$112,700.00	\$29,766.00	26.4%
Burke County	\$73,941.00	\$89,900.00	\$15,959.00	17.8%
Georgia	\$143,601.00	\$190,200.00	\$46,599.00	24.5%





MEDIAN HOME VALUE

While the state of Georgia has seen an overall decrease in median household income by 9 percent over the last ten years, Burke County and the cities encompassed within have all seen an increase. This is true of each city except for Vidette, whose American Community Survey 2020 5-Year Estimate data was inconclusive. Burke County median household income increased by 27.4 percent. The largest increase in median household income was seen in Keysville, who saw a spike of 80.9 percent.



MEDIAN RENTAL RATES

Burke County's median rental rate increased by \$84 or 12.2 percent from 2010 to 2020. Waynesboro's median rental rate increased by \$263 or 37.1 percent from 2010 to 2020. While the percentage growth from 2010 to 2020 is higher in Waynesboro and Burke County, the median rental rates are substantially lower than Georgia's median rate of \$1,042 per month in 2020.

MEDIAN RENTAL RATES

Location	2000	2010	2020	Change (2010 to 2020)	Percent Change (2010 to 2020)
Waynesboro	\$344	\$445	\$708	\$263	37.1%
Burke County	\$450	\$607	\$691	\$84	12.2%
Georgia	\$875	\$1,007	\$1,042	\$35	3.4%

Source: U.S. Census Bureau; American Community Survey



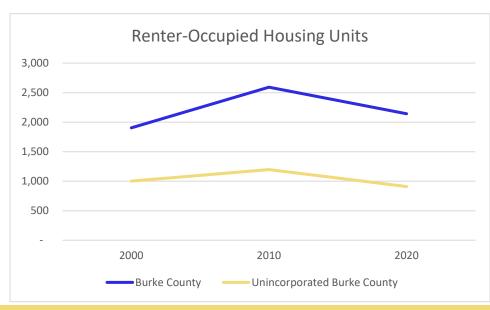




RENTER-OCCUPIED HOUSING UNITS

Location	2000	2010	2020	Change (2010 to 2020)	Percent Change (2010 to 2020)
Girard	7	29	21	-8	-38.1%
Keysville	13	33	48	15	31.3%
Midville	29	29	32	3	9.4%
Sardis	63	122	105	-17	-16.1%
Vidette	8	4	3	-1	-31.8%
Waynesboro	783	1,180	1,024	-156	-15.3%
Burke County	1,904	2,593	2,143	-450	-21.0%
Unincorporated Burke County	1,001	1,196	910	-286	-31.4%
Georgia	977,215	1,231,182	1,378,891	147,709	10.7%

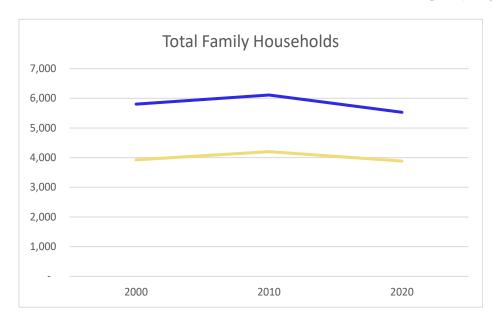
Source: U.S. Census Bureau; American Community Survey; ESRI, 2017



Renter-Occupied Housing Units

According to the 2020 ACS 5-Year Estimates. Burke County has decreased its rental housing units by 21 percent or 450 units from 2010 to 2020, leaving 2,143 rental units. In unincorporated Burke County, the percentage decrease of renter-occupied housing units is 31.4 percent or by 286 units from 2010 to 2020, leaving 910 rental units. Girard, which is the jurisdiction located closest to Plant Vogtle, has seen a decrease in renter-occupied units by 38.1 percent, or 8 units. Keysville, impacted by the growth from Augusta-Richmond County, saw their rental-occupied housing units increase by 31.3 percent or 15 units from 2010-2020. Sardis, located close to Plant Vogtle and to Waynesboro, had their rental housing units decrease by 16.1 percent or 17 units in 2020. Waynesboro had a 15.3 percent decrease in occupied rental housing units, losing 156 rental units with 1,024 remaining. Vidette had a slight decrease of 1 percent in rental units and Midville had a slight increase by 3 percent.





TOTAL FAMILY HOUSEHOLD

According to the U.S. Census Bureau, the definition of the family household consists of two or more individuals who are related by birth, marriage, or adoption, although they may include other unrelated people. Burke County's family households decreased by 580 families or 10.5 percent to 5,530, according to the 2020 ACS 5-Year Estimates. Unincorporated Burke County decreased by 320 families or 8.2 percent to 3,882 family households. Keysville, Sardis, and Waynesboro also saw a decrease in family households. Keysville decreased by 2.8 percent, Sardis decreased by 32.3 percent, and Waynesboro decreased by 17.7 percent. Vidette, Girard, and Midville all saw growth in family households, with Vidette increasing by 21.1 percent, Girard increasing by 2.3 percent, and Midville increasing by 15.2 percent.

TOTAL FAMILY HOUSEHOLD

Location	2000	2010	2020	Change (2010 to 2020)	Percent Change (2010 to 2020)
Girard	7	29	21	-8	-38.1%
Keysville	13	33	48	15	31.3%
Midville	29	29	32	3	9.4%
Sardis	63	122	105	-17	-16.1%
Vidette	8	4	3	-1	-31.8%
Waynesboro	783	1,180	1,024	-156	-15.3%
Burke County	1,904	2,593	2,143	-450	-21.0%
Unincorporated Burke County	1,001	1,196	910	-286	-31.4%
Georgia	977,215	1,231,182	1,378,891	147,709	10.7%

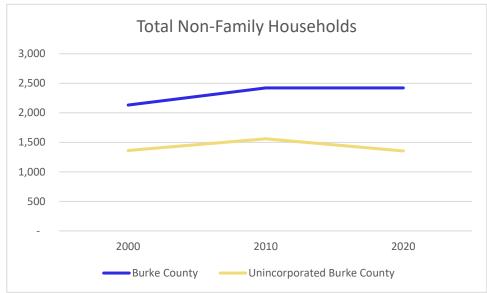


Source: U.S. Census Bureau; American Community Survey

TOTAL NON-FAMILY HOUSEHOLDS

Location	2000	2010	2020	Change (2010 to 2020)	Percent Change (2010 to 2020)
Girard	19	31	21	-10	-47.6%
Keysville	18	27	31	4	12.9%
Midville	36	36	59	23	39.0%
Sardis	101	117	290	173	59.7%
Vidette	14	10	44	34	77.3%
Waynesboro	582	643	623	-20	-3.2%
Burke County	2,131	2,423	2,423	0	0.0%
Unincorporated Burke County	1,361	1,559	1,355	-204	-15.1%
Georgia	894,722	1,127,774	1,265,031	137,257	10.9%

Source: U.S. Census Bureau; American Community Survey



TOTAL NON-FAMILY HOUSEHOLDS

According to the U.S. Census Bureau, the definition of the non-family household consists of people who live alone or who share their residence with unrelated individuals. Overall, nonfamily households are increasing at a higher rate than family households. Burke County did not see a change in non-family households, according to the 2020 ACS 5-Year Estimates. Unincorporated Burke County decreased by 204 households or 15.1 percent to 1,355 non-family households in 2020. Waynesboro and Girard also saw decreases in non-family households, with Waynesboro decreasing by 3.2 percent and Girard decreasing by 47.6 percent. Vidette, Sardis, Midville, and Keysville all saw increases in non-family households. Vidette, with the sharpest increase in non-family households, rose by 77.3 percent. Sardis increased by 59.7 percent, Midville increased by 39 percent, and Keysville increased by 12.9 percent.



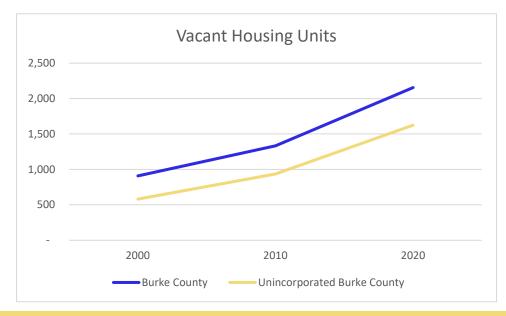
VACANT HOUSING UNITS

Burke County had 2,155 vacant houses in 2020, which saw a 38.2 percent or 823 unit increase change from 2010-2020. Unincorporated Burke County had a 42.4 percent increase of 688 vacant units from 2010-2020 to 1,624 vacant households. Waynesboro's increased 29.5 percent change of vacant housing units was 97 units from 2010 (232 units) to 2020 (329 units). Keysville, Vidette, Midville, and Girard also saw increases in vacant housing units within their jurisdictions. The only jurisdiction that saw a decrease in vacant housing units from 2010 to 2020 was Sardis, which decreased by 7.7 percent, or 5 units.

VACANT HOUSING UNITS

WACANT HOUSING ONLY						
Location	2000	2010	2020	Change (2010 to 2020)	Percent Change (2010 to 2020)	
Girard	33	31	40	9	22.5%	
Keysville	13	18	36	18	50.0%	
Midville	58	37	48	11	22.9%	
Sardis	125	70	65	-5	-7.7%	
Vidette	-	8	13	5	38.5%	
Waynesboro	99	232	329	97	29.5%	
Burke County	908	1,332	2,155	823	38.2%	
Unincorporated Burke County	580	936	1,624	688	42.4%	
Georgia	275,368	503,217	499,411	-3,806	-0.8%	

Source: U.S. Census Bureau; American Community Survey



AFFORDABLE HOUSING PROGRAM

The City of Waynesboro has committed to cleaning up its city in many ways, but one of the most visible is its investment in a substantial affordable housing program for low income residents living in target areas. Since 2006, the City of Waynesboro has completed half a dozen Community Development Block Grant (CDBG) and Community HOME Investment Program (CHIP) grants that were awarded. Either with rehabilitation or complete reconstruction, the City of Waynesboro has twentyfour houses that were brought up to code greatly improving the quality of life for the low income residents of the households. The City intends to further promote fair housing practices for its citizens with housing programs in the future. Using CHIP funds , the city has completed construction on the first for sale three bedroom, two bath house for sale to a qualified low-to-moderate income household. The home is currently being marketed and several applicants are in the approval process. The city will build a second home for sale once the current home is sold.

The City of Waynesboro is a graduate of and is a certified alum of UGA's Georgia Initiative for Community Housing program. This program involves the team members in biannual retreats where training promotes affordable housing practices. The City employs a community development director, a building inspector, and a code enforcement officer.

The City of Waynesboro developed its first Housing Action Plan (HAP) in 2005 and updated the HAP in 2017. The City has an Urban Redevelopment Plan, adopted April 21, 2017, that defines the city's blighted area as, "....all area in the City limits north of 6th Street (State Highway 56) and all property east of the Norfolk Southern Railway that lies north of McIntosh Creek." The City will be updating the URP and HAP in 2024 to develop a Revitalization Area Strategy to apply for CDBG annually to address housing and slum and blight issues as it pertains to dilapidated abandoned housing units.













BEFORE

AND

AFTER RECONSTRUCTION

WAYNESBORO CHIP









The services of community facilities are the professional core of a community and the efficiency with which they are provided is looked at closely for attraction of residents, businesses, and industries to come to a community for quality of life. The following community services and facilities are described with information to assist the jurisdictions of Burke County with an analysis for this purpose.



AIRPORT

The Waynesboro-Burke County Airport (BXG), with a 4,000 foot runway, is located at 475 Airport Road, just off of Highway 25 South. Burke County is spending SPLOST IV and Capital Improvement Program funds to make significant improvements to the facility over the next five years that will improve accessibility and safety. Such projects as a 1,000 foot runway extension, apron expansion, parallel taxiway, T-Hanger, fuel facility, rotating beacon, and security fencing will be constructed. Burke County Board of Commissioners governs the airport.

Burke County Sheriff's Office provides law enforcement protection throughout the unincorporated county and for Girard, Keysville, and Vidette. Sardis and Midville have a police department. The Sheriff's office provides the county jail with 104 beds. There are 70 deputies and 30 jailers with arrest powers.

ANIMAL SERVICES

Waynesboro animal control falls under the Police Department and they have an adoption program. Burke County Animal Control facility opened in December 2020.

FIRE, LAW ENFORCEMENT, & EMA

Burke County EMA has a headquarters station located at the intersection of SR 24 and US 25 Bypass near Waynesboro. The other 12 stations are located throughout unincorporated Burke County. Each station has employees who are cross-trained as either a firefighter/paramedic or firefighter/medical technician allowing them to provide both fire and emergency medical services in their territory. There are about 110 career and volunteer firefighters. Waynesboro has one fire department with 9 career, 2 reserve, and volunteer firefighters. Burke County's ISO rating is 4. Waynesboro's ISO rating is 4; Girard, Midville, and Sardis ISO rating is 5, Vidette ISO rating is 4, Keysville ISO rating is 1. Fire services are provided by Burke County EMA for the municipalities.



LIBRARIES

The Burke County Public Library is located in Waynesboro and is part of the Greater Clarks Hill Regional Library System. Burke County, Midville, Sardis, and Waynesboro provide some financial support for the library. Branch libraries are located in Midville and Sardis.





BURKE COUNTY SENIOR CENTER

The Burke County Senior Center is located at 717 West 6th Street in Waynesboro. Transit is provided for seniors to the Center. Seniors are given opportunities for health and wellness programs, recreational activities, and other programs to improve their lives. Burke County finished a CDBG grant for renovations and expansion to the building in 2021.

WATER SUPPLY & WATER POLLUTION CONTROL TREATMENT

Critical to community infrastructure are a water treatment plant, wells, and water storage that provide adequate water supply for household. commercial, and industrial use. Waynesboro supplies water to its jurisdictional territory, as does Sardis, Keysville, Girard, Midville, and Vidette. Burke County does not own a water system. In the incorporated areas of Burke County, individual households have wells, as do some industrial sites. All local governments with a water system have an ordinance requiring household hook up to city water. Municipalities lean on grant and loan funds through CDBG, USDA, and GEFA to help maintain the existing systems and to assist with funding improvements for low income areas. Maintaining water systems to EPD standards is required.

SEWERAGE SYSTEMS AND WASTEWATER TREATMENT


Where possible, there are sewerage systems in place throughout the municipalities. Burke County does not own a sewerage system. Waynesboro, Keysville, Midville, and Sardis own and operate their own wastewater treatment plants and sewerage systems for household and industrial solid waste. Unincorporated Burke County, Girard, and Vidette households have septic tanks.

PARKS AND RECREATION

Burke County's Recreation Department has as its mission that it is, "... responsible for organizing, conducting and maintaining the highest quality of recreation services for all citizens of Burke County." With the second largest county in land mass in Georgia, the Burke County Recreation Department offers a wide variety of programs and no child is turned down due to cost of program registration. The main office is located at Jonathan Broxton Park, 465 Burke Veterans Parkway, and has eight ball fields for softball, baseball, and football. Citizens Park, 102 Highway 24 South, has a full gymnasium, six tennis courts, pro shop, and six soccer fields. Passive parks are located throughout the county with bastketball courts and playground equipment located at Clark Place Road, Keysville, Midville, Gough, and North View Drive off Story Mill Road. Burke County Recreation offers a boxing and fitness center that is free. The Burke County Boxing Club is currently undergoing renovations (see photos below) as a CDBG project, scheduled to finish December 2023.







Waynesboro has a large city park at 5th and Liberty Streets complete with a gazebo and playground equipment, and picnic tables. The City also has parks with basketball courts and playgrounds on 6th Street, Davis Street, and 9th Street.

Recreation is important for physical and mental health and all local governments are encouraging walking trails to be used within their jurisdictions, as well as planning for additional trails.

HOSPITAL AND MEDICAL SERVICES

The Burke County Medical Center is a 40-bed general acute care hospital located in town. It provides emergency care, orthopedics, cardiology, cardiopulmonary, radiology, gastroenterology and physical therapy. The newest service offered is the Burke Medical Center Rural Health Clinic, 301 Jones Avenue, open seven days a week.

Support for rural hospitals is important because saving a life can be the difference in how quickly someone can be treated locally. All rural hospitals in Georgia are struggling. Telemedicine is one way to improve access to healthcare. Another way is improving high speed internet access at hospitals, clinics, and residences.

Keysville is served by University Healthcare Clinic on a part-time basis. This facility provides rural health care for Keysville's citizens.









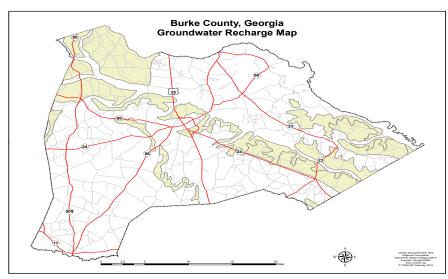




Burke County and the municipalities have natural and cultural resources that offer potential opportunity for enriching economic development. It is important to recognize areas where natural resources should be protected as environmentally sensitive for future generations. This section provides information about the following natural and cultural resources within the county:

- Groundwater Recharge Areas
- Wetlands
- Flood Plains
- Soil Types





Wetlands in Burke County (right)

Wetlands can be defined as lands which are saturated, either permanently or seasonally, which create an ecosystem that contains characteristic vegetation which has adapted to the unique soil conditions. Wetlands serve as a unique habitat as a breeding ground for fish and wildlife and as a home for unique plant and animal species that have adapted to these special conditions.

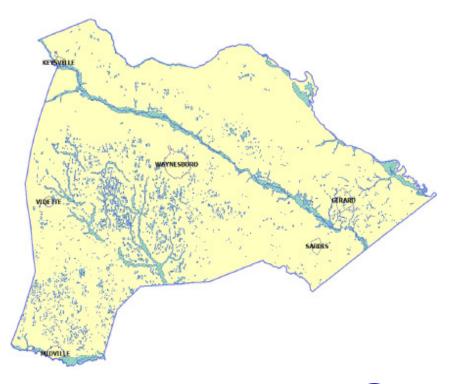
The Georgia Department of Natural Resources has identified five categories of wetlands that require special protection through ordinances:

- Open Water Wetlands
- Forested Wetlands
- Non-forested Emergent Wetlands
- Altered Wetlands
- Scrub/Shrub Wetlands

Land uses for wetland areas should be limited to low to no impact uses which include harvesting of lumber and timber and wildlife and fishery management.

Groundwater Recharge in Burke County (left)

These are specific surface areas where water passes through the ground to replenish under ground water sources. These areas are sensitive areas that should be given special attention and protection due to the reliance of these underground water sources for a majority of residents. The danger of toxic or hazardous waste contamination of this water supply is a possibility which must be considered when discussing the development or placement of any type of facility in these areas.







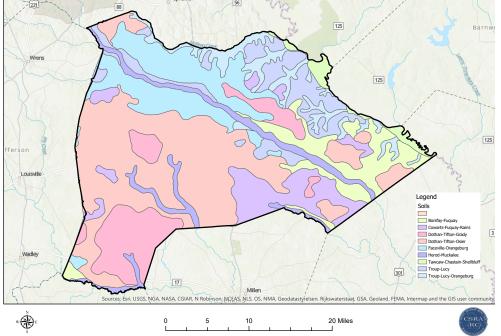
Flood Zones in Burke County (left)

Flooding can be defined as a situation in which an overflow of water submerges land which usually is not inundated with water. A floodplain is an area designated to store natural water and conveyance, maintain water quality, and provide groundwater recharge. Flood Zones are determined by the U.S. Federal Emergency Management Agency's Flood Insurance Rate map. Areas delineated in the 100-year flood plain include portions of each incorporated area within Burke County.

Soils Types in Burke County (right)

The U.S. Department of Agriculture's Natural Resources Conservation Service has determined that the following different soil profile areas are in Burke County which represent a succession of soil layers of verying thickness and physical chemical properties:

Bonifay-Fuquay
Cowarts-Fuquary-Rains
Dothan-Tifton-Grady
Dothan-Tifton-Osier
Faceville-Orangeburg
Herod-Muckalee
Tawcaw-Chastain-Shellbluff
Troup-Lucy
Troup-Lucy-Orangeburg





Cultural Resources

Burke County and the municipalities have a rich history with many resources they are responsible for preserving and maintaining. Listed below are historic resources, documented architecturally and historically, that are listed in the National Register of Historic Places (NR), National Park Service, Department of the Interior.

BURKE COUNTY

Hopeful Baptist Church McCanaan Missionary Baptist Church and Cemetery Sapp Plantation Burke County Courthouse (thematic statewide)

WAYNESBORO

John James Jones House (The Shadows)
Waynesboro Commercial Historic District (contained in citywide)
Waynesboro Historic District (citywide and the 2000th NR
nomination listed in the state of Georgia)



Waynesboro has achieved Certified Local Government designation. This federal, state, and local partnership means the City has adopted an historic preservation ordinance, appointed an historic preservation commission (HPC), and is operating with a designated local district where design guidelines are used to regulate exterior material change of appearance.

Waynesboro's staff and HPC undergo training. This program has been successful in maintaining the city's sense of place.

The Burke County Archives, on Old Herndon Road, is a Neo-classical style building, a WPA late 1930's building, that was once the county jail. It is used by Burke County for county archives storage on the second floor and as museum space for history exhibits and for public genealogical research on the first floor. It is a repository for county, family and church records. The Burke County Genealogical Society is contracted by the Board of Commissioners to organize and operate the archives.



The Burke County Museum is located on Liberty Street in a circa 1840 historic building. The museum is open part-time with paid staff. This building houses exhibits of Burke County and Waynesboro history for education of local citizens and visitors.

COMMUNITY CENTERS are important for cultural life throughout Burke County and the municipalities. They bring together diverse groups of people for all kinds of community gatherings. Local governments rent these buildings to the public and are responsible for the building preservation and maintenance.

The Burke County Office Park and Auditorium is an event space that is available for public use.



The Waynesboro Ice Plant is a community landmark. Built circa 1905 to make ice, it remained in operation until the early 1970's. Equipment was installed in the early 20th century for the Ice Plant to become the electrical generating plant for all Waynesboro. The 7,000 square foot building was rehabbed using Transportation Enhancement and local funds for \$1.1 million. Today, the Waynesboro Ice Plant serves as a museum, meeting/event space, and trailhead for the greenway.



Girard's Community House was built as a school circa 1880. The town has restored the building for community events and rentals and is constantly making improvements.



The Charles Walker Human Development Center is Keysville's community center. Keysville holds community events, such as Come Back to Keysville, and the public can rent the facility.



The City of Midville is responsible for its circa 1930's Community Center. This historic building has many rooms for events and a playground alongside.



The City of Sardis has an historic school. Part of the school has been rehabbed as City Hall Annex. The classroom corridor behind the Annex can be rented for events.











LAND USE

The Burke County Joint Comprehensive Plan incorporates Character Area Maps as its principal means by which the long-term land use goals and policies of Burke County and its contained jurisdictions are represented. All seven local governments of Burke County decided to keep the same character areas from the previous 2018-2028 Plan. The character area descriptions, development patterns, and implementation strategies are largely taken from the 2018-2028 Plan, but updated where it makes sense.

The Burke County Comprehensive Plan includes a total of eighteen (18) character areas, with each jurisdiction using those that address their local land use for Unincorporated Burke County, Girard, Keysville, Midville, Sardis, Vidette, and Waynesboro. Each local government has a Character Area map, preferred development patterns with photographs, and implementation strategies to achieve the desired development patterns for the character area.

The Character Areas are listed:

- PRESERVE
- RURAL RESERVE/AGRICULTURE
- DEVELOPING SUBURBAN AND EXURBAN
- SUBURBAN TOWN NEIGHBORHOOD
- TRADITIONAL TOWN NEIGHBORHOOD
- GOUGH TOWN NEIGHBORHOOD
- Town Neighborhood Revitalization
- EDUCATION/INSTITUTION
- MEDICAL DISTRICT
- LIBERTY ST COMMERCIAL CORRIDOR
- SR24 COMMERCIAL CORRIDOR
- 6TH STREET CORRIDOR
- Downtown/Town Center
- LIBERTY ST TRANSITIONAL CORRIDOR
- ENERGY PRODUCTION DISTRICT
- Industrial and Employment Center
- TRADITIONAL INDUSTRIAL/COMMERCIAL
- RURAL VILLAGE



LAND USE

When interpreting how best to use the Comprehensive Plan's Character Area Maps and supporting narratives, the reader should be mindful of the following two parameters:

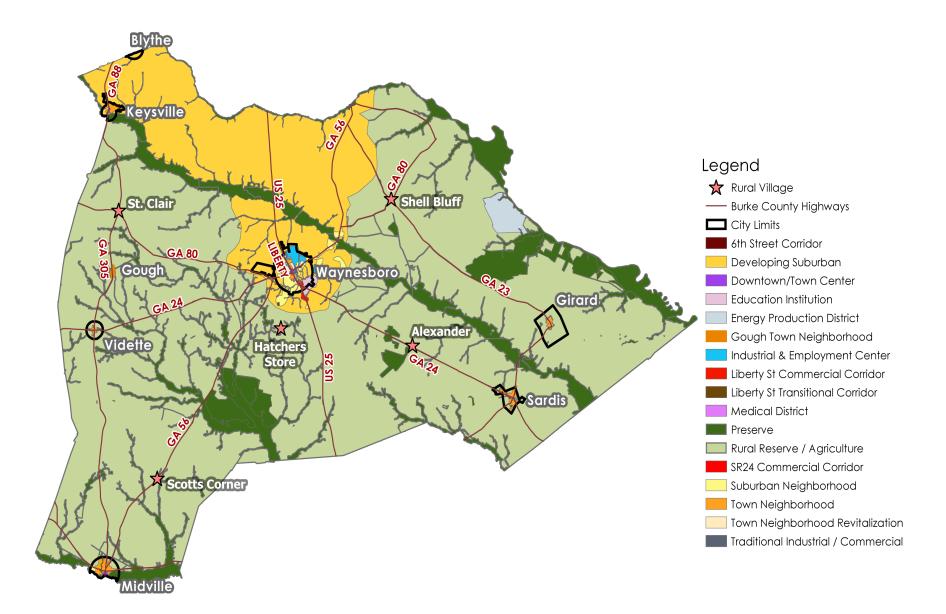
CHARACTER AREA BOUNDARIES: Unlike parcel-specific future land use maps, character area boundaries are conceptual and may cross parcel lines. The character area boundaries in this document represent "approximate" character area location. This flexibility allows the governing body charged with implementing the plan to make decisions based on changing conditions while reducing the need to continually amend the comprehensive plan. As a result, it is possible to assume that small parcels located directly adjacent to one or more character areas may be permitted by the local government to develop according to the parameters of the adjacent area rather than the area in which it is located. Such an action should be taken sparingly and the decision should only be made if the local government can show that it is consistent with the recommendations provided in other sections of the Comprehensive Plan or other local policy document. For the most part however, tracts should develop according to the parameters established in the specific character area in which it is located. Each jurisdiction is strongly encouraged to initiate amendments to their Character Area Map whenever the community intends to promote a development pattern in an area that is contrary to the adopted map.

CHARACTER AREA NARRATIVES: The narratives of character areas correspond to the local jurisdictions Character Area Map and should be viewed as general policy statements - as statements of intent. Their use and applicability is similar to those other goals and policy statements found in the Community Goals. They should inform future development decisions and perhaps form the basis for more detailed topic-specific studies in the future.





LAND USE: CHARACTER AREAS BURKE COUNTY





Burke County's expansive land mass has always been used as primarily agricultural. There are natural areas such as floodplains and wetlands that should be preserved. North Burke County has felt the developing suburban pattern of growth as a bedroom community for Augusta-Richmond County and as growth for population eager to seek a rural area of natural beauty. As well, Burke County has many crossroads communities that are located at intersections throughout the county. Each Character Area is described below:

PRESERVE

The Preserve character area describes primarily undeveloped natural lands and environmentally sensitive areas that are not suitable for urban or suburban development. These areas include flood plains, wildlife management areas, public parks and other environmentally sensitive areas.

Development Patterns

The development pattern should seek to:

- Minimize impervious surfaces
- Protect water quality
- Preserve natural resources, habitats, views, and rural/agricultural character
- Protect open space in a linear pattern, typically following the flood plain of river and stream corridors and accommodate greenways
- Provide opportunities for low-impact recreation (e.g. canoeing, fishing, hunting, hiking, etc.) and environmental education

Primary Land Uses

- Undeveloped areas left in their natural state
- Passive Parks
- Agriculture

- Adopt a zoning/land use regulation ordinance
- Prepare a Greenways Master Plan, in particular for Briar Creek and the Savannah River
- Acquire land for a County-wide greenway network
- Adopt Stormwater Management Ordinance, which includes the Stormwater Better Site Design Standards as a potential tool to help conserve natural areas, reduce impervious surfaces and better integrate stormwater treatment in site planning and design
- Enforce stormwater BMPs to enhance waterway protection
- Adopt specific cross sections for roads that cross these areas
- Promote these areas as passive-use tourism and recreation destinations
- Encourage use of Agricultural Best Management Practices for Protecting Water Quality
- Enforce "Part V" Environmental Ordinances (river corridor and watershed protection)
- Promote the use of conservation easements and conservation tax credits by landowners
- Discourage extension of public utilities, especially sewer, that would encourage development of these areas
- Follow Best Management Practices (BMPs) for erosion and sedimentation, as defined in the Georgia Erosion and Sedimentation Act
- Adopt appropriate stream and reservoir buffers, septic tank set backs and prohibit uses that are prone to pollution





RURAL RESERVE/AGRICULTURAL

The Rural Reserve/Agricultural character area includes undeveloped rural land suited for agricultural, conservation subdivisions or large-lot residential uses. Development in the area should respect the county's long term farming tradition. Most of the rural reserve/agricultural character area lacks infrastructure, such as water and sewer, that makes suburban/urban development unsuitable. However, property owners continue to have low-density residential subdivision rights. If the rural land is subdivided, then property in this character area should have large minimum lot sizes (10 acres or more) or follow Conservation Subdivision principles in order to retain as much of the open space and rural character as possible and protect the existing water supply watershed.

Development Patterns

The development pattern should seek to:

- Preserve economic function of agriculture, livestock and forestry
- Preserve rural character, view sheds, and natural features/ resources
- Preserve natural hydrology and drainage ways and utilize natural features for stormwater management
- Cluster new residential development in a Conservation Subdivision design that incorporates significant amounts of open space and natural conservation areas or require a large minimum rural lot size (more than 10 acres)
- Connect new conservation subdivisions to greenways where possible
- Allow unpaved roads and shared driveways that provide access for up to six residences
- Limit impacts of new development on the environment, including reducing limits on clearing and grading
- Develop low-intensity uses

Primary Land Uses

- Agricultural
- Single Family Residential (very large lot or Conservation Subdivision)
- Passive recreation
- Public Institutional (at rural scale only)

- Adopt a zoning/land use regulation ordinance
- Adopt a policy that discourages extension of public utilities into these areas
- Enforce BMPs for any land disturbance activities, including tree harvesting and utility construction
- Adopt a Conservation Subdivision Ordinance
- Adopt typical street cross-sections for these areas that identify appropriate width and configuration and that require paved roads to use drainage swales in lieu of curb and gutter
- Adopt Stormwater Management Ordinance, which includes the Stormwater Better Site Design Standards as a potential tool to help conserve natural areas, reduce impervious surfaces and better integrate stormwater treatment in site planning and design
- Increase buffer requirements between agricultural and nonagricultural uses
- Adopt policies that require setting aside land as part of subdivision development for greenways
- Promote the use of conservation easements and conservation tax credits by landowners to help preserve viable farmland
- Encourage the use of Transfer of Development Rights (TDR)
- Protect farmland, open space, and environmentallysensitive private lands by maintaining large lot sizes (e.g. at least 10 acres)









RURAL VILLAGE

Rural Village character areas serve rural and agricultural areas and are located at an important crossroads where some form of commercial activity is needed, such as food and gas. Although the service centers seem to come and go, the community remains. Rural village commercial areas in Burke County are Alexander, Shell Bluff, Hatchers Store, St. Clair and Scotts Corner.

Development Patterns

The development pattern should seek to:

- Protect rural character
- Provide small-scale commercial opportunities for meeting local needs
- Encourage compatible architecture styles that maintain the regional rural character rather than "franchise" or "corporate" architecture
- · Limit clearing and grading
- Reduce access points along the highway
- Connect to greenways/trail system, wherever possible
- Accommodate residential growth that respects the rural character and open spaces (large-lot development or conservation subdivisions)

Primary Land Uses

- Single-family residential
- Public/Institutional
- Passive parks
- Neighborhood commercial/retail

- · Adopt a zoning/land use regulation ordinance
- · Adopt minimum standards for commercial building and site design
- Adopt a Conservation Subdivision Ordinance
- Widen roadways only when absolutely necessary



GOUGH TOWN NEIGHBORHOOD

Gough is a community located along SR 305 midway between intersections SR 24 in Vidette and SR 80. Gough is unincorporated and is made up of modest homes on narrow lots lining narrow streets arranged in a grid pattern. Gough's challenges are with concentrated poverty, deteriorating housing stock and lack of economic opportunity. Small lots pose challenges with meeting septic requirements and lot requirements of land development regulations.

Development Patterns

The development pattern should seek to:

- Protect the rural town character
- Provide small-scale commercial opportunities for meeting local needs
- Limit clearing and grading
- Reduce access points along the highway
- · Connect to greenways/trail system, wherever possible
- Accommodate residential growth that respects the rural character and open spaces (large-lot development or conservation subdivisions)
- Focus on reinforcing stability by encouraging more home ownership and maintenance or upgrade of existing properties
- Encourage in-fill residential development on vacant or under utilized lots
- Provide safe facilities for pedestrians, school buses, and bicyclists using the road right-of-way

Primary Land Uses

- Single-family residential
- Public/Institutional
- Passive parks
- Neighborhood commercial/retail

- · Adopt a zoning/land use regulation ordinance
- Adopt minimum standards for commercial building and site design

- Adopt a Conservation Subdivision Ordinance
- Add traffic calming improvements, sidewalks and increased street interconnections to improve walkability within existing neighborhoods
- Limit driveway spacing along the highway frontage and align driveways where needed to improve traffic flow







DEVELOPING SUBURBAN

The Developing Suburban character area covers a developing section of North Burke County moving from the Richmond County line farther than two miles, and with extensions South along the US 25, SR 88, SR 23, SR 80 and Old Waynesboro Road corridors. A majority of the character area is located north of Briar Creek, though there are large areas within and adjacent to the city limits of Waynesboro.

Managing growth in these areas requires land use and design regulatory tools for sustainable development patterns. Burke County an updated Land Development Code with Site Design Standards for Base Zoning Districts, Site Design standards for Specific Uses, Conventional Subdivision Design Standards, Buffers, and Infrastructure Improvements in January 2019. The Land Development Code with its Zoning Map will ensure sustainable development patterns that will provide a variety of housing choices, places to work and shop and other civic uses within each new neighborhood. Sewer and water services regulations will be essential for ensuring long-range development in this character area.

Developing Suburban areas should include commercial, mixed use, multi-family and other uses as they build out over the next 25 years. Sub-area plans for these areas would ensure the appropriate mix of uses, proper urban design and development of necessary transportation infrastructure such as pedestrian and vehicular connectivity and street types in order to ensure that the character area is implemented. Guidelines are needed to encourage pedestrian-friendly neighborhoods that are accessible to transit, adequate open space, strategically placed civic buildings, and a connected system of streets and housing choices.

Development Patterns

The development pattern should seek to:

 Encourage master-planned, traditional neighborhood development (TND) that blends residential development with schools, parks, recreation, retail businesses and services that are linked in a compact pattern that encourages walking and minimizes the need for auto trips within the subdivision

- Promote street design that fosters traffic calming such as narrower residential streets, on-street parking and street trees
- Provide connected system of streets within new subdivisions and connect to existing subdivisions.
- Provide safe facilities for pedestrians, schools buses, and bicyclists using the road right-of-way including sidewalks and street trees
- Connect to a network of greenways/trails, wherever possible
- Accommodate a variety of housing choices
- Provide adequate open space with active and passive recreation opportunities for area residents
- Maintain the natural tree canopy as much as possible

Primary Land Uses

- Single-family residential
- Mixed Use (when part of a master plan or outlined by a suburban master plan)
- Multi-family (when part of a master plan or outlined by a suburban master plan)
- Commercial (when part of a master plan or outlined by a suburban master plan)
- Passive and active recreation
- Public/Institutional





DEVELOPING SUBURBAN

Implementation Strategies

- Enforce updated Burke County Land Development Code ordinance for land use/zoning
- Prepare North Burke County Suburban Master Plans for Developing

Suburban areas shown in this portion of the county that include:

- o Identify mixed use and commercial nodes
- o Connector/Collector street plan
- o Sidewalk requirements and cross sections
- o Greenspace master plan
- o Updated traffic study requirements
- o Bike/Ped/Greenways Master Plan
- Develop long-range sewer service master plan
- Coordinate with cities to provide sewer to areas where growth is anticipated adjacent to existing incorporated areas.
- Develop long-range water service master plan
- Expand water services to include developing areas
- Adopt a Traditional Neighborhood Development Ordinance
- Adopt a Conservation Subdivision Ordinance
- Adopt a Landscape and Buffer Ordinance
- Adopt a Tree Protection/Replacement Ordinance that limits clearing and grading and therefore maintain the natural tree canopy as much as possible
- Adopt maximum lot coverage requirements
- Promote the use of common area drain fields and/or neighborhood-scale sewerage treatment systems to reduce parcel size in areas that must be serve by septic tank







SUBURBAN TOWN NEIGHBORHOOD

The Suburban Town Neighborhood character area is the typical type of suburban residential subdivision development that has occurred since post World War II. Neighborhoods usually have low pedestrian orientation, larger lot sizes, a high to moderate degree of building separation, and are predominantly residential with scattered civic buildings and varied street patterns (often curvilinear) that include cul-de-sacs.

Neighborhoods included in this character area are generally stable and contain improved pedestrian and bicycle trails that encourage walking and cycling as a transportation option. Suburban Town Neighborhood areas in unincorporated Burke County include the SR 80/SR 56 corridor northeast of Waynesboro, developed portions of Clark Place Road and Bates Road and the Country Club area south of Waynesboro.

Development Patterns

The development pattern should seek to:

- Focus on reinforcing stability by encouraging more home ownership and maintenance or upgrade of existing properties
- Encourage infill residential development on vacant or underutilized lots
- Locate schools, community centers, or well-designed small commercial activity centers at suitable locations within walking distance of residences
- Encourage comparable architectural styles that maintain the regional character and do not include franchise or corporate architecture
- Provide safe facilities for pedestrians, school buses, and bicyclists using the road right-of-way
- Enhance the pedestrian-friendly environment by adding sidewalks and creating other pedestrian-friendly multi-use trail/ bike routes linking neighboring communities and major destinations such as libraries, neighborhood centers, health facilities, commercial clusters, parks, schools, etc.
- Add traffic calming improvements, sidewalks and increased street interconnections to improve walkability within existing neighborhoods

 Limit driveway spacing along the highway frontage and align driveways where needed to improve traffic flow

Primary Land Uses

- Parks, Recreation and Conservation
- Single Family Residential
- Multi-Family Residential (though limited)
- Public Institutional

- Adopt Traditional Neighborhood Development ordinance
- Adopt a policy framework to prevent encroachment of inappropriate automobile oriented development that would adversely affect the quality of life and public realm
- Adopt a collector street plan
- Adopt sidewalk requirements
- Adopt greenspace master plan
- Update traffic study requirements
- Develop Bike/Ped/Greenways Master Plan
- Update development regulations to address driveway and parking requirements





ENERGY PRODUCTION DISTRICT

Plant Vogtle, a nuclear power plant, and the associated uses and services it attracts is located along the Savannah River in rural northeast Burke County. The plant provides thousands of jobs to Burke County and regional residents. The plant infrastructure is located on large tracts of land. Large solar farms are located nearby from which Plant Vogtle purchases power.

Development Patterns

The development pattern should seek to:

Large industrial type buildings served exclusively by the automobile

Primary Land Uses

- Industrial
- Transportation/Communication/Utilities
- Solar Farms

Implementation Strategies

 Prepare feasibility study for direct roadway connection between Waynesboro and Plant Vogtle







INDUSTRIAL AND EMPLOYMENT CENTER

The Industrial Employment Center character area describes large tracts of land, campus, or industrial development with a high degree of access by vehicular traffic, on-site parking, and a low degree of open space. Industry can include manufacturing, wholesale trade, distribution, assembly, and processing activities. While attracting new industry is important to the economic health of the County, the intent of the industrial character area is to balance growth with environmental considerations.

The industrial character area is intended to accommodate low and high intensity industry in locations that have state route and rail access. Most industrial property is located in northeast Waynesboro (including portions of unincorporated Burke county) along Mill Road between US 25 and SR 56. The Development Authority of Burke County (DABC) controls much of this property.



The development pattern should seek to:

- Provide diverse industry
- Protect air and water quality
- Prevent adverse impacts to natural resources and surrounding population
- · Address traffic impacts and circulation in site design
- Provide adequate buffers
- Limit visibility of industrial operations/parking from the highway
- · Limit grading and clearing

Primary Land Uses

- Light industrial
- · Heavy industrial

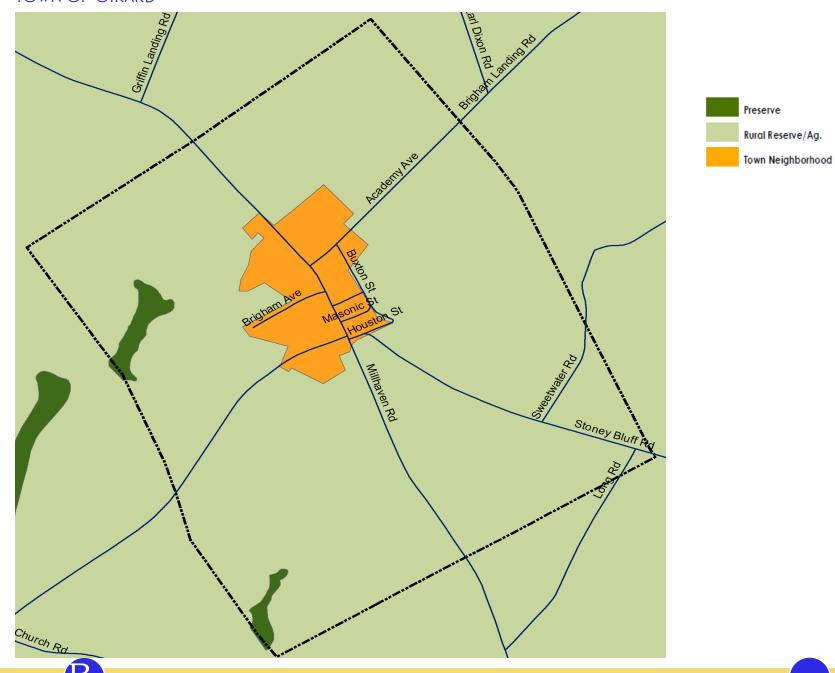
- Adopt design/development standards for industrial sites
- Create a "development impact matrix" to determine potential impacts of specific industries on the environment and infrastructure







LAND USE: CHARACTER AREAS TOWN OF GIRARD



Town of Girard: Character Areas

PRESERVE

The Preserve character area describes primarily undeveloped natural lands and environmentally sensitive areas that are not suitable for urban or suburban development. These areas include flood plains, wildlife management areas, public parks and other environmentally sensitive areas.

Development Patterns

The development pattern should seek to:

- Minimize impervious surfaces
- Protect water quality
- Preserve natural resources, habitats, views, and rural/agricultural character
- Protect open space in a linear pattern, typically following the flood plain of river and stream corridors and accommodate greenways
- Provide opportunities for low-impact recreation (e.g. canoeing, fishing, hunting, hiking, etc.) and environmental education

Primary Land Uses

- Undeveloped areas left in their natural state
- Passive Parks
- Agriculture

- Adopt a zoning/land use regulation ordinance
- Prepare a Greenways Master Plan
- Acquire land for greenway network
- Adopt Stormwater Management Ordinance, which includes the Stormwater Better Site Design Standards as a potential tool to help conserve natural areas, reduce impervious surfaces and better integrate stormwater treatment in site planning and design
- Enforce stormwater BMPs to enhance waterway protection
- Adopt specific cross sections for roads that cross these areas
- Promote these areas as passive-use tourism and recreation destinations

- Encourage use of Agricultural Best Management Practices for Protecting Water Quality
- Enforce "Part V" Environmental Ordinances (river corridor and watershed protection)
- Promote the use of conservation easements and conservation tax credits by landowners
- Discourage extension of public utilities, especially sewer, that would encourage development of these areas
- Follow Best Management Practices (BMPs) for erosion and sedimentation, as defined in the Georgia Erosion and Sedimentation Act
- Adopt appropriate stream and reservoir buffers, septic tank set backs and prohibit uses that are prone to pollution





RURAL RESERVE/AGRICULTURAL

The Rural Reserve/Agricultural character area includes undeveloped rural land suited for agricultural, conservation subdivisions or large-lot residential uses. Development in the area should respect the town's long term agricultural farming tradition. Most of the rural reserve/agricultural character area lacks infrastructure, such as water and sewer, that makes suburban/urban development unsuitable. However, property owners continue to have low-density residential subdivision rights. If the rural land is subdivided, then property in this character area should have large minimum lot sizes (10 acres or more) or follow Conservation Subdivision principles in order to retain as much of the open space and rural character as possible and protect the existing water supply watershed.

Development Patterns

The development pattern should seek to:

- Preserve economic function of agriculture, livestock and forestry
- Preserve rural character, view sheds, and natural features/ resources
- Preserve natural hydrology and drainage ways and utilize natural features for stormwater management
- Cluster new residential development in a Conservation Subdivision design that incorporates significant amounts of open space and natural conservation areas or require a large minimum rural lot size (more than 10 acres)
- Connect new conservation subdivisions to greenways where possible
- Allow unpaved roads and shared driveways that provide access for up to six residences
- Limit impacts of new development on the environment, including reducing limits on clearing and grading
- Develop low-intensity uses

Primary Land Uses

- Agricultural
- Single Family Residential (very large lot or Conservation Subdivision)

- Passive recreation
- Public Institutional (at rural scale only)

- Adopt a zoning/land use regulation ordinance
- Adopt a policy that discourages extension of public utilities into these areas
- Enforce BMPs for any land disturbance activities, including tree harvesting and utility construction
- Adopt a Conservation Subdivision Ordinance
- Adopt typical street cross-sections for these areas that identify appropriate width and configuration and that require paved roads to use drainage swales in lieu of curb and gutter
- Adopt Stormwater Management Ordinance, which includes the Stormwater Better Site Design Standards as a potential tool to help conserve natural areas, reduce impervious surfaces and better integrate stormwater treatment in site planning and design
- Increase buffer requirements between agricultural and nonagricultural uses
- Adopt policies that require setting aside land as part of subdivision development for greenways
- Promote the use of conservation easements and conservation tax credits by landowners to help preserve viable farmland
- Encourage the use of Transfer of Development Rights (TDR)
- Protect farmland, open space, and environmentallysensitive private lands by maintaining large lot sizes (e.g. at least 10 acres)





Town of Girard: Character Areas

TOWN NEIGHBORHOOD

Girard is a small rural town located in southeast Burke County on SR 23. The town boundaries extend well beyond the developed area of the town on all sides.

The Town Neighborhood Character Area is suitable for the land use of the town of Girard in the developed portion. The town is predominantly residential with a low degree of building separation. Girard has small, regular lots, with buildings close to or at the front of the property line and on-street and parking on driveways in the property yards. The town does have some neighborhood scale businesses scattered throughout the area.

Girard is somewhat clustered around the former historic school and its campus of green grass in a town square. The former school gymnasium houses City Hall. There is a walking trail on the campus that will be enhanced in the next five years. Residential houses surround the green and some service businesses are within the district.

Development Patterns

The development pattern should seek to:

- Respect the traditional building placement, with homes that are closer to the street and have minimum separation between adjacent dwellings
- Promote sensitive building rehabilitation that is in keeping with a building's existing architectural style and scale and that of neighboring homes
- Promote a pedestrian-scale community, with emphasis on walkability (sidewalks and recessed, detached and/or rear entry garages) and social interaction (large front porches)
- Provide new housing opportunities that are created out of former or underused public/institutional, commercial, warehouse or industrial spaces
- Accommodate senior housing opportunities, which can be integrated into the existing development pattern and can benefit from close proximity to downtown goods and services
- Accommodate in-fill development that compliments the scale, setback and style of existing adjacent homes

 Maintain existing homes and character defining site features (e.g. drives, walls, lighting, landscaping, tree cover)

Primary Land Uses

- Residential
- Public/Institutional
- Parks/Recreation/Conservation
- Retail/Commercial

- Traffic calming
- Infill development program a comprehensive strategy for encouraging infill development in particular areas of the community while also regulating this development to ensure protection of quality of life in affected neighborhoods
- Flexible subdivision regulations revising subdivision regulations to enable infill development where existing lot sizes may not meet current requirements, but where development on such a lot would not negatively impact the public health, safety or welfare or negatively impact surrounding properties
- Create an inventory of buildings or vacant lots suitable for development with scale and design like the neighborhood
- Encourage building new houses based on the surrounding building's existing architectural style and scale and that of neighboring homes
- Preserve the green space that is the core of Girard and its walking trail
- Make improvements to the trail for pedestrian ease of use





LAND USE: CHARACTER AREAS CITY OF KEYSVILLE





Keysville is located as the northernmost city in rural northwest Burke County on the county line at the intersection of SR 88 and SR 305. It is situated on the top of a sandy hill that once had a train track traveling over it. Most of the town buildings slope down the hill. Keysville has the potential for surburban growth from the Augusta-Richmond County area that would cause growth to the north and northeast of town.

PRESERVE

The Preserve character area describes primarily undeveloped natural lands and environmentally sensitive areas that are not suitable for urban or suburban development. These areas include flood plains, wildlife management areas, public parks and other environmentally sensitive areas.

Development Patterns

The development pattern should seek to:

- Minimize impervious surfaces
- Protect water quality
- Preserve natural resources, habitats, views, and rural/agricultural character
- Protect open space in a linear pattern, typically following the flood plain of river and stream corridors and accommodate greenways
- Provide opportunities for low-impact recreation (e.g. canoeing, fishing, hunting, hiking, etc.) and environmental education

Primary Land Uses

- · Undeveloped areas left in their natural state
- Passive Parks
- Agriculture

- Adopt a zoning/land use regulation ordinance
- Prepare a Greenways Master Plan
- Acquire land for greenway network
- Adopt Stormwater Management Ordinance, which includes the Stormwater Better Site Design Standards as a potential tool to help conserve natural areas, reduce impervious surfaces and better integrate stormwater treatment in site planning and design
- Enforce stormwater BMPs to enhance waterway protection
- Adopt specific cross sections for roads that cross these areas
- Promote these areas as passive-use tourism and recreation destinations
- Encourage use of Agricultural Best Management Practices for Protecting Water Quality
- Adopt and enforce "Part V" Environmental Ordinances (water shed, groundwater recharge, and wetlands protection)
- Promote the use of conservation easements and conservation tax credits by landowners
- Discourage extension of public utilities, especially sewer, that would encourage development of these areas
- Follow Best Management Practices (BMPs) for erosion and sedimentation, as defined in the Georgia Erosion and Sedimentation Act
- Adopt appropriate stream and reservoir buffers, septic tank set backs and prohibit uses that are prone to pollution





RURAL RESERVE/AGRICULTURAL

The Rural Reserve/Agricultural character area includes undeveloped rural land suited for agricultural, conservation subdivisions or large-lot residential uses. Development in the area should respect the city's long term agricultural farming tradition. Most of the rural reserve/agricultural character area lacks infrastructure, such as water and sewer, that makes suburban/urban development unsuitable. However, property owners continue to have low-density residential subdivision rights. If the rural land is subdivided, then property in this character area should have large minimum lot sizes (10 acres or more) or follow Conservation Subdivision principles in order to retain as much of the open space and rural character as possible and protect the existing water supply watershed.

Development Patterns

The development pattern should seek to:

- Preserve economic function of agriculture, livestock and forestry
- Preserve rural character, view sheds, and natural features/ resources
- Preserve natural hydrology and drainage ways and utilize natural features for stormwater management
- Cluster new residential development in a Conservation Subdivision design that incorporates significant amounts of open space and natural conservation areas or require a large minimum rural lot size (more than 10 acres)
- Connect new conservation subdivisions to greenways where possible
- Allow unpaved roads and shared driveways that provide access for up to six residences
- Limit impacts of new development on the environment, including reducing limits on clearing and grading
- Develop low-intensity uses

Primary Land Uses

- Agricultural
- Single Family Residential (very large lot or Conservation Subdivision)

- Passive recreation
- Public Institutional (at rural scale only)

- Adopt a zoning/land use regulation ordinance
- Adopt a policy that discourages extension of public utilities into these areas
- Enforce BMPs for any land disturbance activities, including tree harvesting and utility construction
- Adopt a Conservation Subdivision Ordinance
- Adopt typical street cross-sections for these areas that identify appropriate width and configuration and that require paved roads to use drainage swales in lieu of curb and gutter
- Adopt Stormwater Management Ordinance, which includes the Stormwater Better Site Design Standards as a potential tool to help conserve natural areas, reduce impervious surfaces and better integrate stormwater treatment in site planning and design
- Increase buffer requirements between agricultural and nonagricultural uses
- Adopt policies that require setting aside land as part of subdivision development for greenways
- Promote the use of conservation easements and conservation tax credits by landowners to help preserve viable farmland
- Encourage the use of Transfer of Development Rights (TDR)
- Protect farmland, open space, and environmentallysensitive private lands by maintaining large lot sizes (e.g. at least 10 acres)





DEVELOPING SUBURBAN

The Developing Suburban character area in Keysville generally covers everything north and northeast of the established developed town neighborhood area. It also extends north along SR 88 to Blythe and Richmond County.

Developing Suburban areas should include commercial, mixed use, multi-family and other uses as they build out over the next 25 years. Since this area lacks an existing suburban street grid with established character, more detailed subarea planning is necessary. Suburban plans for this area would ensure the appropriate mix of uses, proper urban design and development of necessary transportation infrastructure (e.g. connectivity, street types, etc.) in order to implement the vision of the character area. Guidelines are needed to encourage pedestrian-friendly neighborhoods that are accessible to transit (when it becomes available), adequate open space, strategically placed civic buildings, a connected system of streets and housing choices.

Development Patterns

The development pattern should seek to:

- Encourage master-planned, traditional neighborhood development (TND) that blends residential development with schools, parks, recreation, retail businesses and services that are linked in a compact pattern that encourages walking and minimizes the need for auto trips
- Provide connected system of streets within new subdivisions and connect to existing subdivisions
- Provide safe facilities for pedestrians, schools buses, and bicyclists using the road right-of-way including sidewalks and street trees
- · Connect to a network of greenways/trails, wherever possible
- Accommodate a variety of housing choices
- Provide adequate open space with active and passive recreation opportunities for area residents
- Maintain the natural tree canopy as much as possible

Primary Land Uses

- Single-family residential
- Mixed Use (when designated as part of a master plan or outlined by a suburban master plan)
- Multi-family (when designated as part of a master plan or outlined by a suburban master plan)
- Commercial (when designated as part of a master plan or outlined by a suburban master plan)
- Passive and active recreation
- Public/Institutional

- · Adopt a zoning/land use regulation ordinance
- Prepare North Burke County Suburban Master Plans for Developing Suburban areas in this portion of the county that include:
 - o Identification of mixed use and commercial nodes
 - o Connector/Collector street plan
 - o Sidewalk requirements and cross sections
 - o Greenspace master plan
 - o Updated traffic study requirements
 - o Bike/Pedestrian/Greenways Master Plan
- Develop long-range sewer service master plan
- Expand sewer service to serve the developing areas
- Develop long-range water service master plan
- Expand water services to include developing areas
- Adopt a Traditional Neighborhood Development Ordinance
- Adopt a Conservation Subdivision Ordinance
- Adopt a Landscape and Buffer Ordinance
- Adopt a Tree Protection/Replacement Ordinance that limits clearing and grading and therefore maintain the natural tree canopy as much as possible
- Adopt maximum lot coverage requirements





TOWN NEIGHBORHOOD

The Town Neighborhood character area covers the mostly single family residential developed portion of the town with a traditional small, rural town development pattern. The area consists of mixture of relatively well-maintained and dilapidated homes with a distinct identity established by architectural design, building placement, street design, and street trees.

Development Patterns

The development pattern should seek to:

- Respect the traditional building placement, with homes that are close to the street and have minimum separation between adjacent dwellings
- Promote sensitive building rehabilitation that is in keeping with a building's existing architectural style and scale and that of neighboring homes
- Promote a pedestrian-scale community, with emphasis on walkability (sidewalks and recessed, detached and/or rear entry garages) and social interaction (large front porches)
- Provide new housing opportunities that are created out of former or underused public/institutional, commercial, warehouse or industrial spaces
- Accommodate senior housing opportunities, which can be integrated into the existing development pattern and can benefit from close proximity to the town center
- Accommodate in-fill development that compliments the scale, setback and style of existing adjacent homes
- Maintain existing homes and character defining site features (e.g. drives, walls, lighting, landscaping, tree cover)

Primary Land Uses

- Residential
- Public/Institutional
- Parks/Recreation/Conservation

- Traffic calming
- Infill development program a comprehensive strategy for encouraging infill development in particular areas of the community while also regulating this development to ensure protection of quality of life in affected neighborhoods
- Flexible subdivision regulations revising subdivision regulations to enable infill development where existing lot sizes may not meet current requirements, but where development on such a lot would not negatively impact the public health, safety or welfare or negatively impact surrounding properties





DOWNTOWN/TOWN CENTER

Keysville is rural, but has services that include a small convenience store, a post office, nursing home, and part-time medical facility. There is a city hall, community center, and several churches within the city limits. The city appears as a rural crossroads that is not connected with sidewalks. It does have water and sewer that can potentially create initiative for a downtown and businesses to locate there.

Development Patterns

The development pattern should seek to:

- Encourage new, mixed-use developments to share access to the major thoroughfares where feasible
- In mixed-use, multi-story development, require office/retail operations to be located on the first or ground floor and residential elements to be located above the first or ground floor
- Maintain adequate building and landscaping setbacks that promote safety and market visibility
- · Encourage on-street parking
- Promote the use of shared parking lots and/or parking decks
- Encourage pedestrian access via sidewalks and trail systems
- Encourage a diverse mix of commercial products and services
- Employ paving patterns, landscaping, lighting, bench seating and signage and incorporate pedestrian amenities such as benches and trash receptacles, into all development with public access

Primary Land Uses

- Mixed Use
- Commercial
- Multi-Family Residential
- Public/ Institutional
- · Parks/ Recreation/Conservation

Implementation Strategies

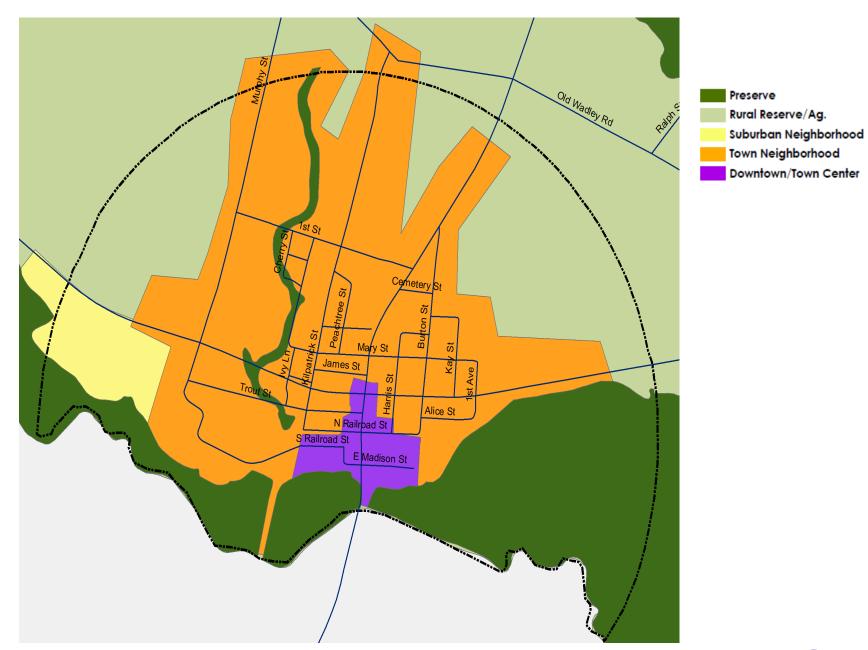
- Prepare a master plan for the Keysville Town Center
- · Adopt design guidelines for Keysville Town Center
- Increase participation from business owners and property owners in Keysville

 Construct new sidewalks or improve existing sidewalk accessibility or linkages from surrounding neighborhoods to the Downtown; A sidewalk assessment/ improvement overlay map may be required





LAND USE: CHARACTER AREAS CITY OF MIDVILLE





Midville is a located in rural southwest Burke County at the intersection of SR 17, SR 56 and SR 305. The small quaint downtown sits along an active railroad corridor that connects Macon to the Savannah River. The Ogeechee River is the southern border of Midville and Burke County. Midville is an intact historic town where commercial transitions to residential. There are some services such as a convenience store, a Burke County library branch, community center, businesses, several churches, and access to the Ogeechee River. There is an historic school and city cemetery.

PRESERVE

The Preserve character area describes primarily undeveloped natural lands and environmentally sensitive areas that are not suitable for urban or suburban development. These areas include flood plains, wildlife management areas, public parks and other environmentally sensitive areas.

Development Patterns

The development pattern should seek to:

- Minimize impervious surfaces
- Protect water quality
- Preserve natural resources, habitats, views, and rural/agricultural character
- Protect open space in a linear pattern, typically following the flood plain of river and stream corridors and accommodate greenways
- Provide opportunities for low-impact recreation (e.g. canoeing, fishing, hunting, hiking, etc.) and environmental education

Primary Land Uses

- Undeveloped areas left in their natural state
- Passive Parks
- Agriculture

- Adopt a zoning/land use regulation ordinance
- Prepare a Greenways Master Plan
- Acquire land for greenway network
- Adopt Stormwater Management Ordinance, which includes the Stormwater Better Site Design Standards as a potential tool to help conserve natural areas, reduce impervious surfaces and better integrate stormwater treatment in site planning and design
- Enforce stormwater BMPs to enhance waterway protection
- Adopt specific cross sections for roads that cross these areas
- Promote these areas as passive-use tourism and recreation destinations
- Encourage use of Agricultural Best Management Practices for Protecting Water Quality
- Adopt and enforce "Part V" Environmental Ordinances (water shed, groundwater recharge, and wetlands protection)
- Promote the use of conservation easements and conservation tax credits by landowners
- Discourage extension of public utilities, especially sewer, that would encourage development of these areas
- Follow Best Management Practices (BMPs) for erosion and sedimentation, as defined in the Georgia Erosion and Sedimentation Act
- Adopt appropriate stream and reservoir buffers, septic tank set backs and prohibit uses that are prone to pollution





RURAL RESERVE/AGRICULTURAL

The Rural Reserve/Agricultural character area includes undeveloped rural land suited for agricultural, conservation subdivisions or large-lot residential uses. Development in the area should respect the city's long term agricultural farming tradition. Most of the rural reserve/agricultural character area lacks infrastructure, such as water and sewer, that makes suburban/urban development unsuitable. However, property owners continue to have low-density residential subdivision rights. If the rural land is subdivided, then property in this character area should have large minimum lot sizes (10 acres or more) or follow Conservation Subdivision principles in order to retain as much of the open space and rural character as possible and protect the existing water supply watershed.

Development Patterns

The development pattern should seek to:

- Preserve economic function of agriculture, livestock and forestry
- Preserve rural character, view sheds, and natural features/ resources
- Preserve natural hydrology and drainage ways and utilize natural features for stormwater management
- Cluster new residential development in a Conservation Subdivision design that incorporates significant amounts of open space and natural conservation areas or require a large minimum rural lot size (more than 10 acres)
- Connect new conservation subdivisions to greenways where possible
- Allow unpaved roads and shared driveways that provide access for up to six residences
- Limit impacts of new development on the environment, including reducing limits on clearing and grading
- Develop low-intensity uses

Primary Land Uses

- Agricultural
- Single Family Residential (very large lot or Conservation Subdivision)
- Passive recreation

Public Institutional (at rural scale only)

- Adopt a zoning/land use regulation ordinance
- Adopt a policy that discourages extension of public utilities into these areas
- Enforce BMPs for any land disturbance activities, including tree harvesting and utility construction
- Adopt a Conservation Subdivision Ordinance
- Adopt typical street cross-sections for these areas that identify appropriate width and configuration and that require paved roads to use drainage swales in lieu of curb and gutter
- Adopt Stormwater Management Ordinance, which includes the Stormwater Better Site Design Standards as a potential tool to help conserve natural areas, reduce impervious surfaces and better integrate stormwater treatment in site planning and design
- Increase buffer requirements between agricultural and nonagricultural uses
- Adopt policies that require setting aside land as part of subdivision development for greenways
- Promote the use of conservation easements and conservation tax credits by landowners to help preserve viable farmland
- Encourage the use of Transfer of Development Rights (TDR)
- Protect farmland, open space, and environmentallysensitive private lands by maintaining large lot sizes (e.g. at least 10 acres)





DEVELOPING SUBURBAN

The Developing Suburban character area generally covers areas within and adjacent to the city limits of Midville, primarily west on SR78. The Developing Suburban character area describes areas where suburban residential subdivision development and associated strip commercial development along arterials is greatest. Managing growth in these areas requires land use and design regulatory tools to ensure sustainable development patterns occur that will provide a variety of housing choices, places to work and shop and other civic uses within each new neighborhood. Midville has a new zoning ordinance that will assist with control of these areas.

Developing Suburban areas in Midville will likely depend on expansion of water and sewer (or septic systems), though it is possible that these areas would receive services from the City. Water and sewer services do not reach all of the area covered by this character area at this time. Sewer and water services will be essential for ensuring long-range sustainability in this character area.

Developing Suburban areas should include commercial, mixed use, multi-family and other uses as they build out over the next 25 years. Midville's recently adopted zoning ordinance (2017) should assist with regulation of neighborhood design.

Development Patterns

The development pattern should seek to:

- Encourage master-planned, traditional neighborhood development (TND) that blends residential development with schools, parks, recreation, retail businesses and services that are linked in a compact pattern that encourages walking and minimizes the need for auto trips within the subdivision
- Promote street design that fosters traffic calming such as narrower residential streets, on-street parking and street trees
- Provide connected system of streets within new subdivisions and connect to existing subdivisions.
- Provide safe facilities for pedestrians, schools buses, and bicyclists using the road right-of-way including sidewalks and street trees

- Connect to a network of greenways/trails, wherever possible
- Accommodate a variety of housing choices
- Provide adequate open space with active and passive recreation opportunities for area residents
- Maintain the natural tree canopy as much as possible

- · Adopt a zoning/land use regulation ordinance
- Prepare North Burke County Suburban Master Plans for Developing Suburban areas in this portion of the county that include:
 - o Identification of mixed use and commercial nodes
 - o Connector/Collector street plan
 - o Sidewalk requirements and cross sections
 - o Greenspace master plan
 - o Updated traffic study requirements
 - o Bike/Pedestrian/Greenways Master Plan
- Develop long-range sewer service master plan
- Expand sewer service to serve the developing areas
- Develop long-range water service master plan
- Expand water services to include developing areas
- Adopt a Traditional Neighborhood Development Ordinance
- Adopt a Conservation Subdivision Ordinance
- · Adopt a Landscape and Buffer Ordinance
- Adopt a Tree Protection/Replacement Ordinance that limits clearing and grading and therefore maintain the natural tree canopy as much as possible
- · Adopt maximum lot coverage requirements





TOWN NEIGHBORHOOD

This Town Neighborhood character area covers most of the city and has primarily single family residential development that is historic. The city is a traditional small, rural town development pattern complete with an established grid street pattern. The intact city is likely eligible for listing in the National Register of Historic Places as its housing stock is a mixture of relatively well-maintained and deteriorating houses with a distinct identity established by architectural design, building placement, street design, and street trees.

Development Patterns

The development pattern should seek to:

- Respect the traditional building placement, with homes that are close to the street and have minimum separation between adjacent dwellings
- Promote sensitive building rehabilitation that is in keeping with a building's existing architectural style and scale and that of neighboring homes
- Promote a pedestrian-scale community, with emphasis on walkability (sidewalks and recessed, detached and/or rear entry garages) and social interaction (large front porches)
- Provide new housing opportunities that are created out of former or underused public/institutional, commercial, warehouse or industrial spaces
- Accommodate senior housing opportunities, which can be integrated into the existing development pattern and can benefit from close proximity to downtown goods and services
- Accommodate in-fill development that compliments the scale, setback and style of existing adjacent homes
- Maintain existing homes and character defining site features (e.g. drives, walls, lighting, landscaping, tree cover)

Primary Land Uses

- Residential
- Public/Institutional
- Parks/Recreation/Conservation
- · Commercial (neighborhood scale)

- Traffic calming
- Infill development program a comprehensive strategy for encouraging infill development in particular areas of the community while also regulating this development to ensure protection of quality of life in affected neighborhoods
- Flexible subdivision regulations revising subdivision regulations to enable infill development where existing lot sizes may not meet current requirements, but where development on such a lot would not negatively impact the public health, safety or welfare or negatively impact surrounding properties





DOWNTOWN/TOWN CENTER

The Downtown/Town Center character area includes the traditional central business district and immediately surrounding commercial, industrial or mixed use areas along the railroad and river corridor. The area includes a variety of land uses commonly found in rural, southern town centers. A blend of historic residential properties, City government facilities, and small, family-owned businesses enhanced by sidewalks, attractive streetscapes, historic downtown architecture, and a busy railroad corridor create this distinct character area.

Development Patterns

The development pattern should seek to:

- In mixed-use, multi-story development, require office/retail operations to be located on the first or ground floor and residential elements to be located above the first or ground floor
- Encourage on-street parking
- Promote the use of shared parking lots and/ or parking decks
- Encourage pedestrian access to Downtown via sidewalks and trail systems
- Encourage a diverse mix of commercial products and services
- Employ paving patterns, landscaping, lighting, bench seating and signage and incorporate pedestrian amenities such as benches and trash receptacles, into all development with public access

Primary Land Uses

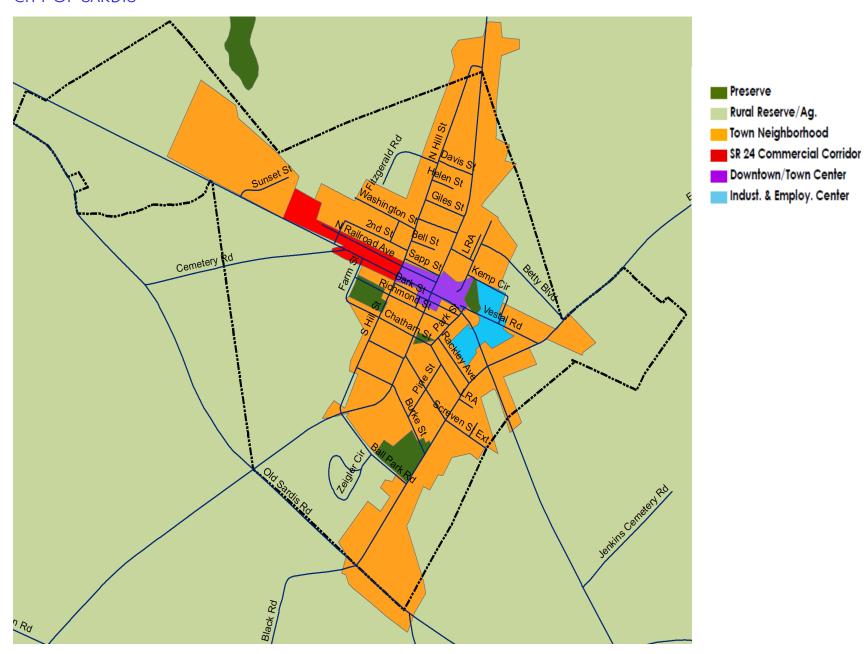
- Mixed Use
- · Professional Office
- Commercial
- Multi-Family Residential
- Public/Institutional
- Parks/ Recreation

- Adopt historic district and design guidelines for Downtown
- Create Midville Business/Merchants Association
- Construct new sidewalks or improve existing sidewalk accessibility or linkages from surrounding neighborhoods to the Downtown; A sidewalk assessment/improvement overlay map may be required





LAND USE: CHARACTER AREAS CITY OF SARDIS





Sardis is a small town located in rural southeast Burke County that grew along a railroad corridor. It is located at the intersection of SR 24 and SR 23. The town is home to SGA elementary school. The traditional, pedestrian-friendly downtown is historic and intact with multiple one- and two-story brick retail buildings. The commercial downtown transitions into the historic residential area of town. The City owns the former historic school and gym. Sardis city hall is located in an unusual two-story train depot. Sardis has several parks attractively revitalized, new sidewalks, a library branch and multiple churches. Sardis is one of few cities in Georgia with a standing coal chute (made into a park).

PRESERVE

The Preserve character area describes primarily undeveloped natural lands and environmentally sensitive areas that are not suitable for urban or suburban development. These areas include flood plains, wildlife management areas, public parks and other environmentally sensitive areas.

Development Patterns

The development pattern should seek to:

- Minimize impervious surfaces
- Protect water quality
- Preserve natural resources, habitats, views, and rural/agricultural character
- Protect open space in a linear pattern, typically following the flood plain of river and stream corridors and accommodate greenways
- Provide opportunities for low-impact recreation (e.g. canoeing, fishing, hunting, hiking, etc.) and environmental education

Primary Land Uses

- Undeveloped areas left in their natural state
- Passive Parks
- Agriculture

- Adopt zoning/land use regulation ordinance to protect Preserve character areas
- Develop a city-wide masterplan for greenways
- Acquire land for a city-wide greenway network
- Adopt Stormwater Management Ordinance, which includes the Stormwater Better Site Design Standards as a potential tool to help conserve natural areas, reduce impervious surfaces and better integrate stormwater treatment in site planning and design
- Enforce stormwater BMPs to enhance waterway protection
- Adopt specific cross sections for roads that cross these areas
- Promote these areas as passive-use tourism and recreation destinations
- Encourage use of Agricultural Best Management Practices for Protecting Water Quality
- Adopt "Part V" Environmental Ordinances (groundwater recharge protection)
- Promote the use of conservation easements and conservation tax credits by landowners
- Follow Best Management Practices (BMPs) for erosion and sedimentation, as defined in the Georgia Erosion and Sedimentation Act
- Adopt appropriate stream and reservoir buffers and prohibit uses that are prone to pollution





RURAL RESERVE/AGRICULTURAL

The Rural Reserve/Agricultural character area includes undeveloped rural land suited for agricultural, conservation subdivisions or large-lot residential uses. Development in the area should respect the city's long term agricultural farming tradition. Most of the rural reserve/agricultural character area lacks infrastructure, such as water and sewer, that makes suburban/urban development unsuitable. However, property owners continue to have low-density residential subdivision rights. If the rural land is subdivided, then property in this character area should have large minimum lot sizes (10 acres or more) or follow Conservation Subdivision principles in order to retain as much of the open space and rural character as possible and protect the existing water supply watershed.

Development Patterns

The development pattern should seek to:

- Preserve economic function of agriculture, livestock and forestry
- Preserve rural character, view sheds, and natural features/ resources
- Preserve natural hydrology and drainage ways and utilize natural features for stormwater management
- Cluster new residential development in a Conservation Subdivision design that incorporates significant amounts of open space and natural conservation areas or require a large minimum rural lot size (more than 10 acres)
- Connect new conservation subdivisions to greenways where possible
- Allow unpaved roads and shared driveways that provide access for up to six residences
- Limit impacts of new development on the environment, including reducing limits on clearing and grading
- Develop low-intensity uses

Primary Land Uses

- Agricultural
- Single Family Residential (very large lot or Conservation Subdivision)

- Passive recreation
- Public Institutional (at rural scale only)

- Adopt a zoning/land use regulation ordinance
- Adopt a policy that discourages extension of public utilities into these areas
- Enforce BMPs for any land disturbance activities, including tree harvesting and utility construction
- Adopt a Conservation Subdivision Ordinance
- Adopt typical street cross-sections for these areas that identify appropriate width and configuration and that require paved roads to use drainage swales in lieu of curb and gutter
- Adopt Stormwater Management Ordinance, which includes the Stormwater Better Site Design Standards as a potential tool to help conserve natural areas, reduce impervious surfaces and better integrate stormwater treatment in site planning and design
- Increase buffer requirements between agricultural and nonagricultural uses
- Adopt policies that require setting aside land as part of subdivision development for greenways
- Promote the use of conservation easements and conservation tax credits by landowners to help preserve viable farmland
- Encourage the use of Transfer of Development Rights (TDR)
- Protect farmland, open space, and environmentallysensitive private lands by maintaining large lot sizes (e.g. at least 10 acres)





TOWN NEIGHBORHOOD

This Town Neighborhood character area covers the primarily single family residential developed portion of town with a traditional small, rural town development pattern complete with an established grid street pattern. The intact town is likely eligible for the National Register of Historic Places as its housing stock is a mixture of relatively well-maintained and deteriorating houses with a distinct identity established by architectural design, building placement, street design, and street trees.

Development Patterns


The development pattern should seek to:

- Respect the traditional building placement, with homes that are close to the street and have minimum separation between adjacent dwellings
- Promote sensitive building rehabilitation that is in keeping with a building's existing architectural style and scale and that of neighboring homes
- Promote a pedestrian-scale community, with emphasis on walkability (sidewalks and recessed, detached and/or rear entry garages) and social interaction (large front porches)
- Provide new housing opportunities that are created out of former or underused public/institutional, commercial, warehouse or industrial spaces
- Accommodate senior housing opportunities, which can be integrated into the existing development pattern and can benefit from close proximity to downtown goods and services
- Accommodate in-fill development that compliments the scale, setback and style of existing adjacent homes
- Maintain existing homes and character defining site features (e.g. drives, walls, lighting, landscaping, tree cover)

Primary Land Uses

- Residential
- Public/Institutional
- Parks/Recreation/Conservation

- · Traffic calming
- Infill development program a comprehensive strategy for encouraging infill development in particular areas of the community while also regulating this development to ensure protection of quality of life in affected neighborhoods
- Flexible subdivision regulations revising subdivision regulations to enable infill development where existing lot sizes may not meet current requirements', but where development on such a lot would not negatively impact the public health, safety or welfare or negatively impact surrounding properties





DOWNTOWN/TOWN CENTER

The Downtown/Town Center character area includes the traditional central business district and includes a variety of land uses commonly found in rural, southern town centers. A blend of historic residential properties, City government facilities, and small, family owned businesses enhanced by pedestrian friendly sidewalks, attractive streetscapes, historic downtown architecture, and a busy railroad corridor create this unique character area.

Development Patterns

The development pattern should seek to:

- In mixed-use, multi-story development, require office/retail operations to be located on the first or ground floor and residential elements to be located above the first or ground floor
- Encourage on-street parking
- Promote the use of shared parking lots
- Encourage pedestrian access to Downtown via sidewalks and trail systems
- Encourage a diverse mix of commercial products and services
- Employ paving patterns, landscaping, lighting, bench seating and signage and incorporate pedestrian amenities such as benches and trash receptacles, into all development with public access

Primary Land Uses

- Mixed Use
- Commercial
- Multi-Family Residential
- Public/Institutional
- Parks/ Recreation/Conservation

- Adopt historic district and design guidelines for Downtown
- Create Sardis Business/Merchants Association
- Continue to construct new sidewalks or improve existing sidewalk accessibility or linkages from surrounding neighborhoods to the Downtown. A sidewalk assessment/improvement overlay map may be required
- Consider greenway trail following the former railroad bed path that would connect the town to the elementary school





SR 24 COMMERCIAL CORRIDOR

The SR 24 Commercial Corridor character area is represented west of Downtown along SR 24 and stretches west toward the SGA Elementary School. The corridor includes a horizontal mix of uses that are presently developed with deep setbacks, parking lots located between the street and buildings and limited pedestrian infrastructure. This character area should continue to provide a mixture of uses, but should become more pedestrian-friendly and provide opportunities for a mixture of housing types.

Development Patterns

The development pattern should seek to:

- Preserve or increase traffic flow by consolidating driveways and encouraging interparcel access
- Provide sidewalks and a more pedestrian-friendly environment by incorporating landscaped buffers between the roadway and sidewalks and placing buildings closer to the street
- Limit signs and billboards
- Cluster high-density development at nodes along the corridor, such as major intersections
- Incorporate streetscape enhancements such as landscaping and decorative streetlights to improve the overall appearance of this "gateway corridor"
- Depict clear physical boundaries and transitions between the edge of the character area and adjacent character areas, in particularly those that include residential uses
- Provide sidewalk connections to adjacent residential areas
- Landscape parking lots to provide shade, reduce impervious surfaces, to improve the appearance of a site, and to shield parking areas from public view
- Encourage redevelopment that permits minimal building setbacks, mixed use development, parking to the rear of a building, and requires quality materials and design (related to the building, the site, and signage)
- Coordinate land use planning with bike, pedestrian and transit opportunities

Primary Land Uses

- Commercial and retail uses
- Professional offices
- Mixed use development (including residential uses above groundfloor retail or office space)

- Adopt a corridor overlay district to regulate the design of new development as well as changes to existing structures and site features, including parking areas and signage
- · Adopt a Mixed Use Development ordinance
- Amend development regulations to require interparcel access, limit curb cuts, and require sidewalks with new development
- Review Sign Ordinance for inconsistencies with the desired Development Pattern and amend accordingly
- · Adopt a Landscape and Buffer Ordinance
- Create a Streetscape Master Plan to guide enhancements





INDUSTRIAL AND EMPLOYMENT CENTER

The Industrial Employment Center character area describes tracts of land, campus or unified development with high degree of access by vehicular traffic, on-site parking, low degree of open space, and can include manufacturing, wholesale trade, distribution, assembly and processing activities. While attracting new industry is important to the economic health of the Sardis, the intent of the Industrial character area is to balance growth with environmental considerations. The Industrial character area is intended to accommodate low and high intensity industry in locations that have state route access. This character area covers a small area east of the Downtown Sardis character area.

Development Patterns


The development pattern should seek to:

- · Provide diverse industry
- Protect air and water quality
- Prevent adverse impacts to natural resources and surrounding population
- Address traffic impacts and circulation in site design
- Provide adequate buffers
- Limit grading and clearing

Primary Land Uses

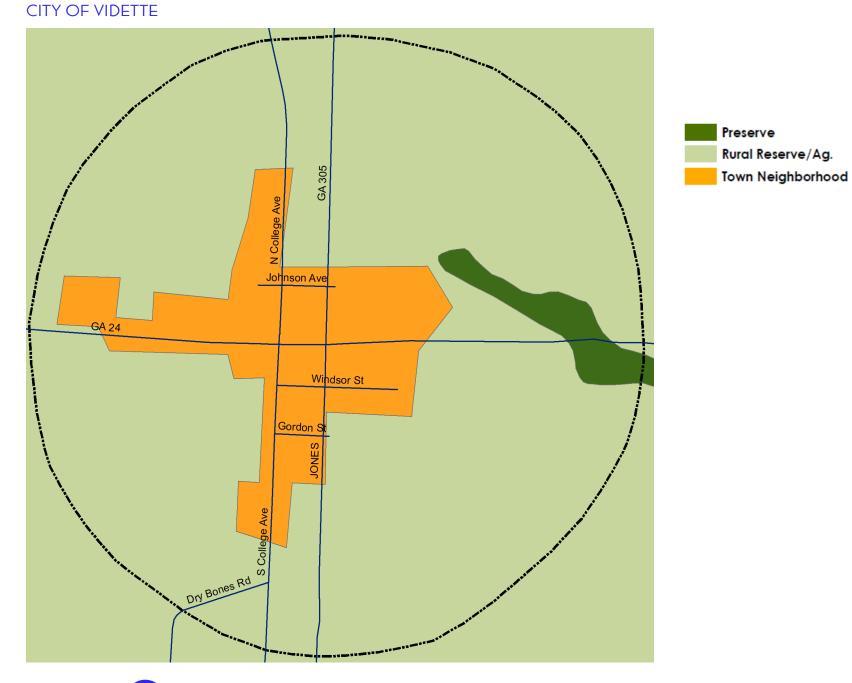
- Light industrial
- Heavy industrial

- Adopt design/development standards for industrial sites
- Create a "development impact matrix" to determine potential impacts of specific industries on the environment and infrastructure





LAND USE: CHARACTER AREAS



City of Vidette: Character Areas

Vidette is a small, rural town located in rural west Burke County at the intersection of SR 24 and SR 305 along a former railroad line.

PRESERVE

The Preserve character area describes primarily undeveloped natural lands and environmentally sensitive areas that are not suitable for urban or suburban development. These areas include flood plains, wildlife management areas, public parks and other environmentally sensitive areas.

Development Patterns

The development pattern should seek to:


- Minimize impervious surfaces
- Protect water quality
- Preserve natural resources, habitats, views, and rural/agricultural character
- Protect open space in a linear pattern, typically following the flood plain of river and stream corridors and accommodate greenways
- Provide opportunities for low-impact recreation (hunting, hiking, biking, walking) and environmental education

Primary Land Uses

- Undeveloped areas left in their natural state
- Passive Parks
- Agriculture

- Adopt a zoning/land use regulation ordinance
- Prepare a Greenways Master Plan
- Acquire land for greenway network
- Adopt Stormwater Management Ordinance, which includes the Stormwater Better Site Design Standards as a potential tool to help conserve natural areas, reduce impervious surfaces and better integrate stormwater treatment in site planning and design
- Adopt specific cross sections for roads that cross these areas

- Promote these areas as passive-use tourism and recreation destinations
- Encourage use of Agricultural Best Management Practices for Protecting Water Quality
- Promote the use of conservation easements and conservation tax credits by landowners
- Follow Best Management Practices (BMPs) for erosion and sedimentation, as defined in the Georgia Erosion and Sedimentation Act
- Adopt appropriate stream and reservoir buffers, septic tank set backs and prohibit uses that are prone to pollution





City of Vidette: Character Areas

RURAL RESERVE/AGRICULTURAL

The Rural Reserve/Agricultural character area includes undeveloped rural land suited for agricultural, conservation subdivisions or large-lot residential uses. Development in the area should respect the city's long term agricultural farming tradition. Most of the rural reserve/agricultural character area lacks infrastructure, such as water and sewer, that makes suburban/urban development unsuitable. However, property owners continue to have low-density residential subdivision rights. If the rural land is subdivided, then property in this character area should have large minimum lot sizes (10 acres or more) or follow Conservation Subdivision principles in order to retain as much of the open space and rural character as possible and protect the existing water supply watershed.

Development Patterns

The development pattern should seek to:

- Preserve economic function of agriculture, livestock and forestry
- Preserve rural character, view sheds, and natural features/ resources
- Preserve natural hydrology and drainage ways and utilize natural features for stormwater management
- Cluster new residential development in a Conservation Subdivision design that incorporates significant amounts of open space and natural conservation areas or require a large minimum rural lot size (more than 10 acres)
- Connect new conservation subdivisions to greenways where possible
- Allow unpaved roads and shared driveways that provide access for up to six residences
- Limit impacts of new development on the environment, including reducing limits on clearing and grading
- Develop low-intensity uses

Primary Land Uses

- Agricultural
- Single Family Residential (very large lot or Conservation Subdivision)
- Passive recreation

Public Institutional (at rural scale only)

- Adopt a zoning/land use regulation ordinance
- Adopt a policy that discourages extension of public utilities into these areas
- Enforce BMPs for any land disturbance activities, including tree harvesting and utility construction
- Adopt a Conservation Subdivision Ordinance
- Adopt typical street cross-sections for these areas that identify appropriate width and configuration and that require paved roads to use drainage swales in lieu of curb and gutter
- Adopt Stormwater Management Ordinance, which includes the Stormwater Better Site Design Standards as a potential tool to help conserve natural areas, reduce impervious surfaces and better integrate stormwater treatment in site planning and design
- Increase buffer requirements between agricultural and nonagricultural uses
- Adopt policies that require setting aside land as part of subdivision development for greenways
- Promote the use of conservation easements and conservation tax credits by landowners to help preserve viable farmland
- Protect farmland, open space, and environmentallysensitive private lands by maintaining large lot sizes (e.g. at least 10 acres)





City of Vidette: Character Areas

TOWN NEIGHBORHOOD

The Town Neighborhood character area for Vidette addresses the developed portion of the town with a traditional small, rural town development pattern. The area consists of a mixture of relatively well-maintained and deteriorating single-family historic homes with a district identity established by architectural design, building placement, street design, and street trees. Town Neighborhood also includes town center-type land uses. Vidette has a seamless transition from residential to commercial and institutional uses that make establishing a separate town center character area unnecessary.

Development Patterns

The development pattern should seek to:

- · Respect the traditional building placement
- Promote sensitive building rehabilitation that is in keeping with a building's existing architectural style and scale and that of neighboring homes
- Promote a pedestrian-scale community, with emphasis on walkability (sidewalks and recessed, detached and/or rear entry garages) and social interaction (large front porches)
- Provide new housing opportunities that are created out of former or underused public/institutional, commercial, warehouse or industrial spaces
- Accommodate senior housing opportunities, which can be integrated into the existing development pattern and can benefit from close proximity to downtown goods and services
- Accommodate in-fill development that compliments the scale, setback and style of existing adjacent homes
- Maintain existing homes and character defining site features (e.g. drives, walls, lighting, landscaping, tree cover)

Primary Land Uses

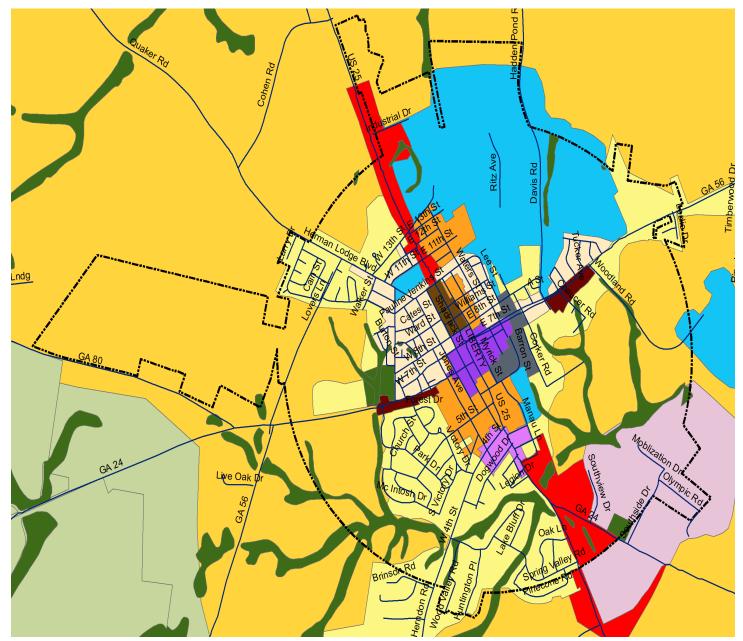
- Residential
- Public/Institutional
- Parks/Recreation/Conservation
- Commercial (neighborhood scale)

- Infill development program a comprehensive strategy for encouraging infill development in particular areas of the community while also regulating this development to ensure protection of quality of life in affected neighborhoods
- Flexible subdivision regulations revising subdivision regulations to enable infill development where existing lot sizes may not meet current requirements', but where development on such a lot would not negatively impact the public health, safety or welfare or negatively impact surrounding properties





LAND USE: CHARACTER AREAS CITY OF WAYNESBORO





PRESERVE

Waynesboro, as the County seat, has many environmentally sensitive areas in the forms of parks and the Waynesboro Greenway constructed with TE funds opened in 2010. The Ice House serves as the Trailhead and links downtown to the library, recreation, school facilities, and several neighborhoods. The scenic portion of the greenway travels along a former railroad bed and comes out behind the Burke County Middle School. It is four miles in length and is open to the public, including residents on bicycles, scooters, skateboards and non-motorized modes of transportation.

The Preserve character area describes primarily undeveloped natural lands and environmentally sensitive areas that are not suitable for urban or suburban development. These areas include flood plains, wildlife management areas, public parks and other environmentally sensitive areas.

Development Patterns

The development pattern should seek to:

- Minimize impervious surfaces
- Protect water quality
- Preserve natural resources, habitats, views, and rural/agricultural character
- Protect open space in a linear pattern, typically following the flood plain of river and stream corridors and accommodate greenways
- Provide opportunities for low-impact recreation (e.g. canoeing, fishing, hunting, hiking, etc.) and environmental education

Primary Land Uses

- Undeveloped areas left in their natural state
- Passive Parks
- Agriculture

- Adopt/amend zoning/land use regulation ordinance to protect Preserve character areas
- Develop a city-wide masterplan for greenways
- · Acquire land for a city-wide greenway network
- Adopt Stormwater Management Ordinance, which includes the Stormwater Better Site Design Standards as a potential tool to help conserve natural areas, reduce impervious surfaces and better integrate stormwater treatment in site planning and design
- Enforce stormwater BMPs to enhance waterway protection
- Adopt specific cross sections for roads that cross these areas
- Promote these areas as passive-use tourism and recreation destinations
- Encourage use of Agricultural Best Management Practices for Protecting Water Quality
- Enforce "Part V" Environmental Ordinances (watersheds, ground water re-charge, and wetlands protection)
- Promote the use of conservation easements and conservation tax credits by landowners
- Discourage extension of public utilities, especially sewer, that would encourage development of these areas
- Follow Best Management Practices (BMPs) for erosion and sedimentation, as defined in the Georgia Erosion and Sedimentation Act
- Adopt appropriate stream and reservoir buffers and prohibit uses that are prone to pollution



Waynesboro serves as the county seat of Burke County and has throughout the county's history served as the hub of economic, cultural and social activity. The diverse character is reflected in its variety of neighborhood and development patterns. Historic Downtown features the courthouse surrounded by pedestrian-friendly, historic shopping and office buildings within walking distance of historic residential neighborhoods. Suburban residential and retail areas also have their place in Waynesboro in addition to large scale industrial and agricultural properties.

LIBERTY STREET TRANSITIONAL CORRIDOR

The Liberty Street Transitional Corridor is bound by Eighth and Ninth Streets and includes properties that have frontage along Liberty Street. North of the character area Liberty Street reflects "highway commercial" uses, with parking lots and business signs placed between the street and the building. To the south is Downtown Waynesboro, a walkable environment where buildings are close to the street and to each other. The Liberty Street Transitional Corridor includes a mix of professional office, commercial, and residential uses. Many of the non-residential uses, however, are adaptive reuses of former homes that lined this segment of the roadway. This has allowed the area to retain the feel of the surrounding historic neighborhoods while accommodating a transition to office and commercial uses. The character area is also located in the locally designated Waynesboro Historic District with design review.

Development Patterns

The development pattern should seek to:

- Maintain existing residential uses
- Prevent encroachment of commercial and office uses into the surrounding Town Neighborhood character area
- Accommodate conversion of existing residential uses into office or commercial uses while maintaining the existing building
- Limit paving for surface parking
- Locate parking to the rear of buildings
- Screen existing parking areas with landscape buffers
- Utilize direct lighting that is stylistically compatible with the historic character of the area
- Display unobtrusive business signs that are appropriately sized and constructed for the area

Protect and maintain the existing historic building stock

Primary Land Uses

- Single-family residential
- Professional office
- General commercial uses

Implementation Strategies

 Adopt specific design guidelines for the Waynesboro Historic District to address business signage, parking standards, buffers and proposed alterations to existing buildings, new construction and demolition







LIBERTY STREET COMMERCIAL CORRIDOR

The Liberty Street Commercial Corridor reflects larger-scale commercial developments that are typical of US highways outside of downtowns/town centers. "Strip center" development is common, represented by a grocery store surrounded by complimentary commercial uses or smaller shopping centers that have a few businesses catering to the surrounding community. Commercial corridors are often characterized by large signs that can dominate the visual landscape, numerous curb cuts and driveways that slow traffic flow, large parking areas void of

landscaping, and a lack of sidewalks. The Liberty Street Commercial Corridor character area is located north and south of the greater downtown area along US Highway 25. In addition to meeting area residents' shopping needs, the corridor acts as a gateway to the City.

Development Patterns

The development pattern should seek to:

- Preserve or increase traffic flow by consolidating driveways and encouraging interparcel access
- Provide sidewalks and a more pedestrian-friendly environment by incorporating landscaped buffers between the roadway and sidewalks and placing buildings closer to the street
- Limit signs and billboards
- Cluster high-density development at nodes along the corridor, such as major intersections
- Incorporate streetscape enhancements such as landscaping and decorative streetlights to improve the overall appearance of this "gateway corridor"
- Depict clear physical boundaries and transitions between the edge of the character area and adjacent character areas, in particular, those that include residential uses
- Provide sidewalk connections to adjacent residential areas
- Landscape parking lots to provide shade, reduce impervious surfaces to improve the appearance of a site, and to shield parking areas from public view
- Encourage redevelopment that permits minimal building setbacks, mixed use development, parking to the rear of a building, and requires quality materials and design (related to the building, the site, and signage)

Coordinate land use planning with bike, pedestrian and transit opportunities

Primary Land Uses

- Commercial and retail uses
- Professional offices
- Mixed use development (including residential uses above ground-floor retail or office space)

- Adopt a corridor overlay district to regulate the design of new development as well as changes to existing structures and site features, including parking areas and signage
- Adopt a Mixed Use Development ordinance
- Amend development regulations to require interparcel access, limit curb cuts, and require sidewalks with new development
- Review Sign Ordinance for inconsistencies with the desired Development Pattern and amend accordingly
- Adopt a Landscape and Buffer Ordinance
- Create a Streetscape Master Plan to guide enhancements





MEDICAL DISTRICT

The Medical District character area represents the Burke Medical Center and new Burke Rural Health Clinic found on-site in a campustype development within walking distance from the medical center and associated uses. Examples include professional medical and dental offices, nursing home facilities, retail pharmacies and restaurants. These supporting uses are intended to provide easily accessible services for hospitals employees, patients and visitors. In addition, the close proximity of this character area to housing provides an opportunity for employees to live and work in the same general area. While the Medical District plays a vital role in the community, it is important to encourage building/site design features and landscape buffers to mitigate the impacts of the Medical District on adjacent residential properties.

Development Patterns

The development pattern should seek to:

- Promote a pedestrian-scale "medical community" where medical uses and support services (Medical Center, restaurants, etc.) are connected by a network of sidewalks
- Accommodate housing that benefits from close proximity to health services (senior housing, nursing home, special needs housing, and guest lodging for families of hospital patients)
- Reduce on-site vehicular use and off-site vehicular trips by providing a mix of compatible services for employees and visitors
- Encourage mixed-use opportunities (e.g. medical offices above ground floor retail)
- Depict clear physical boundaries and transitions between the edge of the character area and the surrounding, mostly singlefamily, residential areas
- Prohibit encroachment (including parking and light trespass) into the adjacent residential areas
- Retain open space and incorporate landscaping into site design and parking areas
- Encourage shared parking among uses
- Discourage parking in the front yard for homes that have been converted to office uses

Primary Land Uses

- Hospital or clinic
- Professional medical office
- Retail support (drugstore, restaurant)
- Residential (senior housing, assisted living facility, special needs housing, guest lodging for patients' families)
- Mixed use (upper floor office or residential and ground floor retail)

- Amend zoning ordinance to increase setback and buffer requirements between lots zoned or used for professional purposes and lots zoned or used for low-intensity residential purposes
- Amend off-street parking requirements in the zoning ordinance to limit the number of parking spaces and to prohibit location of parking areas in the front yard setback for homes that have been rezoned for office purposes and are located in a residential area
- Adopt Landscape and Buffer Ordinance





TRADITIONAL INDUSTRIAL/COMMERCIAL

The Traditional Industrial/Commercial character area describes a large area east of Downtown adjacent to the railroad corridor. The character area includes a mix of historic structures and traditional industrial building forms. This area has continued to be actively used as industrial with some abandoned and under-utilized buildings with potential for adaptive use to commercial or institutional. The area is roughly bounded by Barron Street to the south, Corker Row to the east, continuing northward including large parcels along both sides of the railroad corridor to the properties having frontage on the north side of Eighth Street east of the tracks, and finally bounded on the northwest by Perry Street and Myrick Street on the west to where it intersects with Barron Street.

This character area is largely influenced on the aesthetics of the traditional railroad corridor, agricultural industry, and the forms of industrial structures associated with rail-to-truck transportation, storage, and production. Metal sheds, tanks, and mobile equipment are part of the aesthetic.

Many of the structures which pose excellent adaptive use potential are historic brick warehouses, sheds, and on-site commercial frontages on the upper east end and lower west side of the character area. Structures within the character area such as silos, bins, elevators, and railroad buildings over 50 years of age are worthy of listing as contributing historic structures for their significance to Waynesboro's historic industrial economy while some structures such as the Art Moderne, streamlined utility building are significant for their architectural style and original materials.

These intact industrial sites may someday be replaced with modern facilities. Where possible, significant traditional industrial features may be saved for nostalgia, education, or the entire building could be preserved as an artifact in itself. The larger industrial sites along the railroad step down to the lower, brick warehousing to allow for a good transition into the surrounding residential and downtown commercial character areas historic neighborhoods. A large parcel of land north and west inside the curve of Barron Street retains large, mature growth shade trees. The character area is also located in the locally designated Waynesboro Historic District.

Development Patterns


- Maintain existing industrial and commercial uses
- Find new uses and market the abandoned and under-utilized structures to new commercial or light industrial tenants
- Retain the historic brick warehouses and railroad structures
- Prevent future industrial development from visually encroaching on the surrounding Downtown, Town Neighborhood, or Suburban Neighborhood character areas by controlling the form of largescale structures replacing the more human scaled historic structures
- Accommodate conversion of existing adjacent Traditional Industrial/Commercial into mixed-use commercial, office, and/or residential uses while maintaining the existing traditional industrial buildings
- Encourage civic, community, public gathering, or conference space conversion of some of the Traditional Industrial/ Commercial structures adjacent to the Downtown Commercial
- Plan for some of the large parcels of land, if unused, with future urban growth patterns tied back into the city street grid
- · Limit paving for surface parking
- Locate parking to the rear of buildings
- Add additional shade trees in front or near some of the structures with lots large enough to accommodate, keeping in mind the movement of trucks or deliveries, their street clearance and turning radii
- Screen existing parking areas, portions of the rail near downtown, or blighted industrial storage with landscape buffers
- Utilize direct lighting that is stylistically compatible with the historic character of the area
- Display unobtrusive business signs that are appropriately sized and constructed for the area
- Protect and maintain the existing historic building stock



Primary Land Uses

- · Heavy and light industrial and agricultural industrial
- Transportation and multi-modal transfer of products
- · Historic cotton warehousing
- · Some vacant city and utility buildings and structures
- Industrial commercial uses

- Adopt specific design guidelines for the Waynesboro Historic
 District to address retaining the industrial character, visual
 buffers from the historic residential, and proposed alterations to
 existing buildings, new construction and demolition
- Use land inside the curve of Barron Street (mature trees and two historic homes) for a new civic park opportunity with ancillary support buildings; This is an excellent opportunity for open space near downtown and will encourage use of the area when annual agriculture business is not heavily using the area







TOWN NEIGHBORHOOD

The Town Neighborhood character area reflects Waynesboro's historic housing stock and traditional pattern of development. The area consists of relatively well-maintained single-family housing with a distinct identity through architectural design, building placement, street design, and presence of sidewalks and street trees. The neighborhoods are generally thought of as "in-town" due to their proximity and accessibility to the central business district. The Town Neighborhood character area encompasses much of the Waynesboro Historic District, a locally designated historic district and National Register-listed district that includes the City's historic neighborhoods as well as the downtown area.

Development Patterns

The development pattern should seek to:

- Respect the traditional building placement, with homes that are closer to the street and have minimum separation between adjacent dwellings
- Promote sensitive building rehabilitation that is in keeping with a building's existing architectural style and scale and that of neighboring homes
- Promote a pedestrian-scale community, with emphasis on walkability (sidewalks and recessed, detached and/or rear entry garages) and social interaction (large front porches)
- Provide new housing opportunities that are created out of former or underused public/institutional, commercial, warehouse or industrial spaces
- Accommodate senior housing opportunities, which can be integrated into the existing development pattern and can benefit from close proximity to downtown goods and services
- Accommodate in-fill development that compliments the scale, setback and style of existing adjacent homes
- Maintain existing homes and character defining site features (e.g. drives, walls, lighting, landscaping, tree cover)

Primary Land Uses

- Single-family residential
- Multi-family conversion of former or underserved public institutional, commercial, warehouse or industrial spaces (not apartment complexes)

- Senior housing
- · Active and passive recreation

- Amend existing Waynesboro Historic District in accordance with the 2007 study that recommends reducing the limits of the district to better reflect a concentration of the City's historic resources
- Adopt specific design guidelines for the Waynesboro Historic
 District to regulate exterior alterations to existing homes, as well
 as building relocation, demolition and new construction
- · Adopt a Tree Protection Ordinance
- Adopt an Adaptive Reuse Ordinance to permit multi-family or live-work units in former or underused public/institutional, commercial, warehouse or industrial spaces
- Amend zoning ordinance to permit garage apartments or motherin-law units in single family districts, which would include specific guidelines for size, location on the lot, use, parking, etc. to protect neighborhood character
- Using the existing vacant site inventory, identify those that are suitable for in-fill development
- Create an inventory of buildings suitable for redevelopment
- Adopt a Senior Housing Ordinance to permit detached, attached and multifamily homes on suitable properties close to the city center



TOWN NEIGHBORHOOD REVITALIZATION

The Town Neighborhood Revitalization character area includes the residential areas along East Sixth Street between the railroad and US 25 Bypass. Specifically, the residential uses between East 7th and East 6th Streets, the residences fronting Wallace and Fulcher Streets and East 7th Street, and the residences north of East 6th from Cates Avenue to Dowell Avenue. Issues associated with this character area for this part of the city include an aging housing stock, vacant lots and properties, deteriorating or dilapidated housing, and potential encroachment by commercial uses or redevelopment of properties for multi-family uses. Several properties are rental properties, which tends to contribute to property maintenance issues.

Town Neighborhood Revitalization character area also includes a large portion of the residential area north of Sixth Street on the west side of the railroad tracks, including properties that are currently inside the boundaries of the Waynesboro Historic District and therefore subject to review for proposed alterations, new construction and demolition, but are proposed to be removed per a 2007 study commissioned by the City. Issues associated with this portion of the character area include an aging housing stock, numerous vacant lots and properties, deteriorating or dilapidated housing, and potential encroachment by commercial uses or redevelopment for multi-family uses. Several properties are rental properties, which tends to contribute to property maintenance issues.

Development Patterns

- The development pattern should seek to:
 Protect and stabilize existing dwellings, many of which have historic value and are inside the current boundaries of the Waynesboro Historic District
- Accommodate in-fill development that compliments the scale, setback and style of existing adjacent homes
- · Promote rehabilitation of existing homes
- Provide a walkable, safe and attractive environment for residents

Primary Land Uses

- Single-family residential
- Duplexes
- · Active and passive recreation

- Rezone R-3 zoned properties to a newly created zoning district that allows only R-1 and R-2 permitted uses and duplexes
- Implement the recommendations of the 2017 Housing Action Plan
- Using the existing vacant site inventory, identify those that are suitable for in-fill development
- Create an inventory of buildings suitable for redevelopment







DOWNTOWN/TOWN CENTER

The Downtown/Town Center character area incorporates the traditional town center, which is included in the boundaries of the National Register listed Waynesboro Historic District (citywide historic district). These properties include in the National Register district East Sixth, East Seventh, East Eighth, South Liberty and Myrick Streets, with Liberty Street as the spine.

The Downtown/Town Center includes a mix of retail, office, and civic uses, and its significance as a historic and economic resource for Waynesboro is promoted by an active Main Street Program and Downtown Development Authority. The locally adopted Waynesboro Historic District incorporates the National Register District in the Downtown character area.

Development Patterns

The development pattern should seek to:


- Reinforce traditional pedestrian-scaled development patterns (including building placement, lighting, site features, sidewalk use and amenities, traffic patterns)
- Encourage a creative, visual environment that encourages exploration and attracts patrons (such as attractive, changing window displays, public art, and outdoor dining)
- Serve surrounding neighborhoods
- Retain and enhance existing building stock with appropriate maintenance and rehabilitation
- Represent a mix of uses that attract residents to the downtown and create vitality
- Encourage mixed use development in buildings with underutilized upper floors (e.g. residential above ground floor retail)
- Accommodate redevelopment and infill opportunities that respect the traditional development patterns and architectural styles
- Reinforce Downtown as the community focal point of Waynesboro

Primary Land Uses

- Retail/Neighborhood Commercial
- Mixed Use (residential above ground-floor retail)
- Professional office
- Government facilities
- Parks

Implementation Strategies

 Adopt specific design guidelines for the Waynesboro Historic District to address business signage, parking standards, buffers and proposed alterations to existing buildings, new construction





SIXTH STREET CORRIDOR

The Sixth Street Corridor character area is represented east and west of Liberty Street and Downtown along the Sixth Street corridor. Each serves as a gateway to Downtown. The West Sixth Street portion has developed as a commercial corridor on the south side of the street, opposite a mix of residences and businesses. Though close to Downtown, it exhibits a different character: It is a mix of businesses, set back from the street and from each other, that seem to be oriented more toward the car than to the pedestrian, in spite of the proximity of neighborhoods that can serve the businesses.

The East Sixth Street portion of this Character Area includes a mix of commercial and higher density residential uses. It is generally located on the south side of Sixth Street. Its proximity to residential areas affords the potential for "neighborhood commercial" uses to locate along the corridor.

Development Patterns

- Serve surrounding neighborhoods
- Connect existing businesses to one another and to surrounding neighborhoods with sidewalks
- Reduce vehicular turning movements on Sixth Street by encouraging interparcel access
- Depict clear physical boundaries and transitions between the edge of the character area and the surrounding residential areas
- Prohibit encroachment (including parking and light trespass) into the adjacent residential areas
- Incorporate landscaping into parking areas and along sidewalks
- Provide a walkable, safe and attractive environment for residents

Primary Land Uses

 Neighborhood commercial uses (commercial uses not intended to serve a large market area)

- Adopt a corridor overlay district to regulate building placement and design, sign placement, size and materials, landscaping, access and other elements that contribute to the look and function of the corridor
- Adopt a Neighborhood Commercial zoning district







DEVELOPING SUBURBAN

The Developing Suburban character area generally covers large areas within and adjacent to the city limits of Waynesboro. The Developing Suburban character area describes areas where pressure for suburban residential subdivision development and associated strip commercial development along arterials is greatest. Managing growth in these areas requires land use and design regulatory tools to ensure sustainable development patterns occur that will provide a variety of housing choices, places to work and shop and other civic uses within each new neighborhood. Without land use and design regulations, areas with this level of development pressure will likely evolve with low pedestrian orientation, larger lot sizes, high to moderate degree of building separation, predominantly residential with scattered civic buildings and varied disconnected street patterns (often curvilinear) that include cul-de-sacs.

Developing Suburban areas in Waynesboro will likely depend on septic systems, though it is possible that these areas would receive services from municipal sewer providers. Water services do not reach all of the area covered by this character area at this time. Sewer and water services will be essential for ensuring long-range sustainability in this character area.

Developing Suburban areas should include commercial, mixed use, multi-family and other uses as they build out over the next 25 years. Since these areas, by definition, lack existing infrastructure and an urban or suburban street grid with established character, more detailed subarea planning is necessary. Sub-area plans for these areas would ensure the appropriate mix of uses, proper urban design and development of necessary transportation infrastructure (e.g. connectivity, street types, etc.) to implement the vision of the character area. Guidelines are needed to encourage pedestrian-friendly neighborhoods that are accessible to transit (when it becomes available), adequate open space, strategically placed civic buildings, a connected system of streets and housing choices.

Development Patterns

The development pattern should seek to:

- Encourage master-planned, traditional neighborhood development (TND) that blends residential development with schools, parks, recreation, retail businesses and services that are linked in a compact pattern that encourages walking and minimizes the need for auto trips within the subdivision
- Promote street design that fosters traffic calming such as narrower residential streets, on-street parking and street trees
- Provide connected system of streets within new subdivisions and connect to existing subdivisions.
- Provide safe facilities for pedestrians, schools buses, and bicyclists using the road right-of-way including sidewalks and street trees
- Connect to a network of greenways/trails, wherever possible
- Accommodate a variety of housing choices
- Provide adequate open space with active and passive recreation opportunities for area residents
- Maintain the natural tree canopy as much as possible


Primary Land Uses

- Single-family residential
- Mixed Use (when part of a master plan or outlined by a suburban master plan)
- Multi-family (when part of a master plan or outlined by a suburban master plan)
- Commercial (when part of a master plan or outlined by a suburban master plan)
- Passive and active recreation
- Public/Institutional



- Prepare Suburban Master Plans for Developing Suburban areas that include:
 - o Identification of mixed use and commercial nodes
 - o Connector/Collector street plan
 - o Sidewalk requirements and cross sections
 - o Greenspace master plan
 - o Updated traffic study requirements
 - o Bike/Pedestrian/Greenways Master Plan
- Develop long-range sewer service master plan
- Develop long-range water service master plan
- Expand water services to include developing areas
- Adopt a Traditional Neighborhood Development Ordinance
- Adopt a Conservation Subdivision Ordinance
- Adopt a Landscape and Buffer Ordinance
- Adopt a Tree Protection/Replacement Ordinance that limits clearing and grading and therefore maintain the natural tree canopy as much as possible.
- Adopt maximum lot coverage requirements
- Promote the use of common area drain fields and/or neighborhood-scale sewerage treatment systems to reduce parcel size in areas that must be serve by septic tanks







SUBURBAN TOWN NEIGHBORHOOD

The Suburban Town Neighborhood character area are neighborhoods where suburban residential subdivision development has occurred post World War II era. Neighborhoods have low pedestrian orientation, larger lot sizes, a high to moderate degree of building separation that is predominantly residential. It has scattered civic buildings and varied street patterns (often curvilinear) that include cul-de-sacs.

Neighborhoods included in this character area are generally stable. Improved pedestrian and bicycle networks, especially near school and other civic uses would provide safer routes and encourage walking and bicycling as a transportation option. Suburban Town Neighborhood includes residential areas in northwest Waynesboro near Quaker Road, the Burkeville neighborhood in southwest Waynesboro as well as Spring Valley Road and surrounding area.

Development Patterns

The development pattern should seek to:


- Focus on reinforcing stability by encouraging more home ownership and maintenance or upgrade of existing properties
- Encourage infill residential development on vacant or underutilized lots
- Locate schools, community centers, or well-designed small commercial activity centers at suitable locations within walking distance of residences
- Encourage comparable architectural styles that maintain the regional character and do not include franchise or corporate architecture
- Provide safe facilities for pedestrians, school buses, and bicyclists using the road right-of-way
- Enhance the pedestrian-friendly environment by adding sidewalks and creating other pedestrian-friendly multi-use trail/ bike routes linking neighboring communities and major destinations such as libraries, neighborhood centers, health facilities, commercial clusters, parks, schools, etc.
- Add traffic calming improvements, sidewalks and increased street interconnections to improve walkability within existing neighborhoods

 Limit driveway spacing along the highway frontage and align driveways where needed to improve traffic flow

Primary Land Uses

- Parks, Recreation and Conservation
- Single Family Residential
- Multi-Family Residential (though limited)
- Public Institutional

- Adopt Traditional Neighborhood Development ordinance
- Adopt a policy framework to prevent encroachment of inappropriate automobile-oriented development that would adversely affect the quality of life and public realm
- Adopt a collector street plan
- Adopt sidewalk requirements
- Adopt greenspace master plan
- Update traffic study requirements
- Develop Bike/Pedestrian/Greenways Master Plan
- Update development regulations to address driveway and parking requirements





INDUSTRIAL AND EMPLOYMENT CENTER

The Industrial Employment Center character areas describes large tracts of land at the Westside Industrial Park, campus or unified development with high degree of access by vehicular traffic, on-site parking, low degree of open space, and can include manufacturing, wholesale trade, distribution, assembly and processing activities. While attracting new industry is important to the economic health of the County, the intent of the Industrial character area is to balance growth with environmental considerations. The Industrial character area is intended to accommodate low and high intensity industry in locations that have state route and rail access. Most industrial property is located in Northeast Waynesboro along Mill Road between US 25 and SR 56. It also includes a small industrial area south of Downtown Waynesboro along the railroad corridor.

Development Patterns

The development pattern should seek to:


- Provide diverse industry
- Protect air and water quality
- Prevent adverse impacts to natural resources and surrounding population
- Address traffic impacts and circulation in site design
- Provide adequate buffers
- Limit visibility of industrial operations/parking from the interstate
- · Limit grading and clearing

Primary Land Uses

- Light industrial
- Heavy industrial

- Adopt design/development standards for industrial sites
- Create a "development impact matrix" to determine potential impacts of specific industries on the environment and infrastructure







EDUCATION INSTITUTION

The Education Institution character area is made up of an area in southeast Waynesboro that includes the county middle school, high school, library, Augusta Technical College campus, park and recreation center, the jail and other institutional uses. Public institutions such as schools and government buildings located on individual lots throughout the county are not part of this character area and are included within other character areas listed.

Development Patterns

The development pattern should seek to:

- Pedestrian friendly
- Minimize impervious surfaces

Primary Land Uses

- Public/Institution
- Parks/Recreation/Conservation

Implementation Strategies

• Enhance greenway trail connecting this district to Downtown Waynesboro with amenities for walking, biking, hiking











Access to high speed Internet (broadband) is an important part of life today. Broadband enables greater connectivity and expands possibilities for individuals and families to improve their quality of life. From students in the classroom and professionals providing telemedicine to patients with no rural hospital or clinic, to county staff streaming online training and residents using library computers, broadband touches the lives of citizens of all ages and backgrounds.

This section of the plan provides an overview of broadband and the ACE Act reviews the state of local and regional connectivity.



THE ACE ACT

In 2018, the Georgia General Assembly passed "Achieving Connectivity Everywhere (ACE) Act" as Senate Bill 402. One part of the new law requires that each local government in the state incorporate a "Broadband Services Element" into its local comprehensive plan. The act requires local governments to plan for Broadband whereby the Act provides some guidance for deployment of infrastructure planning. The Act also enables local governments to take advantage of applying for financial incentives for broadband services, if they meet criteria. The Act enables the Georgia Department of Transportation to use interstate highway rights-of-way for deployment of broadband services and other emerging communications technologies. The Georgia Department of Community Affairs (DCA), Georgia Department of Economic Development (GDEcD), and the Georgia Technology Authority (GTA) are the state agencies charged with assisting local governments with Broadband planning and deployment for local governments. In addition, the OneGeorgia Authority Act will be amended to include broadband services.

The Georgia Technology Authority is directed to establish and implement policies and programs as are necessary to coordinate state-wide efforts to promote and facilitate deployment of broadband services and other emerging technologies. In addition to developing a state-wide broadband services deployment plan, they will work with the Georgia Department of Community Affairs and the OneGeorgia Authority to establish grant programs, designation programs, and other programs to promote the deployment of broadband services.

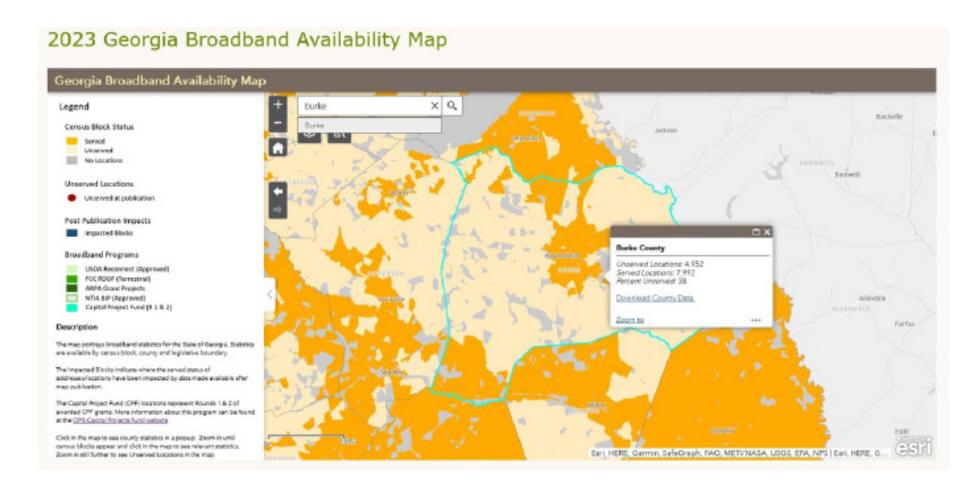
Working with GTA, the Georgia Department of Community Affairs will determine areas in the state that are served areas and unserved areas and will publish such findings. Local governments will be expected to provide addresses and locations to assist with broadband services.

A political subdivision is defined in ACE as a county, municipal corporation, consolidated government, or local authority. A qualified broadband provider means an entity that is authorized to apply for or that obtains a certificate of authority that has been providing broadband services to a least 1,000 locations for three years or longer. Locations include a residence, dwelling, home, business, or building.

A political subdivision that has a comprehensive plan that includes the promotion of the deployment of broadband services pursuant to Code Sections 36-70-6 and 50-8-7.1, may apply to the Department of Community Affairs for certification as a <u>Broadband Ready Community</u>. DCA will determine an application process for certification. A political subdivision will not be required to apply for certification if they have enacted an ordinance that complies with the ACE act. The ordinance will provide for the review of applications and the issuance of permits related to broadband network projects.

A served area means a census block that is not designated by DCA as an unserved area. An unserved area means a census block in which broadband services are not available to 20 percent or more of the locations as determined by DCA. The map on the next page is provided by DCA to determine served and unserved areas of broadband service. The percent undersevered in Burke County is 38.





According to the Department of Community Affairs, Georgia Broadband Availability Map, there are around 4,952 locations in Burke County that are unserved by broadband. The map depicts access to broadband, not subscription to broadband.



What is Broadband?

According to the Georgia Rural Broadband Workshop sponsored by the Georgia Municipal Association (GMA) in September 2018, the following Broadband definitions were given.

"High speed Internet access that is always on and is significantly faster than traditional dial-up access. Broadband includes several high-speed transmission technologies, such as fiber optic, wireless, Digital Subscriber Line (DSL) and coaxial cable." "Minimum upload and download speeds are essential to quality of service for end user customers. The FCC currently defines high speed Internet access as download speeds of at least 25 Mbps and upload speeds of at least 3 Mbps." (Mbps is megabits per second.)

Broadband speed is important when sending and receiving information. The upload speed is how fast a system sends data to a remote server. The download speed is the speed with which a system receives data from a remote server.

Broadband networks use several other definitions. Bandwidth is the capacity or maximum amount of data that can pass through a network connection at any time. Latency is the delay between a user's request for data (the "click" of a finger on a mouse) and the delivery of data. And finally, reliability is the consistency and predictability at which broadband service can be provided.

The infrastructure of Broadband is often referred to as its architecture. The backbone or trunk lines are the major high-speed transmission lines that link smaller networks across the country. The middle mile is the connection between the backbone network and local networks. And, the last mile is the connection between the local network and end user homes and businesses.

Rate of Broadband Adoption

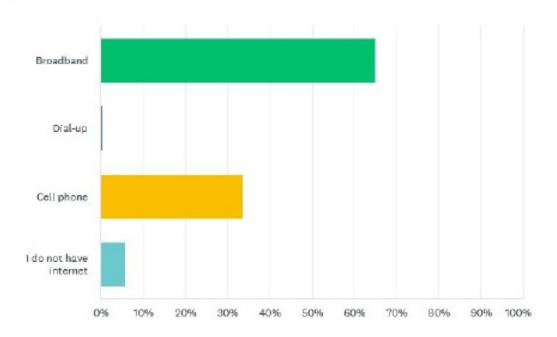
Much attention has been paid to the problem of sparse rural broadband infrastructure provision. However, relatively little has been said about how to activate the latent potential that broadband brings to urban communities. Research on the outcomes of broadband expansion has revealed unexpected trends, among which is the revelation that provision of the infrastructure itself is not typically sufficient to realize the myriad benefits touted. In fact, results suggest that policy makers must broaden their focus to include adoption and efficient use of the technology. More directly, once broadband is available, residents must be willing and able to pay for subscriptions and adequate hardware, and competent to employ the technology for their personal and professional benefit. Research sponsored by the Benton Institute for Broadband and Society developed a four part strategy as being essential to promoting meaningful broadband adoption. The four-part strategy is on the next page.

Based on the Burke County Community survey, 5.85% of respondents indicated that they did not have access to the internet service. 33.6% of responders use a cellphone for internet service.



What type of internet do you have? (select best that applies)

Answered: 410 Skipped: 45



ANSWER CHOICES	*	RESPONSES	-
→ Broadband		65.12%	267
▼ Dial-up		0.49%	2
▼ Cell phone		33,66%	138
■ I do not have internet		5.85%	24
Total Respondents: 410			

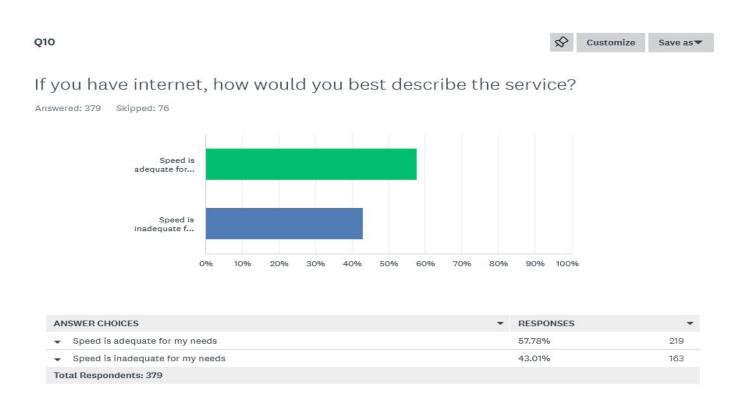


For unincorporated Burke County and jurisdictions to receive high-speed Internet, fiber optic cable will be buried underground. Fiber optic cable transmits data over light through glass or plastic. Waynesboro is an exception because it is currently fully served.

Copper-based technologies use infrastructure deployed by cable TV and telephone broadband providers. Coaxial Cable (Coax) is described as durable and the dominant technology for residential broadband service. It involves wireless devices or systems providing service in fixed locations.

Digital Subscriber Lines (DSL) are copper-based and are offered over traditional telephone networks. They are not as rapid as other technologies and may degrade over distance.

Wireless technologies use directional equipment to provide service over a wide area. Wireless is fixed where the wireless systems provide service in fixed locations. Mobile wireless consists of cellular networks that deliver service to mobile end-users. Satellite wireless utilizes geostationary satellites that provide service in low-density locations. Lastly, microwave wireless uses mid-to-high frequency signals to deliver service between line-of-sight locations.



According to the Burke County Community survey, 43.01% of respondents indicated that they have poor quality or too slow internet service at home.

According to the 2021 American Community Survey, 1,671 people are without an Internet subscription. There are total of 7,044 people in Burke County with a broadband Internet subscription.

	Girard	Keysville	Midville	Sardis	Vidette	Waynesboro	Burke County
Less than \$20,000:	8	36	24	144	15	547	1,685
With dial-up Internet subscription alone	0	0	0	0	0	0	0
With a broadband Internet subscription	0	32	15	76	9	345	995
Without an Internet subscription	8	4	9	68	6	202	690
\$20,000 to \$74,999:	45	46	86	280	74	1,129	4,369
With dial-up Internet subscription alone	0	2	0	0	0	25	27
With a broadband Internet subscription	21	32	69	198	73	1,022	3,574
Without an Internet subscription	24	12	17	82	1	82	768
\$75,000 or more:	16	13	29	105	8	377	2,688
With dial-up Internet subscription alone	0	0	0	0	0	0	0
With a broadband Internet subscription	12	13	27	89	4	359	2,475
Without an Internet subscription	4	0	2	16	4	18	213

Source: 2021 American Community Survey







COMMUNITY WORK PROGRAM

The Community Work Program includes two elements:

- 1) Report of Accomplishments (2019-2023) is the local government's past list of activities over a five-year term. To measure how much of the list that the local government accomplished the following identifiers acknowledge the status of each activity as:
- Completed: the listed activity has been concluded
- Ongoing: the listed activity has started and is continuing
- Postponed: the listed activity has not been started or halted for some reason
- Not Accomplished: the listed activity has not moved forward
- 2) <u>Community Work Program</u> (2023-2028) Each local government develops a new work program based on priority activities over the next five years. The local government indicates a description of each activity, the timeframe the activity will happen, who is responsible, and the funding source(s).

It is the key implementation tool for addressing the needs and opportunities identified during this planning process. The jurisdictions have based their Community Work Program projects on their current and future budgets in order to prioritize and accurately list measureable activities.



		St	atus		
ECONOMIC DEVELOPMENT	Completed	Ongoing	Postponed	Not Accomplished	COMMENTS
GRAD (GA Ready for Accelerated Development) Certification at Raymond Tract.	X				
Site Balancing at Raymond Tract.	X				
Water, Sewer, Natural Gas Extension to Raymond Tract.			Х		Will be in the 2023-2028 CWP.
DABC Website Update.	Х				
Develop Dynamic Existing Industry Program.			Х		Will be in the 2023-2028 CWP.
Continue to support and fund the Industrial Development Authority in efforts to attract new industry.	Х				
Continue efforts to train and educate county work force by supporting the public schools and working with Augusta Tech.	Х				

		St	atus		
ECONOMIC DEVELOPMENT	Completed	Ongoing	Postponed	Not Accomplished	COMMENTS
Prepare engineering plans for Raymond industrial park expansion.		х			Will be in the 2023-2028 CWP.
Commissioners and Staff attend ACCG training classes and other conferences.		X			Will be in the 2023-2028 CWP.
		St	atus		
COMMUNITY FACILITIES	Completed	Ongoing	Postponed	Not Accomplished	COMMENTS
Airport: Conduct DBE Update in 2019 for FY20-23	x				
Airport: Construct 1000-foot RW & Extension, Turnarounds.	Х				
Airport: Design Fuel Facility.	Х				
Airport: AWOS (onsite weather station) easement and sitting.		Х			Will be in the 2023-2028 CWP.



		St	atus		
COMMUNITY FACILITIES	Completed	Ongoing	Postponed	Not Accomplished	COMMENTS
Airport: Construct Fuel Facility.	х				
Airport: Design Security Fencing, Phase 1.	X				
Airport: EA (Environmental Assessment for Apron Expansion, Fuel Facility Security Fencing, T-Hangar, Parallel Taxiway and Terminal Area.	X				
Airport: Land Acquisition for Approach.		X			Will be in the 2023-2028 CWP.
Airport: Construction of Security Fencing, Phase I.		Х			Will be in the 2023-2028 CWP.
Airport: Design for Apron Expansion (750' x 250'), Vehicle Parking Area (145' x 65'), and Access Road and T-Hangar Site Prep.				х	Not a priority at this time.
Airport: Install AWOS (onsite weather station).			X		Will be in the 2023-2028 CWP.

		St	atus		
COMMUNITY FACILITIES	Completed	Ongoing	Postponed	Not Accomplished	COMMENTS
Airport: Relocate Rotating Beacon Will relocate after completion of AWOS.			Х		Will be in the 2023-2028 CWP.
Airport: Construct Apron Area Expansion (750' x 250'), Vehicle Parking Area (145' x 65'), and Access Road (500' x 30') and T-Hangar 1st Unit				X	Not a priority at this time.
Airport: Design Parallel Taxiway.	х				
Airport: Design T-Hanger 1st Unit and Apron Area Expansion.	Х				
Airport: Conduct DBE Plan Update for FY24- 26.		Х			Will be in the 2023-2028 CWP.
Airport: Construct Parallel Taxiway.	Х				



		St	atus		
COMMUNITY FACILITIES	Completed	Ongoing	Postponed	Not Accomplished	COMMENTS
Airport: Design 2nd T-Hangar Unit and Paving.		X			Will be in the 2023-2028 CWP.
Airport: Design Security Fencing, Phase 2.	X				
Animal Control Center: Under design for unincorporated Burke County	X				
Burke County Senior Center: Apply for 2019 CDBG funds to renovate and expand Center.	Х				
Burke County Office Park: Install new roof.	X				
Burke County Justice Center: Complete new construction (\$17 million over 1.5 years of construction. 6 years to plan). Will open in 2019.	X				

		St	atus		
COMMUNITY FACILITIES	Completed	Ongoing	Postponed	Not Accomplished	COMMENTS
Coroner: Construct morgue in new coroner's office building.			X		Will be in the 2023-2028 CWP.
County Extension Agent: Purchase new bus for transportation of 4-H students.	Х				
Health Department Renovations: Complete 2017 CDBG.	X				
Burke County Hospital Authority: Support capital improvement building projects.		Х			Will be in the 2023-2028 CWP.
Burke County EOC/911 Center Project: Construct new building.	X				
	Х				
Upgrade EOC/911 dispatch equipment.					



		St	atus		
COMMUNITY FACILITIES	Completed	Ongoing	Postponed	Not Accomplished	COMMENTS
Burke County Jail Expansion.		Х			Will be in the 2023-2028 CWP
EMA: Purchase three ambulances.	Х				
Burke County Fire Departments: Purchase two tanker pumpers.	Х				
Burke County Fire Departments: Purchase two ambulances.				Х	Not a priority at this time
	Х				
Sheriff's Department: Purchase five fleet vehicles.					
All Burke County public buildings: General Renovations.		X			Will be in the 2023-2028 CWP

		St	atus		
COMMUNITY FACILITIES	Completed	Ongoing	Postponed	Not Accomplished	COMMENTS
Libraries: Renovate Midville and Waynesboro library building.	X				
Recreation Department: construct Family Y.	Х				
Recreation Department: Replace Concession Building at Jonathan Broxton Park.	X				
Roads and Bridges: Resurface projects (10 miles per year of resurfacing roads).		Х			Will be in the 2023-2028 CWP
Roads and Bridges: Paving projects (2 miles per year of dirt roads paved).		X			Progress slowed due to ROW acquistion. Will be in the 2023-2028 CWP
Tax Assessor Office: Purchase two pick up trucks.		Х			One truck has been purchased. Will be in the 2023-2028 CWP



		Sta	atus		
COMMUNITY FACILITIES	Completed	Ongoing	Postponed	Not Accomplished	COMMENTS
Office Renovations: Move Tax Commission, Tax Assessor, and Planning Commission offices to Historic cotton warehouses owned.		Х			Will be in the 2023-2028 CWP
Prepare feasibility study for direct roadway connection between Waynesboro and the Plant Vogtle.		X			Will be in the 2023-2028 CWP
Update the Burke County Hazard Mitigation Plan and incorporate the plan and specific actions and issues from it in future comprehensive plan.	х				
		Sta	atus		
NATURAL & CULTURAL RESOURCES	Completed	Ongoing	Postponed	Not Accomplished	COMMENTS
Conduct a county-wide historic resources survey.			Х		Will be in the 2023-2028 CWP
Designate historic districts and sites (local or National Register designation) and provide financial incentives to restore/ enhance.			Х		Will be in the 2023-2028 CWP

		St	atus		
BROADBAND	Completed	Ongoing	Postponed	Not Accomplished	COMMENTS
Designate a representative for a county-wide broadband committee aimed at improving quality and access across all jurisdictions.	х				
Assist CSRA RC in collection of address data, which will assist DCA with address-level evaluation of broadband service.	X				
Evaluate county buildings and other public spaces to determine which may be improved to become a Broadband Ready site under the ACE Act by County.	Х				
Adopt a resolution stating that Burke County desires to be served by broadband capability through broadband deployment.	Х				

		St	atus		
ECONOMIC DEVELOPMENT	Completed	Ongoing	Postponed	Not Accomplished	COMMENTS
Burke County will widen and pave Brigham Avenue quality of life.	Х				
Burke County will repair Brigham Landing Road.			Х		Will be in the 2023-2028 CWP.
Girard will resurface Buxton Street.	X				
Develop marketing strategy to attract new employees hired as part of Plant Vogtle's expansion to locate in Girard.	Х				
		St	atus		
HOUSING	Completed	Ongoing	Postponed	Not Accomplished	COMMENTS
Burke County Health Department will inspect all household and commercial septic tanks in Girard. This is a new program.	Х				

		St	atus		
NATURAL AND CULTURAL RESOURCES	Completed	Ongoing	Postponed	Not Accomplished	COMMENTS
Existing .25 mile Girard walking track will be widened as concrete sidewalk.	X				
Lighting, benches, landscaping will be added to the .25 mile Girard Walking Track.	X				
New Seasonal banners will be purchased for Girard streetlights.			X		Not a priority. Will be in the 2023-2028 CWP.
Prepare and adopt Groundwater Recharge Area Protection ordinance in accordance with DNR "Part V." Environmental Planning Criteria.	X				Regarded as on-going policy and not included in the new CWP.
Prepare and adopt Wetland Protections ordinace in accordance with DNR "Part V." Environmental Planning Criteria.	X				Regarded as on-going policy and not included in the new CWP.
Prepare and adopt Water Supply Watershed Protections in accordance with DNR "Part V.". Environmental Planning Criteria.	Χ				Regarded as on-going policy and not included in the new CWP.



		Sta	atus		
COMMUNITY FACILITIES	Completed	Ongoing	Postponed	Not Accomplished	COMMENTS
As SPLOST funds are collected, Girard will scrape and paint the interior and exterior of the historic Community Building, add blinds for windows throughout the building, repair and replace historic flooring where needed, and purchase new tables and chairs as support for public use events and rentals.	Х				Rewritten in the 2023-2028 CWP: Upgrade and provide maintance to the inter and exterior of the Historic Community Building.
		Sta	atus		
BROADBAND	Completed	Ongoing	Postponed	Not Accomplished	COMMENTS
Designate a representative for a county-wide broadband committee aimed at improving quality and access across all.			X		Will be in the 2023-2028 CWP.
Assist CSRA RC in collection of address data, which will assist DCA with address-level evaluation of broadband service.	Х				
Evaluate town buildings and other public spaces to determine which may be improved to become a Broadband Ready site under the ACE Act.			X		Will be in the 2023-2028 CWP.

		Sta	atus		
BROADBAND	Completed	Ongoing	Postponed	Not Accomplished	COMMENTS
Adopt a resolution stating that Girard desires to be fully served by broadband capability through broadband deployment.				X	Not a priority at this time.



		St	atus		
ECONOMIC DEVELOPMENT	Completed	Ongoing	Postponed	Not Accomplished	COMMENTS
Apply for a CDBG grant to construct new water lines throughout entire City for promotion of business, tourism, and residents.			Х		Lack of staff. Will be in the 2023-2028 CWP.
		St	atus	1	
HOUSING	Completed	Ongoing	Postponed	Not Accomplished	COMMENTS
City will purchase dilapidated vacant housing for clearance.			Х		Lack of funding. Will be in the 2023-2028 CWP.
		St	atus	L	
COMMUNITY FACILITIES	Completed	Ongoing	Postponed	Not Accomplished	COMMENTS
Make storm water repairs to Cheatham Street and MLK Jr. Street.			Х		Lack of funding. Will be in the 2023-2028 CWP.
Purchase electronic sign board for Keysville City Hall.	Х				

		St	atus		
COMMUNITY FACILITIES	Completed	Ongoing	Postponed	Not Accomplished	COMMENTS
City Hall: Renovations to include painting and office area improvements, and possible expansion.			Х		Lack of funding. Will be in the 2023-2028 CWP.
Charles Walker Multi-Purpose Building: Renovations to include kitchen and restrooms improvements, and paving the parking lot.			Х		Lack of funding. Will be in the 2023-2028 CWP.
Develop a long-range sewer service master plan for Keysville and evaluate engineering of existing water and sewer system. Seek funds for any improvements needed.			Х		Lack of funding. Will be in the 2023-2028 CWP.
Participate in update of the Burke County Hazard Mitigation Plan and incorporate the plan and specific actions and issues from it in future comprehensive plan or STWP updates.	Х				
Purchase overgrown land lots for citywide clean up.			Х		Lack of funding. Will be in the 2023-2028 CWP.



		Status			
NATURAL AND CULTURAL RESOURCES	Completed	Ongoing	Postponed	Not Accomplished	COMMENTS
Keysville Recreation Park: Install new basketball court	X				
Keysville Recreation Park: Renovate the Pavilion.			X		Lack of Funding. Will be in the 2023-2028 CWP.
Keysville Recreation Park: Construct Walking Trail.			X		Lack of Funding.
Keysville Recreation Park: Install lockable fencing surrounding Park.			X		Lack of Funding.
Keysville Recreation Park: Purchase benches.			Х		Lack of Funding.
Prepare and adopt Water Supply Watershed Protection ordinance in accordance with DNR "Part V." Environmental Planning Criteria.	Х				Regarded as on-going policy and not included in the new CWP.
Prepare and adopt Groundwater Recharge Area Protection ordinance in accordance with DNR "Part V." Environmental Planning Criteria.	Х				Regarded as on-going policy and not included in the new CWP.

		Sta	atus		
NATURAL AND CULTURAL RESOURCES	Completed	Ongoing	Postponed	Not Accomplished	COMMENTS
Prepare and adopt Wetlands Protection ordinance in accordance with DNR "Part V." Environmental Planning Criteria.	Х				Regarded as on-going policy and not included in the new CWP.
		Sta	atus		
BROADBAND	Completed	Ongoing	Postponed	Not Accomplished	COMMENTS
Designate a representative for a county-wide broadband committee aimed at improving quality and access across all jurisdictions.			X		Will be in the 2023-2028 CWP.
Assist CSRA RC in collection of address data, which will assist DCA with address-level evaluation of broadband service.	Х				
Evaluate town buildings and other public spaces to determine which may be improved to become a Broadband Ready site under the ACE Act.			Х		Will be in the 2023-2028 CWP.
Adopt a resolution stating that Keysville desires to be fully served by broadband capability through broadband deployment.			Х		Not a priority at this time. Will be in the 2023-2028 CWP.



		St	atus		
ECONOMIC DEVELOPMENT	Completed	Ongoing	Postponed	Not Accomplished	COMMENTS
Install new roof on Midville High School building (part of the building is rented commercially).	Х				
Examine the need for brownfield assessment of properties within the city.			Х		Lack of Funding. Will be in the 2023-2028 CWP.
		St	atus		
HOUSING	Completed	Ongoing	Postponed	Not Accomplished	COMMENTS
Assess condition of Residential housing in the City.		х			Lack of Funding. Will be in the 2023-2028 CWP.
		St	atus		
NATURAL AND CULTURAL RESOURCES	Completed	Ongoing	Postponed	Not Accomplished	COMMENTS
Install new roof on Historic Community House.	Х				



		Sta	atus		
NATURAL AND CULTURAL RESOURCES	Completed	Ongoing	Postponed	Not Accomplished	COMMENTS
Conduct student summer program teaching education, ethics, manners, and life skills (Dr. Ruby Saxon) at Community House.	Х				
		Sta	atus		
COMMUNITY FACILITIES	Completed	Ongoing	Postponed	Not Accomplished	COMMENTS
Purchase property for new well next to existing main well.	Х				
Make repairs to main well (spent \$29,000 In 2017).	X				
Upgrade existing well with digging deeper and installing new pump.	Х				
Purchase 10-15 new residential water meters per year to replace worn out existing ones per water conservation plan for compliance until all 262 meters are replaced.		Х			Will be in the 2023-2028 CWP.
Purchase one used police vehicle.	X				



		St	atus		
COMMUNITY FACILITIES	Completed	Ongoing	Postponed	Not Accomplished	COMMENTS
Apply for 2020 CDBG Water or Sewer	Х				
Improvements grant.					
Participate in the update of the Burke County Hazard Mitigation Plan and incorporate the plan and specific actions and issues from it in future comprehensive plan or STWP updates.	X				
		St	atus		
BROADBAND	Completed	Ongoing	Postponed	Not Accomplished	COMMENTS
Designate a representative for a county- wide broadband committee aimed at improving quality and access across all jurisdictions.			Х		Will be in the 2023-2028 CWP.
Assist CSRA RC in collection of address data, which will assist DCA with address-level evaluation of broadband service.	X				
Evaluate city buildings and other public spaces to determine which may be improved to become a Broadband Ready site under the ACE Act.			Х		Lack of funding and staff. Will be in the 2023-2028 CWP.

BROADBAND	Completed	Sta	atus peucotso	Not	COMMENTS
	Сош	δυΟ	Post	Ассоп	
Adopt a resolution stating that Midville desires to be fully served by broadband capability through broadband deployment.			Χ		Not an administrative priority at the time. Will be in the 2023-2028 CWP.



		St	atus		
ECONOMIC DEVELOPMENT	Completed	Ongoing	Postponed	Not Accomplished	COMMENTS
	Х				
Re-activate the Sardis Development Authority.					
Downtown Sardis: Enhance downtown buildings with new awnings and paint facades.			X		Lack of funds. Will be in the 2023-2028 CWP.
		St	atus		
NATURAL AND CULTURAL RESOURCES	Completed	Ongoing	Postponed	Not Accomplished	COMMENTS
Coal Chute Park: Construct park landscaping and interpretive kiosk/signage to display history of the extant railroad coal chute.	Х				
		St	atus		
LAND USE	Completed	Ongoing	Postponed	Not Accomplished	COMMENTS
Adopt a Zoning/Land Use Regulation Ordinance.	Х				Regarded as on-going policy and not included in the new CWP.

		St	atus		
COMMUNITY FACILITIES	Completed	Ongoing	Postponed	Not Accomplished	COMMENTS
Sewer system improvements: Make modifications to existing wastewater pollution plant.	х				
Continue to improve existing sidewalks and construct new sidewalks from surrounding neighborhoods to down town area.			Х		Lack of funds. Will be in the 2023-2028 CWP.
Continue to re-surface and improve roadways in the community. South Hill Street for .5 miles.	X				
Purchase building for City Hall offices and Police department. Renovate existing City Hall building.		X			Building purchased, renovations will be done as funding is made available. Will be in the 2023-2028 CWP.
	X				
Purchase new computers for City Hall.					
	Х				
Purchase two new vehicles for Police Department.					
Participate in the update of the Burke County Hazard Mitigation Plan and incorporate the plan and specific actions and issues from it in future comprehensive plan or STWP updates.	X				



		Sta	atus		
BROADBAND	Completed	Ongoing	Postponed	Not Accomplished	COMMENTS
Designate a representative for a county-wide broadband committee aimed at improving quality and access across all jurisdictions.		X			Will be in the 2023-2028 CWP.
Assist CSRA RC in collection of address data, which will assist DCA with address-level evaluation of broadband services.	Х				
Evaluate city building and other public spaces to determine which may be improved to become a Broadband Ready site under the ACE Act.			X		Lack of funding and staff. Will be in the 2023-2028 CWP.
Adopt a resolution stating that Sardis desires to be fully served by broadband capability through broadband deployment.				х	Not an administrative priority at the time.

VIDETTE: REPORT OF ACCOMPLISHMENTS

		Sta	atus		
ECONOMIC DEVELOPMENT	Completed	Ongoing	Postponed	Not Accomplished	COMMENTS
Prepare nomination for historic homes to the National Register of Historic Places.		X			Will be in the 2023-2028 CWP.
		Sta	atus		
COMMUNITY FACILITIES	Completed	Ongoing	Postponed	Not Accomplished	COMMENTS
Drill a new backup well.		X			Will be in the 2023-2028 CWP.
Install new water lines throughout the city to replace galvanized lines.		х			SPLOST Funding has allowed for the replacement of some new water lines with fire hydrants. Additional improvements are needed. Will be in the 2023-2028 CWP.
Install fire hydrant to increase fire protection.		Х			Will be in the 2023-2028 CWP.
Repair roadways.		X			Will be in the 2023-2028 CWP.



VIDETTE: REPORT OF ACCOMPLISHMENTS

		Sta	atus		
COMMUNITY FACILITIES	Completed	Ongoing	Postponed	Not Accomplished	COMMENTS
Repair water system.		X			Will be in the 2023-2028 CWP.
Add one piece of playground equipment annually for five years.			Х		Lack of funding. Will be in the 2023-2028 CWP.
Participate in update of the Burke County Hazard Mitigation Plan and incorporate the plan and specific actions and issues from it in future comprehensive plan or STWP updates.	X				
Create signs or other means of slowing trucks passing through				Х	Georgia Department of Transportation Responsibility.
		Sta	atus		
BROADBAND	Completed	Ongoing	Postponed	Not Accomplished	COMMENTS
Designate a representative for a county-wide broadband committee aimed at improving quality and access across all jurisdictions.			Х		Burke County has received nomination as a Broadband ready community. Will be in the 2023-2028 CWP.



VIDETTE: REPORT OF ACCOMPLISHMENTS

		Sta	atus		
BROADBAND	Completed	Ongoing	Postponed	Not Accomplished	COMMENTS
Assist CSRA RC in collection of address data, which will assist DCA with address-level evaluation of broadband services.	Х				
Evaluate city building and other public spaces to determine which may be improved to become a Broadband Ready site under the ACE Act.			X		Lack of funding and staff. Will be in the 2023-2028 CWP.
Adopt a resolution stating the Vidette desires to be fully served by broadband capability through broadband deployment.			X		Will be in the 2023-2028 CWP.



		Sta	atus		
ECONOMIC DEVELOPMENT	Completed	Ongoing	Postponed	Not Accomplished	COMMENTS
Develop and implement a façade grant program to encourage revitalization of downtown storefronts (\$15,000 per year offered).		Х			Will be in the 2023 - 2028 CWP.
Expand Raymond Industrial Park, including coordination with Burke County regarding infrastructure needs and install utilities.		X			Will be in the 2023 - 2028 CWP.
Develop a package of economic development incentives to attract new industry.	Х				
Apply for OneGeorgia Equity Grant for deceleration lanes along Waynesboro Bypass and SR 56 for truck center entrance safety.	х				
Develop a retail development plan for downtown Waynesboro as part of revitalization for underutilized shopping space.		X			Will be in the 2023 - 2028 CWP.
The City will participate in a study of analyzing cellphone activity for employees of industry and business where they go when off work.	X				
Apply for GDOT Gateway or TE Streetscape grants to beautify downtown streetscape on Liberty or 6th Streets and at entrance ways to the city.		Х			Re-written in the 2023 - 2028 CWP as apply for GDOT Gateway grants to beautify downtown streetscape on Liberty or 6th Streets and at entrance ways to the city.



		Sta	atus		
HOUSING	Completed	Ongoing	Postponed	Not Accomplished	COMMENTS
Create a package of incentives to offer developers for housing development in unannexed areas to encourage annexation.		Х			Will be in the 2023 - 2028 CWP.
Develop a package of incentives for developers to encourage new MF/SF construction in the city by offering incentives for quality development and promoting the need.	X				
Develop a package to give real estate agents, new home owners, and potential home buyers to promote the benefits and helpful "how to's" of restoration of old homes in Waynesboro through the Historic Preservation Commission.	Х				
Implement the recommendations of the 2017 Housing Action Plan.	Х				
Demolish 10 houses from the dilapidated list one each year.			X		Lack of funding. Will be in the 2023 - 2028 CWP.
Apply for new and utilize existing CDBG and CHIP funds to rehabilitate owner-occupied sub-standard housing throughout the city. Prioritize Corker Row and Reynolds St.		X			Will be in the 2023 - 2028 CWP.

		Sta	atus		
HOUSING	Completed	Ongoing	Postponed	Not Accomplished	COMMENTS
Develop a new plan and process for disposal of demolition debris from dilapidated structures.			Х		Lack of funding. Will be in the 2023 - 2028 CWP.
Perform a full update to the Housing Action Plan.			Х		Lack of funding. Will be in the 2023 - 2028 CWP.
Update the Urban Redevelopment Plan and include limits to allow Council to control construction of future tax credit housing projects.	Х				
Adopt design standards with the Waynesboro Housing Authority to demolish and rebuild new all housing units in Waynesboro		Х			Will be in the 2023 - 2028 CWP.
Participate and re-certify designation as member of the Georgia Initiative for Community Housing (GICH).		X			Ongoing, will be in the 2023 - 2028 CWP.
Work with private developers to provide affordable housing for the elderly by making tax credit housing for seniors a goal of the Housing Action Plan and URP.		X			Will be in the 2023 - 2028 CWP.



		Sta	atus		
HOUSING	Completed	Ongoing	Postponed	Not Accomplished	COMMENTS
Develop and promote an Infill Housing Incentives Program to encourage new home construction on existing vacant lots or to replace dilapidated structures.		X			Will be in the 2023 - 2028 CWP.
		Sta	atus		
BROADBAND	Completed	Ongoing	Postponed	Not Accomplished	COMMENTS
Designate a representative for a county-wide broadband committee aimed at improving quality and access across all jurisdictions.			X		Will be in the 2023 - 2028 CWP.
Assist CSRA RC in collection of address data, which will assist DCA with address-level evaluation of broadband service.	X				
Evaluate city buildings and other public spaces to determine which may be improved to become a Broadband Ready site under the ACE Act.		X			Will be in the 2023 - 2028 CWP.
Adopt a resolution stating that Waynesboro desires to be fully served by broadband capability through broadband deployment.			Х		Will be in the 2023 - 2028 CWP.



		Sta	atus		
COMMUNITY FACILITIES	Completed	Ongoing	Postponed	Not Accomplished	COMMENTS
Develop a citywide bike/pedestrian/greenways master plan Including study of potential rails-to-trails.			Х		Will be in the 2023 - 2028 CWP.
Install sidewalks from W. 13th Street to Walmart property.			Х		Will be in the 2023 - 2028 CWP.
Develop a Sidewalk Improvement Plan to prioritize and drive annual decisions for executing projects.		Х			Will be in the 2023 - 2028 CWP.
Develop a plan to utilize existing opportunities or develop additional methods to provide in-town transportation for the elderly.				Х	Not an administrative priority at the time.
Adopt a Right of Way Protection Ordinance.				Х	Not an administrative priority at the time.
Work with GDOT to develop a better program for controlling traffic signals in Waynesboro.	Х				
Continue to utilize LMIG & TIA funds to resurface several streets each year to maintain quality roads.		X			Will be in the 2023 - 2028 CWP.

		St	atus		
COMMUNITY FACILITIES	Completed	Ongoing	Postponed	Not Accomplished	COMMENTS
Apply for CDBG grants and use SPLOST funds to improve flood/drainage facilities in areas of need in Waynesboro.		Х			Will be in the 2023 - 2028 CWP.
Apply for CDBG grants and use various funding sources for street resurfacing/paving.		х			Will be in the 2023 - 2028 CWP.
Apply for CDBG grants and use various funding sources to update and expand water, sewer, curb, gutter and sidewalks in deficient areas.		Х			Will be in the 2023 - 2028 CWP.
Add playground equipment to city parks.	Х				
Purchase law enforcement equipment body cameras, vests, and firearms.		X			Will be in the 2023 - 2028 CWP.
Participate in a feasibility study of the consolidation of county water systems into a potential Burke County Water Authority, including analysis of service provision and cost.			X		Will be in the 2023 - 2028 CWP.
Develop a citywide parks and greenspace master plan that focuses on opportunities for neighborhood parks, greenspace, recreation areas with some programming.			X		Will be in the 2023 - 2028 CWP.



		Sta	atus		
COMMUNITY FACILITIES	Completed	Ongoing	Postponed	Not Accomplished	COMMENTS
Prepare a Streetscape Master Plan to guide enhancements in downtown Waynesboro and along corridors.			Х		Will be in the 2023 - 2028 CWP.
Apply for CDBG grants and expand water services to include newly annexed area of city.			Х		Will be in the 2023 - 2028 CWP.
Contribute one time towards construction of city/county-wide new Family Y complex due to open in 2019.	х				
Create a community Splash Pad at the new Family Y.		Х			Will be in the 2023 - 2028 CWP.
Install radio read metering system to reduce unaccounted for water loss.	х				
Renovate 615 Liberty Street Building as a New City Hall.	Х				
Participate in update of the Burke County Hazard Mitigation Plan and incorporate the plan and specific actions and issues from it in future comprehensive plan or STWP updates.	х				

		Sta	atus		
COMMUNITY FACILITIES	Completed	Ongoing	Postponed	Not Accomplished	COMMENTS
Add new entrance signs coming into the city on south side of Highway 25.			Х		Will be in the 2023 - 2028 CWP.
Construct restrooms in the City Park.				X	Not an administrative priority at the time.
Develop another community park(s) in Ward II with playground equipment.				Х	Not an administrative priority at the time.
Develop another community park(s) in Ward III with playground equipment.				X	Not an administrative priority at the time.
Construct new natural gas regulator station.	Х				
Evaluate the need to install a second natural gas main from tap station into the system.		X			Will be in the 2023 - 2028 CWP.



		Sta	atus		
COMMUNITY FACILITIES	Completed	Ongoing	Postponed	Not Accomplished	COMMENTS
Evaluate the conditions of older water mains and develop a replacement plan to prioritize replacement activity.		Х			Will be in the 2023 - 2028 CWP.
Evaluate the conditions of older sewer mains and develop a replacement plan to prioritize replacement activity. Plan should include an Inflow and Infiltration Study.		Х			Will be in the 2023 - 2028 CWP.
Evaluate necessary upgrades at the Water Pollution Control Plan and develop an implementation plan to prioritize improvements	Х				
Replace air lines from the blowers to clarifier basins at the WPCP		X			Will be in the 2023 - 2028 CWP.
Replace Primary clarifier components and equipment at the WPCP		Х			Will be in the 2023 - 2028 CWP.
Install a new well to replace the Hwy 56 Filtration Plant and upgrade those treatment facilities		X			Will be in the 2023 - 2028 CWP.
Upgrade all components and equipment at the Fire Booster Pump Station			Х		Will be in the 2023 - 2028 CWP.

		Sta	atus		
COMMUNITY FACILITIES	Completed	Ongoing	Postponed	Not Accomplished	COMMENTS
Pave all remaining dirt roadsReynolds, 4th Street Ext., Rail Road Avenue.				Х	Not an administrative priority at the time.
Pave roads in the Cemetery.				X	Not an administrative priority at the time.
Refurbish existing playground equipment at 6th Street Park.	X				
Perform fire hydrant evaluation to upgrade all hydrants to the current standards for outlet sizes, installation, and coverage area.		X			Will be in the 2023 - 2028 CWP.
Update City's website.	X				
Develop cost estimate and construction plans to install water line and elevated water tower & tank to supply north section of city on US25.			Х		Will be in the 2023 - 2028 CWP.
Acquire a building in downtown area to renovate and use as a theater for plays, small concerts, and movies.			X		Will be in the 2023 - 2028 CWP.



		Sta	atus		
NATURAL & CULTURAL RESOURCES	Completed	Ongoing	Postponed	Not Accomplished	COMMENTS
Purchase 10 streetlamps for corners of 6th and Myrick Streets to place in front of new Justice Center for city beautification. These will match those in downtown Waynesboro on Liberty Street.	Х				
Restore Old Jail building – Calaboose.		Х			Will be in the 2023 - 2028 CWP.
Re-evaluate the Stormwater Management Ordinance and consider as a potential future tool the Stormwater Better Site Design Standards (part of the Georgia Stormwater Management Manual) to conserve natural areas, reduce impervious sur- faces and better integrate storm water treatment in site planning and design.	Х				
Adopt policies that require setting aside land for greenways as part of subdivision development.	Х				
Explore the feasibility and prepare a master plan for a new park/civic space; work primarily at existing parks and upgrade opportunities, areas underserved.			X		Will be in the 2023 - 2028 CWP.
Redevelop downtown streetscape to include corner bumpouts at intersections, new sidewalks, crosswalks, areas for trees, shrubs, and annuals, upgraded parking layout, benches and trash receptacles. Streets will include Liberty, 6th, 7th, 8th, Myrick, and Shadrack.			Х		Will be in the 2023 - 2028 CWP.

		Sta	atus		
NATURAL & CULTURAL RESOURCES	Completed	Ongoing	Postponed	Not Accomplished	COMMENTS
Acquire property at 9th and Herman Lodge Blvd. Develop a park for public use with a pavilion, charcoal grills, walking track, playground equipment, basketball goals, and grassed playing field.				X	Unable to acquire land.
Examine opportunities to offer a senior citizens registry that will establish a program where existing staff will contact registered senior citizens for a welfare check.				Х	Not a priority at this time.
Review available information to determine methods of providing improved health for all citizens, especially seniors.	Х				
Work with Waynesboro Betterment Council, DNR, Army Corp of Engineers to improve drainage and flooding problems in creek from McIntosh Drive to Jones Lake.		Х			Will be in the 2023 - 2028 CWP.
Develop cost estimate to dredge Jones Lake and re-dig channels.		Х			Will be in the 2023 - 2028 CWP.
Assist in creation of Boys & Girls Club.			X		Will be in the 2023 - 2028 CWP.



		Sta	atus		
NATURAL AND CULTURAL RESOURCES	Completed	Ongoing	Postponed	Not Accomplished	COMMENTS
Adopt new Tree Ordinance that includes updates for the Tree City USA Standards.				Х	Not an administrative priority at the time.
		Sta	atus		
INTERGOVERNMENTAL COORDINATION	Completed	Ongoing	Postponed	Not Accomplished	COMMENTS
Create and implement inter-jurisdictional Water Authority.	Х				
Develop a Waynesboro Emergency Management Plan in conjunction with the Burke County Management Plan.	Х				
		Sta	atus	·	
LAND USE	Completed	Ongoing	Postponed	Not Accomplished	COMMENTS
Review Sign Ordinance for inconsistencies with the desired development pattern and amend accordingly.	Х				Regarded as on-going policy and not included in the new CWP.

		Sta	atus		
LAND USE	Completed	Ongoing	Postponed	Not Accomplished	COMMENTS
Amend development regulations to require interparcel access, limit curb cuts, and require sidewalks with new development.	Х				Regarded as on-going policy and not included in the new CWP.
Evaluate the feasibility and outline the potential opportunities and constraints of a Landscape and Buffer Ordinance that would address landscaping in buffer yards, parking lots, and streetscape.	X				Regarded as on-going policy and not included in the new CWP.
Amend zoning ordinance to adjust setback and buffer requirements between lots zoned or used for professional purposes and lots zoned or used for low-intensity residential purposes.	X				Regarded as on-going policy and not included in the new CWP.
Amend zoning ordinance off-street parking requirements to include a minimum number of parking spaces for downtown and nearby neighborhoods for uses in this district as well as preserve the residential front-yard character of offices that surround the hospital.	Х				Regarded as on-going policy and not included in the new CWP.
Adopt new Land Development Code that incorporates new Zoning, Subdivision, and Sign Ordinances.	Х				Regarded as on-going policy and not included in the new CWP.
Incorporate modern standards into Local Development Code to allow for smaller homes and lots.	X				Regarded as on-going policy and not included in the new CWP.



		Tin	nefra	me				
ECONOMIC DEVELOPMENT	2023-2024	2024-2025	2025-2026	2026-2027	2027-2028	Responsible Party	Cost Estimate	Funding Source
Water, Sewer, Natural Gas Extension to Raymond Tract.		X				COW/DABC	TBD	GEFA
Develop Dynamic Existing Industry Program.	Х					DABC	\$10,000	General Fund
Prepare engineering plans for Raymond Industrial Park expansion.	Х					DABC	TBD	General Fund
Extend Broadband County-wide.			х	Х		BURKE COUNTY	\$40,000,000	SPLOST, ARPA, DCA
Commissioners and Staff attend ACCG training classes and other conferences.	х	х	х	Х	Х	BURKE COUNTY	\$7,000 Annually	General Fund
		Tin	nefra	me				
COMMUNITY FACILITIES AND SERVICES	2023-2024	2024-2025	2025-2026	2026-2027	2027-2028	Responsible Party	Cost Estimate	Funding Source
Airport: AWOS (onsite weather station) easement and sitting.		Х	Х			BURKE COUNTY	\$90,000	General Fund State/Federal Grants

		Tin	nefra	me				
COMMUNITY FACILITIES AND SERVICES	2023-2024	2024-2025	2025-2026	2026-2027	2027-2028	Responsible Party	Cost Estimate	Funding Source
Airport: Land Acquisition for Approach.	X	Х				BURKE COUNTY	\$150,000	General Fund State/Federal Grants
Airport: Construction of Security Fencing, Phase I.	Х					BURKE COUNTY	\$24,000	General Fund State/Federal Grants
Airport: Install AWOS (onsite weather station).	х	Х				BURKE COUNTY	\$100,000	General Fund State/Federal Grants
Airport: Relocate Rotating Beacon will relocate after completion of AWOS.		Х	Х			BURKE COUNTY	\$80,000	General Fund State/Federal Grants
Airport: Conduct DBE Plan Update for FY24-26.	X	Х				BURKE COUNTY	\$12,000	General Fund State/Federal Grants
Airport: Design 2nd T-Hangar Unit and Paving.	X	Х				BURKE COUNTY	\$60,000	General Fund State/Federal Grants
Burke County Hospital Authority: Support capital improvement building projects.	Х	Х	Х	Х	X	BURKE COUNTY	\$220,000 Annually	SPLOST IV
Coroner: Construct morgue in new coroner's office building.			Х	Х	Х	BURKE COUNTY	\$300,000	General Fund



		Tin	nefra	me				
COMMUNITY FACILITIES	2023-2024	2024-2025	2025-2026	2026-2027	2027-2028	Responsible Party	Cost Estimate	Funding Source
Burke County Jail Expansion.		X	X	X		BURKE COUNTY	TBD	SPLOST
All Burke County Public Buildings: General Renovations.	X	X	X	X	X	BURKE COUNTY	\$300,000 ANNUALLY	SPLOST IV
Roads and Bridges: Resurface projects (10 miles per year of resurfacing roads).	X	Х	Х	Х	Х	BURKE COUNTY	\$1 MILLION	TSPLOST
Roads and Bridges: Paving projects (2 miles per year of dirt roads paved).	X	X	X	X	Х	BURKE COUNTY	\$5 MILLION	TSPLOST
Tax Assessor Office: Purchase one pick up trucks.		х	X	X		BURKE COUNTY	\$30,000	General Fund
Office Renovations: Move Tax Commission, Tax Assessor, and Planning Commission offices to Historic cotton warehouses owned.		Х	Х	Х		BURKE COUNTY	\$300,000	SPLOST
Prepare feasibility study for direct roadway connection between Waynesboro and the Plant Vogtle.		Х	Х	Х		BURKE COUNTY	TDB	General Fund SPLOST

		Tin	nefra	me				
COMMUNITY FACILITIES	2023-2024	2024-2025	2025-2026	2026-2027	2027-2028	Responsible Party	Cost Estimate	Funding Source
Create a community Splash Pad at the new Family Y.	X	X				BURKE COUNTY	\$125,000	General Funds, State and Federal Grants
Implement Curbside garbage collection.	X					BURKE COUNTY	TBD	General Funds
Complete Westside Truck Route.		X				BURKE COUNTY	TBD	General Funds, State and Federal Grants
Design & R/W acquistion for Vogtle Parkway			Х			BURKE COUNTY	TBD	SPLOST
Construct Hangars at the Airport.		х				BURKE COUNTY	TBD	General Funds, State and Federal Grants SPLOST
Construct new terminal at Airport.				х		BURKE COUNTY	TBD	General Funds, State and Federal Grants SPLOST
Create a plan to determine the feasibility for Electric Vehicle (EV) Charging Stations, including the project scope, site selection, infrastructure needs,procurement process, installation cost, operation cost,and maintenance cost.			Х	Х	Х	BURKE COUNTY CSRA RC DOT	TBD	State and Federal Grants



	Timeframe							
COMMUNITY FACILITIES	2023-2024	2024-2025	2025-2026	2026-2027	2027-2028	Responsible Party	Cost Estimate	Funding Source
Purchase and install necessary infrastructure for Electrical Vehicle Charging.			X	X	X	COUNTY CSRA RC DOT	TBD	State and Federal Grants
Participate in the update of the Burke County Hazard Mitigation Plan and incorporate the plan and specific actions and issues from it in future comprehensive plan or STWP updates.		X	X			COUNTY CSRA RC	\$20,000	GEMA, GRANTS, & GENERAL FUNDS
Battery Park at Ellison Bridge Park Improvements.			х	х		COUNTY	\$300,000	SPLOST State and Federal Grants
Citizen's Park Improvements (splash pad, concessions, parking, basketball courts, etc.).	X	х	X			COUNTY	\$1 MILLION	SPLOST State and Federal Grants
Citizen's Park Gymnasiums Renovations and/or Expansion.	х	х	х	х	Х	COUNTY	\$3 MILLION	SPLOST State and Federal Grants
Create a passive park on Hwy 24 (disc golf, walking trails, fishing dock, parking, restrooms, outdoor amphitheater, etc.).	х	х	x	x	х	COUNTY	\$2 MILLION	SPLOST State and Federal Grants



		Tin	nefra	me					
COMMUNITY FACILITIES	2023-2024	2024-2025	2025-2026	2026-2027	2027-2028	Responsible Party	Cost Estimate	Funding Source	
Gough Community Park Improvements.	Х	Х	Х	Х	Х	COUNTY	\$500,000	SPLOST State and Federal Grants	
		Tin	nefra	me					
NATURAL AND CULTURAL RESOURCES	2023-2024	2024-2025	2025-2026	2026-2027	2027-2028	Responsible Party	Cost Estimate	Funding Source	
Designate historic districts and sites (local or National Register designation) and provide financial incentives to restore/enhance.	X	X	X	X	X	BURKE COUNTY	\$30,000	General Funds, State and Federal Grants	
Conduct a county-wide historic resources survey.			Х	Х	X	BURKE COUNTY	\$30,000	General Funds, State and Federal Grants	
		Tin	nefra	me			Grant		
BROADBAND	2023-2024	2024-2025	2025-2026	2026-2027	2027-2028	Responsible Party	Cost Estimate	Funding Source	
Construct Broadband Fiber Ring.		Х				BURKE COUNTY	TBD	SPLOST General Funds	
Extend Broadband County-wide.				х		BURKE COUNTY	\$40,000,000	General Funds, State and Federal Grants SPLOST	



GIRARD: COMMUNITY WORK PROGRAM

		Tim	nefra	me				
ECONOMIC DEVELOPMENT	2023-2024	2024-2025	2025-2026	2026-2027	2027-2028	Responsible Party	Cost Estimate	Funding Source
Burke County will repair Brigham Landing Road.		X	X	X		BURKE COUNTY CITY	TBD	LMIG General Funds
	Timeframe							
NATURAL AND CULTURAL RESOURCES	2023-2024	2024-2025	2025-2026	2026-2027	2027-2028	Responsible Party	Cost Estimate	Funding Source
New seasonal banners will be purchased for Girard streetlights.		X				CITY	\$1,000	General Funds
	Timeframe							
COMMUNITY FACILITIES AND SERVICES	2023-2024	2024-2025	2025-2026	2026-2027	2027-2028	Responsible Party	Cost Estimate	Funding Source
Upgrade and maintenance to the interior and exterior of the historic Community Building. Example activities include paint, adding blinds For windows throughout the building, repair and replace historic flooring where needed and purchase new tables and chairs as support for public use events.	Х	X	х	х	х	CITY	\$50,000	General Funds, State and Federal Grants SPLOST
Participate in the update of the Burke County Hazard Mitigation Plan and incorporate the plan and specific actions and issues from it in future comprehensive plan or STWP updates.		X	X			CITY BURKE COUNTY CSRA RC	\$20,000	GEMA, GRANTS, & GENERAL FUNDS



GIRARD: COMMUNITY WORK PROGRAM

		Tim	nefra	me				
COMMUNITY FACILITIES AND SERVICES	2023-2024	2024-2025	2025-2026	2026-2027	2027-2028	Responsible Party	Cost Estimate	Funding Source
Create a plan to determine the feasibility for Electric Vehicle (EV) Charging Stations, including the project scope, site selection, infrastructure needs,procurement process, installation cost, operation cost,and maintenance cost.			Х	Х	Х	CITY CSRA RC DOT	TBD	State and Federal Grants
Purchase and install necessary infrastructure for Electrical Vehicle Charging.			Х	х	X	CITY CSRA RC DOT	TBD	State and Federal Grants
Participate in the update of the Burke County Hazard Mitigation Plan and incorporate the plan and specific actions and issues from it in future comprehensive plan or STWP updates.		X	X			CITY COUNTY CSRA RC	\$20,000	GEMA, GRANTS, & GENERAL FUNDS
BROADBAND	2023-2024	2024-2025	2025-2026	2026-2027 a	2027-2028	Responsible Party	Cost Estimate	Funding Source
Designate a representative for a county-wide broadband committee aimed at improving quality and access across all jurisdictions.		Х	Х			CITY CSRA RC	Staff Time	General Funds, DCA
Evaluate city buildings and other public spaces to determine which may be improved to become a Broadband Ready site under the ACE ACT.		Х	Х			CITY CSRA RC	Staff Time	General Funds, DCA
Adopt a resolution stating that Girard desires to be fully served by broadband capability through the broadband deployment initiative.		Х	Х			CITY CSRA RC	Staff Time	General Funds, DCA



		Tin	nefra	me				
ECONOMIC DEVELOPMENT	2023-2024	2024-2025	2025-2026	2026-2027	2027-2028	Responsible Party	Cost Estimate	Funding Source
Apply for a CDBG grant to construct new water lines throughout entire City for promotion of business, tourism, and residents.		х		х		CITY	\$1 Million	State and Federal Grants
		Tin	nefra	me		CITY \$1 Million State Responsible Party \$1 Million State CITY \$1 Million State CITY \$1 Million State CITY \$1 Million State CITY \$1 Million State		
HOUSING	2023-2024	2024-2025	2025-2026	2026-2027	2027-2028	The state of the s		Funding Source
City will purchase dilapidated vacant housing for clearance.		Х		х		CITY	\$1 Million	State and Federal Grants
		Tin	nefra	me				
COMMUNITY FACILITIES	2023-2024	2024-2025	2025-2026	2026-2027	2027-2028			Funding Source
Make storm water repairs to Cheatham Street and MLK Jr. Street.		Х		х		CITY	\$1 Million	State and Federal Grants
City Hall: Renovations to include painting and office area improvements, and possible expansion.		Х	Х	Х		CITY	\$100,000	SPLOST



		Tin	nefra	ıme				
COMMUNITY FACILITIES	2023-2024	2024-2025	2025-2026	2026-2027	2027-2028	Responsible Party	Cost Estimate	Funding Source
Charles Walker Multi-Purpose Building: Renovations to include kitchen and restrooms improvements, and paving the parking lot.		Х		Х		\$1 Million	State and Federal Grants	SPLOST
Develop a long-range sewer service master plan for Keysville and evaluate engineering of existing water and sewer system. Seek funds for any improvements needed.			х	Х	Х	CITY	TBD	USDA Rural Water
Purchase overgrown land lots for citywide clean up.	x		x		Х	CITY	Up to \$20,000	SPLOST
Participate in the update of the Burke County Hazard Mitigation Plan and incorporate the plan and specific actions and issues from it in future comprehensive plan or STWP updates		Х	Х			CITY COUNTY CSRA RC	\$20,000	GEMA, GRANTS, & GENERAL FUNDS
Create a plan to determine the feasibility for Electric Vehicle(EV) Charging Stations, including the project scope, site selection, infrastructure needs, procurement process, installation cost.		х				CITY CSRA RC DOT	TBD	State and Federal Grants
Purchase and install necessary infrastructure for Electrical Vehicle Charging.			Х	Х	Х	CITY CSRA RC DOT	TBD	State and Federal Grants



		Tin	nefra	me				
NATURAL & CULTURAL RESOURCES	2023-2024	2024-2025	2025-2026	2026-2027	2027-2028	Responsible Party	Cost Estimate	Funding Source
Keysville Recreation Park: Renovate the Pavilion.		Х				CITY	All Park Projects not to exceed \$75,500	SPLOST State and Federal Grants
Keysville Recreation Park: Construct Walking Trail.			Х			CITY	All Park Projects not to exceed \$75,500	SPLOST State and Federal Grants
Keysville Recreation Park: Install lockable fencing surrounding Park.	Х					CITY	All Park Projects not to exceed \$75,500	SPLOST State and Federal Grants
Keysville Recreation Park: Purchase benches and playground equipment.						CITY	All Park Projects not to exceed \$75,500	SPLOST State and Federal Grants
		Tin	nefra	me				
BROADBAND	2023-2024	2024-2025	2025-2026	2026-2027	2027-2028	Responsible Party	Cost Estimate	Funding Source
Designate a representative for a county-wide broadband committee aimed at improving quality and access across all jurisdictions.	х	Х				CITY CSRA RC	Staff Time	General Fund DCA



			nefr	me				
BROADBAND	2023-2024	2024-2025	2025-2026	2026-2027	2027-2028	Responsible Party	Cost Estimate	Funding Source
Evaluate city buildings and other public spaces to determine which may be improved to become a Broadband Ready site under the ACE ACT.	Х	х	х			CITY CSRA RC	Staff Time	General Fund, DCA
Adopt a resolution stating that Keysville desires to be fully served by broadband capability through the broadband deployment initiative.	Х					CITY CSRA RC	Staff Time	General Fund, DCA



MIDVILLE: COMMUNITY WORK PROGRAM

		Tin	nefra	me			Party Estimate CITY Staff Time				
ECONOMIC DEVELOPMENT	2023-2024	2024-2025	2025-2026	2026-2027	2027-2028	Responsible Party		Funding Source			
Examine the need for brownfield assessment of properties within the city.	Х		X			CITY CSRA RC	Staff Time	General Fund			
Renovate Old School House for future use/assisted living or office suite.					X	CITY	\$300,000	OneGeorgia General Fund Grants			
Renovate buildings downtown and add air conditioning.					Х	CITY	\$2 Million	State and Federal Grants			
Beautify city streets and sidewalks.			X		X	CITY	\$1 Million	State and Federal Grants			
		Tin	nefra	me							
HOUSING	2023-2024	2024-2025	2025-2026	2026-2027	2027-2028	Responsible Party	Cost Estimate	Funding Source			
Assess condition of residential housing in City.			х			CITY	Staff Time	General Fund			



MIDVILLE COUNTY: COMMUNITY WORK PROGRAM

		Tin	nefra	me				
COMMUNITY FACILITIES AND SERVICES	2023-2024	2024-2025	2025-2026	2026-2027	2027-2028	Responsible Party	Cost Estimate	Funding Source
Purchase 10-15 new residential water meters per year to replace worn out existing one per water conservation plan for compliance until all 262 meters are replace.	Х	Х	х	Х	Х	CITY	\$5,000 Annually	General Fund
Renovate the Community House, including new roof, windows, floor, paint, ect					Х	CITY	\$1 Million	SPLOST General Fund
Participate in the update of the Burke County Hazard Mitigation Plan and incorporate the plan and specific actions and issues from it in future comprehensive plan or STWP updates.		Х	х			CITY COUNTY CSRA RC	\$20,000	GEMA, Grants, General Fund
Create a plan to determine the feasibility for Electric Vehicle(EV) Charging Stations, including the project scope, site selection, infrastructure needs, procurement process, installation cost.		Х				CITY CSRA RC DOT	TBD	State and Federal Grants
Purchase and install necessary infrastructure for Electrical Vehicle Charging.			Х	Х	Х	CITY CSRA RC DOT	TBD	State and Federal Grants
		Tin	nefra	me				
NATURAL AND CULTURAL RESOURCES	2023-2024	2024-2025	2025-2026	2026-2027	2027-2028	Responsible Party	Cost Estimate	Funding Source
Construct a multipurpose trail around ball fields.		Х		Х		CITY	\$100,000	State and Federal Grants



MIDVILLE: COMMUNITY WORK PROGRAM

		Tin	nefra	me				
BROADBAND	2023-2024	2024-2025	2025-2026	2026-2027	2027-2028	Responsible Party	Cost Estimate	Funding Source
Designate a representative for a county-wide broadband committee aimed at improving quality and access across all jurisdictions.	X	Х	Х	Х	X	CITY CSRA RC	Staff Time	General Funds, DCA
Evaluate city buildings and other public spaces to determine which may be improved to become a Broadband Ready site under the ACE ACT.	X	X	X			CITY CSRA RC	Staff Time	General Funds, DCA
Adopt a resolution stating that Midville desires to be fully served by broadband capability through the broadband deployment initiative.	Х					CITY CSRA RC	Saff Time	General Funds, DCA

SARDIS: COMMUNITY WORK PROGRAM

		Tin	nefra	me				
ECONOMIC DEVELOPMENT	2023-2024	2024-2025	2025-2026	2026-2027	2027-2028	Responsible Party	Cost Estimate	Funding Source
Downtown Sardis: Enhance downtown buildings with new awnings and paint facades.			Х			CITY	\$75,000	SPLOST
		Tin	nefra	me				
COMMUNITY FACILITIES	2023-2024	2024-2025	2025-2026	2026-2027	2027-2028	Responsible Party	Cost Estimate	Funding Source
Participate in the update of the Burke County Hazard Mitigation Plan and incorporate the plan and specific actions and issues from it in future comprehensive plan or STWP updates.		X	Х			CITY COUNTY CSRA RC	\$20,000	GEMA
Continue to improve existing sidewalks and construct new sidewalks from surrounding neighborhoods to Downtown Area.					Х	CITY	\$100,000	SPLOST
Sewer system improvements: Make modifications to existing wastewater pollution plant.		Х				CITY	\$75,000	SPLOST
Purchase building for City Hall Offices and Police Department. Renovate existing City Hall building.		х				CITY	\$300,000	American Rescue & SPLOST



SARDIS: COMMUNITY WORK PROGRAM

		Tin	nefra	me				
COMMUNITY FACILITIES	2023-2024	2024-2025	2025-2026	2026-2027	2027-2028	Responsible Party	Cost Estimate	Funding Source
Apply for infrastructure grants for improvements to water, sewer, drainage, and street improvements.	X					City CSRA RC	\$1,000,000	GEFA, SPLOST CDBG
Create a plan to determine the feasibility for Electric Vehicle (EV) Charging Stations, including the project scope, site selection, infrastructure needs, procurement process, installation cost.		Х				CITY CSRA RC DOT	TBD	State and Federal Grants
Purchase and install necessary infrastructure for Electrical Vehicle Charging.			х	Х	Х	CITY CSRA RC DOT	TBD	State and Federal Grants
Renovate the Girard Avenue Park and Annie Fluellen Park Improvements.	Х	X	х	X		CITY CSRA RC	\$1.3 MILLION	OPB-SFRF SPLOST
Apply for funds to renovate the Sardis Depot.	Х					CITY CSRA RC	\$1 MILLION	SCRC SEID General Fund
GIS Mapping for City Infrastructure (water meters, fire hydrants, roads, water lines, sewer lines, etc.)	Х	Х	Х	X	Х	CITY	\$25,000 Annually	General Fund



SARDIS: COMMUNITY WORK PROGRAM

		Tin	nefra	me				
BROADBAND	2023-2024	2024-2025	2025-2026	2026-2027	2027-2028	Responsible Party	Cost Estimate	Funding Source
Designate a representative for a county-wide broadband committee aimed at improving quality and access across all jurisdictions.		X				County City	Staff Time	General Fund
Evaluate city buildings and other public spaces to determine which may be improved to Become a Broadband Ready site under the ACE Act.		Х				County City	Staff Time	General Fund
Adopt a resolution stating that Sardis desires to be fully served by broadband capability through the broadband deployment initiative.		X				County City	Staff Time	General Fund



VIDETTE: COMMUNITY WORK PROGRAM

		Tim	nefra	me				
ECONOMIC DEVELOPMENT	2023-2024	2024-2025	2025-2026	2026-2027	2027-2028	Responsible Party	Cost Estimate	Funding Source
Prepare nomination for historic homes to the National Register of Historic Places.		X	х			CITY	Staff Time	General Fund
		Tin	nefra	me				
COMMUNITY FACILITIES	2023-2024	2024-2025	2025-2026	2026-2027	2027-2028	Responsible Party	Cost Estimate	Funding Source
Drill a new backup well.	Х	Х	Х			CITY	\$50,000	SPLOST
Participate in the update of the Burke County Hazard Mitigation Plan and incorporate the plan and specific actions and issues from it in future comprehensive plan or STWP updates.		X	Х			CITY COUNTY CSRA RC	\$20,000	GEMA General Fund
Add one piece of playground equipment annually for five years.				Х		CITY	TBD	General Fund
Install new water lines throughout the city to replace galvanized lines.		Х		Х		CITY	TBD	SPLOST
Repair roadways.	Х		X		х	CITY	\$6,500	GDOT LMIG

VIDETTE: COMMUNITY WORK PROGRAM

		Tin	nefra	me				
COMMUNITY FACILITIES AND SERVICES	2023-2024	2024-2025	2025-2026	2026-2027	2027-2028	Responsible Party	Cost Estimate	Funding Source
Repair Water System.	X		Х		X	CITY	\$4,300	Water Revenues
Create a plan to determine the feasibility for Electric Vehicle(EV) Charging Stations, including the project scope, site selection, infrastructure needs, procurement process, installation cost.		Х				CITY CSRA RC DOT	TBD	State and Federal Grants
Purchase and install necessary infrastructure for Electrical Vehicle Charging.			х	X	X	CITY CSRA RC DOT	TBD	State and Federal Grants
		Tin	nefra	me				
BROADBAND	2023-2024	2024-2025	2025-2026	2026-2027	2027-2028	Responsible Party	Cost Estimate	Funding Source
Designate a representative for a county-wide broadband committee aimed at improving quality and access across all jurisdictions.	Х	Х				CITY CSRA RC	Staff Time	General Funds
Evaluate city buildings and other public spaces to determine which may be improved to Become a Broadband Ready site under the ACE Act.		Х	х			CITY CSRA RC	Staff Time	General Funds
Adopt a resolution stating that Vidette desires to be fully served by broadband capability through the broadband deployment initiative.	Х					CITY CSRA RC	Staff Time	General Funds



		Tin	nefra	me				
ECONOMIC DEVELOPMENT	2023-2024	2024-2025	2025-2026	2026-2027	2027-2028	Responsible Party	Cost Estimate	Funding Source
Develop and implement a façade grant program to encourage revitalization of downtown storefronts (\$15,000 per year offered).	X	x	X	х	Х	CITY	\$15,000 Annually	General Fund Grant
Expand Raymond Industrial Park, including coordination with Burke County regarding infrastructure needs and Install utilities.	Х	Х	Х	х	Х	Development Authority, CITY COUNTY CSRA RC	\$5 million	Development Authority, General Funds, State and Federal Grants and Loans
Develop a retail development plan for downtown Waynesboro as part of the cities undergoing revitalization.	X	X				CITY CHAMBER	\$4,000	Local Funds, Various State and Federal Grants
Apply for GDOT Gateway grant to beautify the downtown streetscape on Liberty Street or 6th Street at the entrance ways to the city.		X				CITY	TBD	GDOT
Create a plan to revitalize and eliminate blight, identifying those private and public incentives to rehabilitate existing homes and the construction of new single and multifamily housing in Waynesboro as a part of the implementation component.	Х	Х				CITY CSRA RC	\$50,000	Local funds, State and Federal Grant funding
Water, Sewer, Natural Gas Extension to the Raymond Tract.					X	CITY COUNTY DA	\$1,400,000	Splost, General Funds, Various State and Federal Grants



		Tin	nefra	me				
HOUSING	2023-2024	2024-2025	2025-2026	2026-2027	2027-2028	Responsible Party	Cost Estimate	Funding Source
Create a package of incentives to offer developers for housing development in unannexed areas to encourage annexation.		х	Х			CITY	\$50,000	General Fund Gas Fund
Demolish 10 houses from the dilapidated list one each year.		Х	х	Х	X	CITY	\$50,000	General Fund CDBG
Apply for new and utilize existing CDBG and CHIP funds to rehabilitate owner-occupied sub-standard housing throughout the city. Prioritize Corker Row and Reynolds St.	Х	х	Х	х	Х	CITY	\$1.25 Million \$600,000	CDBG CHIP
Develop a new plan and process for disposal of demolition debris from dilapidated structures.		х				CITY	\$500	General Fund
Perform a full update to the Housing Action Plan.		Х	х	Х		CITY	\$20,000	General Fund
Participate and re-certify designations as a member of the Georgia initiative for Community Housing (GICH).	Х	х	х	х	Х	CITY	\$5,000	General Fund
Work with private developers to provide affordable housing for the elderly by making tax credit housing for seniors a goal of the Housing Action Plan and URP.	Х					CITY	\$1,000	General Fund



		Tim	nefra	me				
HOUSING	2023-2024	2024-2025	2025-2026	2026-2027	2027-2028	Responsible Party	Cost Estimate	Funding Source
Develop and promote an Infill Housing Incentives Program to encourage new home construction on existing vacant lots or to replace dilapidated structures.		Х				CITY	\$10,000	General Fund
Create a plan to revitalize and eliminate slum and blight, identifying those private and public incentives to rehabilitate existing homes and the construction of new single and multifamily housing options as part of the implementation component.		Х	х	Х		CITY	Staff Time	General Fund
Create a new Urban Redevelopment Plan and Strategic Plan.		Х	Х	Х		CITY CSRA RC	\$50,000	General Fund Grant
Adopt design standards with the Waynesboro Housing Authority to demolish and rebuild new all housing units in Waynesboro		х				CITY	Staff Time	General Fund
COMMUNITY FACILITIES	2023-2024	2024-2025	efra 9702-5005	2026-2027 a	2027-2028	Responsible Party	Cost Estimate	Funding Source
Develop a citywide bike/pedestrian/greenways master plan including study of potential rails-to-trails.		х	х	х		CITY	TBD	General Fund Grants
Install sidewalks from W. 13th Street to Walmart property.			Х			CITY	\$75,000	SPLOST

		Tin	nefra	me				
COMMUNITY FACILITIES	2023-2024	2024-2025	2025-2026	2026-2027	2027-2028	Responsible Party	Cost Estimate	Funding Source
Develop a Sidewalk Improvement Plan to prioritize and drive annual decisions for executing projects.	Х	Х				CITY	\$5,000	General Fund
Invest in equipment and infrastructure to reduce flooding and improve drainage in areas of need in Waynesboro.			X			CITY	\$100,000	SPLOST General Fund Grant
Apply for CDBG grants and use various funding sources to update and expand water, sewer, curb, gutter and sidewalks in CDBG target areas.	Х	х	X	X	X	CITY	\$1,000,000	CDBG
Add playground equipment and mulch for protection to city parks.	Х	Х	Х	Х	Х	CITY	TBD	General Fund Grants
Pave & Stripe Liberty and 6th Street.		Х				CITY	TDB	LMIG
Participate in a feasibility study of the consolidation of county water systems into a potential Burke County Water Authority, including analysis of service provision and cost.	Х	Х				CITY COUNTY	\$8,000	General Fund
Develop a citywide parks and greenspace master plan that focuses on opportunities for neighborhood parks, greenspace, recreation areas with some programming		Х				CITY	\$20,000	SPLOST General Fund



		Tin	nefra	me				
COMMUNITY FACILITIES	2023-2024	2024-2025	2025-2026	2026-2027	2027-2028	Responsible Party	Cost Estimate	Funding Source
Prepare a Streetscape Master Plan to guide enhancements in downtown Waynesboro and along corridors.		Х				CITY	\$20,000	SPLOST General Fund
Create a community Splash Pad at the new Family Y.	X	Х				CITY	\$100,000	General Fund
Pave and Stripe Parking Lot Behind City Hall.		X				CITY	TBD	General Fund
Replace and purchase necessary public safety, law enforcement, and EMS equipment and vehicles.	Х	Х	х	Х	Х	CITY	\$150,000 Annually	General Fund State & Federal Grants
Add new entrance signs coming into the city on south side of Highway 25.		X	Х			CITY	\$55,000	General Fund GDOT Grant
Buy a building and create public restrooms downtown.	X	X	Х	X	X	CITY	\$500,000	General Fund
Evaluate the need to install a second natural gas main from tap station into the system		Х	х			CITY	\$500,000	Gas Fund

		Tim	nefra	me				
COMMUNITY FACILITIES	2023-2024	2024-2025	2025-2026	2026-2027	2027-2028	Responsible Party	Cost Estimate	Funding Source
Evaluate the conditions of older water mains and develop a replacement plan to prioritize replacement activity.	Х	X				CITY	\$40,000	Water/Sewer Fund SPLOST
Participate in the update of the Burke County Hazard Mitigation Plan and incorporate the plan and specific actions and issues from it in future comprehensive plan or STWP updates.		X	X			CITY COUNTY CSRA RC	\$20,000	GEMA General Funds DCA
Evaluate and make necessary upgrades at the Water Pollution Control Plan and develop an implementation plan to prioritize improvements.		х	х			CITY	\$7,000	Water/Sewer Fund
Replace air lines from the blowers to clarifier basins at the WPCP.	Х	х				CITY	\$35,000	SPLOST Grant
Replace Primary clarifier components and equipment at the WPCP.	Х	Х				CITY	\$400,000	SPLOST Grant
Install a new well, to increase water availability for residents and industries.		Х				CITY	\$5,000,000	SPLOST Grant
Replace and make upgrades to existing filtration facility.		х				CITY	\$2,000,000	Water/Sewer Fund SPLOST



	Timeframe							
COMMUNITY FACILITIES	2023-2024	2024-2025	2025-2026	2026-2027	2027-2028	Responsible Party	Cost Estimate	Funding Source
Upgrade all components and equipment at the Fire Booster Pump Station.		X				CITY	\$50,000	SPLOST
Create a plan to determine the feasibility for Electric Vehicle (EV) Charging Stations, including the project scope, site selection, infrastructure needs, procurement process, installation cost, operation cost, and maintenance cost.				х	Х	CITY CSRA RC DOT	TBD	State and Federal Grants
Purchase and install necessary infrastructure for Electrical Vehicle Charging Stations.				х	Х	CITY CSRA RC DOT	TBD	State and Federal Grants
Continue to utilize LMIG & TIA funds to resurface several streets each year to maintain quality roads.	Х	Х	х	х	Х	CITY	\$1.25 MILLION	TSPLOST SPLOST GDOT/LMIG
Evaluate the conditions of older sewer mains and develop a replacement plan to prioritize replacement activity. Plan should include an Inflow and Infiltration Study.		Х	х	Х		CITY	\$30,000	SPLOST Water/Sewer Fund
Construct Birddog Recreation Facilities Complex.	Х	Х	х	х		CITY CSRA RC	\$2.7 MILLION	OPB-SFRF SPLOST
Rehabilitate Wastewater Treatment Plant.	Х	Х	x	х		CITY CSRA RC	\$6.3 MILLION	OPB-SFRF GEFA ARPA

		Timeframe						
COMMUNITY FACILITIES	2023-2024	2024-2025	2025-2026	2026-2027	2027-2028	Responsible Party	Cost Estimate	Funding Source
Add an expansion to the new natural gas regulator station.			Х	Х	Х	CITY	\$2 MILLION	General Fund Gas Fund
		Tin	nefra	me				
NATURAL & CULTURAL RESOURCES	2023-2024	2024-2025	2025-2026	2026-2027	2027-2028	Responsible Party	Cost Estimate	Funding Source
Restore Old Jail building – Calaboose.			Х	х		CITY	TBD	General Fund
Explore the feasibility and prepare a master plan for a new park/civic space; work primarily at existing parks and upgrade opportunities, areas underserved.		х	х			CITY	\$1,000	General Fund
Redevelop downtown streetscape to include corner bumpouts at intersections, new sidewalks, crosswalks, areas for trees, shrubs, and annuals, upgraded parking layout, benches and trash receptacles. Streets will include Liberty, 6th, 7th, 8th, Myrick, and Shadrack.			X	X		CITY	Staff Time	General Fund
Assist in the creation of a Boys & Girls Club.		Х	Х			CITY	Staff Time	General Fund
Work with Waynesboro Betterment Council, DNR, Army Corp of Engineers to improve drainage and flooding problems in creek from McIntosh Drive to Jones Lake.	х	х				CITY	\$10,000	SPLOST



	Timeframe			Timeframe				
NATURAL & CULTURAL RESOURCES	2023-2024	2024-2025	2025-2026	2026-2027	2027-2028	Responsible Party	Cost Estimate	Funding Source
Develop cost estimate to dredge Jones Lake and re-dig channels.	X	X				CITY	\$10,000	General Fund
Prepare a master for a new park/civic space and existing parks.	Х	Х	Х			CITY	\$5,000	General Fund
Develop a plan for best management practices and site design standards for stormwater management.		X	X			CITY	\$10,000	General Fund
Develop Promote and Expand Cultural Events, Festivals, Public Art (Examples would be 2nd Saturday Downtown Events and new public art murals and Sculptures.	Х	Х	х	х	Х	CITY	TBD	General Fund
Design and construct a trail for recreation projects at Jones Lake.				х	Х	CITY	TBD	General Fund
Create a museum location in collaboration with Burke County.		Х				CITY COUNTY	TBD	General Fund
Engage youth in civics and government through youth council curriculum.	Х	Х	х	х	х	CITY	\$35,000	General Fund

		Tin	nefra	ame				
BROADBAND	2023-2024	2024-2025	2025-2026	2026-2027	2027-2028	Responsible Party	Cost Estimate	Funding Source
Designate a representative for a county-wide broadband	X	х				CITY COUNTY CSRA RC	Staff Time	General Fund
Evaluate city buildings and other public spaces to determine which may be improved to become a Broadband Ready site under the ACE Act.	Х	Х				CITY COUNTY CSRA RC	Staff Time	General Fund
Adopt a resolution stating that Waynesboro desires to be fully served by broadband capability through the broadband deployment initiative.	X	х				CITY COUNTY CSRA RC	Staff Time	General Fund







APPENDIX




BURKE COUNTY'S FIVE-DAY FORECAST











Waynesboro and Sardis awarded grant funding

SHELLIE SMITLEY thetruecitizen.shellie@gmail.com

Governor Brian Kemp announced preliminary grant awards Thursday, May 18, totaling more than \$225 million for 142 qualified projects that

improve neighborhood assets like parks, recreation facilities, sidewalks and healthy food access in communities across the state disproportionately impacted by the COVID-19 pandemic.

"With our partners on both

the local and state levels, we've prioritized helping Georgia's communities further recover from the pandemic with a bottom-up approach," said Kemp in a press release. "Today, we're investing these funds to see that those most heavily impacted have even more resources at their disposal, and I want to thank our partners for helping us make that possible."

Waynesboro-\$2,200,000 Waynesboro

was also awarded

SEE GRANTS,

WHAT'S NEXT?

{your guide to events in burke county}

Monday, May 29

A Memorial Day's Ceremony will take place at 11 a.m. at the American Legion Post 120, South Liberty St. Waynesboro.

Burke Countians to see state refunds

SHELLIE SMITLEY

thetruecitizen.shellie@gmail.com

Governor Brian Kemp and the Georgia Department of Revenue (DOR) announced earlier this month that the first round of surplus tax refund checks have been issued to Georgia filers.

These refunds are a result of House Bill 162, passed by the General Assembly and signed into law by Kemp earlier this year. This legislation allows for an additional refund of income taxes from 2021, due to the state's revenue surplus, a press release states.

"Georgia is once again in a position to issue surplus tax refunds thanks to years of responsible, conservative budgeting and because we chose to protect both lives and livelihoods during the pandemic," said Governor Brian Kemp. "While failed policies coming

out of Washington, D.C. are pushing us closer to a recession and forcing hardworking Georgians to endure sky-high inflation, we on the state level are doing what we can to return money back where it belongs in taxpayers' hands."

Just as with last year's House Bill 1302, filers must have paid and filed taxes for the prior two tax years to be eligible for the refund. Single filers and married individuals who file separately could receive a maximum refund of \$250. Head of household filers could receive a maximum refund of \$375. Married individuals who file joint returns could receive a maximum refund of \$500. The refund amount will be based on an individual's tax liability for Tax Year 2021. Additionally, taxpayers claimed as a dependent who had a 2021 tax liability will be eligible for the refund.

Due to the number of taxpayers eligible for this refund, it will take roughly the same amount of time as last year for all eligible refunds to be processed by DOR. The Department anticipates all refunds for those who filed by the April 18 deadline to be issued within the next 8 weeks. HB 162 refunds will not be issued until 2022 tax returns have been processed. Individuals who received a filing extension will not receive their refunds until their returns have been filed.

Governor Brian Kemp also signed Senate Bill 92 this month, establishing the Prosecuting Attorneys Qualifications Commission (PAQC). The PAQC serves as an oversight mechanism for district attorneys and solicitor generals across the state. It is designed to ensure they fulfill their constitutional and statutory duties.

"My No. 1 priority is pub-

lic safety across our state," said Kemp in a May 5 press release. "As hardworking law enforcement officers routinely put their lives on the line to investigate, confront, and arrest criminal offenders, I won't stand idly by as they're met with resistance from rogue or incompetent prosecutors who refuse to uphold the law. The creation of the PACQ will help hold prosecutors driven by out-of-touch politics than commitment to their responsibilities accountable and make our communities safer."

SB 92 establishes the eightmember commission. PAQC has the authority to investigate alleged misconduct by district attorneys and solicitors-general and discipline, remove, or cause the involuntary retirement of those who meet the conditions for removal.

"My concern is the legality of the bid process and the State coming in here and having issues with us without bidding," Commissioner Tommy Nix

The panel voted 4-1 to deny the BCSO's "emergency" re-

LIBRARY CALENDAR OF EVENTS

May 26

Board Game Day with popcorn in the auditorium

May 30

Nintendo Switch Gaming with popcorn and drinks

Introducing ... Dr. Terrence C. Jenkins

Medical Graduate from Ross University School of Medicine Commencement was on May 19, 2023, at Watsco Center Gables FL with lots of friends and family there to celebrate with him, with a dinner party Cruise in Miami FL.

Terrance graduated with honors and was conferred the degree Doctor of Medicine He will begin his

Residency training in Psychiatry at Morehouse School Medicine in Atlanta Ga. Terrance is the son of Melody J. Jenkins and late Durham Jenkins and John H.



1) Apple offering since 1998

2) "Quo Vadis" role

4) "Potted physician"

3) Hard to rattle

5) Act the rooster

6) Brunch servings

7) "Frozen" prince

8) Part of SWAK

11) 108-card game

regular

21) Like a rock?

26) Caviar choice

27) Gobs

9) "Not to mention ...

10) Smith, "the punk poet laureate"

13) Rogue computer of sci-fi

22) ACLU concerns (Abbr.)

12) Show on which Sen. Franken was a

25) "Drowned Alive" illusionist David

28) "Who's on First?" straight man

to provide additional information on your spending if

BOC

needed," the letters state. "We do not want to face the problem of being in the last few months of the fiscal year and you

running out of funds." asking the panel to approve the purchase of a new vehicle. The BOC responded by way of special called meeting Monday to discuss buying a 2023 Dodge Durango

for approximately \$36,800. Chief Lee Webster explained the Durango was needed "immediately" to replace a 2017 Expedition that was totaled during a recent accident. However, Chairwoman Terri Lodge Kelly asked Webster to explain why the BCSO couldn't utilize

some of the vehicles noticeably parked in front of the department. Webster stated that all the vehicles were serving vari-

"I am not going to point fingers or point to people or call names, but it's However, just 10 just hard to believe that we don't have a days after the second couple vehicles that we can shift around letter, the BCSO was to make do until we get to the next money by getting the budget to try and save some money. ,, vehicle for a good

- Commissioner Evans Martin

ous purposes.

Calmly, Commissioner Evans Martin pointed out that the discussion continuously turns to the BCSO's over-budget issues and the board keeps urging the department to look for ways to save money. "We have to try and work together," he stated. "I am not going to or call names, but it's just hard to believe that we don't have a couple vehicles that we can shift around to make

point fingers or point to people

due until we get to the next budget to try and save some money." Webster assured the panel that the BCSO

was saving the county price. "We feel like this is

an opportunity to save money and replace a vehicle," he said.

Commissioner Art Lively expressed his concerns that the proper bidding process should have taken place. Although, the BCSO put bids out for a pursuit-capable vehicle last October, the 2023 Dodge Durango doesn't meet the same specifications.

Continued from front

added.

quest and to accept bids for a new vehicle. Commissioner Lucious Abrams opposed the denial.

CROSSWORD DOWN

44) "__ y Plata" (Montana

45) "Game of Thrones" airer

47) Makeup of some ceilings

55) 1983 No. 1 hit for Lionel

65) Grace in "Will & Grace"

48) Foot-long items?

50) "That is to say ..."

51) Ill-tempered

53) Perched on

Richie

62) "Pardon me"

46) Big drop in the market, say

┌ ACROSS

NO. 1181

1) Ancient Andean

5) Inverted "e" phonetic symbol

10) Word on a door

14) Mess hall offering

15) Hiker's path

16) "Frozen" princess 17) Comicdom's "__ and Janis"

18) Doesn't own

19) Car payment?

20) Doesn't have enough

23) Pull a lever, maybe

24) 1970 Sidney Poitier title

role

31) Makes, as a shot

35) Filmmaker Spike

GOING ON AT LENGTH

36) "Peter Pan" author 38) Bit of business attire

39) Menu words 40) Radio or television, e.g.

66) Teen hero 28) Speed up, in music (Abbr.) 67) Swing a sickle

68) No longer cool 69) Staff member?

70) Banks of reality TV

72) :-), in an email

71) Compete in roller derby

29) Sissy Spacek title role 30) Sings softly 32) "No worries' By Elizabeth C. Gorski

33) Tiny criticism

34) Dole's 1996 running mate 37) Canyon comeback 41) "Scandal" network 42) "Silas Marner" author

43) Pierogi, for example 48) Word div.

49) Most like Solomon 52) Buccaneers' home 54) Ruth's number

56) Pool exercises 57) Neighbor of Minn. 58) "Casablanca" heroine

59) Evidence of decomposition 60) Words of denial 61) Hidden valley

62) Frick collection 63) "Listen up!" 64) Musical gift

ANSWERS ON 6

PUBLIC HEARING NOTICE BURKE COUNTY AND THE CITIES OF GIRARD, KEYSVILLE, MIDVILLE, SARDIS, VIDETTE, AND WAYESBORO **UPDATE OF JOINT COMPREHENSIVE PLAN**

Burke County and the jurisdictions of the Town of Girard, City of Keysville, City of Sardis, City of Midville, City of Vidette, and City of Waynesboro are beginning a fiveyear update of their Joint Comprehensive Plan that was previously adopted in 2018. The plan update will be prepared according to the 2018 Minimum Planning Standards set by the Georgia Department of Community Affairs and the Georgia Planning Act of 1989. This initial public hearing is being held to explain the process for the plan preparation and the opportunities for public participation in the development of the updated plan. The affected governments intend to appoint citizens to participate as part of a Stakeholder Committee to work with planners for the plan preparation. In addition, broad citizen participation at every meeting related to the plan preparation is desirable and recommended.

The plan document, estimated for completion in draft in August, will ultimately be submitted for review to the Central Savannah River Area Regional Commission and the Georgia Department of Community Affairs. Plan approval by October 31st, 2023 is required to maintain Qualified Local Government (QLG) status for each government, per the Georgia Planning Act of 1989, allowing continued eligibility for State loans, grants, or permits for another five years.

The public hearing will be held in the Old Courthouse at 602 Liberty Street in Waynesboro, Georgia 30830, on Tuesday, June 13, 2023 beginning at 5:30 PM



CENTRAL SAVANNAH RIVER AREA REGIONAL COMMISSION



3626 Walton Way Extension, Suite 1 Augusta, GA 30909 (706) 210-2000 · fax (706) 210-2006 www.csrarc.ga.gov



PUBLIC HEARING

BURKE COUNTY AND THE MUNICIPALITIES OF WAYNESBORO, GIRARD, KEYSVILLE, MIDVILLE, SARDIS, AND VIDETTE'S UPDATE OF JOINT COMPREHENSIVE PLAN

5:30 PM

Tuesday, June 13, 2023 Old Courthouse, 602 Liberty Street, Waynesboro, Georgia 30830

PLEASE SIGN IN:	
Name	Local Municipality
Meru Waldrop	Burke County
Jennie Johnson	City of Surdis)
VAlerie Kirkland	CITY OF Warnes born
BILL TINIEN	CITH OF WYBORD
KEN GERLINGER	city of wordord
Have abrece	
Kyle Kennik	
AUTIN JACKSON	
Wille Williams	CITY OF WAYNES 600
TRingta Skinner	City of Whynesburg
Regnal Hantn	CUW /
ROGER CANE	City OF Supplis
PARTER KUBY L. bla sally	Town of Grand
Scott Cec	BURKET COURS
The True Citizen - Shelle Smile	y Newspaper.
William Bon	of Gough GA
ADAM PLAKES	Buck Count
Michael Wiseran	Burke Court
JAM-15 LANIUR	Ry Land Gruidou mild
Kathleen Koeus	Dulle Co.
Beau Death mano	Burke Co
camoscopie	BurkeCo
Victor Bates	City of Waynesboro
Rubbie Bujd Burt	Burke Co

BURKE COUNTY PlANNING CCHA. BURKE GENTY RAWING COMMISSON Bucke Carly Plasma Ken Reddick Guard/ Vidette VAlerie Kirkland Waynesboro - TRinette Skinner Wagnesboro BW Tinley L'BORD MAYOR CSRA RC Junie Johnson Jardis ROGER LAWE SPACES Soot lec BEN ROBERTS Lee Webster Nicee Long

Burke

Strengths

School Options	1
Plant Vogtle	1
Proximity to Augusta	3
Land Inventory	
Highway 25 and other State Highways	1
 Burke Health (Hospital)	2
Small-town Community	4
Savannah River (Resource)	
Well-maintained roads	3
Quality of Life options (Library /Recreation	
Department/parks/Family Y)	4

Waynesboro

Strengths

Utilities	1
School system	2
Vibrant downtown	
Industries	1
Augusta Tech	2
Greenway Trail	
Gateway entrance	
Community facilities	2
Medical district	2

Girard

Strengths

Small town	3
Community center	2
Walking path	2
Store	1
Churches	2

Sardis

Strengths

Small town	3
Friendly Town	3

TE Park Coal Chute Park Government Buildings Community Facilities



Vidette

Strengths

Small Town	3
Community Center	1
Churches	3

Weaknesses

Lack of skilled labor	2
Lack of utilities/infrastructure	3
Broadband Access	2
Stagnent Industrial Development	1
Citizen Apathy/Lack of involvement	3
Lack of housing inventory	3
Lack of family entertainment ontions	3

Weaknesses

Employment workforce	3
Aging utilities (Water, Sewer, Stormwater, Flooding)	5
Dropout rate	
Sidewalks	2
Lack of housing (workforce, all)	2
Funding (revenue without raising taxes)	
Incentive for landlords	
Lack of entertainment	4

Weaknesses

No broadband	5
Not much room for growth	
No big businesses	2
No employment opportunties	2
Need improvments for park	
Nothing for touirist	3

Weaknesses

No broadband	3
No zoning	

Small town	1
No big businesses	1
Storm drain issues	2
Salaries not competitive	3
Infrastructure	3
No employment opportunities	2
Housing - Lack of	4
No vacant land	3
Poor sidewalks	3
Downtown area	1

Weaknesses

No broadband	3
No businesses	2
Not much room for growth	1
No employment opportunities	1
Need park equipment	
Need improvements on water work	1
Nothing for Tourism	1
Neglected Properties	2
Lack of Funds	1

Opportunity

Land invetory	2
Highway 25/ State highways	2
Burke Health (Hospital)	3
Tourism/events	3

Opportunity

Tourism	2
Agri tourism	2
St. George Crossing	
Parkers	
Armory Apartments	
Grants	1
Expansion of 6th Street Park	
Expansion of sewer and water	
Code enforcement	1
Infill housing	1

Opportunity

Near the nuclear Pla	int 2
Walking Path	2
Store	1
Churches	1

Opportunity

Vacant building	2
Recreation	2

Grant funding	3	
Denot building		

Opportunity

Small country store

Churches

3

Threats

Gang activities	4
Poverty	3
Mental Illness	2
Lack of Education	3
Homelessness/lack of housing	3
Unwanted development	2
Solar farms	1
Citizen Apathy	3
Land Inventory	3

Threats

Dropout rate	
State and Federal Regulations	1
Unfit housing	2
Increasing cost	3
Landlord neglect	2

Threats

	No Broadband	4
	No employment opportunity	-
	No room for growth	2

Threats

Vacant buildings	4	
No broadband	3	

Employment Opportunities	4
Water Supply - Inadquate	1

Threats

No broadband	2
No employment opportunity	1
Need improvements to waterwoks	
Neglected Properties	3
Lack of funds	3



CENTRAL SAVANNAH RIVER AREA REGIONAL COMMISSION



3626 Walton Way Extension, Suite 1 Augusta, GA 30909 (706) 210-2000 · fax (706) 210-2006 www.csrarc.ga.gov



PUBLIC STAKEHOLDER MEETING

BURKE COUNTY AND THE MUNICIPALITIES OF WAYNESBORO, GIRARD, KEYSVILLE, MIDVILLE, SARDIS, AND VIDETTE'S UPDATE OF JOINT COMPREHENSIVE PLAN 2:00 PM

Monday, July 24th, 2023 Old Courthouse, 602 Liberty Street, Waynesboro, Georgia 30830

PLEASE SIGN IN:	
, Name	Local Municipality
Kum Kiddick	Grand Vidette
Jenie Johnson	City of Sardis
Roger Carr	Clty of Gardis
Vollerie Hireland	City of Waynesboro
Emma Myllis	city of waynesboro
Trinetty Skinner	City of Waynesboro
Acl Dailer	an few Boro
BEN ROBERTS	Burks County Pequality Comm
Scott Lec	Burke Conty Plan Com
Sherell Russ	City of Buyshore
	A 2000
23.5 (MARKS 7.7 = 1.2 MARKS 7.	



CENTRAL SAVANNAH RIVER AREA REGIONAL COMMISSION



3626 Walton Way Extension, Suite 1 Augusta, GA 30909 (706) 210-2000 · fax (706) 210-2006 www.csrarc.ga.gov



AGENDA

BURKE COUNTY AND THE MUNICIPALITIES OF WAYNESBORO, GIRARD, KEYSVILLE, MIDVILLE, SARDIS, AND VIDETTE'S

UPDATE OF JOINT COMPREHENSIVE PLAN 2:00 PM

Monday, July 24th, 2023 Old Courthouse, 602 Liberty Street, Waynesboro, Georgia 30830

- 1. SWOT and Survey Results
- 2. Establishing Community Goals and Policies
- 3. Future Community Project Ideas
- 4. Steps Moving Forward
- 5. Adjourn

where we need to start trying to control because Plant Vogtle is very soon going to start depreciating," he said.

the key solution is to reduce employees over the next few the total number of county



BURKE COUNTY AND THE CITIES OF GIRARD, KEYSVILLE, MIDVILLE, SARDIS, VIDETTE, AND WAYESBORO PUBLIC HEARING NOTICE

UPDATE OF JOINT COMPREHENSIVE PLAN

Burke County and the municipalities of Waynesboro, Girard, Keysville, Midville, Sardis, and Vidette have prepared a draft Joint Comprehensive Plan Update for 2024-2028 according to the 2018 Minimum Planning Standards set by the Georgia Department of Community Affairs and the Georgia Planning Act of

cept comments on the draft Joint Comprehensive Plan Update for Burke County City of Sardis, and City of Vidette, for the period of 2024-2028. This draft has ted for review by the Central Savannah River Area Regional Commission and the Accordingly, a joint public hearing is scheduled for the County and Cities to acand the City of Waynesboro, Town of Girard, City of Keysville, City of Midville, Keysville, Midville, Sardis and Vidette with broad public participation and guidance from a stakeholder committee of public and private sector individuals. After the public hearing and receipt of public comment, the draft plan will be submit-Georgia Department of Community Affairs. Plan approval by October 31, 2023 been prepared by Burke County and the municipalities of Waynesboro, Girard, is required to maintain Qualified Local Government (QLG) Status for each local government per the Georgia Planning Act of 1989, allowing continued eligibility for State loans, grants, and permits for another five years.

house Building located at 602 Liberty Street, Waynesboro Georgia 30830 at 6:00 The public hearing on the draft plan will be held at the Old Burke County Courtp.m. on Tuesday, August 22, 2023.

Copies of the draft plan will be available for review at county and city offices, or the Central Savannah River Area Regional Commission's website prior to the hearing date at https://csrarc.ga.gov

KEAL ESTATE

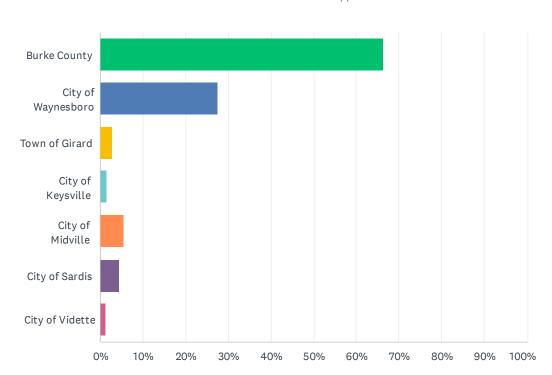
of Waynesborn elects to negotiate a soon throw afficient at colors and the second seco quamy of work. In the event The City the walls, new lighting, plenty of stor- 466675. For more info or to schedule 452617. Call Kim Bailey, Mary Yelton of Waynesharo elected to negotiate a second state of the walls, new lighting, plenty of stor- 466675. For more info or to schedule 452617. Call Kim Bailey, Mary Yelton

Burke County Joint Comprehensive Plan	Plan		
Public Hearing 2 August 22, 2023 6:00 pm			SIGN IN SHEET
NAME	ORGANIZATION	PHONE	EMAIL
WHERE KirKland	City of Udynosboro 706 554-8000		V Kir Mand Only yrestoxoga. com
Wallace Lemons	City of Midville	478 589-7557	Wlemons 49 @yahw. Gm
\sim	(ity of Midwille	706-871-2928	(ity it Midville 706-871-2928 (ormalius Davis 79 anyallio.co
RiveTIa Thorse	C. Hy of Wagneston	700-554-80D	700-554-800 tskinneroucounesborga.com
Kin Ridgich	General Indotte	106-339-4580	106-339-458) Kreddick trun ofgrands
Scott lec	BULLE P	206-554-011	
finda Willes	City Ut layouth	NO 596 5135	aty of layouth No 584 5735 HUM Mayor Willsaf.
Boars Lang	(1) OF SARA "5	766-871-6229	SMRY FNEWOR HARAGES ! CON
Him I Lang	CSREA RC	708-651-730/	C 706-651-730/ nlong@csraric, ga, gov
Amy Thorno	CSKH RC	764 993 Shol	athorne a Comic, 79, 900
Ada Takes	BCBOC	700 SST 2324	700 554 2324 aflekes@butucanty-z.gor
Dewne Shusin	City of Series	5187-525-867	of Scribe 478-569-4315 cityofsardisgeorgings mission



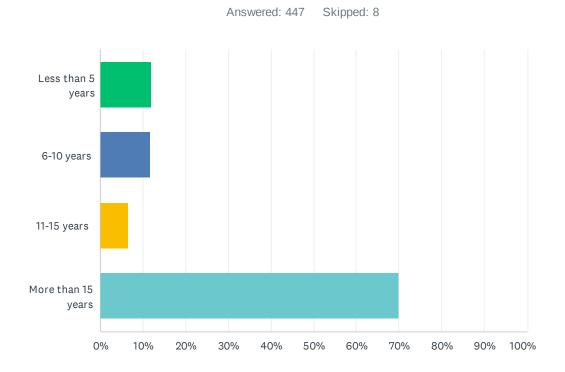
Q1 Which community do you live in? (select best that applies)





ANSWER CHOICES	RESPONSES
Burke County	66.22% 29
City of Waynesboro	27.52% 12
Town of Girard	2.68% 1
City of Keysville	1.57%
City of Midville	5.59% 2
City of Sardis	4.47%
City of Vidette	1.34%
Total Respondents: 447	

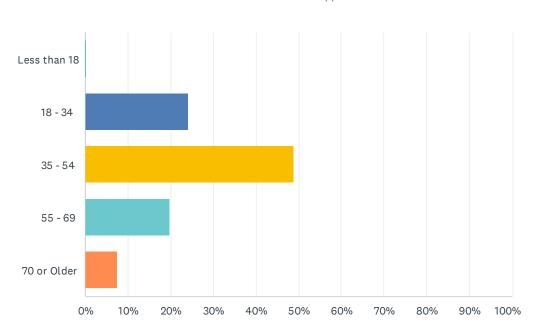
Q2 How long have you lived, worked, or owned property locally?



ANSWER CHOICES	RESPONSES	
Less than 5 years	11.86%	53
6-10 years	11.63%	52
11-15 years	6.71%	30
More than 15 years	70.02%	313
Total Respondents: 447		

Q3 What age group do you represent?

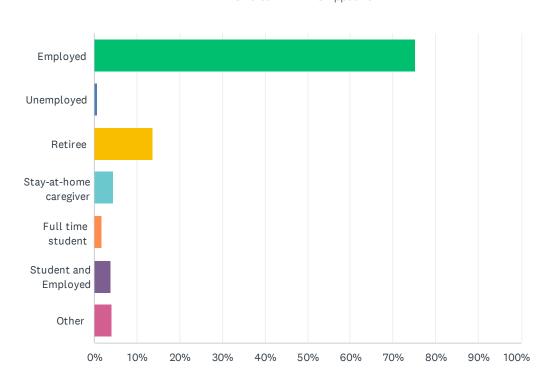




ANSWER CHOICES	RESPONSES	
Less than 18	0.22%	1
18 - 34	24.00% 10)8
35 - 54	48.89% 22	20
55 - 69	19.78% 8	39
70 or Older	7.56% 3	34
Total Respondents: 450		

Q4 Which best describes your current employment status?

Answered: 447 Skipped: 8



ANSWER CHOICES	RESPONSES	
Employed	75.17% 33	6
Unemployed	0.67%	3
Retiree	13.65% 6	i 1
Stay-at-home caregiver	4.47%	20
Full time student	1.79%	8
Student and Employed	3.80% 1	.7
Other	4.03%	18
Total Respondents: 447		

Q5 If other, please briefly explain

Answered: 27 Skipped: 428

Q6 Where is your primary location of employment? (Select best that applies)

Answered: 385

in

City of Waynesboro

> City of Keysville

City of Midville

City of Sardis

City of Vidette

Outside of unincorporat...

0%

10%

20%

30%

40%

50%

60%

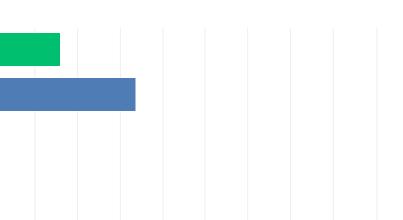
70%

80%

90% 100%

unincorporat...

Town of Girard

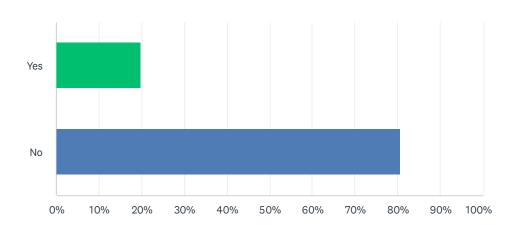


Skipped: 70

ANSWER CHOICES	RESPONSES	
in unincorporated areas of Burke County	25.97%	100
City of Waynesboro	43.64%	168
Town of Girard	3.38%	13
City of Keysville	2.86%	11
City of Midville	4.16%	16
City of Sardis	3.90%	15
City of Vidette	1.82%	7
Outside of unincorporated Burke County	28.57%	110
Total Respondents: 385		

Q7 Do you own a business?

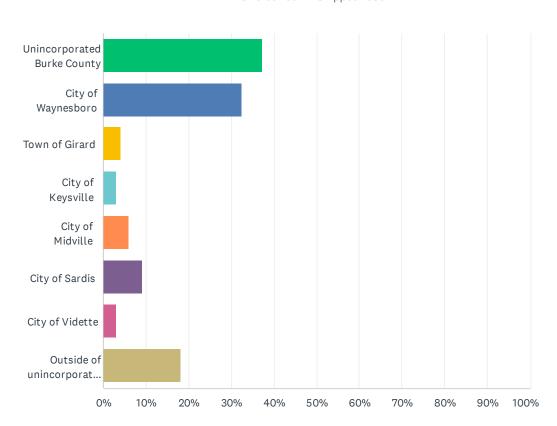
Answered: 430 Skipped: 25



ANSWER CHOICES	RESPONSES
Yes	19.77% 85
No	80.70% 347
Total Respondents: 430	

Q8 If yes, where is your Business Located? (select best that applies)

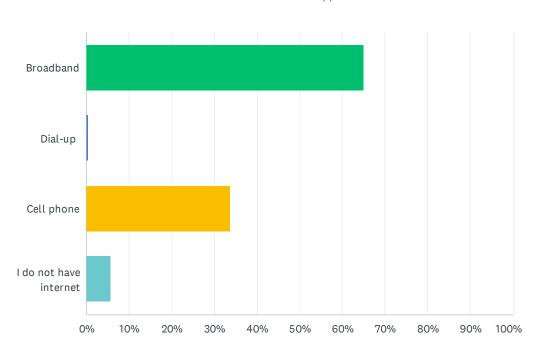




ANSWER CHOICES	RESPONSES	
Unincorporated Burke County	37.37%	37
City of Waynesboro	32.32%	32
Town of Girard	4.04%	4
City of Keysville	3.03%	3
City of Midville	6.06%	6
City of Sardis	9.09%	9
City of Vidette	3.03%	3
Outside of unincorporated Burke County	18.18%	18
Total Respondents: 99		

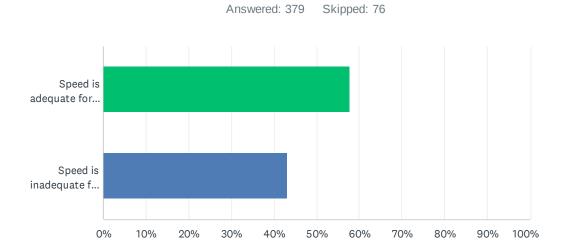
Q9 What type of internet do you have? (select best that applies)





ANSWER CHOICES	RESPONSES	
Broadband	65.12%	267
Dial-up	0.49%	2
Cell phone	33.66%	138
I do not have internet	5.85%	24
Total Respondents: 410		

Q10 If you have internet, how would you best describe the service?



ANSWER CHOICES	RESPONSES	
Speed is adequate for my needs	57.78%	219
Speed is inadequate for my needs	43.01%	163
Total Respondents: 379		

Q11 What are the greatest strengths of your community?

Answered: 222 Skipped: 233

Q12 What are the greatest weaknesses locally in your community?

Answered: 258 Skipped: 197

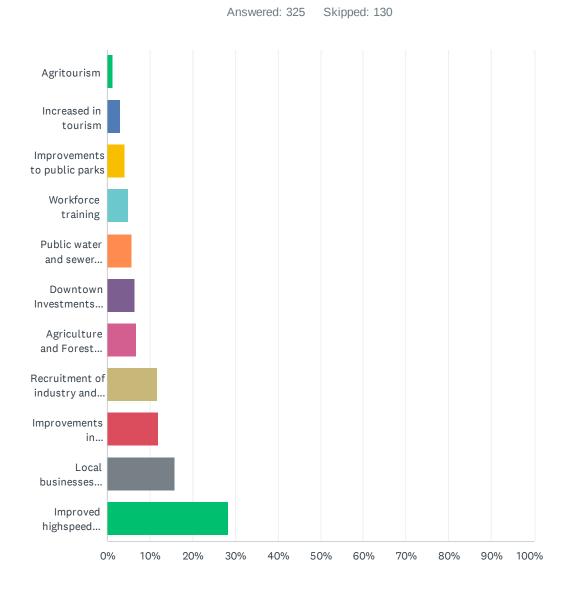
Q13 What are the greatest external threats for your community

Answered: 201 Skipped: 254

Q14 What are the greatest opportunities available to your community?

Answered: 190 Skipped: 265

Q15 What type of projects would you support to make your community a better place to live and work? (Select all that applies)



Burke County Joint Comprehensive Survey

ANSWER CHOICES	RESPONSES	
Agritourism	1.23%	4
Increased in tourism	3.08%	10
Improvements to public parks	4.00%	13
Workforce training	4.92%	16
Public water and sewer projects	5.85%	19
Downtown Investments (historic resources, sidewalks, improved parking)	6.46%	21
Agriculture and Forest Conservation	6.77%	22
Recruitment of industry and manufacturing	11.69%	38
Improvements in transportation (roads, intersections, street lighting, side walks, and bike lanes)	12.00%	39
Local businesses recruitment and development	15.69%	51
Improved highspeed internet	28.31%	92
TOTAL		325

Q16 Briefly list new recreation opportunities and/or recreations improvements you wish to see

Answered: 197 Skipped: 258