

Crown Appraisal Group

Corporate Office 6797 N. High Street, Suite 325 Columbus, OH 43085 tel 614.431.3332 fax 614.431.3376 www.crownappraisal.com



Hilltop Terrace Apartments - Phase I

4059 Martin Luther King Boulevard 55-unit apartment complex Kingsland, Georgia

Date of Report: April 11, 2017

Prepared by

Crown Appraisal Group, Inc. 6797 N. High Street, Suite 325 Columbus, Ohio 43085 614-431-3332 (o), 614-431-3376 (f)

Prepared for

Debi Martin Greystone Servicing Corporation, Inc. 419 Belle Air Lane Warrenton, VA 20186

PRIVILEGED AND CONFIDENTIAL

This document, and all of the statements, opinions, contents, and all attachments and addendums are privileged and confidential to the client (the addressee), and are not intended to be disclosed to or relied upon by any third party without the express written consent of the appraiser(s).



Corporate Office 6797 N. High Street, Suite 325 Columbus, OH 43085 tel 614.431.3332 fax 614.431.3376 www.crownappraisal.com

April 11, 2017

Greystone Servicing Corporation, Inc. Attn: Debi Martin 419 Belle Air Lane Warrenton, VA 20186

Re: Hilltop Terrace Apartments - Phase I 4059 Martin Luther King Boulevard Kingsland, Georgia

Dear Debi Martin:

At your request, Andy Moye has completed an inspection and analysis of the referenced property for the purpose of developing and reporting an opinion of value for the property. The specific real property interest, real estate, type of report, and type of value are detailed within the body of the accompanying report. The accompanying report has been prepared in conformance with the requirements established by the Appraisal Institute. The appraisal is in conformance with USPAP requirements. The liability of Crown Appraisal Group, Inc. and its employees is limited to the fee collected for the preparation of the appraisal report. There is no accountability or liability to any third party. Based on discussions with market participants, the marketing period and exposure period for the property is estimated at 12 months. The following summarizes the interest being appraised, types of values, effective dates of values, and value opinions.

		1 Ded 1 Deth	2 Dad 1 Dath	2 Ded 1 Deth
As-is CRCU	Value 1 rents	<u>1 Bed, 1 Bath</u> 600	<u>2 Bed, 1 Bath</u> 635	<u>3 Bed, 1 Bath</u> 760
Prospective (Renovated) CRCU	Value 4 rents	670	705	830
Value Opinions			Date of Value	Value
Value 1 - as conventional or unre	stricted		January 25, 2017	\$3,065,000
Value 2-RD - subject to restricted ren	January 25, 2017	\$730,000		
Value 3 - prospective, subject to	February 1, 2019	\$3,990,000		
Value 4 - prospective, as convent	February 1, 2019	\$4,040,000		
Value 5 - Interest Credit Subsidy	December 22, 2017	\$560,000		
Value 5 - Interest Credit Subsidy	February 1, 2019	\$250,000		
Value 6 - LIHTC Value	February 1, 2019	\$983,998		
Value 6 - State Tax Credit Value	February 1, 2019	\$481,303		
Value 7 - Insurable Value	February 1, 2019	\$3,533,634		
Value 8 - Land Value			January 25, 2017	\$110,000

Debi Martin April 11, 2017 Page Two

The opinion of value contained in the attached appraisal report is based upon the following extraordinary assumptions:

- The units and other improvements at the property that were viewed during the inspection (defined within the body of the report) are representative of all the units and other improvements at the property.
- The prospective value conclusions incorporate the extraordinary assumptions that the improvements are renovated as described, that the renovation is complete as of the prospective valuation date, and that the property is operating at a stabilized level as of the prospective valuation date.

The opinion of value contained in the attached appraisal report is based upon the following hypothetical condition:

• Hypothetical conditions are stated within the Parameters of Assignment section of the report.

The opinion of value contained in the attached appraisal report is based upon the following assumptions and limiting conditions:

- The information furnished by others is believed to be reliable. No warranty is given for its accuracy, though.
- No responsibility is assumed for the legal description or for matters including legal or title considerations. Title to the property is assumed to be good and marketable unless otherwise stated.
- The property is appraised free and clear of any or all liens or encumbrances unless otherwise stated in the report.
- It is assumed that there is full compliance with all applicable federal, state, and local environmental regulations, laws, and license requirements unless otherwise stated in the report.
- The distribution, if any, of the total valuation in this report between land and improvements applies only under the stated program of utilization. The separate valuations for land and improvements must not be used in conjunction with any other appraisal and are invalid if so used.
- The value opinions, and the costs used, are as of the date of the value opinion.
- All engineering is assumed to be correct. The plot plans and other illustrative material in this report are included only to assist the reader in visualizing the property.
- The proposed improvements, if any, on or off-site, as well as any repairs required, are considered, for purposes of the appraisal, to be completed in a good and workmanlike manner according to information submitted and/or considered by the appraiser.
- Responsible ownership and competent property management are assumed.
- It is assumed that the utilization of the land and improvements is within the boundaries or property lines of the property described and that there is no encroachment or trespass unless noted in the report.
- The appraiser is not required to give further consultation, testimony, or be in attendance in court with reference to the property in question unless arrangements have been previously made.

- It is assumed that there are no hidden or unapparent conditions of the property, subsoil, or structures that make it more or less valuable. No responsibility is assumed for such conditions or for arranging for engineering or environmental studies that may be required to discover them.
- Unless otherwise stated in this report, the existence of hazardous material, which may or may not be present on or in the property, was not observed by the appraiser. The appraiser has no knowledge of the existence of such materials on or in the property. The appraiser, however, is not qualified to detect such substances. The presence of such substances may affect the value of the property. The value opinion is predicated on the assumption that there is no such material on or in the property that would cause a loss in value. No responsibility is assumed for any such conditions, or for any expertise or engineering knowledge required to discover them. The client is urged to retain an expert in this field, if desired.
- All mechanical components are assumed to be in good, operable condition unless otherwise noted.
- Our opinion of value does not consider the effect (if any) of possible noncompliance with the requirements of the ADA.
- Crown Appraisal Group, Inc. and its employees accept no responsibility for changes in market conditions or the inability of the client, intended user, or any other party to achieve desired outcomes.
- Projections or estimates of desired outcomes by the client, intended user, or any other party may be affected by future events. The client, intended user, or any other party using this report acknowledges and accepts that Crown Appraisal Group, Inc. and its employees have no liability arising from these events.
- Unless specifically set forth, nothing contained herein shall be construed to represent any direct or indirect recommendation of Crown Appraisal Group, Inc., its officers or employees to purchase, sell, or retain the property at the value(s) stated.
- Unless specifically set forth, nothing contained herein shall be construed to represent any direct or indirect recommendation of Crown Appraisal Group, Inc., its officers or employees to provide financing (mortgage, equity, or other) for the property at the value(s) stated.
- Greystone Servicing Corporation, Inc., or its representative(s), agrees to indemnify and hold Crown Appraisal Group, Inc., its officers and employees, harmless from and against any loss, damages, claims, and expenses (including costs and reasonable attorney fees) sustained as a result of negligence or intentional acts or omissions by Greystone Servicing Corporation, Inc., or its representative(s) arising from or in any way connected with the use of or purported reliance upon, the appraisal report or any part of the appraisal report.
- The contents of the appraisal report, and all attachments and information that will be contained within the report, is proprietary and confidential. Greystone Servicing Corporation, Inc., or its representative(s) will not release or provide the report, in any form, in whole or in part, to any third party, including any borrower, potential borrower, buyer or potential buyer, without the signing appraiser's express written authorization.

ACCEPTANCE OF, AND/OR USE OF, THIS APPRAISAL REPORT CONSTITUTES ACCEPTANCE OF THE ABOVE CONDITIONS.

Debi Martin April 11, 2017 Page Four

The attached appraisal report contains the results of the investigation and opinion of value. We appreciate this opportunity to serve you and your firm. Should you or anyone authorized to use this report have any questions, contact us at your convenience.

Sincerely,

CROWN APPRAISAL GROUP

Andrew J. Moye, MAI, AI-GRS Principal

AJM Enclosure

Table of Contents

Introduction to Report

Title Page	
Letter of Transmittal	
Table of Contents	
Executive Summary	. 1
-	

Premises of Appraisal

Parameters of Assignment.	2
I diameters of Assignment	- 4

Presentation of Data

Comments Regarding Appraisal	9
Apartment Housing	
City Overview	
Property Description	

Analysis of Data

Highest and Best Use	
Valuation	41
Market Valuation	
Income Capitalization Approach	
Sales Comparison Approach	
Prospective Market Value	64
Income Capitalization Approach	64
Cost Approach	72
Reconciliation and Final Value Opinion	
Interest Credit Subsidy Value Opinion	
Low Income Housing Tax Credit Value Opinion	
Insurable Value Opinion	
Certification	
Addendum	
Subject Photographs	85
Rent Roll	
Operating History/Budgets	91
Estimate and Certificate of Cost	
Architectural Plans	
Zoning Ordinance	
Flood Map	148
Tax Plat Map	149
Deed/Legal Description	150
Survey	151
Engagement Letter	
Professional Qualifications/License	159

Executive Summary

Subject Real Estate Identification: The subject is known as Hilltop Terrace Apartments - Phase I and has an address of 4059 Martin Luther King Boulevard in Kingsland, Georgia. The complex operates as a Class C, subsidized income, non-age restricted property. Hilltop Terrace Apartments - Phase I is on the north side of Martin Luther King Boulevard about 2 miles northeast of downtown Kingsland. The property is in Camden County. Kingsland is in southeast Georgia.

The subject improvements include a 55-unit apartment complex (housed in 13 single-story buildings). The property includes one, two, and three bedroom units. The improvements were built in 1979. The property is in average physical and functional condition. The 55 units total 48,856 sf. The property is currently 98.2% occupied. The subject site is \pm 7.010 acres.

Existing Use of Real Estate: Highest and Best Use:	Apartment Complex Intensive Residential (current use)
Parcel Number/Legal Description: Zoning:	094 001A / HILLTOP APTS/LAND-EDENFIELD TR R3: Residential
USPAP Report Option:	Appraisal report
Pertinent dates: Date of valuation: Prospective date of valuation: Date of inspection: Date of report:	see chart see chart January 25, 2017 April 11, 2017
Values, interests appraised:	see next page

Conclusions:

Competitive Rent Comparable Unit Conclusions (CRCU)							
As-is CRCU Prospective (Renovated) CRCU	Value 1 rents Value 4 rents	<u>1 Bed, 1 Bath</u> 600 670	<u>2 Bed, 1 Bath</u> 635 705	<u>3 Bed, 1 Bath</u> 760 830			
Value Opinions			Date of Value	Value			
Value 1 - as conventional or unre	stricted		January 25, 2017	\$3,065,000			
Value 2-RD - subject to restricted ren		January 25, 2017	\$730,000				
Value 3 - prospective, subject to	February 1, 2019	\$3,990,000					
Value 4 - prospective, as convent		February 1, 2019	\$4,040,000				
Value 5 - Interest Credit Subsidy	December 22, 2017	\$560,000					
Value 5 - Interest Credit Subsidy		February 1, 2019	\$250,000				
Value 6 - LIHTC Value			February 1, 2019	\$983,998			
Value 6 - State Tax Credit Value	February 1, 2019	\$481,303					
Value 7 - Insurable Value		February 1, 2019	\$3,533,634				
Value 8 - Land Value			January 25, 2017	\$110,000			

Parameters of Assignment

Purpose, Intended Use

The purpose of this assignment is to arrive at an opinion of the market value of the property known as Hilltop Terrace Apartments - Phase I. A number of value opinions of a number of interests are provided. The value opinions, applicable notes (including discussion about the use of a hypothetical condition), and intended use, are detailed below:

Value 1	Market Value within 7 CFR Part 3560.752(b)(1)(ii), Premised Upon A Hypothetical Condition As-If Unsubsidized Conventional Housing in compliance with 7 CFR Part 3560.656(c)(1)(i).
	Note - using the hypothetical condition "as unsubsidized conventional housing" according to 7 CFR Part $3560.656(c)(1)(i)$ means that when the appraiser develops their highest and best use analysis they will not recognize any Rural Development restrictions or subsidies and must only consider the property as continued use as housing.
	The intended use of this appraised value is to determine the value of the property that qualifies for an Incentive Offer within 7 CFR Part 3560.656 for sale/purchase and to determine the amount and availability of any equity.
	For ease of communication throughout the report, every effort is made to identify this value either by the complete definition or "Value 1, as conventional or unrestricted".
	Comment: market-based rent, market-based vacancy, market-based operating expenses, market-based overall rate used.
Value 2-RD	Market Value, within 7 CFR Part 3560.752(b)(1)(ii).
	Note – this value opinion must consider all existing restrictions and prohibitions including Restrictive-Use Provisions (RUPs).
	The intended use of this appraised value is to determine the value of the property for sale/purchase and to determine the amount and availability of any equity.
	For ease of communication throughout the report, every effort is made to identify this value either by the complete definition or "Market Value, Subject to Restricted Rents within 7 CFR Part 3560.752(b)(1)(i)".
	Comment: basic rent, historic vacancy, historic expenses, market-based overall rate (with recognition of "safeness" of RA units) used.
Value 3	Prospective Market Value, Subject To Restricted Rents within 7 CFR Part 3560.752(b)(1)(i).
	Note – this value opinion must consider any rent limits, rent subsidies, expense abatements, and restrict-use conditions that will affect the property. All intangible assets must be evaluated individually and separately from real estate.
	The intended use of this appraised value for a new or subsequent loan is to assist the underwriter with calculating the security value for the basis of a loan or loan guarantee.
	For ease of communication throughout the report, every effort is made to identify this value either by the complete definition or "Value 3, prospective, subject to restricted rents".

	Comment: lesser of LIHTC or market-based rent, market-based vacancy, market-based operating expenses, market-based overall rate (with recognition of "safeness" of RA) units used.
Value 4	The intended use of the appraised value "Market Value within 7 CFR Part 3560.752(b)(1)(ii), Premised Upon a Hypothetical Condition As-If Unsubsidized Conventional Housing in compliance with 7 CFR Part 3560.656(c)(1)(i)." is to determine the value of the property that qualifies for an Incentive Offer within 7 CFR Part 3560.656 for sale/purchase and to determine the amount and availability of any equity.
	<i>Note – this value opinion is based upon a highest and best use analysis as-if not encumbered by USDA program provisions.</i>
	The intended use of this appraised value is for reasonable analysis and comparison as to how the USDA restrictions affect the property. It should not be used as the basis of a loan or loan guarantee.
	For ease of communication throughout the report, every effort is made to identify this value either by the complete definition or "Value 4, prospective, as conventional or unrestricted".
	Comment: market-based rent, market-based vacancy, market-based operating expenses, market-based overall rate used.
Value 5	Value of the interest credit subsidy from assumed 515 loan and new 538 loan.
Value 6	Market Value of LIHTC (tax credits).
Value 7	Insurable Value.
Value 8	Market Value of Underlying Land

Definitions

Market Value, incorporated in Value Opinions 1, 2, 5, 6, 8

The 6th edition of <u>The Dictionary of Real Estate Appraisal</u> includes several definitions for *market value*. The following definition from the dictionary is used by the federal agencies that regulate insured financial institutions in the United States.

"Market value: the most probable price which a property should bring in a competitive and open market under all conditions requisite to a fair sale, the buyer and seller each acting prudently and knowledgeably, and assuming the price is not affected by undue stimulus. Implicit in this definition is the consummation of a sale as of a specified date and the passing of title from seller to buyer under conditions whereby:

- Buyer and seller are typically motivated;
- Both parties are well informed or well advised, and acting in what they consider their best interests;
- A reasonable time is allowed for exposure in the open market;
- Payment is made in terms of cash in U.S. dollars or in terms of financial arrangements comparable thereto; and
- The price represents the normal consideration for the property sold unaffected by special or creative financing or sales concessions granted by anyone associated with the sale.

Comments from HB-1-3560

Most appraisers and users of Agency Multi-Family Housing appraisals understand the definition of *market value* to mean the value as a conventional or unrestricted or market property. However, to avoid confusion when requesting or reporting this value type, the term "as conventional or unrestricted" should be added to the term *market value* (i.e. "market value, as conventional or unrestricted").

Market Value, subject to restricted rents – incorporated in Value Opinions 2 (possible), 3

A definition of market value, subject to restricted rents, as the term is used by RHS, derived from the definition of market value above, is stated as follows. Market value, subject to restricted rents: the most probable price which a property should bring in a competitive and open market under all conditions requisite to a fair sale, the buyer and seller each acting prudently and knowledgeably, and assuming the price is not affected by undue stimulus. Implicit in this definition is the consummation of a sale as of a specified date and the passing of title from seller to buyer under conditions whereby:

- Buyer and seller are typically motivated;
- Both parties are well informed or well advised, and acting in what they consider their best interests;
- A reasonable time is allowed for exposure in the open market;
- Payment is made in terms of cash in U.S. dollars or in terms of financial arrangements comparable thereto; and
- The price represents the normal consideration for the property sold unaffected by special or creative financing or sales concessions granted by anyone associated with the sale.

Comments from HB-1-3560

It considers any rent limits, rent subsidies, expense abatements, or restrictive-use conditions imposed by any government or non-government financing sources but does not consider any favorable financing involved in the development of the property.

Market value, subject to restricted rents, refers only to the value of the subject real estate, as restricted, and excludes the value of any favorable financing. The market value, subject to restricted rents, is based on a pro forma that projects income, vacancy, operating expenses, and reserves for the property under a restricted (subsidized) scenario. This restricted pro forma includes the scheduled restricted rents, a vacancy and collection loss factor that reflects any rental assistance (RA) or Section 8, and operating expenses and reserves projected for the subject as a subsidized property. Subsidized apartments typically experience higher management, auditing, and bookkeeping expenses, relative to similar conventional apartments, but often have lower real estate tax expenses.

Real Property Interest Valued, Value Opinions 1, 2 (possible), 4, 8 fee simple estate, subject to short term leases.

The 6th edition of the Dictionary of Real Estate Appraisal defines fee simple estate as "absolute ownership unencumbered by any other interest or estate, subject only to the limitations imposed by the governmental powers of taxation, eminent domain, police power, and escheat." Recognition is made that there are leases with tenants that are short term (no more than one year) in nature for the units in the apartment building improvements.

Real Property Interest Valued, Value Opinions 2 (possible), 3 fee simple estate, as restricted, subject to short-term leases.

The 6th edition of the Dictionary of Real Estate Appraisal defines fee simple estate as "absolute ownership unencumbered by any other interest or estate, subject only to the limitations imposed by the governmental powers of taxation, eminent domain, police power, and escheat."

Prospective Value, Value Opinions 3, 4, 7

The term *prospective value* is defined by the 6th edition of The Dictionary of Real Estate Appraisal as follows. "*Prospective value: a forecast of the value expected at a specified future date. A prospective value opinion is most frequently sought in connection with real estate projects that are proposed, under construction, or under conversion to a new use, or those that have not achieved sellout or a stabilized level of long-term occupancy at the time the appraisal report is written."*

Comments from HB-1-3560

As used in Agency regulations and instructions, the term "as-improved value" refers to the value of real property after completion of proposed improvements. The Agency's intended meaning of "as-improved value" is the same as the definition of *prospective value*. However, use of the term "as-improved value" can cause confusion for two reasons, as follows. 1) The term "as improved", as used in a Highest and Best Use analysis, refers to the subject real estate as it has already been improved at the time of the appraisal, not as it is proposed to be improved. Therefore, "as-improved value" could be interpreted to refer to the value of the subject property as it has already been improved at the time of the appraisal. 2) There is a common misconception with the use of the term "as-improved value" that this is a value based on a hypothetical condition; that is, the value of the property as if it were improved, as proposed, as of the date of inspection. Since this scenario is impossible, an "as-improved value", as of appraisal date (inspection date), is not useful. The term *prospective value* is better understood than the terms as-improved value" and "as-complete value" by appraisers and users of appraisals and has replaced these terms in appraisal literature and common usage. Therefore, the term prospective value should be used when requesting or reporting a forecasted value, and the associated date of value should be the projected date of completion of construction.

"As-Is" Value

The 6th edition of the Dictionary of Real Estate Appraisal defines value as is as follows. "Value as is: the value of specific ownership rights to an identified parcel of real estate as of the effective date of the appraisal; relates to what physically exists and is legally permissible and excludes all assumptions concerning hypothetical market conditions or possible rezoning."

Comments from HB-1-3560

HB-1-3560, Attachment 7-A, Page 5 of 8 notes that, "...the term 'As-Is' should not be used with the term *market value* unless the property is a conventional or market property at the time of the appraisal. The term 'As-Is' should precede the term *market value, subject to restricted rents*, when the *market value, subject to restricted rents*, of the project at the time of the appraisal is required." In this assignment, the appraisers have tried to not use of the term "as-is".

Insurable Value, Value 7

A definition of *insurable value* acceptable for use in Agency Multi-Family Housing appraisals is as follows: *Insurable value: the value of the destructible portions of a property which determines*

the amount of insurance that may, or should, be carried to indemnify the insured in the event of loss. The estimate is based on replacement cost new of the physical improvements that are subject to loss from hazards, plus allowances for debris removal or demolition. It should reflect only direct (hard) construction costs, such as construction labor and materials, repair design, engineering, permit fees, and contractor's profit, contingency, and overhead. It should not include indirect (soft) costs, such as administrative costs, professional fees, and financing costs.

The term "insurable cost" is sometimes used instead of the term *insurable value* because it is based strictly on a cost estimate, not a value concluded in an appraisal. However, the term *insurable value* is more commonly used. Attachment 7-I, *Insurable Value Calculation*, is a worksheet that should be used as a guide by State Appraisers and fee appraisers contracted by the Agency in calculating *insurable value*.

Extraordinary Assumption:

An assumption, directly related to a specific assignment, which, if found to be false, could alter the appraiser's opinions or conclusion.

Source: Uniform Standards of Professional Appraisal Practice (USPAP)

For those reports that incorporate an extraordinary assumption, USPAP requires that the appraiser provide notice to the user of the report that the use of the extraordinary assumption might affect the assignment results. The appraiser(s) is not required to report on the impact of the extraordinary assumption on assignment results. The following extraordinary assumptions are incorporated:

- The units and other improvements at the property that were viewed during the inspection (defined within the body of the report) are representative of all the units and other improvements at the property.
- The prospective value conclusions incorporate the extraordinary assumptions that the improvements are renovated as described, that the renovation is complete as of the prospective valuation date, and that the property is operating at a stabilized level as of the prospective valuation date.

Hypothetical Condition:

That which is contrary to what exists but is supposed for the purpose of analysis.

Source: Uniform Standards of Professional Appraisal Practice (USPAP)

For those reports that incorporate a hypothetical condition, USPAP requires that the appraiser provide notice to the user of the report that the use of the hypothetical condition might affect the assignment results. The appraiser(s) is not required to report on the impact of the hypothetical condition on assignment results. Applicable hypothetical conditions have been identified earlier in this section.

Intended Use, User

The intended use for most of the values developed and reported have been shown in the prior section. For those values that do not have an intended use, the use is to assist the client in their understanding and analysis of the property. Unless otherwise identified within this report, the intended use of the report has not been more fully described to the appraiser(s). The client, or intended user, for whom the report is prepared is identified in the letter of transmittal, Debi Martin of Greystone Servicing Corporation, Inc. Other known intended users are representatives from the USDA, Georgia Department of Community Affairs, and other lenders. Unless otherwise identified within this report, no other intended users have been identified to the appraiser(s).

The Uniform Standards of Professional Appraisal Practice (USPAP) have a number of rules, comments, advisory opinions, and frequently asked questions relating to control or use of reports. The signatory(ies) of this report is/are bound by USPAP. Therefore, as noted in the letter of transmittal, no party other than the intended user may use this report without receiving written consent from the signing appraiser(s). Further, no part of the report shall be published or made available to the general public, nor shall any part of the report be published or made available for public or private offering memorandum or prospectus, without the written consent of the signing appraiser(s) of this report.

Scope

The scope of services was focused on reviewing issues considered relevant and appropriate by the appraisers based on their knowledge of the subject's real estate market. The appraisers believe that the scope was sufficient to arrive at an accurate value opinion. A summary of the scope of work is presented below. Additional explanatory comments regarding the scope undertaken can be found throughout the report. The scope included the following:

- Review and analysis of the subject market area, economic and demographic issues.
- Review of existing and planned comparable and/or competitive properties located within the subject area.
- Analysis of economic, demographic and development factors within the subject market area.
- Physical inspection of the real estate; specifically, observation of the above ground attributes of the site was made, observation of representative exterior facades of building(s) on site was made, observation of representative property amenities on site was made, and interior viewing of a sufficient number of representative living units within the building(s) was made in a manner considered sufficient to comprehend and analyze the physical and functional adequacy and appropriateness of the real estate in light of market conditions as of the date of valuation.
- Evaluation of the highest and best use of the property.
- Consideration of all applicable and appropriate valuation approaches.
- Reconciliation of the above opinions to a point value opinion.

Note that:

- Crown Appraisal Group, Inc. employees are not engineers and are not competent to judge matters of an engineering nature.
- Inspection of 100% of the units or other improvements at the real estate was not made.

Pertinent Dates

The various dates of valuation are noted in the charts on the first page of the letter of transmittal and the Executive Summary Page. The most recent inspection of the real estate was on January 25, 2017. It is noted that the term *inspection* is not intended to convey a complete, exhaustive examination of the real estate. Such an inspection is best suited for an engineer, architect, or building inspector formally educated and trained in such matters. Rather, the term denotes that the individual viewing the real estate was at the property on the date and observed the general condition and quality of the real estate at that time. The date of report--the date the report was written—is April 11, 2017.

Events subsequent to these dates may have an impact on the opinions developed through the course of the assignment, and on the opinions contained within this report. All such subsequent events are beyond the control of the appraiser(s), and any consequences thereof are beyond the scope of this assignment.

Comments Regarding Appraisal

A number of comments regarding the subject and appraisal assignment are discussed below:

• **Property.** The subject is known as Hilltop Terrace Apartments - Phase I and has an address of 4059 Martin Luther King Boulevard in Kingsland, Georgia. The property is a 55-unit apartment complex. The property includes one, two, and three bedroom units. The complex operates as a Class C, restricted income, non-age restricted property. The improvements were built in 1979. Overall, the property is in average physical and functional condition.

The unit size is based on the best information provided. Crown was given floor plans, square foot summary pages, and building plans. The information was generally consistent, but not identical.

Tenancy at the subject property is restricted to households with incomes of less than the area median household income. The units at the subject have long maintained a high level of occupancy. Demand for subsidized rental units is high locally.

Historical operating information for the subject was available for 2013, 2014, and 2015. In addition, the budget for 2016 and 2017 were also provided. In general the information provided indicated that the property is being run in an efficient manner. Historical information will be used when developing expenses and for valuation purposes, while market data will be used as support.

- Near Term. The property is part of a portfolio of apartment properties in Georgia that are to transfer ownership in the near term. There is a letter of intent on the subject property, proposing an option to purchase. The letter of intent was requested but not provided. The transfer is assumed to be between related parties and not one that is considered to be arms-length. The purchase price amount given to the appraisers is \$1,304,522. As the transfer is not arms-length no credence is given to this purchase price when determining the said values of the subject property. Subsequent to the sale, ownership plans to renovate the subject with funding from a combination of mortgage monies, sale proceeds of Section 42 Low Income Housing Tax Credits, and equity. Following the acquisition the existing Section 515 loan will remain at the property. (The loan is expected to be restated under new rates and terms.) Renovations will be extensive and will include interior unit renovation as well as exterior unit renovation. Among the items that will be replaced and/or renovated (depending upon the condition of the individual components) are air conditioning units, windows, roofs, plumbing and electric, parking areas, and kitchens and bathrooms. Microwaves and dishwashers will be added to each unit. In addition, a pavilion and playground will be added to the complex. Furthermore, all Section 504 accessibility issues will be addressed and corrected as appropriate.
- **Property Location.** The property is on the north side of Martin Luther King Boulevard about 2 miles northeast of downtown Kingsland. The property is in Camden County. Kingsland is in southeast Georgia. Kingsland is a relatively small Georgia town. There are few truly comparable properties in the area.
- Value Opinions Developed and Reported. There are a number of value opinions developed and reported in the appraisal report. In large part, this is due to the number of intended users who have similar, but not identical needs. The values that are not required by a specific intended user should be ignored.

Apartment Housing

There is a continual change in the definition and implications of various apartment types. A number of the more prevalent apartment classifications include *luxury*, *Class A*, *Class B*, *conventional*, *LIHTC*, *HUD*, and *affordable*. With respect to the senior market, there are classifications such as *independent* or *assisted*. Some terms have specific definitions, while some can be used interchangeably (upscale or luxury, etc.). In some cases, the terms are meant to suggest a specific resident profile or income level (LIHTC or affordable are examples). To minimize confusion, the following definitions and comments are presented:

Luxury, Class A, Class B, Class C - The type of property is designated by the year of construction and the amenities (unit and project). A luxury complex will have more amenities than a Class A property, while a Class A property has more amenities than Class B. A Class C property typically possesses few amenities. An *upscale* property could be either a luxury or a Class A property. A Class B property could be new. A Class B property does not possess all the amenities of a Class A or luxury property.

Market rate, LIHTC, HUD -Refers to the rent limits, or rent payment structure. A market rate property has no rent constraints (other than the market) while a LIHTC (Low-Income Housing Tax Credit) property is (or could be) constrained by income levels as well as the market. A market rate property is also known as a *conventional* property. Low-income, subsidized, or affordable (such as HUD Section 8 and/or Section 236) are designations used to denote subsidy programs other than the LIHTC program, and refer to the entity (or entities) that make the rent payment to the property owner.

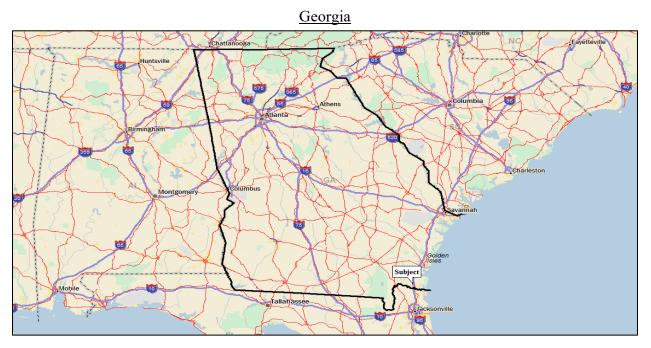
Independent, assisted -Refers to the level of service offered, particularly with respect to the senior housing/care market. An independent complex has few, if any, services (such as meals, housekeeping). An assisted living facility offers more ADL (Activities of Daily Living) services. This classification also has implications as to the typical design of apartment units within a complex – an independent complex generally has apartments with full kitchens and exterior entries, while the units at an assisted living complex typically have a small kitchenette, many common areas, and interior enclosed hallways.

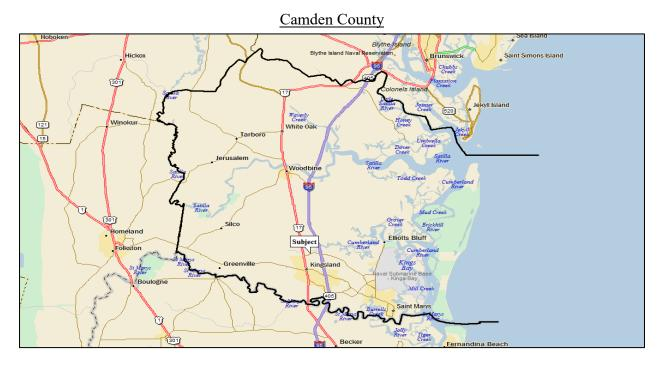
Elderly Only (Age Restricted) -Refers to the minimum age of at least one of the residents of a
unit. Depending upon the specific nature of a given program,
the typical minimum age limit is within the 55 to 65 range.

Based on the above, the complex operates as a Class C, restricted income, non-age restricted property.

City Overview

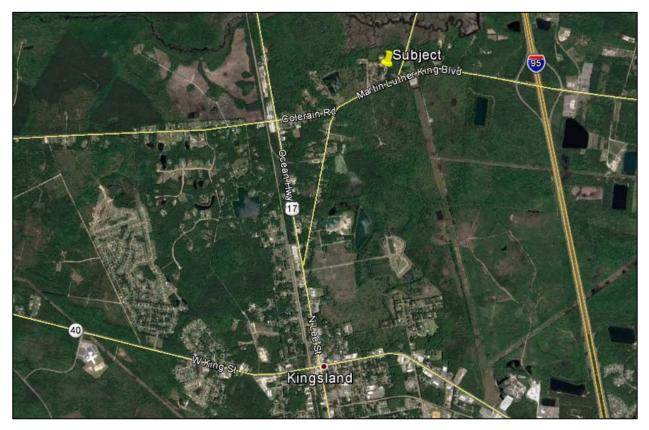
Kingsland is in Camden County, in the state of Georgia. Camden County is in the far southeastern portion of Georgia. The city of Kingsland is about 30 miles northwest of Jacksonville, FL; about 155 miles northeast of Tallahassee, FL; and about 250 miles southeast of Atlanta, GA. The maps below show the subject's location within the state of Georgia, Camden County and Kingsland. The aerial below locates the property relative to downtown Kingsland.







Aerial



Physical Boundaries

Kingsland is roughly bordered by Laurel Island Parkway to the north, Dogwood Court to the east, Scrubby Bluff Boulevard to the south, and Woodbridge Road to the west.

Road Infrastructure

There are several roadways that service Kingsland. These include I-95, US 17, and SR 40.

I-95 and US 17 are the primary north/south roadways in Kingsland. I-95 provides three points of access to Kingsland – an interchange with SR 40, an interchange with Martin Luther King Boulevard outside the northern city limits, and an interchange with Saint Marys Road outside the southern city limits. US 17 passes directly through downtown Kingsland and intersects with SR 40. Both of these north/south roadways travel south into the state of Florida.

SR 40 is the primary east/west roadway in Kingsland. It intersects with US 17 in downtown Kingsland, and also intersects with I-95 on the east side of the city.

Population

The Kingsland population according to the 2000 census was 10,913. In 2010, the population was 15,946 (an increase of 3.9% compounded annual growth or CAG). The 2016 population estimation is 17,285 (population increase of 1.4% CAG from 2010). The population is expected to increase by 1.2% CAG in 2021 to 18,324.

History & Growth

The history of Kingsland began in 1788 when the King family bought significant tracts of land west of St. Marys, GA. This large area was known as "King's Land". In 1893, the first passenger train arrived in this area of Camden County, and more people starting arriving in King's Land and building on the land. William King mapped out the town and named it after himself. He was named the town's mayor after several stores and businesses were opened. The city of Kingsland was incorporated in 1908, and it was presumably then that the name "King's Land" was changed to "Kingsland".

There was significant transportation construction in the years that followed. In 1908, the St. Marys-Kingsland Railroad was transporting passengers, although sometimes they had to share room with cargo. The Dixie Highway was still in the planning phase, but it didn't pass through Kingsland until 1927.

There was steady growth for Kingsland in the 1950's and 60's. The population alone never saw a decreasing trend since 1910. The city and county saw immense growth with the buildup of the Naval Submarine Kings Bay Base. The Navy funded a four year construction program that cost \$125 million. This was the largest peacetime project that was even undertaken by the Navy. In 1980, the mission of the base changed and it announced that it would now be the home port for the Atlantic Fleet, and eventually 10 Ohio class submarines that would eventually carry the Trident II nuclear missile. This project cost \$1.3 billion and took 9 years to complete. The submarines arrived from 1989-1997. The citizens of Kingsland didn't all embrace the growth of

nuclear submarines, but it continued to grow. In 1985, the city formed an official planning department to prepare for the inpouring of people and homes.

In 2007, the city announced that it annexed 15,900 acres, doubling the size of Kingsland. This would make it the 8th largest city in Georgia (from a land mass perspective). A developer made up a plan to put in residential, commercial, and industrial properties. This plan included over 40,000 homes. The city planned to implement this plan over the next 20-30 years. There is no known planned future development. According to the demographics of the area, the population is expected to increase and the viability of the area is stable.

Land Uses and Development

The city's primary users are residential and commercial. The north side of the city is primarily residential. Southbound on US 17, there are several smaller commercial users including Tire Mart, SP Food Mart, Culligan Water Services, and Salt Pepper Thyme. South of SR 40 there are more single family and multi-family residential users off US 17.

The primary commercial corridor in Kingsland is SR 40. SR 40 is heavily developed with commercial. Some of the users include Advance Auto Parts, Kingsbay Cleaners, Kingsland Mart, Katie's Best Pizza, Domino's Pizza, BOK Beauty, IHOP, Waffle House, Cracker Barrel, Denny's, Hampton Inn, and Springfield Inn & Suites. Still on SR 40, going further east on the other side of I-95 there are several more commercial users such as Dunkin Donuts, McDonald's, Malson Barbeque, Applebee's, Longhorn Steakhouse, Lowes, and Camden Corners Shopping Center. Hotels on the east side of I-95 are Fairfield Inn & Suites, Hawthorn Suites, Comfort Suites, Red Roof Inn, Country Inn & Suites, Days Inn, Motel 6, and Quality Inn. Further east on SR 40 finds more commercial, single family residential, and a few industrial users.

Institutional users are Matilda Harris Elementary School, Camden Middle School, Coastal Pines Technical College, Camden County High School, and Camden County Leisure Services Department. These are all on the east side of I-95, and north of SR 40.

There are several churches in Kingsland including King of Peace Episcopal, Church of Jesus Latter Day Saints, Kingspointe Fellowship Free Will Baptist, End Time Gospel Academy, Kingsland Church of Christ, Sons of God Ministry, Kingsland First United Methodist Church, First African Missionary Baptist, and New Life Body of Christ Christian Church.

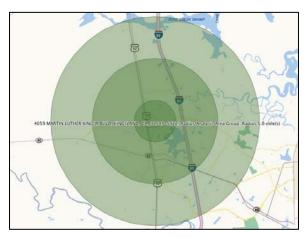
Immediate (Adjacent) Land Uses

North and South: To the north of the subject is undeveloped land and Fancy Bluff Creek; to the south is undeveloped land.

East and West: To the east and west of the subject is undeveloped land and single family residential.

Market Area Demographic Profile

The chart below shows demographic data for the subject market for a number of identified areas. The map depicts the areas covered.



Demographic Profile: 1, 3 an	u J-mue	Лиин								
	King	sland			Radius fro	om subjec	t		Cam	den
	<u>City</u>	<u>CAG</u>	<u>1 Mile</u>	CAG	<u>3 Mile</u>	CAG	<u>5 Mile</u>	<u>CAG</u>	<u>County</u>	CAG
Population										
2000	10,913		574		5,542		14,450		43,664	
2010	15,946	3.9%	670	1.6%	10,003	6.1%	19,611		50,513	1.5%
2016 est.	17,285	1.4%	651	-0.5%	10,801	1.3%	20,667		52,681	0.7%
2021 proj.	18,324	1.2%	654	0.1%	11,542	1.3%	21,796	1.1%	55,035	0.9%
Median Age	32.10		34.00		32.30		32.60		32.70	
Average Age	34.20		36.50		34.40		34.60		35.50	
Households										
2000	3,760		234		1,963		5,040		14,705	
2010	5,773	4.4%	268	1.3%	3,673	6.5%	7,113	3.5%	18,047	2.1%
2016 est.	6,248	1.3%	264	-0.3%	3,926	1.1%	7,515	0.9%	19,198	1.0%
2021 proj	6,594	1.1%	266	0.2%	4,171	1.2%	7,908	1.0%	20,155	1.0%
Average Household Size										
2000	2.90		2.45		2.82		2.87		2.97	
2010	2.76	-0.5%	2.50	0.2%	2.72	-0.4%	2.76	-0.4%	2.80	-0.6%
2016 est.	2.77	0.0%	2.47	-0.2%	2.75	0.2%	2.75	0.0%	2.74	-0.3%
2021 proj	2.78	0.1%	2.46	-0.1%	2.77	0.1%	2.76	0.0%	2.73	-0.1%
Owner Occupied (est.)	4,031	64.52%	140	53.15%	2,454	62.51%	4,924	65.52%	12,534	65.29%
Renter Occupied (est.)	2,217	35.48%	123	46.85%	1,472	37.49%	2,591	34.48%	6,664	34.71%
Est. Household Income										
\$0-\$14,999	13.78%		17.34%	, D	15.01%		13.88%	6	12.65%	
\$15,000-\$24,999	8.99%		13.90%	, D	10.52%		9.67%	,	10.89%	
\$25,000-\$34,999	6.03%		8.78%		7.21%		6.93%		7.77%	
\$35,000-\$49,999	13.57%		13.27%	, D	13.61%		13.58%	6	14.64%	
\$50,000-74,999	23.35%		19.99%		22.81%		22.50%		21.53%	
\$75,000-\$99,000	17.64%		12.94%		15.85%		17.49%		15.24%	
\$100,000 +	<u>16.63%</u>		<u>13.77%</u>	-	<u>15.00%</u>		<u>15.94</u> %	_	<u>17.30%</u>	
	100.0%		100.0%	D	100.0%		100.0%	6	100.0%	
Average Household Income (est.)	\$63,744		\$54,139		\$59,427		\$62,56		\$63,936	
Median Household Income (est.)	\$58,156		\$46,27	1	\$54,011		\$56,59	6	\$54,718	
ompounded Annual Growth										

Supply Side Analysis - Competitive Properties Survey

A survey of multi-family complexes is detailed on the following pages. The map below shows the locations of the rent comparables and the subject. Given the relatively small population in the market area, there are few apartment properties, and it was necessary to use properties that are somewhat geographically distant.



General Data

Property Name:	Park Place
Property Address:	11919 Colerain Rd
City:	Saint Marys
County:	Camden
MSA:	Not in a MSA
State:	GA
Zip:	31558
Renter Segmentation:	General
Rent Structure:	Market Rate



Property Data

		Bedrooms	<u>Baths</u>	Type	Size (rsf)	Rent	Rent/rsf
Year Built:	1988	1	1.0	Garden	700	\$776	\$1.11
Size (Number of Units):	200	2	1.0	Garden	950	\$846	\$0.89
Rentable Size (rsf):	188,800	2	2.0	Garden	950	\$868	\$0.91
		3	2.0	Garden	1,100	\$975	\$0.89
Site Size (acres):	14.250						
Density (units/acre):	14.0						
Occ. At Time Of Survey	:95.0%						
Floors:	2						
Property Design:	Walk Up						
Exterior:	Siding						

Landlord Paid Utilities	Unit Amenities		Complex Amenit	ties
N Cable N Sewer	Y Refrigerator	N Fireplace	Y Pool	Y Laundry
N Electric N Trash	Y Range	Y Balcony/Patio	Y Clubhouse	N Det. Garages
- Gas N Water	N Microwave	N Att. Garage	N Tennis	Y Cov. Storage
	Y Dishwasher	N Carport	N Jacuzzi	N Open Storage
Tenant Paid Utilities	Y Garbage Disposal	N Basement	Y Fit. Center	N Car Wash
Y Cable Y Sewer	Y Air Conditioning	Y Ceiling Fans	Y Lake	N Elevators
Y Electric Y Trash	N Washer/Dryer	Y Vaulted Ceiling	N Gated	Y Playground
- Gas Y Water	Y W/D Hookups	N Security System	N Bus. Center	N Racquetball

Other Comments

Park Place is located on the north side of Colerain Road, west of Charlie Smith Sr Highway in St Mary's, Georgia. It is in southeastern Camden County. Two and three bedroom units have storage. Additional amenties include a grilling area, volleyball court, and dog park. Lease terms inlcude 3 to 13 months. Turnover is minimal.

Property Contact: Megan (912) 673-6001

General Data

Property Name:	Camelia Apts
Property Address:	5800 Altama Ave
City:	Brunswick
County:	Glynn
MSA:	Brunswick
State:	GA
Zip:	31525
Renter Segmentation:	General
Rent Structure:	Market Rate

Property Data

		Bedrooms	Baths	Type	Size (rsf)	Units	Rent	Rent/rsf
Year Built:	1990	1	1.0	Garden	690	40	\$570	\$0.83
Size (Number of Units):	111	2	1.5	Townhouse	1,032	53	\$670	\$0.65
Rentable Size (rsf):	104,886	3	1/2	Townhouse	1,255	18	\$775	\$0.62
Gross Size (gsf):	114,000							
Site Size (acres):	6.750							
Density (units/acre):	16.4							
Occ. At Time Of Survey	:99.0%							
Floors:	2							
Property Design:	Walk Up							
Exterior:	Brick							

Rent Comparable 2

Landlord Paid Utilities	Unit Amenities	Complex Amenities					
N Cable N Sewer	Y Refrigerator	N Fireplace		Y Pool	Y Laundry		
N Electric N Trash	Y Range	Y Balcony/Patio	-	Y Clubhouse	N Det. Garages		
- Gas N Water	N Microwave	N Att. Garage]	N Tennis	N Cov. Storage		
	Y Dishwasher	N Carport]	N Jacuzzi	N Open Storage		
Tenant Paid Utilities	N Garbage Disposal	N Basement]	N Fit. Center	N Car Wash		
Y Cable Y Sewer	Y Air Conditioning	N Ceiling Fans]	N Lake	N Elevators		
Y Electric Y Trash	N Washer/Dryer	N Vaulted Ceiling]	N Gated	N Playground		
- Gas Y Water	N W/D Hookups	N Security System]	N Bus. Center	N Racquetball		

Other Comments

Camelia Apartments is located on the east side of Altama Avenue, north of Glynnmarsh Drive in Brunswick, Georgia. It is in central Glynn County. Trash collection and pest control is billed to the tenants at an extra \$3-5 per month. The 3 bedroom units have 1 full bath and 2 half baths. Typical lease term is 1 year. Shorter lease terms are available with management consent. There is minimal turnover.

Property Contact: Kim - (912) 267-9994

General Data

Property Name:	Mission Forest
Property Address:	999 Mission Trace Dr
City:	Saint Marys
County:	Camden
MSA:	Not in a MSA
State:	GA
Zip:	31558
Renter Segmentation:	General
Rent Structure:	Market Rate



Property Data

		Bedrooms	s <u>Baths</u>	Type	Size (rsf)	Rent	Rent/rsf
Year Built:	1987	1	1.0	Garden	750	\$575	\$0.77
Size (Number of Units):	104	2	2.0	Garden	950	\$675	\$0.71
Rentable Size (rsf):	101,346						
Site Size (acres):	25.000						
Density (units/acre):	4.2						
Occ. At Time Of Survey	:99.0%						
Floors:	2						
Property Design:	Walk Up						
Exterior:	Siding						

Landlord Paid Utilities	Unit Amenities		Complex Amenit	ies
N Cable N Sewer	Y Refrigerator	N Fireplace	Y Pool	Y Laundry
N Electric Y Trash	Y Range	N Balcony/Patio	Y Clubhouse	N Det. Garages
- Gas N Water	N Microwave	N Att. Garage	N Tennis	N Cov. Storage
	Y Dishwasher	N Carport	N Jacuzzi	N Open Storage
Tenant Paid Utilities	Y Garbage Disposal	N Basement	N Fit. Center	N Car Wash
Y Cable Y Sewer	Y Air Conditioning	Y Ceiling Fans	N Lake	N Elevators
Y Electric N Trash	N Washer/Dryer	N Vaulted Ceiling	N Gated	Y Playground
- Gas Y Water	Y W/D Hookups	N Security System	N Bus. Center	N Racquetball

Other Comments

Mission Forest is located on the west side of Mission Trace Drive, south of Kings Bay Road in Saint Marys, Georgia. It is in southeastern Camden County. Section 8 vouchers are accepted, however no units are currently using them. Additional amenties include picnic area. Lease terms inlcude 6 months and 12 months. Turnover is minimal.

Property Contact: Maureen (912) 882-4444

General Data

Property Name:	Pelican Point
Property Address:	1 Pelican Point Dr
City:	Saint Marys
County:	Camden
MSA:	Not in a MSA
State:	GA
Zip:	31558
Renter Segmentation:	General
Rent Structure:	Market Rate



Property Data

		Bedrooms	<u>s Baths</u>	Type	Size (rsf)	Rent	Rent/rsf
Year Built:	1987	1	1.0	Garden	560	\$520	\$0.93
Size (Number of Units):	56	2	2.0	Garden	1,000	\$620	\$0.62
Rentable Size (rsf):	45,440						
Site Size (acres):	4.770						
Density (units/acre):	11.7						
Occ. At Time Of Survey	:100.0%						
Floors:	2						
Property Design:	Walk Up						
Exterior:	Siding						

Landlord Paid Utilities	Unit Amenities		Complex Amenit	ies
N Cable Y Sewer	Y Refrigerator	N Fireplace	N Pool	Y Laundry
N Electric Y Trash	Y Range	Y Balcony/Patio	N Clubhouse	N Det. Garages
- Gas N Water	N Microwave	N Att. Garage	N Tennis	N Cov. Storage
	Y Dishwasher	N Carport	N Jacuzzi	N Open Storage
Tenant Paid Utilities	N Garbage Disposal	N Basement	N Fit. Center	N Car Wash
Y Cable N Sewer	Y Air Conditioning	N Ceiling Fans	N Lake	N Elevators
Y Electric N Trash	N Washer/Dryer	N Vaulted Ceiling	N Gated	N Playground
- Gas Y Water	Y W/D Hookups	N Security System	N Bus. Center	N Racquetball

Other Comments

Pelican Pointe is located on the east of Martha Drive, north of Osborne Road in St. Mary's, Georgia. It is in southeastern Camden County. Additional amenties include a grilling area. Typical lease term is 1 year. Shorter lease terms are available with management consent. There is minimal turnover.

Property Contact: Kathy (912) 673-6301

General Data

Property Name:	Ingleside Park Apts
Property Address:	1078 Clarks Bluff Rd
City:	Kingsland
County:	Camden
MSA:	Not in a MSA
State:	GA
Zip:	31548
Renter Segmentation:	General
Rent Structure:	Market Rate



Property Data

		Bedrooms	s <u>Baths</u>	Type	Size (rsf)	Rent	Rent/rsf
Year Built:	1980	2	1.0	Garden	950	\$565	\$0.59
Size (Number of Units):	86	3	1.0	Garden	1,073	\$615	\$0.57
Rentable Size (rsf):	87,626						
Occ. At Time Of Survey	:95.0%						
Floors:	1						
Property Design:	Single Story						
Exterior:	Combination						

Landlord Paid Utilities	Unit Amenities		Complex Ameniti	es
N Cable N Sewer	Y Refrigerator	N Fireplace	N Pool	N Laundry
N Electric Y Trash	Y Range	N Balcony/Patio	N Clubhouse	N Det. Garages
- Gas N Water	N Microwave	N Att. Garage	N Tennis	N Cov. Storage
	Y Dishwasher	N Carport	N Jacuzzi	N Open Storage
Tenant Paid Utilities	N Garbage Disposal	N Basement	N Fit. Center	N Car Wash
Y Cable Y Sewer	Y Air Conditioning	Y Ceiling Fans	N Lake	N Elevators
Y Electric N Trash	N Washer/Dryer	N Vaulted Ceiling	N Gated	N Playground
- Gas Y Water	Y W/D Hookups	N Security System	N Bus. Center	N Racquetball

Other Comments

Ingleside Park Apartments are located on the north side of Vacuna Road, west of Clark Bluffs Road in Kingsland, Georgia. Lease terms inlcude 6 months and 12 months. Turnover is minimal.

Property Contact: Marci (912) 729-2751

Analysis

Hilltop Terrace Apartments - Phase I: The subject has 55-units, was built in 1979, and is in average physical and functional condition. It is more fully described and discussed in the <u>Property Description</u> section of the report. It is summarized below.

Hilltop Terrace Apartments - Property and Unit Amenity S									
Street Address	4059 Ma	rtin Luther King	g Boulev	ard	Year Buil	lt 1979		Floors	1
City	Kingslar	nd			Total Uni	ts 55		Occupancy	98.2%
<u>Unit Types</u>	<u># units</u>	Size (sf)	<u>.</u>		Utilities ((L-landlord, T-tena	ant, na-n	ot applicable)	
1 Bed, 1 Bath	10	667		Water	Sewer	Electric	Heat	Trash	Cable
2 Bed, 1 Bath	26	820		L	L	Т	Т	L	Т
3 Bed, 1 Bath	17	1,001							
2 Bed, 1 Bath (Manager's Unit)	1	848		Complex Am	e <u>nities (Y</u> /N	V)	-		
3 Bed, 1 Bath (Courtesy Officer)	1	1,001		Pool	Ν	Bus. Ctr.	Ν	Community Rm	Y
				Clubhouse	Ν	Laundry	Ν	Gated	N
				Tennis	Ν	Det. Garages	Ν	Car Wash	Ν
				Jacuzzi	Ν	Cov. Storage	N	Elevators	N
				Fit. Ctr	Ν	Open Storage	N	Playground	N
Unit Amenities (Y/N)									
Refrigerator	Y	Disposal	Ν	Fireplace	Ν	Central A/C	Y	Ceil. Fans	N
Range	Y	Double Sink	Y	Patio	Y	Wall A/C	N	Vlt Ceiling	N
Microwave	Ν	Fan Hood	Y	Balcony	Ν	W/D hk ups	Y	Sec Sys	Ν
Dishwasher	N	Att Garage	N	Bsmt	Ν	W/D	N	Storage	Y

During the renovations, microwaves and dishwashers will be added to each unit. In addition, a pavilion and playground will be added to the complex.

Market Rent Conclusions

		Unit Size	Adj. Monthly	/ Rent	Rent/sf	
As-Is	<i>1 Bed, 1 Bath</i> <i>Hilltop Terrace Apartments - Phase I</i> Comparable Properties average of comparables	667 560 - 750 675	\$546 -	\$600 \$734 \$602	\$0.73 -	\$0.90 \$1.05 \$0.90
As-Is	2 Bed, 1 Bath Hilltop Terrace Apartments - Phase I Comparable Properties average of comparables	820 950 - 1,032 976	\$564 -	\$635 \$785 \$634	\$0.56 -	\$0.77 \$0.83 \$0.65
As-Is	3 Bed, 1 Bath Hilltop Terrace Apartments - Phase I Comparable Properties average of comparables	1,001 1,073 - 1,255 1,143		\$760 \$910 \$762	\$0.58 -	\$0.76 \$0.83 \$0.67
As Ren.	<i>1 Bed, 1 Bath</i> <i>Hilltop Terrace Apartments - Phase I</i> Comparable Properties average of comparables	667 560 - 750 675	\$616 -	\$670 \$804 \$672	\$0.82 -	\$1.00 \$1.15 \$1.00
As Ren.	2 Bed, 1 Bath Hilltop Terrace Apartments - Phase I Comparable Properties average of comparables	820 950 - 1,032 976	\$634 -	\$705 \$804 \$704	\$0.63 -	\$0.86 \$0.90 \$0.72
As Ren.	3 Bed, 1 Bath Hilltop Terrace Apartments - Phase I Comparable Properties average of comparables	1,001 1,073 - 1,255 1,143		\$830 \$980 \$832	\$0.64 -	\$0.83 \$0.89 \$0.73

The chart above details the current (not renovated) and as renovated market-derived rents for the subject as well as the range of rents offered at the comparable properties.

Adjustments are made to the comparables for perceived, material differences. (For example, while a given comparable unit might be 3 square feet larger than a given subject unit, there is no material difference in the unit size, so no adjustment is warranted, nor made.) Adjustments are considered for property attributes such as location (specific or general), condition/street appeal, or complex amenities, as well as unit attributes such as unit size, configuration (number of bedrooms or bathrooms, style), utility payment structure, unit amenities, and any concessions. If no adjustment is made, it is because there is no perceived difference between the comparable and the subject.

The charts that follow detail the analysis, and show the adjustments considered appropriate.

Unrenovated Market Rent, 1 br-1 ba (667 sf)

The subject is comprised of 10 of these units. Comparable properties from the area are used to develop the unrenovated rent conclusion.

	Subject	Rent 1	Rent 2	Rent 3	Rent 4
Name	Hilltop Terrace Apartments - Phase I	Park Place	Camelia Apts	Mission Forest	Pelican Point
Address	4059 Martin Luther King Boulevard	11919 Colerain Rd	5800 Altama Ave	999 Mission Trace Dr	1 Pelican Point D
Unadjusted Rent	1055 Martin Bullet Hang Boulevard	\$776	\$570	\$575	\$520
Location					
Address	4059 Martin Luther King Boulevard	11919 Colerain Rd	5800 Altama Ave	999 Mission Trace Dr	1 Pelican Point D
City	Kingsland	Saint Marys	Brunswick	Saint Marys	Saint Marys
Population	17,285	18,236	15,133	18,236	18,236
•		Similar	Similar	Similar	Similar
		\$0	\$0	\$0	\$0
Year Built	1979	1988	1990	1987	1987
Condition/Street Appeal		Superior	Superior	Superior	Superior
		-\$5	-\$5	-\$5	-\$5
Unit Size (sf)	667	700	690	750	560
		Superior	Superior	Superior	Inferior
		-\$7	-\$5	-\$17	\$21
Bedrooms	1	1	1	1	1
		Similar	Similar	Similar	Similar
		\$0	\$0	\$0	\$0
Bathrooms	1.0	1.0	1.0	1.0	1.0
		Similar	Similar	Similar	Similar
		\$0	\$0	\$0	\$0
Utilities (who pays?)					
Heat	Tenant	Tenant	Tenant	Tenant	Tenant
Electric	Tenant	Tenant	Tenant	Tenant	Tenant
Water	Landlord	Tenant	Tenant	Tenant	Tenant
Sewer	Landlord	Tenant	Tenant	Tenant	Landlord
Trash	Landlord	Tenant	Tenant	Landlord	Landlord
Cable	Tenant	Tenant	Tenant	Tenant	Tenant
		Inferior	Inferior	Inferior	Inferior
		\$25	\$25	\$20	\$15
Unit Amenities	Ref, Range, A/C, Patio,	Ref, Range, DW, Disp,	Ref, Range, DW,	Ref, Range, DW,	Ref, Range, DW
	W/D HU, Storage	A/C, W/D HU, Bal/Pat,	A/C, Bal/Pat	Disp, W/D HU,	A/C, W/D HU,
		Vlt Ceil, Ceil Fans		A/C, Ceil. Fans	Bal/Pat
		Superior	Inferior	Superior	Similar
		-\$15	\$5	-\$5	\$0
Complex Amenities	Comm Rm	Pool, CH, Fit Ctr, Lake,	Pool, CH,	Pool, CH, Laundry,	Laundry,
		V-ball, Dog Prk, Laundry,	Laundry	Playground,	Grilling Area
		Playground, Gilling Area		Picnic Area	
		Superior	Superior	Superior	Superior
		-\$40	-\$10	-\$20	-\$5
Concessions	None	None	None	None	None
		\$0	\$0	\$0	\$0
Net Adjustment		<u>-\$42</u>	<u>\$10</u>	<u>-\$27</u>	<u>\$26</u>
Adjusted Rent		\$734	\$580	\$548	\$546
Market Rent Conclusion	\$600	7			

The comparables range in size from 560 sf to 750 sf. After making the adjustments considered appropriate, the rent range is \$546 to \$734. Central tendencies are \$602 (average) and \$564 (median). No one property stands out as being more comparable than another - no one comparable is physically close, and all were adjusted. A point value near the mid-point is reasonable. An as-is market rent of \$600/month is concluded to be appropriate.

As Renovated Market Rent, 1 br-1 ba (667 sf)

Comparable properties from the area are used to develop the as-renovated rent conclusion.

Name Address Unadjusted Rent	<u>Subject</u> Hilltop Terrace Apartments - Phase I 4059 Martin Luther King Boulevard	<u>Rent 1</u> Park Place 11919 Colerain Rd \$776	<u>Rent 2</u> Camelia Apts 5800 Altama Ave \$570	<u>Rent 3</u> Mission Forest 999 Mission Trace Dr \$575	<u>Rent 4</u> Pelican Point 1 Pelican Point D \$520
Location Address City Population	4059 Martin Luther King Boulevard Kingsland 17,285	11919 Colerain Rd Saint Marys 18,236 <i>Similar</i> \$0	5800 Altama Ave Brunswick 15,133 Similar \$0	999 Mission Trace Dr Saint Marys 18,236 Similar \$0	1 Pelican Point D Saint Marys 18,236 <i>Similar</i> \$0
Year Built Condition/Street Appeal	1979/2019R	1988 Inferior \$45	1990 Inferior \$45	1987 Inferior \$45	1987 Inferior \$45
Unit Size (sf)	667	700 Superior -\$7	690 Superior -\$5	750 Superior -\$17	560 Inferior \$21
Bedrooms	1	1 <i>Similar</i> \$0	1 <i>Similar</i> \$0	1 <i>Similar</i> \$0	1 <i>Similar</i> \$0
Bathrooms	1.0	1.0 <i>Similar</i> \$0	1.0 <i>Similar</i> \$0	1.0 <i>Similar</i> \$0	1.0 <i>Similar</i> \$0
Utilities (who pays?)					
Heat Electric	Tenant Tenant	Tenant Tenant	Tenant Tenant	Tenant Tenant	Tenant Tenant
Water Sewer	Landlord Landlord	Tenant Tenant	Tenant Tenant	Tenant Tenant	Tenant Landlord
Trash	Landlord	Tenant	Tenant	Landlord	Landlord
Cable	Tenant	Tenant <i>Inferior</i> \$25	Tenant Inferior \$25	Tenant Inferior \$20	Tenant <i>Inferior</i> \$15
Unit Amenities	Ref, Range, A/C, Patio, W/D HU, Storage, Micro, DW	Ref, Range, DW, Disp, A/C, W/D HU, Bal/Pat, Vlt Ceil, Ceil Fans Superior -\$5	Ref, Range, DW, A/C, Bal/Pat Inferior \$15	Ref, Range, DW, Disp, W/D HU, A/C, Ceil. Fans Inferior \$5	Ref, Range, DW A/C, W/D HU, Bal/Pat Inferior \$10
Complex Amenities	Comm Rm, Pavillion, Playground	Pool, CH, Fit Ctr, Lake, V-ball, Dog Prk, Laundry, Playground, Gilling Area Superior	Pool, CH, Laundry Similar	Pool, CH, Laundry, Playground, Picnic Area Superior	Laundry, Grilling Area Inferior
		-\$30	\$0	-\$10	\$5
Concessions	None	None \$0	None \$0	None \$0	None \$0
Net Adjustment		<u>\$28</u>	<u>\$80</u>	<u>\$43</u>	<u>\$96</u>
Adjusted Rent		\$804	\$650	\$618	\$616

The comparables range in size from 560 sf to 750 sf. After making the adjustments considered appropriate, the rent range is \$616 to \$804. Central tendencies are \$672 (average) and \$634 (median). No one property stands out as being more comparable than another - no one comparable is physically close, and all were adjusted. A point value near the mid-point is reasonable. An as-renovated market rent of \$670/month is concluded to be appropriate.

Unrenovated Market Rent, 2 br-1 ba (820 sf)

The subject is comprised of 26 of these units. Comparable properties from the area are used to develop the unrenovated rent conclusion.

	Subject	Rent 1	Rent 2	Rent 3	Rent 4	Rent 5
Name	Hilltop Terrace Apartments - Phase I	Park Place	Camelia Apts	Mission Forest	Pelican Point	Ingleside Park Apt
Address	4059 Martin Luther King Boulevard	11919 Colerain Rd	5800 Altama Ave	999 Mission Trace Dr	1 Pelican Point Dr	1078 Clarks Bluff I
Unadjusted Rent		\$846	\$670	\$675	\$620	\$565
ocation						
Address	4059 Martin Luther King Boulevard	11919 Colerain Rd	5800 Altama Ave	999 Mission Trace Dr	1 Pelican Point Dr	1078 Clarks Bluff I
City	Kingsland	Saint Marys	Brunswick	Saint Marys	Saint Marys	Kingsland
Population	17,285	18,236	15,133	18,236	18,236	17,285
		Similar	Similar	Similar	Similar	Similar
		\$0	\$0	\$0	\$0	\$0
Year Built	1979	1988	1990	1987	1987	1980
Condition/Street Appeal		Superior	Superior	Superior	Superior	Similar
Containon bir con rippetar		-\$5	-\$5	-\$5	-\$5	\$0
Unit Size (sf)	820	950	1,032	950	1,000	950
(int bize (a))	620	Superior	Superior	Superior	Superior	Superior
		-\$26	-\$42	-\$26	-\$36	-\$26
Bedrooms	2	2	2	2	2	2
Searooms	2	Similar	2 Similar	2 Similar	Similar	2 Similar
		Similar \$0				
			\$0	\$0	\$0	\$0
Bathrooms	1.0	1.0	1.5	2.0	2.0	1.0
		Similar	Superior	Superior	Superior	Similar
		\$0	-\$15	-\$25	-\$25	\$0
Utilities (who pays?)						
Heat	Tenant	Tenant	Tenant	Tenant	Tenant	Tenant
Electric	Tenant	Tenant	Tenant	Tenant	Tenant	Tenant
Water	Landlord	Tenant	Tenant	Tenant	Tenant	Tenant
Sewer	Landlord	Tenant	Tenant	Tenant	Landlord	Tenant
Trash	Landlord	Tenant	Tenant	Landlord	Landlord	Landlord
Cable	Tenant	Tenant	Tenant	Tenant	Tenant	Tenant
		Inferior	Inferior	Inferior	Inferior	Inferior
		\$30	\$30	\$25	\$15	\$25
Unit Amenities	Ref, Range, A/C, Patio,	Ref, Range, DW, Disp,	Ref, Range, DW,	Ref, Range, DW,	Ref, Range, DW,	Ref, Range, DW
	W/D HU, Storage	A/C, W/D HU, Bal/Pat,	A/C, Bal/Pat	Disp, W/D HU,	A/C, W/D HU,	A/C, W/D HU,
		Vlt Ceil, Ceil Fans, Storage	12 0, 2421 4	A/C, Ceil. Fans	Bal/Pat	Ceil Fans
		Superior	Inferior	Superior	Similar	Similar
		-\$20	\$5	-\$5	\$0	\$0
Complex Amenities	Comm Rm	Pool, CH, Fit Ctr, Lake,	Pool, CH,	Pool, CH, Laundry,	Laundry,	None
Complex rimenules	Comm Inn	V-ball, Dog Prk, Laundry,	Laundry	Playground,	Grilling Area	110116
			Launary		Gruung Ared	
		Playground, Gilling Area	C	Picnic Area	C	T. C.
		Superior	Superior	Superior	Superior	Inferior
		-\$40	-\$10	-\$20	-\$5	\$5
Concessions	None	None	None	None	None	None
		\$0	\$0	\$0	\$0	\$0
Net Adjustment		<u>-\$61</u>	-\$37	-\$56	-\$56	<u>\$4</u>
Adjusted Rent		\$785	\$633	\$619	\$564	\$569
Market Rent Conclusion	\$635	Г				

The comparables range in size from 950 sf to 1,032 sf. After making the adjustments considered appropriate, the rent range is \$564 to \$785. Central tendencies are \$634 (average) and \$619 (median). No one property stands out as being more comparable than another – no one comparable is physically close, and all were adjusted. A point value near the mid-point is reasonable. An as-is market rent of \$635/month is concluded to be appropriate.

As Renovated Market Rent, 2 br-1 ba (820 sf)

Comparable properties from the area are used to develop the as-renovated rent conclusion.

Name	<u>Subject</u> Hilltop Terrace Apartments - Phase I	Rent 1 Park Place	<u>Rent 2</u> Camelia Apts	<u>Rent 3</u> Mission Forest	<u>Rent 4</u> Pelican Point	<u>Rent 5</u> Ingleside Park Apt
Address Unadjusted Rent	4059 Martin Luther King Boulevard	11919 Colerain Rd \$846	5800 Altama Ave \$670	999 Mission Trace Dr \$675	1 Pelican Point Dr \$620	1078 Clarks Bluff R \$565
Location						
Address	4059 Martin Luther King Boulevard	11919 Colerain Rd	5800 Altama Ave	999 Mission Trace Dr		
City Population	Kingsland 17,285	Saint Marys 18,236	Brunswick 15,133	Saint Marys 18,236	Saint Marys 18,236	Kingsland 17,285
		Similar \$0	Similar \$0	Similar \$0	Similar \$0	Similar \$0
Year Built	1979/2019R	1988	1990	1987	1987	1980
Condition/Street Appeal		Inferior	Inferior	Inferior	Inferior	Inferior
		\$45	\$45	\$45	\$45	\$50
Init Size (sf)	820	950	1.032	950	1,000	950
	020	Superior	Superior	Superior	Superior	Superior
		-\$26	-\$42	-\$26	-\$36	-\$26
edrooms	2	2	2	2	2	2
eur ooms	2	Similar	Similar	Similar	Similar	Similar
		\$0	\$0	\$0	\$0	\$0
athrooms	1.0	1.0	1.5	2.0	2.0	1.0
athrooms	1.0	1.0 Similar	1.5 Superior	2.0 Superior	2.0 Superior	1.0 Similar
		\$0	-\$15	-\$25	-\$25	\$0
Itilities (who pays?)						
Heat	Tenant	Tenant	Tenant	Tenant	Tenant	Tenant
Electric	Tenant	Tenant	Tenant	Tenant	Tenant	Tenant
Water	Landlord	Tenant	Tenant	Tenant	Tenant	Tenant
Sewer	Landlord	Tenant	Tenant	Tenant	Landlord	Tenant
Trash	Landlord	Tenant	Tenant	Landlord	Landlord	Landlord
Cable	Tenant	Tenant Inferior	Tenant Inferior	Tenant Inferior	Tenant Inferior	Tenant Inferior
		\$30	\$30	\$25	\$15	\$25
Init Amenities	Ref, Range, A/C, Patio, W/D HU, Storage,	Ref, Range, DW, Disp, A/C, W/D HU, Bal/Pat,	Ref, Range, DW, A/C, Bal/Pat	Ref, Range, DW, Disp, W/D HU,	Ref, Range, DW, A/C, W/D HU,	Ref, Range, DW, A/C, W/D HU,
	Micro, DW	Vlt Ceil, Ceil Fans, Storage	10 C, Dust ut	A/C, Ceil. Fans	Bal/Pat	Ceil Fans
		Superior	Inferior	Inferior	Inferior	Inferior
		-\$10	\$15	\$5	\$10	\$10
Complex Amenities	Comm Rm, Pavillion, Playground	Pool, CH, Fit Ctr, Lake, V-ball, Dog Prk, Laundry,	Pool, CH, Laundry	Pool, CH, Laundry, Playground,	Laundry, Grilling Area	None
		Playground, Gilling Area Superior	Similar	Picnic Area Superior	Inferior	Inferior
		-\$30	\$0	-\$10	\$5	\$15
Concessions	None	None \$0	None \$0	None \$0	None \$0	None \$0
let Adjustment		<u>\$9</u>	\$33	<u>\$14</u>	\$14	\$74
djusted Rent		\$855	\$703	\$689	\$634	\$639
Market Rent Conclusion	\$705	1				

The comparables range in size from 950 sf to 1,032 sf. After making the adjustments considered appropriate, the rent range is 634 to 855. Central tendencies are 704 (average) and 689 (median). No one property stands out as being more comparable than another – no one comparable is physically close, and all were adjusted. A point value near the mid-point is reasonable. An as-renovated market rent of 705/month is concluded to be appropriate.

Unrenovated Market Rent, 3 br-1 ba (1,001 sf)

The subject is comprised of 18 of these units. Comparable properties from the area are used to develop the unrenovated rent conclusion.

Address 4059 Martin Luther King Boulevard 11919 Colerain Rd 5800 Altama Ave 1078 Clarks Bluff City Kingsland Saint Marys Branswick Kingsland Population 17.285 Similar Similar Similar Similar Similar Similar Similar Similar Condition/Street Appeal 1979 1988 1990 1980 Condition/Street Appeal 1979 1988 1990 1980 Condition/Street Appeal 1001 1,100 1,255 1,073 Superior Superior Superior Superior Superior Superior Tenant	Name Address Unadjusted Rent	<u>Subject</u> Hilltop Terrace Apartments - Phase I 4059 Martin Luther King Boulevard	<u>Rent 1</u> Park Place 11919 Colerain Rd \$975	<u>Rent 2</u> Camelia Apts 5800 Altama Ave \$775	<u>Rent 5</u> Ingleside Park Apts 1078 Clarks Bluff R \$615
Condition/Street AppealSuperiorSuperiorSuperiorSimilarSolution/Street Appeal1,0011,1001,2551,073Unit Size (sf)1,0011,1001,2551,073SuperiorSuperiorSuperiorSuperior-520-551-514Bedrooms333Bedrooms333Bathrooms1.02.01 Full, 2 Half1.0SuperiorHatTenantTenantTenantTenantTrashLandlordTenantTenantTenantCableTenantTenantTenantTenantInferiorInferiorSuperiorSuperiorSuperiorSuperiorSuperiorSuperiorSuperiorSuperiorSuperiorSuperiorCableTenantTenantTenantSuperiorSup	City	Kingsland	Saint Marys 18,236 <i>Similar</i>	Brunswick 15,133 Similar	Kingsland 17,285 <i>Similar</i>
Bedrooms 3 3 3 3 3 Bedrooms 3 3 3 3 Bedrooms 1.0 2.0 1Full, 2Half 1.0 Superior Similar Similar Similar 50 S0 Bathrooms 1.0 2.0 1Full, 2Half 1.0 Superior Superior Similar - S23 30 S0 Utilities (who pays?) Heat Tenant Tenant Tenant Tenant Tenant Tenant Electric Tenant Tenant Tenant Tenant Tenant Tenant Vater Landlord Tenant Tenant Tenant Tenant Tenant Sewer Landlord Tenant Tenant Tenant Tenant Tenant Sewer Landlord Tenant Tenant Tenant Tenant Tenant Sewer Landlord Tenant Tenant Tenant Tenant Inferior Superior S45 S40 Unit Amenities Ref, Range, A/C, Patio, W/D HU, Storage A/C, WD HU, Bal/Pat, A/C, Bal/Pat A/C, WD HU, VIt Ceil, Ceil Fans, Storage S45 S40 Complex Amenities Comm Rm Pool, CH, Fit Ctr, Lake, Pool, CH, None Superior Superior Superior Superior Superior S40 S5 S0 Concessions None None None None S0 S0 Net Adjustment S26 S46 S31		1979	Superior	Superior	Similar
SimilarSimilarSimilarSimilar $\$0$ $\$0$ $\$0$ $\$0$ $\$0$ $\$0$ $\$0$ 2.0 $\$1$ Ful, 2 Half 1.0 $\$0$ $$101$ $$1.0$ $\$0$ $\$0$ $$1.0$ $$1.0$ $\$0$ $\$0$ $$1.0$ $$1.0$ $\$0$ $$1.0$ $$1.0$ $$1.0$ $\$0$ $$1.0$ $$1.0$ $$1.0$ $\$0$ $$1.0$ $$1.0$ $$1.0$ $\$0$ $$1.0$ $$1.0$ $$1.0$ $\$0$ $$1.0$ </td <td>Unit Size (sf)</td> <td>1,001</td> <td>Superior</td> <td>Superior</td> <td>Superior</td>	Unit Size (sf)	1,001	Superior	Superior	Superior
$ \begin{array}{c c c c c c c c c c c c c c c c c c c $	Bedrooms	3	Similar	Similar	Similar
HeatTenantTenantTenantTenantTenantElectricTenantTenantTenantTenantTenantWaterLandlordTenantTenantTenantTenantSewerLandlordTenantTenantTenantTenantSewerLandlordTenantTenantTenantTenantCableTenantTenantTenantTenantTenantLandlordTenantTenantTenantTenantTenantCableTenantTenantTenantTenantTenantLandlordTenantTenantTenantTenantTenantLandlordTenantTenantTenantTenantTenantCableTenantTenantTenantTenantTenantLinit AmenitiesRef, Range, A/C, Patio, W/D HU, StorageRef, Range, DW, Disp, A/C, W/D HU, Bal/Pat, VIr Ceil, Ceil Fans, StorageRef, Range, DW, Ceil FansComplex AmenitiesComm RmPool, CH, Fit Ctr, Lake, V-ball, Dog Prk, Laundry, Playground, Gilling AreaSuperiorInferiorConcessionsNoneNoneSoSoSoSoConcessionsNoneNoneSoSoSoSoNet AdjustmentSoSoSoSoSoSo	Bathrooms	1.0	Superior	Superior	Similar
ElectricTenantTenantTenantTenantTenantWaterLandlordTenantTenantTenantTenantSewerLandlordTenantTenantTenantTenantTrashLandlordTenantTenantTenantTenantCableTenantTenantTenantTenantTenantUnit AmenitiesRef, Range, A/C, Patio, W/D HU, StorageRef, Range, DW, Disp, A/C, W/D HU, Bal/Pat, VIt Ceil, Ceil Fans, StorageRef, Range, DW, A/C, Bal/Pat, StoRef, Range, DW, A/C, W/D HU, Ceil FansComplex AmenitiesComm RmPool, CH, Fit Ctr, Lake, V-ball, Dog Prk, Laundry, Playground, Gilling AreaNoneConcessionsNoneNoneSoSoNote AdjustmentNoneSoSoSoWet AdjustmentSoSoSoSo		_	_	_	_
WaterLandlordFenantTenantTenantSewerLandlordTenantTenantTenantTenantTrashLandlordTenantTenantTenantTenantCableTenantTenantTenantTenantTenantCableTenantTenantTenantTenantTenantUnit AmenitiesRef, Range, A/C, Patio, W/D HU, StorageRef, Range, DW, Disp, A/C, W/D HU, Bal/Pat, V/C eil/ Ceil Fans, StorageRef, Range, DW, Ceil Fans, StorageRef, Range, DW, Ceil Fans, StorageComplex AmenitiesComm RmPool, CH, Fit Ctr, Lake, V-ball, Dog Prk, Laundry, Playground, Gilling AreaSuperiorInferior StoreConcessionsNoneNoneStoreStoreStoreNoneNoneStoreStoreStoreStoreSuperiorSuperiorSuperiorInferiorStoreSuperiorSuperiorSuperiorSuperiorStoreSuperiorSuperiorSuperiorStoreStoreConcessionsNoneNoneStoreStoreSuperiorStoreStoreStoreStoreSuperiorStoreStoreStoreStoreConcessionsNoneNoneStoreStoreSuperiorStoreStoreStoreStoreSuperiorStoreStoreStoreStoreSuperiorStoreStoreStoreStoreSuperiorStoreStoreStoreSto					
Sewer TrashLandlord LandlordTenantTenantTenantTenantCableTenantTenantTenantTenantTenantTenantInferior \$45Inferior \$45Inferior \$45Inferior \$45Inferior \$45Ref. Range, DW, A/C, Bal/Pat, VIT Ceil, Ceil, Fans, StorageRef. Range, DW, A/C, Bal/Pat, VIT Ceil, Ceil Fans, StorageRef. Range, DW, A/C, Bal/Pat, VIT Ceil, Ceil Fans, StorageInferior \$5Similar \$00Complex AmenitiesComm RmPool, CH, Fit Ctr, Lake, V-ball, Dog Prk, Laundry, Playground, Gilling Area \$10Superior \$10Superior \$20Inferior \$5Inferior \$00ConcessionsNoneNoneNone \$00S0\$00\$31					
Trash CableLandlordTenantTenantLandlordCableTenantTenantTenantTenantTenantInferior \$45Inferior \$45\$45\$40Unit AmenitiesRef, Range, A/C, Patio, W/D HU, StorageRef, Range, DW, Disp, A/C, W/D HU, Bal/Pat, VIt Ceil, Ceil Fans, StorageRef, Range, DW, A/C, Bal/Pat, VIt Ceil, Ceil Fans, StorageRef, Range, DW, A/C, W/D HU, SuperiorRef, Range, DW, A/C, W/D HU, Bal/Pat, VIt Ceil, Ceil Fans, StorageRef, Range, DW, A/C, W/D HU, Bal/Pat, VIt Ceil, Ceil Fans, StorageRef, Range, DW, A/C, W/D HU, Bal/Pat, SuperiorRef, Range, DW, A/C, W/D HU, StorageRef, Ra					
CableTenantTenantTenantTenantTenantInferiorInferiorInferiorInferiorS45S40Unit AmenitiesRef, Range, A/C, Patio, W/D HU, StorageRef, Range, DW, Disp, A/C, W/D HU, Bal/Pat, VIt Ceil, Ceil Fans, StorageRef, Range, DW, A/C, W/D HU, Bal/Pat, VIt Ceil, Ceil Fans, StorageRef, Range, DW, A/C, W/D HU, Ceil Fans, Storage </td <td></td> <td></td> <td></td> <td></td> <td></td>					
W/D HU, Storage A/C, W/D HU, Bal/Pat, A/C, Bal/Pat A/C, W/D HU, VIt Ceil, Ceil Fans, Storage Ceil Fans Superior Inferior Similar -\$20 \$5 \$0 Complex Amenities Comm Rm Pool, CH, Fit Ctr, Lake, Pool, CH, None V-ball, Dog Prk, Laundry, Laundry Playground, Gilling Area Superior Superior Inferior -\$40 -\$10 \$5 Concessions None None None \$0 \$0 \$0 \$0	Cable	Tenant	Inferior	Inferior	Inferior
V-ball, Dog Prk, Laundry, Playground, Gilling AreaLaundry Playground, Gilling AreaSuperiorSuperiorSuperior-\$40-\$10\$5ConcessionsNoneNoneNone\$0\$0\$0\$0Net Adjustment-\$65-\$46\$31	Unit Amenities		A/C, W/D HU, Bal/Pat, Vlt Ceil, Ceil Fans, Storage Superior	A/C, Bal/Pat Inferior	Ceil Fans Similar
None None None None \$0 \$0 \$0 \$0 Net Adjustment - <u>\$65</u> - <u>\$46</u> <u>\$31</u>	Complex Amenities	Comm Rm	V-ball, Dog Prk, Laundry, Playground, Gilling Area Superior	Laundry Superior	Inferior
\$0 \$0 \$0 Net Adjustment - <u>\$65</u> - <u>\$46</u> <u>\$31</u>			-\$40	-\$10	\$5
		None			\$0
Adjusted Rent \$910 \$729 \$646	Net Adjustment		<u>-\$65</u>	<u>-\$46</u>	<u>\$31</u>
	Adjusted Rent		\$910	\$729	\$646

The comparables range in size from 1,073 sf to 1,255 sf. After making the adjustments considered appropriate, the rent range is \$646 to \$910. Central tendencies are \$762 (average) and \$729 (median). No one property stands out as being more comparable than another – no one comparable is physically close, and all were adjusted. A point value near the mid-point is reasonable. An as-is market rent of \$760/month is concluded to be appropriate.

As Renovated Market Rent, 3 br-1 ba (1,001 sf)

Comparable properties from the area are used to develop the as-renovated rent conclusion.

Name Address Unadjusted Rent	<u>Subject</u> Hilltop Terrace Apartments - Phase 4059 Martin Luther King Boulevar	<u>Rent 1</u> Park Place 11919 Colerain Rd \$975	<u>Rent 2</u> Camelia Apts 5800 Altama Ave \$775	<u>Rent 5</u> Ingleside Park Apts 1078 Clarks Bluff Ro \$615
Location Address City Population	4059 Martin Luther King Boulevar Kingsland 17,285	11919 Colerain Rd Saint Marys 18,236 <i>Similar</i> \$0	5800 Altama Ave Brunswick 15,133 <i>Similar</i> \$0	1078 Clarks Bluff Ro Kingsland 17,285 Similar \$0
Year Built Condition/Street Appeal	1979/2019R	1988 Inferior \$45	1990 Inferior \$45	1980 Inferior \$50
Unit Size (sf)	1,001	1,100 <i>Superior</i> -\$20	1,255 <i>Superior</i> -\$51	1,073 <i>Superior</i> -\$14
Bedrooms	3	3 Similar 0	3 Similar 0	3 Similar 0
Bathrooms	1.0	2.0 Superior -\$25	1 Full, 2 Half <i>Superior</i> -\$30	1.0 <i>Similar</i> \$0
Utilities (who pays?)	_			
Heat	Tenant	Tenant	Tenant	Tenant
Electric	Tenant Landlord	Tenant	Tenant Tenant	Tenant
Water Sewer	Landlord	Tenant Tenant	Tenant	Tenant Tenant
Trash	Landlord	Tenant	Tenant	Landlord
Cable	Tenant	Tenant	Tenant	Tenant
Cable	renant	Inferior \$45	Inferior \$45	Inferior \$40
Unit Amenities	Ref, Range, A/C, Patio, W/D HU, Storage, Micro, DW	Ref, Range, DW, Disp, A/C, W/D HU, Bal/Pat, Vlt Ceil, Ceil Fans, Storage Superior -\$10	Ref, Range, DW, A/C, Bal/Pat Inferior \$15	Ref, Range, DW, A/C, W/D HU, Ceil Fans Inferior \$10
Complex Amenities	Comm Rm, Pavillion, Playground	Pool, CH, Fit Ctr, Lake, V-ball, Dog Prk, Laundry, Playground, Gilling Area	Pool, CH, Laundry	None
		Superior -\$30	Similar \$0	Inferior \$15
Concessions	None	None \$0	None \$0	None \$0
Net Adjustment		<u>\$5</u>	<u>\$24</u>	<u>\$101</u>
Adjusted Rent		\$980	\$799	\$716
Market Rent Conclusion	\$830			

The comparables range in size from 1,073 sf to 1,255 sf. After making the adjustments considered appropriate, the rent range is \$716 to \$980. Central tendencies are \$832 (average) and \$799 (median). No one property stands out as being more comparable than another – no one comparable is physically close, and all were adjusted. A point value near the mid-point is reasonable. An as-renovated market rent of \$830/month is concluded to be appropriate.

Market Vacancy Conclusion

Five market rate properties have been detailed. There are relatively few market rate rent comparables. Occupancy of the comparable properties ranges from 95.0%-100.0%.

Name	Location	<u>Total Units</u>	Occ.	Vacancy
Hilltop Terrace Apartments - Phase I	4059 Martin Luther King Boulevard	55	98.2%	1.8%
Park Place	11919 Colerain Rd	200	95.0%	5.0%
Camelia Apts	5800 Altama Ave	111	99.0%	1.0%
Mission Forest	999 Mission Trace Dr	104	99.0%	1.0%
Pelican Point	1 Pelican Point Dr	56	100.0%	
Ingleside Park Apts	1078 Clarks Bluff Rd	86	95.0%	5.0%
	Minimum		95.0%	
	Maximum		100.0%	5.0%
	Totals and average (excluding subject)	557	97.1%	2.9%

The subject has historically operated as a government subsidized property. Most of the units are available for rental assistance, with the tenant paying 30% of their income towards the rent figure. Historic vacancy at Hilltop Terrace Apartments - Phase I has been low. When inspected, there was 1 vacant unit.

Therefore, in recognizing the economic benefit due to the governmental assistance as well as historic vacancy, a vacancy below 5% is reasonable when developing the value opinions for the **restricted rent** scenarios. However, additional consideration is given the possible uncertainty of increased vacancy when considering the **prospective restricted** valuation as a function of the as renovated rent conclusions.

After consideration of the market vacancy and the area supply/demand components, the following vacancy conclusions are drawn:

Value 1, as conventional or unrestricted -5% Value 2-RD, subject to restricted rents within 7 CFR Part 3560.752(b)(1)(i) - 3% Value 3, prospective, subject to restricted rents - 3% Value 4, prospective, as conventional or unrestricted - 5%

Property Description

This section will present a description of the physical and economic characteristics of the site and building improvements. The description is based upon an inspection of the property, discussions with local municipal authorities, and data provided by the client and management.

General Location

The subject is located on the north side of Martin Luther King Boulevard about 2 miles northeast of downtown Kingsland. The property is in Camden County. Kingsland is located in southeast Georgia. The property has an address of 4059 Martin Luther King Boulevard, Kingsland, Georgia. The maps in the preceding section show the property's location.

Access, Ingress, Egress, Visibility

Overall, access is average from both a neighborhood (local) perspective, as well as a macro (regional) perspective. Ingress/egress to the property is from Martin Luther King Boulevard. The ingress and egress attributes are average. Visibility to the subject is considered average.

History of the Property

According to public records, the subject is owned by Colerain Ltd., LP. The current owner has owned the property for more than 3 years. The property is part of a portfolio of apartment properties in Georgia that are to transfer ownership in the near term. While the sale price is in the final stages of negotiation, the price is expected to be about \$1,304,522. The transfer is assumed to be between related parties and not one that is considered to be arms-length. As the transfer is presumably not arms-length, no credence is given to this purchase price when determining the said values of the subject property. Subsequent to the sale, ownership plans to renovate the subject with funding from a combination of mortgage monies, sale proceeds of Section 42 Low Income Housing Tax Credits, and equity. Following the acquisition the existing Section 515 loan will remain at the property. (The loan is expected to be restated under new rates and terms.) The developer estimates the renovation cost to be about \$33,508 per unit, or about \$1,842,925. Renovations will be extensive and will include interior unit renovation as well as exterior unit renovation. It is expected that the air conditioning units will be replaced, windows will be repaired/replaced, new roofs will be installed, parking areas will be repaired, and kitchens and bathrooms will be updated as needed. Microwaves and dishwashers will be added to each unit. In addition, a pavilion and playground will be added to the complex.

Fair Housing

There are no known violations of the Fair Housing Act of 1988, Section 504 of the Rehabilitation Act of 1973, and the Americans with Disabilities Act of 1990. There are 3 units that are UFAS (Uniform Federal Accessibility Standards) accessible, 1 unit that is equipped for the sight/hearing impaired and 5 ADA (Americans with Disabilities Act) parking spaces at the subject. Note: The appraisers are not experts in such matters. It is assumed that fair housing practices are implemented at the subject. The user of the report is instructed to seek the advice of an expert if further questions arise pertaining to fair housing issues.

Easements

No detrimental easements that would substantially deter development are known to exist. Others, such as utility easements, allow for development of the site and are considered beneficial to the tract.

Environmental Hazards

Soil conditions are assumed to be adequate. The site appears to be well drained. No engineering or soil testing has been performed to the knowledge of the appraisers, and no further conclusion as to the condition of the foundation or soil condition is made. There is no reason to suspect that hazardous materials are on the property such as discolored vegetation, oil residue, asbestos-containing materials, and lead-based paint. Note: The appraisers are not experts in environmental matters. It is assumed that the site is clean from an environmental standpoint. The user of the report is instructed to seek the advice of an expert if further questions arise pertaining to environmental issues.

Third Party Reports

No third party reports (such as market studies, environmental or physical condition) have been reviewed, and, unless noted, no warranty is made for any such reports that may exist.

Topography

The topography at the site is gently level.

Flood Plain

According to FEMA's flood insurance rate map community panel number 13039C0383F, dated December 16, 2008, the subject is located in Zone X. Zone X is identified as not being in a flood plain.

<u>Zoning</u>

The property is zoned R3. According to local government officials, the current use is a legal, conforming use under this zoning classification and if damaged or destroyed the improvements could be rebuilt.

Utilities

The subject site is serviced by the following utilities (the payor of the utilities is also shown):

Utility Details Hilltop Terrace Apartments -	Phase I
<u>Service</u> Heat Electric Water	<u>Paid by</u> Tenant Tenant Landlord
Sewer Trash Cable Source: <i>Management</i>	Landlord Landlord Tenant

Improvements

The subject improvements include a 55-unit apartment complex (housed in 13 single-story buildings). The improvements were initially developed in 1979.

The buildings have a poured concrete foundation. The buildings have a brick exterior, and a pitched roof covered with shingles.

Each unit has a living room/living area, kitchen, one, two, or three bedrooms, and one bathroom. The floors in the units are a combination of carpet and tile. Windows are double hung. Exterior doors are metal; interior doors are hollow core wood. Interior walls are painted drywall; ceilings are painted drywall. Ceiling height is generally 8 feet. Hot water is supplied via individual water heaters. Each unit includes a washer/dryer hook-up.

Kitchens have vinyl flooring. They are equipped with a refrigerator, double sink, fan hood, and range.

Each unit has an individual forced air furnace. The units have central air conditioning. The units have battery powered and hard wired smoke alarms.

Property amenities include a laundry room and community room. While not a property amenity per se, the units have a small enclosed storage room to the rear of the units off of the patio.

Parking areas are in average condition. There appears to be sufficient parking for the property. Overall parking at the subject is adequate.

Unit Mix

The composition of the property is shown in the chart below.

Hilltop Terrace Apartmo Unit Mix	ents - I	Phase I			
	Total	% of	Vacant		
Description	Units	total units	Units	Size (sf)	1 Bed
1 Bed, 1 Bath	10	18%	0	667	3 Bed
2 Bed, 1 Bath	26	47%	1	820	
3 Bed, 1 Bath	17	31%	0	1,001	
2 Bed, 1 Bath (Manager's Unit)	1	2%	0	848	
3 Bed, 1 Bath (Courtesy Officer)	1	2%	0	1,001	2 Bed
Overall Totals/Averages	55	100%	1	46,856	49%
Source: Property Management					

Physical and Functional Condition

The improvements were completed in 1979 and renovated periodically over time. The property has been maintained on an as needed basis.

The total building size is 47,669 sf. This is the sum of the apartment units (1 Bedroom - 667 sf/unit * 10 units - 6,670 sf plus 2 Bedroom - 820 sf/unit * 26 units - 21,320 sf plus 3 Bedroom - 1,001 sf/unit * 18 units - 18,018 sf plus 2 Bedroom (Manager's Unit) - 848 sf/unit * 1 unit - 848 sf) plus the office/laundry/maintenance/community room (813 sf).

A major renovation is planned for the property improvements. Preliminary plans, completed by Wallace Architects, LLC, are include in the addendum of the report. Per the client, finalized plans will be provided to Rural Development and DCA for review and approval separately. Planned renovations include replacement of all existing flooring, replacement of kitchen cabinets and countertops, replacement of existing kitchen appliances, plumbing fixtures, lighting fixtures, bathroom cabinets and countertops, HVAC, repainting, re-roofing (new shingles), as well as exterior upgrades and improvements, and re-paving and re-striping of drive and parking areas. Microwaves and dishwashers will be added to each unit. In addition, a pavilion and playground will be added to the complex. Furthermore, all Section 504 accessibility issues will be addressed and corrected as appropriate. The renovation is expected to cost about \$33,508 per unit, or about \$1,842,925.

Upon completion of the renovations, the property's marketability, overall quality, and aesthetic appeal will be increased and enhanced. Following the renovations, the subject is projected to have a remaining economic life – assuming normal maintenance and repairs - of 60 years. If the property were not renovated, the remaining economic life (the "remaining economic life") is estimated at 30 years.

Current Rent Parameters/Rent Roll

The chart below illustrates the current rent parameters. As has been discussed, there are LIHTC restrictions applicable to the units at the property. The market rent conclusion for the one bedroom unit is near the maximum LIHTC rent figure. The market rent conclusion for the two and three bedroom units are below the maximum LIHTC rent figure. The as-renovated market rent conclusions for the one and three bedroom units are well above the maximum LIHTC rent figure. The as-renovated market rent conclusion for the two bedroom unit is below the maximum LIHTC rent figure. The as-renovated market rent conclusion for the two bedroom unit is below the maximum LIHTC rent figure.

ent Parameters	Total	% of	Vacant	% of		Total	Basic	Note	Gross	Utility	Net		CRCU
	Units	total	Units	unit type	Size (sf)	Size (sf)	Rent	Rent	LIHTC	2	LIHTC	As-Is As-	
Bed, 1 Bath	10	18%	0	0%	667	6,670	\$408	\$568	\$700	\$98	\$602	\$600	\$67
Bed, 1 Bath	26	47%	1	4%	820	21,320	\$439	\$625	\$840	\$99	\$741	\$635	\$70
Bed, 1 Bath	17	31%	0	0%	1,001	17,017	\$461	\$677	\$970	\$150	\$820	\$760	\$83
Bed, 1 Bath (Manager's Unit)	1	2%	0	0%	848	848			No	n-Revenu	e	Non-Re	evenue
Bed, 1 Bath (Courtesy Officer)	1	2%	0	0%	1,001	1,001			No	n-Revenu	e	Non-Re	evenue
Overall Totals/Averages	55	100%	1	2%	852	46,856							

Operating History

The chart below shows the recent operating history for the subject. Repairs and maintenance expenses also include capital improvements.

Operating History	ts - Phase I			55	units					
Revenue	<u>2013</u>	Per Unit	<u>2014</u>	Per Unit	2015	Per Unit	2016 Budget	Per Unit	2017 Budget	<u>Per Unit</u>
Apartment Rental Income	272,149	4,948	271,002	4,927	267,579	4,865	272,172	4,949	272,172	4,949
Plus: Other Income	6,688	122	4,064	74	3,033	55	2,847	52	2,565	47
Effective Gross Income	278,837	5,070	275,066	5,001	270,612	4,920	275,019	5,000	274,737	4,995
Operating Expenses										
Real Estate Taxes	12,570	229	11,615	211	9,418	171	11,494	209	11,251	205
Insurance	18,378	334	20,938	381	22,010	400	24,657	448	40,662	739
Repairs & Maintenance	28,488	518	30,133	548	17,556	319	65,285	1,187	32,950	599
General & Administrative	9,216	168	10,128	184	11,593	211	10,344	188	11,014	200
Management Fees	28,213	513	28,124	511	29,118	529	29,892	543	31,164	567
Utilities										
Electric	7,603	138	6,710	122	5,932	108	6,960	127	6,960	127
Water/Sewer	41,753	759	40,543	737	30,593	<u>556</u>	34,080	<u>620</u>	25,200	<u>458</u>
Total Utilities	49,356	897	47,253	859	36,525	664	41,040	746	32,160	585
Payroll	45,355	825	43,111	784	52,521	955	52,831	961	53,064	965
Marketing	<u>35</u>	<u>1</u>	<u>50</u>	<u>1</u>	<u>87</u>	<u>2</u>	410	<u>7</u>	315	<u>6</u>
Total Expenses	191,611	3,484	191,352	3,479	178,827	3,251	235,953	4,290	212,580	3,865
operating expense ratio		68.7%		69.6%		66.1%		85.8%		77.4%
Net Operating Income	87,226	1,586	83,713	1,522	<i>91,785</i>	1,669	39,066	710	62,157	1,130

While individual line items will vary depending upon the specific valuation developed later in the report, the following generally holds true:

Comment

The effective gross income, which is comprised primarily of apartment rent, should be above historic levels. The apartment rent will be constrained by market rent levels.

The total operating expense estimate will be less than historic primarily due to reduced Repairs & Maintenance, General & Administrative, Management Fee, and Payroll expenses. The Marketing expense will be higher than historic, and there will be an explicit Reserve expense.

The effective gross income, which is comprised primarily of apartment rent, should be above historic levels. The apartment rent will be constrained by basic rent levels.

The total operating expense estimate will be similar to historic expenses at the subject. There will be an explicit Reserve expense.

Value 2-RD	
Market value, subje	ect to restricted rents

Interest Appraised

Market value, unrestricted rents

Value 1

<i>Value 3</i> Prospective, subject to restricted rents.	The effective gross income, which is comprised primarily of apartment rent, should be above historic levels. The apartment rent will recognize the economic benefits of the renovation as the units will be in better physical (and functional) condition. The apartment rent will be constrained by the lesser of market rent or LIHTC constraints
	With respect to operating expense line items, Real Estate Taxes, Insurance, General & Administrative, Management Fee, Utilities, and Marketing should be near historic. Repairs & Maintenance should be lower due to the renovations. Payroll should also be lower, also due to the renovation. An explicit Reserve will be recognized.
<i>Value 4</i> Prospective, as conventional or unrestricted.	The effective gross income, which is comprised primarily of apartment rent, should be above historic levels. The apartment rent will recognize

The total operating expense estimate should be lower due to renovation (reduced Repairs & Maintenance as well as Payroll) as well as reduced General & Administrative and Management expenses. The Marketing expense should be higher than historic, and there will be an explicit Reserve expense.

the economic benefits of the renovation as the units will be in better physical (and functional) condition. The apartment rent will based on the

(prospective) market rent figures.

Real Estate Taxes and Assessments

The chart below shows the tax details. The assessor's land and improvement values are shown for informational purposes only. Actual land sales are used in order to develop the value of the subject's site while <u>Marshall Valuation</u> service has been used to develop the replacement cost of the improvements.

Real Estate Taxes Hilltop Terrace Apartn	nents - Phase I	
Parcel Number		094 001B
	Appraised	Assessed
Land	\$150,000	\$60,000
Improvements	608,651	243,460
Total	758,651	303,460
Real Estate Taxes		\$9,289
Taxes/unit		\$169
Source: County Auditor	r.	

The chart below shows the recent assessed values and taxes for the subject for the past few years.

Real Estate Hilltop Ter	e Taxes rrace Apartments - Phase I			
	Auditors Appraised Values	Assessed Values	Annual	Tax
Year	Land Building Total	Land Building Total	Taxes	Rate
2016	150,000 608,651 758,651	60,000 243,460 303,460	9,289	30.61029
2015	150,000 608,651 758,651	60,000 243,460 303,460	9,001	29.66124
2014	146,250 629,380 775,630	58,500 251,752 310,252	9,162	29.53083
2013	68,309 820,613 888,922	27,324 328,245 355,569	9,963	28.01988
Source: (County Auditor			

The following chart notes area tax comparables. The reader is referred to the assessed value per unit column, which is the best indicator of comparability. Properties with higher real estate taxes per unit than others also have higher assessed values per unit than others. The tax comparables confirm the reasonableness of the real estate taxes.

Hilltop Terrace Apartments - Pl Tax Comparables	nase I								
		Effective			Taxes/	Land	Improvements	Total	Assessed
Name/Location	Parcel #	Millage	Units 1	RE Taxes	unit	Assessed Value	Assessed Value	Assessed Value	Value/unit
Hilltop Terrace Apartments - Phase I 4059 Martin Luther King Boulevard	094 001B	30.6103	55	9,289	169	60,000	243,460	303,460	5,517
Kings Landing Apts 935 S Grove Blvd, Kingsland	095000022A	30.6109	48	9,806	204	33,600	286,744	320,344	6,674
Camden Way Apts 145 N Gross Rd, Kingsland	107000016	29.9396	118	24,312	206	163,636	648,398	812,034	6,882
Pine Haven Apts 803 S Satilla St, Kingsland	K310050007	29.9387	27	4,996	185	20,000	146,874	166,874	6,181
Colerain Oaks Apts 306 Ryan Dr, St. Mary's	1210000006	29.9408	202	9,779	48	191,760	134,851	326,611	1,617
Source: Crown Appraisal Group									

Highest and Best Use

Highest and best use is defined in <u>The Appraisal of Real Estate</u>, 14th Edition, Appraisal Institute, as follows:

...the reasonably probable and legal use of vacant land or an improved property that is physically possible, appropriately supported, and financially feasible, and that results in the highest value.

Some of the more germane comments from this publication regarding highest and best use are noted in the following bullet points:

- If, however, the market value of the property with the existing improvements is greater than the market value of the land as though vacant less costs to demolish the existing improvements, then the highest and best use of the property as improved is to keep the improvements for residential or commercial use.
- The use that a site or improved property is put to until it is ready for its highest and best use has traditionally been known as the interim use. An interim use is not the highest and best use of the property at the present time, and it should not be represented as the subject property's current highest and best use. Rather, the current highest and best use of a property with an interim use would be to leave the property as is until land value rises to a level for modification of the interim use (or demolition of the improvements and redevelopment for some other use) is financially feasible.
- These criteria [legally permissible, physically possible, financially feasible, maximally productive] are generally considered sequentially.

After consideration of the data, the following conclusions are drawn:

As If Vacant:

Physically Possible Uses:	Physical constraints include site area, shape, and adjacent uses. The site has all public utilities available. Noted easements are typical, and soil conditions are assumed to be adequate. There are acceptable access and visibility attributes. Based on location and site constraints, the most probable physically possible uses would be an intensive use. The existing improvements are such a use, and effectively utilize the site.
Legally Permissible Uses:	According to government officials, the current multi-family use is a permissible use.
Financially Feasible Uses:	The subject has a good location and is convenient to major traffic arteries. The surrounding area has been developed with a number of properties, including single-family residential properties, multi-family properties, retail properties, office and institutional uses (churches, schools, parkland). The residential users in the immediate area appear to have met with market acceptance. If vacant, a similar use is appropriate. The existing improvements develop a return in excess of that if the property were not improved.

Conclusion/Maximum Productivity: Of those uses that are physically possible, legally permissible, and financially supported, a residential development is concluded to be the highest and best use of the site as if vacant. Given the area demographics, development should not be speculative – rather, development should only occur with an identified end user in place.

As Improved:

Physically Possible Uses:	The presence of the improvements demonstrate their physical possibility.
Legally Permissible Uses:	The current multi-family use is a permissible use.
Financially Feasible Uses:	As is shown in the valuation, the existing improvements develop a return well in excess of that if the property were not improved.

Conclusion/Maximum Productivity: The existing improvements are considered to be financially feasible. The chart below demonstrates that the proposed renovation is appropriate and financially viable – when considering the inclusion of the additional value from the interest credit subsidy and LIHTC. As shown, the sum of the prospective market value, interest credit values, and LIHTC values are in excess of the property's as is value plus renovation costs. Therefore, the proposed renovations provide a higher return to the property than if the property were not renovated, and the highest and best as improved is concluded to be with the renovations made to the property. There are no negative market trends that would influence the value of the property.

nitial Test of Financial Feasibility	
Value 3, prospective, subject to restricted rents	\$3,990,000
Value 1, as-is, as conventional or unrestricted	<u>\$3,065,000</u>
Incremental difference	\$925,000
Renovation Cost	\$1,842,925
Benefit (cost) of renovating before consideration of other benefits	-\$917,925
Other Benefits	
Value 5 Interest Credit Subsidy Value from assuming the existing 515 Loan)	\$560,000
Value 6 LIHTC Value	<u>\$983,998</u>
Value of additional benefits of renovation	\$1,543,998
Net benefits, or added value, of renovation	\$626,073
nitial Test of Financial Feasibility	
Value 3, prospective, subject to restricted rents	\$3,990,000
Value 2-RD, as-is, subject to restricted rents	<u>\$730,000</u>
Incremental difference	\$3,260,000
Renovation Cost	<u>\$1,842,925</u>
	\$1,417,075
Benefit (cost) of renovating before consideration of other benefits	
Benefit (cost) of renovating <i>before</i> consideration of other benefits	
	\$560,000
Other Benefits	\$560,000 <u>\$983,998</u>

These thoughts are carried to the <u>Valuation</u> section.

Valuation

The valuation process involves the gathering of data in order to develop opinions of value for the subject. A number of value opinions are provided; the value opinions are identified and the applicable approaches to value are also identified.

<i>Value 1</i> as conventional or unrestricted	The income capitalization and sales comparison approaches are used.
	Comment: market-based rent, market-based vacancy, market-based operating expenses, market-based overall rate used.
<i>Value 2-RD</i> subject to restricted rents	The income capitalization approach is used. <i>Comment: basic rent, historic vacancy, historic expenses,</i> <i>market-based overall rate (with recognition of "safeness" of</i> <i>RA units) used.</i>
<i>Value 3</i> prospective, subject to restricted rents	The income capitalization approach is used. <i>Comment: lesser of LIHTC or market-based rent, market-based vacancy, market-based operating expenses, market-based overall rate used.</i>
<i>Value 4</i> prospective, as conventional or unrestricted	The income capitalization and cost approaches are used. <i>Comment: market-based rent, market-based vacancy,</i> <i>market-based operating expenses, market-based overall rate</i> <i>used.</i>
<i>Value 5</i> Market value of the interest credit subsidy from assumed loan and new loan	The income capitalization approach is used.
<i>Value 6</i> Market value of LIHTC (tax credits)	The income capitalization approach is used.
<i>Value 7</i> Insurable value	The cost approach is used.
<i>Value 8</i> Market value of underlying land	This value is developed within the cost approach valuation used for Value 4.

Market Valuation

An opinion of the market value, unrestricted rents (fee simple estate, as conventional or unrestricted, as of the date of valuation) is subject to the hypothetical condition that the subject property is operated as a conventional, market rate property. Historically, the subject property has been operated as a subsidized property. Both the income capitalization approach and the sales comparison approach are utilized to arrive at opinions of the market value of Hilltop Terrace Apartments - Phase I, as conventional or unrestricted (Value 1). The income capitalization approach is used to arrive at the market value, subject to restricted rents (Value 2).

Income Capitalization Approach Value 1, as conventional or unrestricted

The income capitalization approach to value opinion is based on the economic principle of anticipation--that the value of an income producing property is the present value of anticipated future net benefits. Other appraisal principles and concepts upon which this approach is based include supply and demand, change, substitution, and externalities.

Net operating income projections (future net benefits) are translated into a present value indication using a capitalization process. In this appraisal, a pro forma technique is explicitly used. Market value is developed through the use of market derived financial opinions and return parameters. More specifically, the capitalization process steps in the pro forma technique are as follows:

- The effective gross revenue is estimated by the sum of the market rents on the units less an allowance for vacancy, plus other income.
- Expenses inherent in the operation of the property, including real estate taxes, insurance, repairs and maintenance, general and administrative, management, utilities, payroll, marketing, and reserve are estimated.
- The net operating income is derived by deducting the operating expenses from the effective gross revenue.
- The net operating income is then capitalized to obtain an indication of value.

With respect to this valuation, the effective gross income, which is comprised primarily of apartment rent, should be above historic levels. The apartment rent will be based on market rent figures.

The total operating expense estimate will be less than historic primarily due to reduced Repairs & Maintenance, General & Administrative, Management Fee, and Payroll expenses. The Marketing expense will be higher than historic, and there will be an explicit Reserve expense.

Pro Forma Capitalization

<u>Base Rent Revenue</u> - is based on the market rent levels for the units at the subject. The annual market rent is shown in the chart below.

Hilltop Terrace Apartmen Base Rent Revenue	ets - Ph	ase I			<i>c</i>	is convent	tional or ur	Value 1 prestricted	
	Total	% of	Size	Total		Market Rent			
	Units	total	<u>(rsf)</u>	rsf	Rent/Month	Rent/sf	Monthly	Yearly	
1 Bed, 1 Bath	10	18%	667	6,670	\$600	\$0.90	\$6,000	\$72,000	
2 Bed, 1 Bath	26	47%	820	21,320	\$635	0.77	16,510	198,120	
3 Bed, 1 Bath	17	31%	1,001	17,017	\$760	0.76	12,920	155,040	
2 Bed, 1 Bath (Manager's Unit)	1	2%	848	848		Non-Re	venue		
3 Bed, 1 Bath (Courtesy Officer)	1	2%	1,001	1,001		Non-Re	venue		
Overall Totals/Averages	55	100%	852	46,856	644	0.76	35,430	425,160	
Source: Crown Appraisal Group									

<u>Vacancy</u> – Stabilized vacancy has been discussed in the <u>Market Area Overview</u> section. Vacancy is estimated at 5%, and is applied to base rent revenue.

<u>Other Income</u> – Other revenues include laundry income, late/nsf charges, application fees, forfeited deposits, termination/restoration fees and other miscellaneous incomes. Other revenue is estimated at \$55/unit. This is a net income line item component, with vacancy inherently considered.

<u>Operating Expenses</u> – are those costs necessary to maintain the property at or near a maximum level of economic performance. These expenses are categorized as real estate taxes, insurance, repairs and maintenance, general and administrative, management fees, utilities, payroll, and marketing. In addition, reserves are also considered. Estimated operating expenses are based on historical figures, and support from market data. The market data information is of properties similar in size, age, condition, and location relative to the subject that have been appraised by Crown Appraisal Group. All of these properties are RD properties – none are market rate ones. Like the subject, the operating histories reflect the benefits – and costs – associated with operating as a rural property subject to various RD operating costs.

With respect to operating expense line items, Real Estate Taxes, Insurance, and Utilities should be near historic. Repairs & Maintenance, General & Administrative, Management Fees and Payroll should be lower than historic due to the nature of market rate operations as compared to subsidized operations. Marketing should be above historic, also due to the nature of market rate operations. An explicit Reserve will be recognized.

The line item operating expenses are presented in the chart below. The chart details the median and average operating expenses by the operating expense comparables, the historic operating expenses at the subject, and the pro forma operating expense projections.

	1	2	3	4	5	6	7	8	9	10
Units	49	51	51	37	18	20	55	65	51	24
Year	2015	2015	2015	2015	2015	20	2015	2015	2015	24
Per Unit Basis	2015	2013	2015	2015	2015	2015	2015	2015	2015	2013
Real Estate Taxes	300	227	125	196	432	393	341	208	240	213
Insurance	209	166	499	170	154	222	189	316	193	215
Repairs and Maintenance	599	472	791	646	1,198	778	976	447	205	735
General and Administrative	329	253	242	284	527	368	283	204	205	306
Management Fees	533	528	506	477	524	520	500	529	538	337
Utilities	000	020	200	• • • •	021	020	200	02)	000	557
Electric	110	98	155	90	111	190	162	101	83	95
Water/Sewer	936	24	20	547	46	42	35	32	45	6
Total Utilities	1,046	122	175	637	156	232	197	132	128	101
Payroll	923	1,096	457	879	636	1,066	1,245	768	824	1,331
Marketing	2	1	9	12	23	4	0	0	3	2
Total	3,941	2,865	2,803	3,305	3,649	3,582	3,731	2,603	2,378	3,321
Per Unit Basis										
Category	Minimum	Maximum	Average	Median						
Real Estate Taxes	125	432	268	234						
Insurance	154	499	242	201						
Repairs and Maintenance	205	1,198	685	691						
General and Administrative	204	527	304	283						
Management Fees	337	538	499	522						
Utilities										
Electric	83	190	119	105						
Water/Sewer	<u>6</u>	<u>936</u>	<u>173</u>	38						
Total Utilities	101	1,046	293	166						
Payroll	457	1,331	922	901						
36.3.2	0	23	<u>6</u>	3						
Marketing	0	23	<u>~</u>	-						

Hilltop To Operating		-			e I				unrestricted as-is		
Real Estate T	-										
Source		Compai	rables		2013	2014	2015	2016 Budget	2017 Budget	Pro Forma	Amount
Cost/unit	234	med	268	avg	229	211	171	209	205	169	\$9,289
Insurance		B		U							, , , , , , , , , , , , , , , , , , ,
Source	(Compai	rables		2013	2014	2015	2016 Budget	2017 Budget	Pro Forma	Amount
Cost/unit	201	med	242	avg	334	381	400	448	739	665	\$36,550
Repairs & M	aintenanc	e						•			
Source	(Compai	rables		2013	2014	2015	2016 Budget	2017 Budget	Pro Forma	Amount
Cost/unit	691	med	685	avg	518	548	319	1,187	599	550	\$30,250
General & A	dministra	tive									
Source	(Compai	rables		2013	2014	2015	2016 Budget	2017 Budget	Pro Forma	Amount
Cost/unit	283	med	304	avg	168	184	211	188	200	205	\$11,275
Management											
Source	(Compai	rables		2013	2014	2015	2016 Budget	2017 Budget	Pro Forma	Amount
Cost/unit	522	med	499	avg	513	511	529	543	567	370	\$20,346
Electric Utili	ties										
Source	(Compai	rables		2013	2014	2015	2016 Budget	2017 Budget	Pro Forma	Amount
Cost/unit	105	med	119	avg	138	122	108	127	127	108	\$5,940
Water & Sew	/er	-		-							
Source	(Compai	rables		2013	2014	2015	2016 Budget	2017 Budget	Pro Forma	Amount
Cost/unit	38	med	173	avg	759	737	556	620	458	556	\$30,580
Total Utilitie											
Source	(Compai	rables		2013	2014	2015	2016 Budget	2017 Budget	Pro Forma	Amount
Cost/unit	166	med	293	avg	897	859	664	746	585	664	\$36,520
Payroll											
Source		Compai			2013	2014	2015	2016 Budget	5		Amount
Cost/unit	901	med	922	avg	825	784	955	961	965	750	\$41,250
Marketing											
Source		Compai			2013	2014	2015	2016 Budget	2017 Budget		Amount
Cost/unit	3	med	6	avg	1	1	2	7	6	15	\$825
Total Operati	<u> </u>	<u> </u>		consid							
Source		Compai			2013	2014	2015	5	2017 Budget		Amount
Cost/unit	3,313	med	3,218	avg	3,484	3,479	3,251	4,290	3,865	3,637	\$200,055
Source: Pr	operty M	anagen	nent; Cr	own A	ppraisal C	Group					

Hilltop Terrace Apartments - Phase I

Hilltop Terrace Apartme Operating Expense Estin		ase I	Value 1 as conventional or unrestricted
<u>Operating Expense</u> Real Estate Taxes	<u>Cost/unit</u> 169	ţ	<u>Discussion</u> Based on the current real estate taxes of the subject as reported by the county.
Insurance	665		Based on historic with support from market.
Repairs & Maintenance	550		Below historic; property would not be as well maintained if it were to be operated as a market rate one.
General & Administrative	205		Below historic; market rate properties have lower general & administrative costs than subsidized properties.
Management	5.00%		Percent of effective gross income rather than fee per occupied door per month.
Utilities	108 556	Electric Water and sewer	Based on historic with support from market. Based on historic with support from market.
Payroll	750		Based on the size of the property, a total cost per year, or a cost per month, is the appropriate manner in which to develop this operating expense estimate. The expense is based on the probable cost if the property were operated as a market rate one.
Marketing	15		Above historic; market rate properties require a higher cost for marketing.
Reserve	250		Based on market participant attitudes.

<u>Total Operating Expenses</u> – The chart below compares historical and market derived operating expense data with the pro forma. Notice the market estimates are lower than the historical figures as government subsidized properties typically cost more to operate than market rate. In addition insurance is higher when compared to historical figures due to a fire in 2015.

	Crown	Appraisal	Group Su	rvey			Y	ear End H	listorical			Subjec
	Low	High	Avg.	Med.		2013	2014	2015	2016 Budget	2017 Budget		Pro Forma
Real Estate Taxes	125	432	268	234	1 [229	211	171	209	205	1 [169
Insurance	154	499	242	201		334	381	400	448	739		665
Repairs and Maintenance	205	1,198	685	691		518	548	319	1,187	599		550
General and Administrative	204	527	304	283		168	184	211	188	200		205
Management Fees Utilities	337	538	499	522		513	511	529	543	567		370
Electric	83	190	119	105		138	122	108	127	127		108
Water/Sewer	<u>6</u>	936	173	38		759	737	556	<u>620</u>	<u>458</u>		556
Total Utilities	101	1,046	293	166		897	859	664	746	585		664
Payroll	457	1,331	922	901		825	784	955	961	965		750
Marketing	0	23	6	3		1	1	2	7	6		15
Reserve	n/a	n/a	n/a	n/a		n/a	n/a	n/a	n/a	n/a		250
Total Operating Expenses	2,378	3,941	3,218	3,313		3,484	3,479	3,251	4,290	3,865		3,637

The net operating income is estimated by deducting the operating expenses from the effective gross income. The pro forma is shown below.

Pro Forma Operating Statement Hilltop Terrace Apartments - Phase I	as conver	itional or u	nrestricted Value 1
	55	units	
	<u>% of EGI</u>		<u>Amount</u>
Potential Rental Revenue	104.5%	\$7,730	\$425,160
Less: Vacancy and Collection Loss @ 5.0%		<u>-387</u>	<u>-21,258</u>
Effective Rent	99.3%	7,344	403,902
Plus Other Revenue:			
Other Income	0.7%	55	3,025
Effective Gross Income	100.0%	7,399	406,927
Less: Operating Expenses			
Real Estate Taxes	2.3%	169	9,289
Insurance	9.0%	665	36,550
Repairs and Maintenance	7.4%	550	30,250
General and Administrative	2.8%	205	11,275
Management Fees @ 5.0%	5.0%	370	20,346
Utilities			
Electric	1.5%	108	
Water/Sewer	<u>7.5%</u>	<u>556</u>	
Total Utilities	9.0%	664	36,520
Payroll	10.1%	750	41,250
Marketing	0.2%	15	825
Reserve	3.4%	<u>250</u>	13,750
Total Operating Expenses	49.2%	3,637	200,055
Net Operating Income	50.8%	3,761	206,872
Source: Crown Appraisal Group			

Capitalization Rate Discussion

Capitalization is the process by which net operating income is converted into a value indication. A capitalization rate is utilized that most accurately represents the risk associated with receiving the property's net operating income. A property that has a "safer" income stream is one that has less risk.

In order to arrive at an appropriate range, emphasis was put on data provided by comparable sales and analysis of financing techniques.

Comparable Sales

The comparable sales utilized in the <u>Sales Comparison Approach</u> section indicate an overall capitalization rate range as shown below. Other data is shown, including the dates of the sales. Overall, the sales properties are comparable in the sense that they are recent sales of similar apartment complexes in the greater market area.

Comparable Sales Overall Capitalization Rate	es					
<u>Name/Location</u> Douglas Pines Apts Douglas, GA	Sale Date Oct-16	<u>Year Built</u> 1987	<u>Units</u> 48	<u>Sale Price</u> 1,925,100	<u>Price/Unit</u> 40,106	<u>OAR</u> 7.02%
Spanish Mission Valdosta, GA	Sep-15	1976	150	7,000,000	46,667	7.36%
The Reserve at Altama Brunswick, GA	Jul-16	1972	108	6,300,000	58,333	6.75%
Ashley Park Apts Thomasville, GA	Oct-16	2013	84	8,000,000	95,238	5.70%
The Gables of St Augustine Valdosta, GA	May-15	1989	144	4,000,000	27,778	6.10%
Average, Median, Range		6.59%	6.75%	[5.70% -	7.36%
Source: Crown Appraisal Gro	ир					

A number of differences between the properties and the specifics of transaction, however, make correlation to a specific rate within the range problematic. The sales do represent current market activity and characteristics of the properties that are similar to the subject. An overall rate near the range is appropriate. Certainly, the market data alone does not support the selection of a rate below 5.70% or a rate above 7.36%. If the sales were the only data source from which to select the overall capitalization rate, a rate near the middle of the range is most appropriate given the net operating income figure.

Final consideration of an appropriate rate is through an analysis of lender requirements. After all, properties such as the subject are usually transferred only after financing has been arranged. The debt coverage ratio technique calculates an overall rate by multiplying the mortgage constant by the loan-to-value ratio and then by the debt coverage figure.

Financing Techniques

Debt Coverage Ratio

The debt coverage ratio technique places emphasis on lender requirements while inherently providing for a reasonable equity return. Rather than developing an explicit equity dividend, the equity position is left with a residual dividend return. This has good applicability for properties such as the subject. Using current parameters, development of the overall rate can be seen in the following chart.

	e Derivation age Ratio Techr	rique			
Mtg. Rate	Term of Mtg.	Mtg. Constant	Loan to Value	DCR	OAR
5.00%	30	0.0644	70.0%	1.25	5.64%
5.00%	30	0.0644	75.0%	1.20	5.80%
5.25%	30	0.0663	70.0%	1.25	5.80%
5.25%	30	0.0663	75.0%	1.20	5.96%
5.50%	30	0.0681	70.0%	1.25	5.96%
5.50%	30	0.0681	75.0%	1.20	6.13%
			rounded to	5.6%	- 6.1%
Source: Cro	own Appraisal C	Group			

Given the specific characteristics of the property, the overall capitalization rate range derived from the debt coverage ratio appears to be reasonable.

Band of Investment

There are two primary components utilized in the band of investment technique. These are the debt and equity components. Both are explicitly developed. A weighted average, which combines these two components, is used to capitalize the net operating income. The strength of the band of investment is that it has long been used by real estate market participants in developing an overall rate. The band of investment technique quantifies the appropriate overall rate as follows:

	te Derivatio westment Te		e				
Interest						Weighted	
<u>Rate</u>	<u>Amort.</u>				Constant	<u>Average</u>	
5.00%	30	75%	(loan to value)	х	0.0644	= 4.831%	
		25%	(equity to value)	х	6.0%	= <u>1.500%</u>	
					Overall Rate	= 6.331%	
					Rounded To:	6.3%	
Source: C	rown Apprai	sal Gro	up				

Conclusion

In summarizing, most of the market-based indicators suggest that a rate toward the middle of the range is most appropriate. The weakness in the rates indicated by the comparable sales is that the figures are historic. The overall rates from the comparable sales are also suspect to relatively wide fluctuations when relatively minor changes are made (as an example, an change to the net operating income of only \$1,000 on a \$1,000,000 sale impacts the overall rate by 10 basis points). The strength in the debt coverage and the band of investment techniques, is that they are based on real participants and real mortgage rates. The information from the latter analysis suggests that the appropriate rate is in the upper 6.0% range.

In the final analysis, an overall rate that lies between the comparable sale and financing technique analysis of 6.75% is selected as being appropriate to accurately reflect the risk characteristics arising from the income stream. The rate selected falls within the ranges indicated by comparable sales, and the quantitative overall rate derivation techniques (band of investment and debt coverage ratio). Application of the rate to the pro forma net operating income is shown in the chart below.

Pro Forma Technique Value Conclusion Hilltop Terrace Apartments - Phase I	Value 1 as conventional or unrestricted
Net Operating Income	\$206,872
Overall Capitalization Rate	<u>6.75%</u>
Value Conclusion	3,064,765
Rounded To:	\$3,065,000
Source: Crown Appraisal Group	

Value 2-RD, subject to restricted rents

A pro forma is used. Much of the valuation is based on the analysis previously presented. Major differences (and similarities) are detailed below.

Base Rent

The appropriate unit rent to use is the basic rent figure.

Hilltop Terrace Apartmen Base Rent Revenue	ıts - Pl	hase I				subj	Vo ect to restri	alue 2-RD
	Total	% of	Size	Total		Basic	Rent	
	Units	total	(rsf)	<u>rsf</u>	Rent/Month	Rent/sf	Monthly	Yearly
1 Bed, 1 Bath	10	18%	667	6,670	\$408	\$0.61	\$4,080	\$48,960
2 Bed, 1 Bath	26	47%	820	21,320	\$439	0.54	11,414	136,968
3 Bed, 1 Bath	17	31%	1,001	17,017	\$461	0.46	7,837	94,044
2 Bed, 1 Bath (Manager's Unit)	1	2%	848	848		Non-Re	evenue	
3 Bed, 1 Bath (Courtesy Officer)	1	2%	1,001	1,001		Non-Re	evenue	
Overall Totals/Averages	55	100%	852	46,856	424	0.50	23,331	279,972
Source: Crown Appraisal Group								

Vacancy

Based on historic.

Operating Expenses

The operating expenses are largely based on recent history at the subject. Figures used are shown below.

Hilltop Terrace Apartme Operating Expense Estin		ase I	Value 2-RL subject to restricted rents
Operating Expense Real Estate Taxes	<u>Cost/uni</u> 169	<u>t</u>	<u>Discussio</u> Based on the current real estate taxes of th subject as reported by the county
Insurance	665		Based on historic with support from marke
Repairs & Maintenance	600		Near the recent historic figures with the recognitio that some of the historic amounts have some cost better categorized as capital expenditures
General & Administrative	205		Based on historic
Management	49.00		Based on cost per occupied door per month
Utilities	108 556	Electric Water and sewer	Based on historic with support from marke Based on historic with support from marke
Payroll	950		Based on historic
Marketing	5		Based on historic
Reserve	350		Based on market participant attitudes

The pro forma is shown below.

Pro Forma Operating Statement Hilltop Terrace Apartments - Phase I			Value 2-RD as-is
	55	units	
	% of EGI	Per Unit	<u>Amount</u>
Potential Rental Revenue	102.0%	\$5,090	\$279,972
Less: Vacancy and Collection Loss @ 3.0%	-3.1%	<u>-153</u>	<u>-8,399</u>
Effective Rent	98.9%	4,938	271,573
Plus Other Revenue:			
Other Income	1.1%	55	3,025
Effective Gross Income	100.0%	4,993	274,598
Less: Operating Expenses			
Real Estate Taxes	3.4%	169	9,289
Insurance	13.3%	665	36,550
Repairs and Maintenance	12.0%	600	33,000
General and Administrative	4.1%	205	11,275
Management Fees	11.4%	570	31,370
Utilities			
Electric	2.2%	108	
Water/Sewer	<u>11.1%</u>	<u>556</u>	
Total Utilities	13.3%	664	36,520
Payroll	19.0%	950	52,250
Marketing	0.1%	5	275
Reserve	7.0%	<u>350</u>	<u>19,250</u>
Total Operating Expenses	83.7%	4,178	229,779
Net Operating Income	16.3%	815	44,819
Source: Crown Appraisal Group			

Capitalization Rate Discussion

The appropriate rate selected should recognize two primary characteristics. There is a need for affordable housing in the area. Second, the net operating income developed is within the range at that seen during the prior three years. In that sense, the net operating income is one that is relatively "safe". The conclusion is that the appropriate overall rate should be less than that selected for the market, unrestricted. The question is, of course, how much lower. There is some information available from RD that helps answer this. The consensus is that, for properties that are comprised of all (or mostly all) RA units, the appropriate rate should be about 100 basis points less than the market rate conclusion (the rate used for market unrestricted). For properties that do not have a high percentage of RA units, the overall rate should not be significantly different than the overall rate used in the unrestricted valuation. The chart quantifying this is shown below, with the value opinion shown after.

Overall Capitalization Rate SelectionValue 2-RDHilltop Terrace Apartments - Phase I subject to restricted rents									
Lease	# of	% of	Selected	Weighted					
<u>Guarantor</u>	Units	<u>Total</u>	OAR	Rate					
Tenant	21	38.2%	6.75%	2.577%					
Rental Assistance	<u>34</u>	<u>61.8%</u>	5.75%	<u>3.555%</u>					
Total	55	100.0%		6.132%					
		Indic	Indicated OAR 6.13%						
Source: Crown Appra	isal Group								

Pro Forma Technique Value Conclusion Hilltop Terrace Apartments - Phase I	Value 2-RD subject to restricted rents
Net Operating Income	\$44,819
Overall Capitalization Rate	<u>6.13%</u>
Value Conclusion	730,926
Rounded To:	\$730,000
Source: Crown Appraisal Group	J

Sales Comparison Approach Value 1, as conventional or unrestricted

The sales comparison approach is based upon the theory that an informed purchaser will pay no more for a property than the cost of acquiring an equally desirable substitute property. The principle of substitution confirms that the maximum value of a property is set by the cost of acquisition of an equally desirable and valuable substitute property, assuming that substitution can be made without costly delay. Other appraisal principles and concepts relating to the approach include supply and demand, balance, and externalities.

In order to obtain an indication of value from the sales comparison approach, recent sales of similar properties have been analyzed and the sales prices adjusted to reflect dissimilarities between these properties and the subject. From these sales prices an indication of market value for the subject has been developed.

One of the fundamental considerations in the sales comparison approach is defining substitute or comparable properties. Issues that are involved in this consideration involve determination of physically similar properties as well as similarly located properties. Sales properties analyzed involve small to medium-sized multi-family properties. All are located in the regional area.

The accuracy of this approach relies upon the similarities, or lack thereof, between the sales properties and the subject. The greater the differences, the more subjective this valuation technique becomes. Multi-family properties, like any specialized real estate product, are complex and involve a variety of considerations. A comparison of sales properties includes reviewing size, location, financing and date of transaction. In essence, these categories are all tied to one over-riding factor--the financial aspects and implications arising from the improvements.

The initial sales search was limited to sales of similar size properties, built during the same time period as the subject, having the same general economic characteristics, and having occurred within the immediate market area during the past six months. There were no sales meeting these criteria. When expanding the time frame and geographical area, a sufficient number of comparable sales were uncovered. While the research uncovered several sales properties which share similar attributes with the subject, dissimilarities do exist. The map below locates the comparable sales that were utilized. A detailed write up page and photograph of each sale can be found after the map.



General Data

Property Name:		Dougl	as Pines Apts	and sheet					
Property Address:		-	as I lifes Apts ns Mill Rd SE	HALLEN .	بد الم	the state	it. iti	-	-
City:		820 Bower		State State		aig \ X.	and the second s		
-			Douglas						AN OLS AND
County:			Coffee	No. of Concession, Name	THE REAL PROPERTY.				III SI SI
MSA:]	Not in a MSA						
State:			GA	a second a second				ALL AND	0-
Zip:			31533						and the second second
Renter Segmentation:			General	400.400					Concerning Party
Rent Structure:			Market Rate						
				And the second					- ment
				the set	2 Break	100			
Sale and Economic 1	Jata				TT / 1		D TT '4	D. C	
Sale Price:	\$1,925	100			Total		Per Unit	<u>Per rsf</u>	<u>% of EGI</u>
Sale 1 Hee.	ψ1,923	,100							
Sale Price/unit:	\$40,10	6	Net Operatin	g Income:	135,14	2	2,815	3.27	100.0%
Sale Price/rsf:	\$46.64		Overall rate:		7.02%	ó			
	10/21/2	2016	0		05.00	,			
Sale Date: Parcel Number:	10/21/2 0117C-		Occupancy a	t time of sale:	95.0%	0			
Legal Description:		2 6LD SPRING I	LAKE APTS.	PH I					
Buyer (Grantee):		ouglas Pines Llc							
Seller (Grantor):	Reef P	roperties Of Geo	rgia Llc						
Property Data									
			Bedrooms	Baths	Typ	<u>be</u>	<u>Size (rs</u>	<u>f)</u>	Units
Year Built:	1987		2	2.0	Gard	len	841		48
Size (Number of Unit	s): 48								
Rentable Size (rsf):	41,280								
	7.590								
Density (units/acre):									
	2								
	Walk Up Siding	9							
Landlord Paid Utilities	Ŭ	Unit Amenities				C	omplex Amenit	ies	
N Cable N Se		Y Refrigerator	N Fi	replace			Pool	N Laun	drv
N Electric N Tr		Y Range		lcony/Patio			Clubhouse	N Det.	-
N Gas N W		N Microwave		t. Garage			Tennis	N Cov.	-
		Y Dishwasher		rport			Jacuzzi		Storage
Tenant Paid Utilities		N Garbage Dis		isement			Fit. Center	N Car V	-
Y Cable Y Se	ewer	Y Air Conditio	*	eiling Fans			Lake	N Eleva	
Y Electric Y Tr		N Washer/Dry	-	aulted Ceilings			Gated	N Playg	
N Gas Y W		Y W/D Hooku		curity Systems			Bus. Center		
I W	atti		ps in se	curry systems		IN	Dus. Center	IN Racq	uctuall

Sale Comparable 1

Other Comments

Douglas Pines Apartments consists of five two-story buildings. The property is situated on SR-206 (Bowens Mill Road), 1.5 miles west of SR-441, and a mile north of SR-32 and two miles northwest of downtown Douglas.

General Data							
Property Name:		Spanish Mission	all	ALC: NO			
Property Address:		422 Connell Rd		and the	28.00		
City:		Valdosta	and the second second			-	-
County:		Lowndes					*
MSA:		Valdosta	1		nis	h Missio	C. C.
State:		GA			SPanna SPart	ment Homes	2
Zip:		31602	Contraction of		² ∋ 242	2-7333	°p 1
Renter Segmentation:		General	NU AND			-	and the second second
Rent Structure:		Market Rate			aller water		
			CREATE A				
Sale and Economic I	Data						
				Total	Per Unit	Per rsf	% of EGI
Sale Price:	\$7,000,000						
Sale Price/unit:	\$46,667	Net Operating	Income:	515,200	3,435	2.73	100.0%
Sale Price/rsf:	\$37.09	Overall rate:		7.36%	-		
Sale Price/gsf:	\$35.00						
Sale Date:	9/9/2015	Occupancy at 1	time of sale:	93.0%			
Parcel Number:	0112A-113	· ·					
Legal Description:	SPANISH MISSIO	N APTS					
Buyer (Grantee):	Magnolia Mission F	artners LLC					
Seller (Grantor):	Valdosta Associates						
Property Data							
		D . 1	D - 41	T	C : (0	

	Γ	Bedrooms	Baths	Typ	9	Size (rsf)
	<u>1</u>				_		<u>.</u>
Year Built: 1976		1	1.0	Gard	en	890	
Size (Number of Units): 15	50	2	2.0	Gard	en	1,213	
Rentable Size (rsf): 188,71	5	2	2.5	Townh	ouse	1,125	
Gross Size (gsf): 200,000)	3	2.5	Townh	ouse	1,456	
Site Size (acres): 12.000							
Density (units/acre): 12.5							
Floors: 2							
Property Design: Walk U	p						
Exterior: Stucco							
Landlord Paid Utilities	Unit Amenities				Compl	ex Ameniti	ies
N Cable N Sewer	Y Refrigerator	N Fi	ireplace		Y Poo	ol	N Laundry
N Electric Y Trash	Y Range	Y B	alcony/Patio		Y Clu	bhouse	N Det. Garages
N Gas N Water	N Microwave	N A	tt. Garage		Y Ter	nis	N Cov. Storage
	Y Dishwasher	N C	arport		N Jac	uzzi	N Open Storage
Tenant Paid Utilities	Y Garbage Disp	osal NB	asement		Y Fit.	Center	Y Car Wash
Y Cable Y Sewer	Y Air Condition	ning N C	eiling Fans		N Lak	te	N Elevators
Y Electric N Trash	Y Washer/Drye	r NV	aulted Ceilings		N Gat	ed	Y Playground
Y Gas Y Water	Y W/D Hookup	s N Se	ecurity Systems		N Bus	. Center	N Racquetball

Other Comments

Spanish Mission Apartments is located on the northeast corner of Connell Road and Tara Drive in Valdosta, Georgia. It is 3 miles north of downtown Valdosta in Lowndes County.

General Data

Property Name:	The Reserve at Altama	A De la serie de la ser
Property Address:	5801 Altama Ave	
City:	Brunswick	
County:	Glynn	A CONTRACTOR OF A CONTRACTOR O
MSA:	Brunswick	
State:	GA	
Zip:	31525	
Renter Segmentation:	General	
Rent Structure:	Market Rate	

Sale and Economic Data

				Total	Per Unit	Per rsf	% of EGI
Sale Price: \$6,	300,000						
Sale Price/unit: \$58	3,333	Net Operat	ing Income:	425,250) 3,938	3.37	100.0%
		Overall rate	0	6.75%		5.57	100.070
Sale Price/gsf: \$46		EGIM:		14.8			
U			at time of sale:	98.2%			
	00925	Occupancy	at time of sale.	90.270			
	45 AC ALTAMA						
e i	serve at Altama, LLC	ŗ					
•	th Shore, LLC	-					
Property Data							
		Bedrooms	Baths	Type	e <u>Size (rs</u>	<u>sf)</u>	Units
Year Built: 1972		1	1.0	Garde	en 960		20
Size (Number of Units):	108	2	1.5	Garde	en 1,160)	72
Rentable Size (rsf): 126,2	240	3	2.0	Garde	en 1,470)	16
Gross Size (gsf): 134,	886						
Site Size (acres): 10.22	20						
Density (units/acre): 10.6							
Floors: 2							
Property Design: Wall	k Up						
Exterior: Com	bination						
Landlord Paid Utilities	Unit Amenities				Complex Ameni	ties	
N Cable Y Sewer	Y Refrigerator	N	Fireplace		Y Pool	Y Laun	dry
N Electric Y Trash	Y Range	Y	Balcony/Patio		Y Clubhouse	N Det.	Garages
N Gas Y Water	Y Microwave	Ν.	Att. Garage		N Tennis	Y Cov.	Storage
	N Dishwasher	Ν	Carport		N Jacuzzi	N Open	Storage
Tenant Paid Utilities	N Garbage Dis	sposal N I	Basement		Y Fit. Center	N Car V	Vash
Y Cable N Sewer	Y Air Conditio	oning N	Ceiling Fans		N Lake	N Eleva	itors
Y Electric N Trash	N Washer/Dry	er N	Vaulted Ceilings		N Gated	Y Playg	ground
Y Gas N Water	Y W/D Hooku	ps N	Security Systems		N Bus. Center	N Racq	uetball

Other Comments

The Reserve at Altama is located on the west side of Altama Ave south of Chapel Crossing Rd about 5 miles north of downtown Brunswick.

General Data

Ashley Park A	partments						X
1 Ashl	ey Park Pl	and the second se				-	AV
Tl	nomasville	States of		_			
	Thomas			E.			I.
Not	in a MSA				E FI B	R	ST. AL
	GA			III I		-	
	31792			服			
М							
1,1	unier nuie	Service Real			64	1	3 6 6 7
		No.	1000				north States
			T - 4 - 1		Den II'4	Densef	0/ fECI
0.000			<u>1 otal</u>		Per Unit	Per rsi	<u>% of EGI</u>
-,							
		g Income:			5,429	5.06	100.0%
	erall rate:		5.70%	Ď			
			00.00	,			
	cupancy at	time of sale:	99.0%	D			
	OUNCET	DD / A -1-1 D	1_				
-		DR/Ashley Par	·κ				
	LLC						
y I dik Lic							
D	1	D - 41	T		C ' (0	TT. te.
Be						<u>1)</u>	<u>Units</u>
1							6 6
ŧ							6 48
)					· · · · · ·		48 24
)	5	2.0	Galt	CII	1,311		24
^J p							
nation							
Unit Amenities				Са	omplex Amenit	ies	
					•		dry
	N Fir	eplace		Ν	Pool	I Laun	
Y Refrigerator Y Range		<u>^</u>			Pool Clubhouse		-
Y Refrigerator	Y Ba	eplace lcony/Patio t. Garage		Y		N Det. ON Cov.	Garages
Y Refrigerator Y Range	Y Ba	lcony/Patio t. Garage		Y N	Clubhouse	N Det.	Garages Storage
Y Refrigerator Y Range Y Microwave	Y Ba N Att N Ca	lcony/Patio t. Garage		Y N N	Clubhouse Tennis	N Det. N Cov.	Garages Storage Storage
Y Refrigerator Y Range Y Microwave Y Dishwasher	Y Ba N Att N Ca sal N Ba	lcony/Patio t. Garage rport		Y N N Y	Clubhouse Tennis Jacuzzi	N Det. 0N Cov.N Open	Garages Storage Storage Vash
Y Refrigerator Y Range Y Microwave Y Dishwasher Y Garbage Dispo	Y Ba N Att N Ca sal N Ba ng Y Ce	lcony/Patio t. Garage rport sement		Y N N Y N	Clubhouse Tennis Jacuzzi Fit. Center	N Det. O N Cov. N Open N Car V	Garages Storage Storage Vash ttors
	1 Ashl Th Not 0,000 8 Ne 0 Ov 4 Ov 4 Ov 4 Ov 4 Ov 4 Ov 317 AC/ W BYPASS @ g America Property, 1 g America Property, 1 <u>9 Park Llc</u> <u>Be</u>	Not in a MSA GA 31792 General Market Rate 0,000 8 Net Operating 0 Overall rate: 4 2016 Occupancy at 317 AC/ W BYPASS @ SUNSET I 317 AC/ W BYPA	Ashley Park PI Thomasville Thomas Not in a MSA GA 31792 General Market Rate 0,000 8 Net Operating Income: 0 Overall rate: 4 2016 Occupancy at time of sale: 317 AC/ W BYPASS @ SUNSET DR/Ashley Par g America Property, LLC y Park Llc Market Rate 1 1.0 1 1.0 2 2.0 3 2.0	I Ashley Park PI Thomasville Thomas Not in a MSA GA 31792 General Market Rate D,000 S Net Operating Income: 456,000 Overall rate: 5.70% 4 2016 Occupancy at time of sale: 99.0% 317 AC/ W BYPASS @ SUNSET DR/Ashley Park g America Property, LLC y Park Llc <u>Bedrooms</u> <u>Baths</u> Type 1 1.0 Gard 2 2.0 Gard 0 3 2.0 Gard	I Ashley Park PI Thomasville Thomasville Thomasville Thomasville Source of the second se	1 Ashley Park Pl Thomasville Thomas Not in a MSA GA 31792 General Market Rate Gato 0,000 Total Per Unit 0,000 Total Per Unit 0,000 Total Per Unit 0,000 Total Per Unit 0,000 Overall rate: 5.70% 4 2016 Occupancy at time of sale: 99.0% 317 AC/ W BYPASS @ SUNSET DR/Ashley Park 2.0 AC/ W BYPASS @ SUNSET DR/Ashley Park Samerica Property, LLC y Park Llc y Park Llc 1.0 Garden 644 1 1.0 Garden 644 1 1.0 Garden 1,047 2 2.0 Garden 1,047 3 2.0 Garden 1,311 Mareities Complex Amerities Complex Amerities	I Ashley Park PI Thomasville Thomas Not in a MSA GA 31792 General Market Rate Garden Market Rate Image: Constraint of the second se

Other Comments

Ashley Park Apartments is located on the north side of Sunset Dr east of US 319 about 2 miles southwest of downtown Thomasville. This property is in Thomas County.

General Data

Property Name:	The Gables of St Augustine	and the second
Property Address:	1415 N Saint Augustine Rd	
City:	Valdosta	11
County:	Lowndes	the state of the
MSA:	Valdosta	and the second s
State:	GA	
Zip:	31602	
Renter Segmentation:	General	A REAL PROPERTY AND A REAL PROPERTY A REAL PROPERTY AND A REAL PROPERTY AND A REAL PRO
Rent Structure:	Market Rate	and the second of the second s
Sale and Economic Data		
		Total Per Unit Per ref % of EGL

				Total	Per Unit	Per rsf	<u>% of EGI</u>
Sale Price: \$4,0	00,000						
Sale Price/unit: \$27,	778	Net Opera	ting Income:	244,000	1,694	2.29	100.0%
Sale Price/rsf: \$37.		Overall rat	•	6.10%			
Sale Price/gsf: \$30.	28	EGIM:		N/A			
Sale Date: 5/29	/2015	Occupancy	y at time of sale:	96.5%			
Parcel Number: 0081	A-003						
Legal Description: LL 1	4 & 15 LD 12 TR	ACT 1					
	o Investments Llc						
	ton Properties Inc						
Property Data							
		Bedrooms	Baths	Type	Size (rsf	<u>)</u>	<u>Units</u>
Year Built: 1989		0	1.0	Garden	360		20
Size (Number of Units):	144	1	1.0	Garden	480		25
Rentable Size (rsf): 106,7	28	1	2.0	Garden	500		5
Gross Size (gsf): 132,0	80	2	2.0	Garden	792		34
Site Size (acres): 26.99	0	2	2.0	Garden	800		20
Density (units/acre): 5.3		3	2.0	Garden	1,040		35
Floors: 3		3	2.0	Garden	1,140		5
Property Design: Walk	Up						
Exterior: Comb	ination						
Landlord Paid Utilities	Unit Amenities				Complex Amenitie	es	
N Cable Y Sewer	Y Refrigerato	r N	Fireplace	Y	Pool	Y Launo	dry
N Electric Y Trash	Y Range	Ν	Balcony/Patio	N	Clubhouse	N Det. (Garages
N Gas Y Water	N Microwave	N	Att. Garage	N	Tennis	N Cov.	Storage
	Y Dishwasher	r N	Carport	N	Jacuzzi	N Open	Storage
Tenant Paid Utilities	N Garbage Di	isposal N	Basement	N	Fit. Center	N Car V	Vash
Y Cable N Sewer	Y Air Conditi	-	Ceiling Fans	N	Lake	N Eleva	tors
Y Electric N Trash	N Washer/Dr	-	Vaulted Ceilings	N	Gated	N Playg	round
Y Gas N Water	Y W/D Hook	ups N	Security Systems	N	Bus. Center	N Racqu	uetball

Other Comments

The Gables of St Augustine is located on the northeast side of N Saint Augustine Rd west od I-75 about 4 miles northwest of downtown Valdosta. This property is in Lowndes County.

Comparable Sales Data

The sales that were utilized to develop the value of the subject are detailed in the chart that follows. The sale price per unit of comparison is used to develop the value of the subject. To arrive at a value conclusion, the comparables are adjusted for dissimilarities to the subject with respect to property rights conveyed, financing terms, conditions of sale, date of sale, location, physical and economic attributes. Adjustments are made based on a comparison with one another as well as the appraisers' knowledge about the sales as they relate to the subject. Based on discussions with market participants, the marketing period and exposure period for each of the sales is estimated at 12 months. The chart also notes the adjustments.

Hilltop Terrace Apartments Improved Sales						Valu as conventional or unrestric
Sale	Subject	1	2	3	4	5
Name	Hilltop Terrace Apartments - Phase I	Douglas Pines Apts	Spanish Mission		Ashlev Park Apts	The Gables of St Augustine
Location	4059 Martin Luther King Boulevard			5801 Altama Ave		1415 N Saint Augustine Ro
City or Township	Kingsland	Douglas	Valdosta	Brunswick	Thomasville	Valdosta
County	Camden	Coffee	Lowndes	Glynn	Thomas	Lowndes
MSA	St. Mary's	Not in a MSA	Valdosta	Brunswick	Not in a MSA	Valdosta
Date of Sale	5	October-16	September-15	July-16	October-16	May-15
Sale Price		\$1,925,100	\$7,000,000	\$6,300,000	\$8,000,000	\$4,000,000
Building Size (units)	55	48	150	108	\$8,000,000 84	144
Building Size (inc. community)	47,669	40	188,716	126,240	90,090	106,728
Sale Price/Unit	47,009	\$40,106	· · ·	\$58,333	\$95,238	\$27,778
Sale Price/Onit			\$46,667			
	1070	\$46.64	\$37.09	\$49.90	\$88.80	\$37.48
ear Built	1979	1987	1976	1972	2013	1989
Site Size	7.010	7.590	12.000	10.220	25.610	26.990
Coverage	16%	12%	36%	28%	8%	9%
Average Unit Size (sf)	867	860	1,258	1,169	1,073	741
Jnits per Acre	7.8	6.3	12.5	10.6	3.3	5.3
GI/unit	\$7,399					
EGIM						
Expenses/Unit	\$3,637					
NOI/unit	\$3,761	\$2,815	\$3,435	\$3,938	\$5,429	\$1,694
DAR		7.02%	7.36%	6.75%	5.70%	6.10%
ale Adjustments						
Property Rights Conveyed	Fee Simple	Similar	Similar	Similar	Similar	Similar
	Tee Simple	0%	0%	0%	0%	0%
F' ' F						
Financing Terms	Market	Similar	Similar	Similar	Similar	Similar
		0%	0%	0%	0%	0%
Conditions of Sale	Arm's Length	Similar	Similar	Similar	Similar	Similar
	_	0%	0%	0%	0%	0%
Market Conditions	Current	Similar	Similar	Similar	Similar	Similar
Market Conditions	Current	0%	0%	0%	0%	0%
Total Sale Adjustments		0%	0%	0%	0%	0%
5						
Adjusted Price per Unit		\$40,106	\$46,667	\$58,333	\$95,238	\$27,778
roperty Adjustments						
Location	4059 Martin Luther King Boulevard	820 Bowens Mill Rd SE	422 Connell Rd	5801 Altama Ave	1 Ashley Park Pl	1415 N Saint Augustine R
	Kingsland	Douglas	Valdosta	Brunswick	Thomasville	Valdosta
	Camden	Coffee	Lowndes	Glynn	Thomas	Lowndes
	17,285	12,002	55,754	15,133	18,413	55,754
Comparison to subject		Similar	Superior	Similar	Similar	Superior
		0%	-10%	0%	0%	-10%
Physical						
Avg. Unit Size	867	860	1.258	1.169	1.073	741
Comparison to subject	007	Similar	Superior	Superior	Superior	Inferior
Comparison to subject		0%	-20%	-15%	-10%	5%
Age	1979	1987	1976	1972	2013	1989
Quality/Condition	Average	Average-Good	Average	Below Average	Good	Average-Good
Comparison to subject		Superior	Similar	Inferior	Superior	Superior
		-5%	<u>0%</u>	<u>5%</u>	-15%	-5%
Total Property Adjustments		-5%	-30%	-10%	-25%	-10%
			\$32,667	\$52,500	\$71,429	\$25,000

As shown, no sale adjustments are indicated as appropriate for property rights conveyed, financing terms, conditions of sale, and market conditions, as they are considered to be the same as the subject. With respect to property adjustments, all location, physical, and economic attributes were reviewed – the analysis of each comparable sale is below.

Douglas Pines Apartments (Comparable 1) - At the time of sale, the general physical aspects of the comparable (such as age and quality/condition attributes) were superior to the subject, and an adjustment is made. The adjustments total -5%. This results in a value indication of \$38,101/unit for Hilltop Terrace Apartments - Phase I.

Spanish Mission (Comparable 2) - The comparable has a superior (better) general location at the time of sale when compared to the subject, and the comparable is adjusted downward. On average, the unit size at the comparable is larger, which is considered to be a superior attribute, as compared to the average unit size at the subject, and the comparable is adjusted downward. Combined, the adjustments total -30%. This results in a value indication of \$32,667/unit for Hilltop Terrace Apartments - Phase I.

The Reserve at Altama (Comparable 3) - On average, the unit size at the comparable is larger, which is considered to be a superior attribute, as compared to the average unit size at the subject, and the comparable is adjusted downward. At the time of sale, the general physical aspects of the comparable (such as age and quality/condition attributes) were inferior to the subject, and an adjustment is made. Combined, the adjustments total -10%. This results in a value indication of \$52,500/unit for Hilltop Terrace Apartments - Phase I.

Ashley Park Apartments (Comparable 4) - On average, the unit size at the comparable is larger, which is considered to be a superior attribute, as compared to the average unit size at the subject, and the comparable is adjusted downward. At the time of sale, the general physical aspects of the comparable (such as age and quality/condition attributes) were superior to the subject, and an adjustment is made. Combined, the adjustments total -25%. This results in a value indication of \$71,429/unit for Hilltop Terrace Apartments - Phase I.

The Gables of St Augustine (Comparable 5) - The comparable has a superior (better) general location at the time of sale when compared to the subject, and the comparable is adjusted downward. On average, the unit size at the comparable is smaller, which is considered to be an inferior attribute, as compared to the average unit size at the subject, and the comparable is adjusted upward. At the time of sale, the general physical aspects of the comparable (such as age and quality/condition attributes) were superior to the subject, and an adjustment is made. Combined, the adjustments total -10%. This results in a value indication of \$25,000/unit for Hilltop Terrace Apartments - Phase I.

All of the sales were given credence when determining the value via this approach. This approach is used only as support for the primary approach, and the value conclusion reflects a hypothetical condition. This value indication is concluded to as representative of the property's value as if operated under the hypothetical conventional, market rate scenario. A value conclusion of \$58,000/unit is selected to represent the market value as of the date of valuation. This indicates an aggregate value of \$1,000,000. The following summarizes the projections of value via the sales comparison approach.

Sales Comparison Approach Summary Hilltop Terrace Apartments - Phase I	as conve	entional o	Value 1 or unrestricted					
Unadjusted Value Range Per Unit	27,778	-	95,238					
Indicated Value Range (rounded)	1,500,000	-	5,200,000					
Adjusted Value Range Per Unit	25,000	-	71,429					
Indicated Value Range (rounded)	1,400,000	-	3,900,000					
Average, Median (adjusted)	43,939		38,101					
Indicated Value (rounded)	3,190,000							
Value per Unit		58,00	0 /unit					
Source: Crown Appraisal Group								

Prospective Market Value

The prospective market value subject to restricted rents is projected under the extraordinary assumption that the proposed renovations to the subject property are complete. This valuation also assumes that the subject is operated as a subsidized, rural housing property. The income capitalization approach is utilized to project the prospective market value, subject to restricted rents (Value 3). The income capitalization approach and cost approach are used to arrive at the prospective market value, as conventional or unrestricted (Value 4).

Income Capitalization Approach Value 3, prospective, subject to restricted rents

The income capitalization approach to value opinion is based on the economic principle of anticipation--that the value of an income producing property is the present value of anticipated future net benefits. Other appraisal principles and concepts upon which this approach is based include supply and demand, change, substitution, and externalities.

Net operating income projections (future net benefits) are translated into a present value indication using a capitalization process. In this appraisal, a pro forma technique is explicitly used. A discounted case flow technique is not considered appropriate. Market value is projected through the use of market derived financial projections and return parameters. More specifically, the capitalization process steps in the pro forma technique are as follows:

- The effective gross revenue is projected by the rents on the units less an allowance for vacancy, plus other income.
- Expenses inherent in the operation of the property, including real estate taxes, insurance, repairs and maintenance, general and administrative, management, utilities, payroll, marketing, and reserve are projected.
- The net operating income is derived by deducting the operating expenses from the effective gross revenue.
- The net operating income is then capitalized to obtain an indication of value.

With respect to this valuation, the effective gross income, which is comprised primarily of apartment rent, should be above historic levels. The apartment rent will recognize the economic benefits of the renovation as the units will be in better physical (and functional) condition. The apartment rent will be constrained by the lesser of market rent or LIHTC constraints.

With respect to operating expense line items, Real Estate Taxes, Insurance, General & Administrative, Management Fee, Utilities, and Marketing should be near historic. Repairs & Maintenance should be lower due to the renovations. Payroll should also be lower, also due to the renovation. An explicit Reserve will be recognized.

Pro Forma Capitalization

<u>Base Rent Revenue</u> – is based on the market rent levels for the units at the subject. The annual market rent is shown in the chart below. The rent is based on the lesser of market rent or LIHTC restrictions.

Hilltop Terrace Apartm Base Rent Revenue	ents - Pha	se I					subj	p ect to restri	Value 3 rospective icted rents
	Rent	Total	% of	Size	Total		Marke	et Rent	
	Constraint	Units	total	<u>(rsf)</u>	<u>rsf</u>	Rent/Month	Rent/sf	Monthly	Yearly
1 Bed, 1 Bath	LIHTC	10	18%	667	6,670	602	\$0.90	\$6,020	\$72,240
2 Bed, 1 Bath	Market	26	47%	820	21,320	705	\$0.86	\$18,330	219,960
3 Bed, 1 Bath	LIHTC	17	31%	1,001	17,017	820	\$0.82	\$13,940	167,280
2 Bed, 1 Bath (Manager's Unit)	1	2%	848	848	Non-Revenue				
3 Bed, 1 Bath (Courtesy Officer)	1	2%	1,001	1,001		Non-Re	evenue		
Overall Totals/Averages	55	100%	852	46,856	696	0.82	38,290	459,480	
Source: Crown Appraisal Group)								

<u>Vacancy</u> – Stabilized vacancy has been discussed in the <u>Market Area Overview</u> section. Vacancy is estimated at 3%, and is applied to base rent revenue.

<u>Other Income</u> – Other revenues include laundry income, late/nsf charges, application fees, forfeited deposits, termination/restoration fees and other miscellaneous incomes. Other revenue is estimated at \$55/unit. This is a net income line item component, with vacancy inherently considered.

<u>Operating Expenses</u> – are based on historic and comparable data. The comparable data has been presented previously. As noted, Real Estate Taxes, Insurance, General & Administrative, Management Fee, Utilities, and Marketing should be near historic. Repairs & Maintenance should be lower due to the renovations. Payroll should also be lower, also due to the renovation. An explicit Reserve will be recognized.

Hilltop Terrace Apartme Operating Expense Estin		ase I	Value 3 prospective subject to restricted rents				
Operating Expense Real Estate Taxes	<u>Cost/uni</u> 186	<u>t</u>	Discussion Based on the current real estate taxes of the subject as reported by the county, and increased to reflect the renovations.				
Insurance	380		Based on historic with support from market.				
Repairs & Maintenance	500		Lower end of the historic range reflecting the renovation.				
General & Administrative	205		Based on historic.				
Management	49.00		Based on cost per occupied door per month.				
Utilities	108 556	Electric Water and sewer	Based on historic with support from market. Based on historic with support from market.				
Payroll	850		Near the lower end of historic range reflecting the renovation.				
Marketing	5		Based on historic.				
Reserve	350		Based on market participant attitudes recognizing the renovation.				

<u>Total Operating Expenses</u> – The chart below compares historical and market derived operating expense data with the pro forma. Insurance expenses will decrease due to a decrease in premium that is expected in 2019-2020.

	subject to re									estrict	estricted rents	
	Crown Appraisal Group Survey				Year End Historical						Subjec	
	Low	High	Avg.	Med.	2013	2014	2015	2016 Budget	2017 Budget	P	ro Forma	
Real Estate Taxes	125	432	268	234	229	211	171	209	205		180	
Insurance	154	499	242	201	334	381	400	448	739		380	
Repairs and Maintenance	205	1,198	685	691	518	548	319	1,187	599		500	
General and Administrative	204	527	304	283	168	184	211	188	200		20:	
Management Fees Utilities	337	538	499	522	513	511	529	543	567		570	
Electric	83	190	119	105	138	122	108	127	127		108	
Water/Sewer	6	936	173	38	759	737	556	620	458		556	
Total Utilities	101	1,046	293	166	897	859	664	746	585		664	
Payroll	457	1,331	922	901	825	784	955	961	965		850	
Marketing	0	23	6	3	1	1	2	7	6		1	
Reserve	n/a	n/a	n/a	n/a	n/a	n/a	n/a	n/a	n/a		350	
Total Operating Expenses	2,378	3,941	3,218	3,313	3,484	3,479	3,251	4,290	3,865		3,710	

The net operating income is estimated by deducting the operating expenses from the effective gross income. The pro forma is shown below.

Pro Forma Operating Statement Hilltop Terrace Apartments - Phase I		S	subject to restr	
mulling Terrace Apariments - Thase T		55	units I	orospective Value 3
	% of EGI	Per Unit		Amount
Potential Rental Revenue	102.4%	\$8,354		\$459,480
Less: Vacancy and Collection Loss @ 3.0%	<u>-3.1%</u>	-251		-13,784
Effective Rent	99.3%	8,104		445,696
Plus Other Revenue:				
Other Income	0.7%	55		3,025
Effective Gross Income	100.0%	8,159		448,721
Less: Operating Expenses				
Real Estate Taxes	2.3%	186		10,218
Insurance	4.7%	380		20,900
Repairs and Maintenance	6.1%	500		27,500
General and Administrative	2.5%	205		11,275
Management Fees	7.0%	570		31,370
Utilities				
Electric	1.3%	108	5,940	
Water/Sewer	<u>6.8%</u>	<u>556</u>	30,580	
Total Utilities	8.1%	664		36,520
Payroll	10.4%	850		46,750
Marketing	0.1%	5		275
Reserve	4.3%	<u>350</u>		19,250
Total Operating Expenses	45.5%	3,710		204,058
Net Operating Income	54.5%	4,448		244,663
Source: Crown Appraisal Group				

Capitalization Rate Discussion

Capitalization is the process by which net operating income is converted into a value indication. A capitalization rate is utilized that most accurately represents the risk associated with receiving the property's net operating income. A property that has a "safer" income stream is one that has less risk.

In order to arrive at an appropriate range, emphasis was put on data provided by comparable sales and analysis of financing techniques.

It is noted that Attachment 7-A of Chapter 7 of the USDA Rural Development handbook states the following:

Use of an overall rate from the conventional market, which reflects conventional financing, is appropriate because all favorable financing will be valued separately from the market value, subject to restricted rents, of the real estate.

The handbook also notes that there is additional value of RA (rental assistance) to the net operating income stream through reducing the risk of investment by improving the durability of the [rental] income stream (through the assistance of the rent subsidy). The handbook further recognizes that the overall rate can be adjusted downward to account for the reduced risk due to RA.

Before consideration of the ramifications of the RA units, an overall rate of 6.75% is selected as being appropriate to accurately reflect the risk characteristics arising from the income stream. The rate selected falls within the ranges indicated by comparable sales, and the quantitative overall rate derivation techniques (band of investment and debt coverage ratio).

Attachment 7-A of Chapter 7 of the USDA Rural Development handbook states the following:

When the subject property has RA, the appraisal must include a discussion of the Section 521 Rental Assistance Program, the number of RA units at the subject, and how RA affects the market value, subject to restricted rents, of the property. Rental assistance is a rent subsidy provided to owners of 514/515 projects. The renter of an RA unit is required to pay a tenant contribution toward the approved shelter cost (rent plus tenant based utilities) of the unit that is equal to no more than 30 percent of his/her income. RA is the portion of the approved shelter cost paid by the Agency to compensate a borrower for the difference between the approved shelter cost and the tenant contribution. RA usually adds value to a 514/515 project in three ways: 1) it guarantees that the scheduled base rate rent for all occupied RA units will be attained; 2) it usually increases demand for the subject's units and consequently decreases the vacancy rate; and 3) it reduces the risk of investment in the subject project by improving the durability of the income stream. Rental assistance need not be separately valued; the value of RA can be incorporated within the market value, subject to restricted rents. This can be accomplished within the Income Approach by taking into account the three ways that RA increases value, listed above, as follows. 1) Base rate rents should be included as Potential Gross Income (PGI) in the restricted pro forma; 2) a vacancy and collection loss factor that reflects the amount of RA at the property should be included; and 3) a capitalization rate for the subject may be adjusted downward to account for the reduced risk to the investor due to RA.

Based on market participant attitudes and prior experience in the valuation of subsidized properties, overall capitalization rates for properties that have 100% subsidized tenancy typically are ± 100 basis points lower than the overall capitalization rates of similar properties than are market rate properties. This is due to market participant attitudes that view the income that is provided by a government funded source to be "safer" than income that is provided from market rate tenants.

When arriving at an opinion of the *Market Value of the fee simple estate, as conventional or unrestricted, subject to the short term leases as of the date of valuation* a weighted average technique is utilized to arrive at an overall capitalization rate conclusion. The weighted average technique take the relative "safeness" of the income streams attributable to the rental assistance and non rental assistance units at the property into consideration. The chart below summarizes the technique utilized to arrive at a final overall capitalization rate opinion.

Overall Capitalizat	ion Rate S		l bject to resti	Value 3 prospective ricted rents
Lease <u>Guarantor</u>	# of <u>Units</u>	% of <u>Total</u>	Selected <u>OAR</u>	Weighted Rate
Tenant Rental Assistance	21 <u>34</u>	38.2% <u>61.8%</u>	6.75% 5.75%	2.577% <u>3.555%</u>
Total	55	100.0%		6.132%
				6.13%
Source: Crown Appra	isal Group			

Recognizing that about 62% of the units have RA, an overall rate of 6.13% is selected as being appropriate to accurately reflect the risk characteristics arising from the subject income stream. Application of the rate to the pro forma net operating income is shown in the chart below.

Pro Forma Technique Value Conclusion Hilltop Terrace Apartments - Phase I	Value 3 prospective subject to restricted rents
Net Operating Income	\$244,663
Overall Capitalization Rate	<u>6.13%</u>
Value Conclusion	3,990,055
Rounded To:	\$3,990,000
Source: Crown Appraisal Group	

Value 4, prospective, as conventional or unrestricted

As has been discussed, the prospective market value market value upon completion and as stabilized (unrestricted rents) assumes that the subject is operated as a conventional, market rate property.

The effective gross income, which is comprised primarily of apartment rent, should be above historic levels. The apartment rent will recognize the economic benefits of the renovation as the units will be in better physical (and functional) condition. The apartment rent will be constrained by market rent.

The total operating expense estimate should be lower due to renovation (reduced Repairs & Maintenance as well as Payroll) as well as reduced General & Administrative and Management expenses. The Marketing expense should be higher than historic, and there will be an explicit reserve expense.

Many of the parameters used in this valuation have been extensively discussed and analyzed. A summary of them follows.

Hilltop Terrace Apartme Operating Expense Estin		ase I	Value 4 prospective as conventional or unrestricted
Operating Expense Real Estate Taxes	<u>Cost/unit</u> 186		Discussion Based on the current real estate taxes of th subject as reported by the county, and increase to reflect the renovations
Insurance	380		Based on historic with support from market
Repairs & Maintenance	450		Below historic; reflects the renovation as well as the recognition that the property would not be as well maintained if it were to be operated as a market rate one
General & Administrative	205		Below historic; market rate properties have lowe general & administrative costs than subsidize properties
Management	5.00%		Percent of effective gross income rather than fe per occupied door per month
Utilities	108 556	Electric Water and sewer	Based on historic with support from market Based on historic with support from market
Payroll	650		Based on the size of the property, a total cost per year, or a cost per month, is the appropriate manner in which to develop this operating expense estimate. The expense recognizes the renovation and is based on the probable cost if the property were operated as a market rate one
Marketing	15		Above historic; market rate propertie require a higher cost for marketing
Reserve	250		Based on market participant attitudes reflecting the renovation

The pro forma and value conclusion are below.

Hilltop Terrace Apartmet Base Rent Revenue	nts - Pl	hase I			a	s aonuan	p tional or ut	Value 4 rospective
	Total	% of	Size	Total	Market Rent	s conveni		ii esti icieu
	Units	total	<u>(rsf)</u>	rsf	Rent/Month	Rent/sf	Monthly	Yearly
1 Bed, 1 Bath	10	18%	667	6,670	\$670	\$1.00	\$6,700	\$80,400
2 Bed, 1 Bath	26	47%	820	21,320	\$705	0.86	18,330	219,960
3 Bed, 1 Bath	17	31%	1,001	17,017	\$830	0.83	14,110	169,320
2 Bed, 1 Bath (Manager's Unit)	1	2%	848	848		Non-Re	evenue	
3 Bed, 1 Bath (Courtesy Officer)	1	2%	1,001	1,001		Non-Re	evenue	
Overall Totals/Averages	55	100%	852	46,856	712	0.84	39,140	469,680
Source: Crown Appraisal Group								

Pro Forma Operating Statement Hilltop Terrace Apartments - Phase I			as conv	p entional or u	rospective nrestricted
		55	units		Value 4
		% of EGI	Per Unit		Amount
Potential Rental Revenue		104.6%	\$8,540		\$469,680
Less: Vacancy and Collection Loss @	5.0%	-5.2%	-427		-23,484
Effective Rent		99.3%	8,113		446,196
Plus Other Revenue:					
Other Income		0.7%	55		3,025
Effective Gross Income		100.0%	8,168		449,221
Less: Operating Expenses					
Real Estate Taxes		2.3%	186		10,218
Insurance		4.7%	380		20,900
Repairs and Maintenance		5.5%	450		24,750
General and Administrative		2.5%	205		11,275
Management Fees		5.0%	408		22,461
Utilities					
Electric		1.3%	108	5,940	
Water/Sewer		<u>6.8%</u>	<u>556</u>	30,580	
Total Utilities		8.1%	664		36,520
Payroll		8.0%	650		35,750
Marketing		0.2%	15		825
Reserve		<u>3.1%</u>	<u>250</u>		<u>13,750</u>
Total Operating Expenses		39.3%	3,208		176,449
Net Operating Income		60.7%	4,959		272,772
Source: Crown Appraisal Group					

Pro Forma Technique Value Conclusion Hilltop Terrace Apartments - Phase I	Value 4 prospective as conventional or unrestricted
Net Operating Income	\$272,772
Overall Capitalization Rate	<u>6.75%</u>
Value Conclusion	4,041,067
Rounded To:	\$4,040,000
Source: Crown Appraisal Group	

Cost Approach Value 4, prospective, as conventional or unrestricted

The cost approach aggregates land value as if vacant, plus the cost to replace the existing improvements, less any accrued depreciation. The cost approach reflects value by recognizing that participants relate value to cost. Appraisal principles and concepts relating to this approach include substitution, supply and demand, balance, externalities, and highest and best use. Land valuation concepts and principles include anticipation, change, supply and demand, substitution, and balance. This approach provides an opinion of value principally based on the principle of substitution that states that:

No rational person would pay more for a property than that amount by which he or she can obtain, by purchase of a site and construction of a building, without undue delay, a property of equal desirability and utility.

Methodology

The cost approach involves several steps (presented below) that have been employed to project the value of the subject:

- Comparable land sales are typically analyzed and adjusted to provide an estimate of the subject's site as if vacant.
- The improvement cost was projected using the Marshall Valuation Service.
- The amount of accrued depreciation or obsolescence (physical, functional and economic) has been projected and deducted from the replacement cost opinion.
- The depreciated replacement cost opinion is then added to the land value projected for the subject site.
- The sum of these opinions produces an indication of value by the cost approach.

Value 8, Land Value

Typically, land sales within the area are utilized to develop a land value. However, a search for comparable land sales in the subject's market area found insufficient results. The reality is that few properties have been acquired to construct new multi-family properties in this part of the state. This is understood through a review of the rent comparables – the newest of these was constructed in 1990 - 27 years ago.

With the absence of comparable land sales, the appraiser is left with several alternative techniques. These include extraction, allocation, and a number of income capitalization methods such as land residual, ground rent capitalization, and discounted cash flow analysis.

Extraction and land residual methods have too many variables to be of use. (In part, improved sales are required, with an accurate knowledge of the contributory improvement value to those sales.) Ground rent capitalization is often used for properties that are ground leased. The discounted cash flow analysis is appropriate for subdivision development valuation. Neither of these are appropriate in this case.

Of the alternative techniques, allocation is left. As noted in <u>The Appraisal of Real Estate</u>, 14^{th} edition, this technique is applicable when relatively few sales are available, which is certainly the case here. However, the same text notes that the allocation method does not produce credible value indications unless ample sales data is available. This commentary is somewhat ironic – after all, if ample sales data was available, the allocation method would not even be considered by the appraiser.

Allocation, though, incorporates the principles of balance and contribution. That is, market participants recognize there is a land value for property that is based on typical ratios that translates to specific value conclusions. To that end, the appraiser has worked on many multifamily developments and had discussion with many developers of those properties. In major MSA locations, developers are willing to pay \$10,000 per unit to \$15,000 per unit for sites to develop multifamily. For smaller MSAs, land costs are somewhat less. In rural settings, the appraiser has observed and developers have indicated prices of \pm \$1,000 up to \pm \$8,000 per unit. The range is understandably large due to the variables inherent in the specific attributes of the particular site in question.

The subject is part of a number of properties that were appraised at the same time period. The properties that comprise this portfolio share similar locational features as the subject. The majority of the properties are located in rural Georgia areas. In the course of valuing these properties, a number of land sales were uncovered. Though the sales are not all in the same county, they share a number of attributes similar to the subject. They are generally recent and they are in a generally similar (non-urban) locale. The map and sales are summarized below.



						Sale	# of	Sale	Location	Adjusted				
Sale	County	Location	City	Sale Date Sa	ale Price	Size (ac) Price/ac	Units	Price unit	Adjustment	Price/unit	Buyer	Seller	Identification	Comme
	Houston	725 SR 96	Warner Robins	Nov-16 \$	75,000	12.450 \$ 6,024	72	\$ 1,042	-10%	\$ 938	The Laser Investment Group LLC	Sandia East II Apartments Inc.	0W0980159000	Multi-Far
2	Whitfield	3432 Dug Gap Rd SW	Dalton	Nov-16 \$	200,000	22.950 \$ 8,715					All Environmental Services, LLC	Jeannette S Longley	13-103-03-000	Comme
3	Hall	5941 Lights Ferry Rd	Flowery Branch	Oct-16 \$ 1	\$\$2,000	18.680 \$ 47,216					Southern Heritage Hm Bldrs LLC	McGowan Family Farming Partnership	0\$11\$ 001004A	Multi-Family/Comme
4	Glynn	5999 SR 99	Brunswick	Aug-16 \$	280,000	26.000 \$ 10,769					LWD Properties LLC	Ameris Bank	03-23259	Multi-Family/Comme
5	Baldwin	1963 N Jefferson St	Milledgeville	Aug-16 \$	93,000	11.000 \$ 8,455					Dan Tomin	First American Bank & Trust	088 003	Multi-Family Comme
6	Hall	2380 Spring Rd	Gainesville	Aug-16 S	645,000	10.120 \$ 63,735	101	\$ 6,386	-10%	\$ 5,748	Spring Road Group LLC	Henry B Humphries	08005 000042	Multi-Family Comme
7	Liberty	SEQ E Oglethorpe Hwy & McIntosh Lake Rd	Hinesville	May-16 5	299,000	5.660 \$ 52,827					Teramore Development LLC	Frier Land Holdings Inc.	101-039	Multi-Fa
8	Lumpkin	Rock House Rd	Dahlonega	Dec-15 \$	115,000	14.450 \$ 7,958					William Manson	RAD Enterprises (78-000-158-000	Multi-Fa
9	Jackson	915 Bill Wright Rd	Pendergrass	Nov-15 \$	90,000	15.000 \$ 6.000					CBD Investments LLC	Rocio Woody Altmann	078-029	Multi-Family Comme
10	Jackson	970 State St	Commerce	Sep-15 \$		12.000 \$ 29,167	48	\$ 7,292	-5%	\$ 6,927	Mason Manor LP	Olympia Construction Inc.	009-007C	Multi-Fr
11	Jones	140 Senior Center Way	Grav	Aug-15 \$	739,800	10.279 \$ 71.972	72	\$ 10,275	-25%	\$ 7,706	Water Tower Park Senior Village LP	Water Tower Park Investments	G07-00-037	Multi-Fr
12	Hall	5108 Mountain View Pky	Lula	Aug-15 S	250.325	29.450 \$ 8.500					William N Turk	Dac Enterprises Inc.	09-0053-00-009	Multi-Family Comme
	Bulloch	1881 S&S Railroad Bed Rd	Statesboro	May-15 S		38.600 \$ 15.000	176	\$ 3,290	-25%	\$ 2,467	Beacon Place Statesboro LLC		107 000005 007	Multi-F
	Catoosa	Summer Breeze & Sunny Ln	Summerville	Apr-15 \$		7.030 \$ 46,230				\$ 4,514	Summer Breeze Park LP	Johnny Coots & Dan Bradford	0023A080	Multi-Family Comme
	Houston	316 Brantley Rd	Warner Robins	Dec-14 \$		5.500 \$ 50,909			20030		Brantley MPH LLC	Georgia A Oliver		Multi-Family Comme
	Walker	Chickamaara Ave	Rossville	Oct-14 S		15 390 \$ 1.858					Daniel Burt	Stein Construction Co., Inc.	2005-034	Multi-Family Comm
	Franklin	SWO Commerce Rd & Cross Roads Ln	Carnesville	Oct-14 \$		17.610 \$ 3,123					Judy H Clay	CBNA-GA LLC	028-043	
18		1263 McEver Rd	Gainesville	Sep-14 S		33.320 \$ 18.007					America's Home Place, Inc.			Multi-Family/Comme
	Bulloch	350 Rucker Ln	Statesboro	Jul-14 \$1,5		24.060 \$ 75,769	237	\$ 7,692	-25%	\$ 5,769	The Hamptons Statesboro LLC	Rucker Holdings LLC N		Multi-Fr
	Troup	West St	Forest Park	Apr-14 \$		8.590 \$ 60,000		\$ 6,443		\$ 4,832	Forest Mill Apartments, LP	West Point Village, LLC		Multi-F
	Troup	911 N Greenwood St	Lagrange	Apr-14 S		7.900 \$ 22,152					Knight LLC	Margaret Ann Maglin		
	Cherokee	30 Laurel Canyon Village Cir	Canton	Mar-14 \$2,		50.550 \$ 42,770	350	\$ 6.177	-10%	\$ 5,559	Lifestyle at Laurel Canyon LLC	Laurel Canyon GP LLC		Multi-Family/O
	Jackson	NWO Mt Olive Rd & Harden Orchard Rd	Commerce	Mar-14 S		26.130 \$ 2.947					KRM Properties, LLC	CBNA-GA LLC		Multi-Family Comm
	Houston	1131 S Houston Lake Rd	Warner Robins	Feb-14 \$		13.370 \$ 10.845					KKLN Properties LLC	State Bank & Trust	0W1060 017000	Multi-Family Comm
25	Stephens	Turner Rd	Eastanollee	Feb-14 S		28.800 \$ 1,306						Chomper Real Estate, LLC	045B-053	Multi-Family Comm
	Carroll	1321 Voyvorn Rd	Carrolton	Jul-13 \$		14,780 \$ 33,491	120	\$ 4,125	-10%	\$ 3,713	Haven Campus Communities - Carrollton LLC	Yves R Hentzien		Multi-Family Comme
	Colquitt	2001 Tallokas Pointe Rd	Moultrie	May-13 \$		9.130 \$ 35,597	68	\$ 4,779		\$ 4,779	Talloukas Pointe Apartments LP	Lynn W Lasseter		Multi-Family Comme
	Houston	200 Creativew Church Rd	Warner Robins	Nov-12 \$1,		28.000 \$ 40,000		\$ 5,000		\$ 4,500	Asbury Parke Associates LLC	Houston Heathcare Properties Inc.		
	Dawson	2201 Perimeter Rd	Dawsonville	Jul-12 5		15.520 \$ 31,443		\$ 6,778		\$ 6,100	Farmington Woods LP	Daniel Louis Centofanti	93041	Multi-Fr
	Wayne	1401 S 1st St	Jesup	May-12 \$		11.660 \$ 24.374		\$ 6,459		\$ 5,813	Maria Senior Gardens LP	South Rincon Development Assoc	86A-9-1	Multi-F
	Thomas	1 Ashley Park Pl	Thomassille	Mar-12 \$		25.610 \$ 11,470		\$ 3,497		\$ 3,497	Ashley Park LLC	H & M Investment Group LLC		Muhi-Fe

As can be seen, fifteen of the sales are proposed for multi-family development. The number of proposed units is shown in the chart above.

Analysis and Value Conclusion

As shown, the unadjusted comparable land sales indicate a sale price per unit of \$1,042 to \$10,275. The low end range is for a property is a rural town in central Georgia that is located to the rear of commercial properties with limited visibility. The upper end of the range is for a property located in close proximity to the Atlantic Ocean. These comparable sales have been adjusted for location. This narrows the adjusted sale price per unit range to \$938 - \$7,706 with an average of \$4,857. Due to the subject's location, a value near the low to middle of the range is considered appropriate.

The auditor's appraised land value is \$93,225 or \$1,695/unit. This is near the low end of the range from the comparable land sales. A value conclusion closer to the low to middle of the comparable land sales is considered more appropriate.

A point value of \$2,000/unit is estimated for the subject land. This indicates an aggregate value of \$110,000 as of the date of valuation. This value is above the auditor's land value and between the low to middle of the range of the comparable sales.

Improvement Valuation

The <u>Marshall Valuation</u> service has been used to develop the replacement cost of the improvements. The chart below develops the improvement replacement cost, and the value via the cost approach.

mprovement Value Iilltop Terrace Apartments - Phase I					sul	bject to rest	Value 3 prospective ricted rents
	Square	Unadjusted	Current	Local	Total	Adjusted	Tota
	feet	Cost/sf	Multiplier	Multiplier	Multiplier	Cost/sf	Cos
Multiple Residences, Sec. 12, Average/Good, Class D	46,856	84.55	1.04	0.86	0.89	75.62	3,543,32
Additional buildings	813	84.55	1.04	0.86	0.89	75.62	61,48
				Total C	Cost Estimate		3,604,80
				Less:	Depreciation		
				H	Effective Age	5	
				E	conomic Life	60	
					Depreciation	8.3%	
				Total	Depreciation		300,40
				Impro	ovement Cost		3,304,40
]	Imp	rovement Co	st (rounded)		3,305,00

A base cost per square foot is developed. Adjustments are made for current and local multipliers; the adjusted cost is multiplied by the size of the improvements. After adjusting for the current and local cost multipliers, the undepreciated replacement cost estimate for the subject improvements is \$3,604,802.

Depreciation/Obsolescence Estimates for Improvements

A depreciated age-life method is used to estimate depreciation. There are two types of depreciation and/or obsolescence that need to be considered for the improvements. Physical deterioration and functional/economic obsolescence are considered. Following renovations, the improvements will be in good physical and functional condition. Marshall Valuation estimates the economic life of the improvements at 60 years. The effective age of the building (following renovations) is estimated at 5 years. Total depreciation of the subject improvements is estimated at 8.3% or \$300,400. The total depreciation is deducted from the undepreciated replacement cost opinion to arrive at a depreciated improvement cost opinion.

Entrepreneurial Incentive

Entrepreneurial incentive is defined in <u>The Appraisal of Real Estate</u>, 14th Edition, Appraisal Institute, as follows:

A market derived figure that represents the amount an entrepreneur expects to receive for his or her contribution to a project and risk.

Typically, properties like the subject are constructed as investment properties. Entrepreneurs, or developers/builders, of these properties usually seek profit margins of 12% to 25%. Rather than develop an explicit opinion of entrepreneurial incentive, this item is considered in the <u>Reconciliation</u> and <u>Final Value Opinion</u> section of the report. The reasoning for the treatment of entrepreneurial incentive in this manner is that entrepreneurial incentive is, in reality, only realized as a result of how

well a particular property meets market [participant] attitudes. The reality is that the incentive may be less than anticipated by a developer, or may be more, depending upon the circumstances.

Conclusion

The cost approach value opinion is reached by adding the land value and depreciated improvement cost opinions. *The following value indication, before entrepreneurial incentive, is reached for the subject.*

Cost Approach Summary Hilltop Terrace Apartments - Phase I	land value cost approach total	Value 8 Value 3
Land Value Depreciated Improvement Cost		\$110,000 <u>3,305,000</u>
Cost Approach Value Estimate (rounded) before entrepreneurial incentive		3,415,000
Source: Crown Appraisal Group		

Reconciliation and Final Value Opinion

The purpose of this assignment is to develop and report an opinion of value for Hilltop Terrace Apartments - Phase I. The specific real property interest, real estate, and type of value have been detailed within the body of this report. The values developed by the approaches are summarized as follows:

Reconciliation and Final Value Conclusions Hilltop Terrace Apartments - Phase I									
	Value 1	Value 2-RD	Value 3 prospective	Value 4 prospective					
	as conventional or unrestricted	subject to restricted rents	subject to restricted rents	as conventional or unrestricted					
Income Capitalization Approach	3,065,000	730,000	3,990,000	4,040,000					
Sales Comparison Approach	3,190,000	n/a	n/a	n/a					
Cost Approach before entrepreneurial incentive	n/a	n/a	3,415,000	n/a					
Source: Crown Appraisal Group									

The methodology and applicability of each approach has been previously explained.

Value 1

The income capitalization approach is the primary approach, with support from the sales comparison approach.

Value 2-RD

The income capitalization approach is the only approach considered applicable.

Value 3

The income capitalization approach is the primary approach, with support from the cost approach.

Value 4

The income capitalization approach is the primary approach, with support from the cost approach.

Therefore, based upon the analyses and conclusions contained within this report and subject to the assumptions and limiting conditions contained herein, the value opinions, as of the respective dates of valuation are:

Value Opinions	Date of Value	Value
Value 1 - as conventional or unrestricted	January 25, 2017	\$3,065,000
Value 2-RD - subject to restricted rents	January 25, 2017	\$730,000
Value 3 - prospective, subject to restricted rents	February 1, 2019	\$3,990,000
Value 4 - prospective, as conventional or unrestricted	February 1, 2019	\$4,040,000

Interest Credit Subsidy Value Opinion Value 5

Interest credit is a form of federal assistance available to eligible borrowers that reduces the effective interest rate of a loan. The USDA Rural Housing Service (RHS or RD) offers direct loans with favorable terms for affordable housing in the Rural Rental Housing Program and the Farm Labor Housing Program. The 515 loan falls within this program. In this case, Section 515 permanent loans for new construction and subsequent loans for rehabilitation include interest rates as low as 1 percent. These loans are made at a "note rate" of interest, but a "basic rate" of interest to the borrower is typically 1 percent. A monthly mortgage payment is calculated at the note rate of interest, and the loan is amortized at the note rate of interest, but the borrower's actual mortgage payment is based on the basic rate of 1 percent. The difference between the note rate payment and the basic rate payment is the *interest credit*. The borrower is effectively subsidized with an income stream represented by the monthly *interest credit* that is available for the term of the loan.

In appraisals of Section 515 and Section 538 funded properties, valuation of the *interest credit subsidy* (favorable financing) is part of the assignment when the *market value*, *subject to restricted rents*, must be concluded. When *interest credit subsidy* is the only favorable financing involved, the security value, on which the loan is based, has two components: 1) the *market value*, *subject to restricted rents*, of the real estate, and 2) the value of the *interest credit subsidy*.

The value of the *interest credit subsidy* from RD direct loans on most existing properties can be calculated by subtracting the monthly debt service at the below-market rate of interest from the monthly payment at the current rate offered for conventional loans and discounting the difference by the current conventional interest rate over the remaining loan term. For the subject, interest credit subsidy values are calculated for the existing Section 515 loan, the subsequent "new" 515 loan (the existing 515 loan that is rewritten with new terms), and the new Section 538 loan. These calculations are as of the [unrenovated] date of valuation and are summarized in the following chart:

alue 5					
Existing/Restated 515 Loan			New 538 Loan		
Existing Lender's Terms (market rate) Principal Balance of December 22, 2017 Conventional Loan Interest Rate Term of Existing Section 515 Loan (years)	\$1,134,022 5.250% 30		Market Rate Principal Balance Conventional Loan Interest Rate Term (years)	\$1,353,000 5.250% 30	
Loan Monthly Payment Restated Section 515 Loan Terms Principal Balance Interest Rate Term (years) Section 515 Loan Monthly Payment	\$6,262 \$1,134,022 1.000% 50 \$2,403		Conventional Loan Monthly Payment Section 538 Loan Terms Principal Balance Interest Rate Term (years) Section 538 Loan Monthly Payment	\$7,471 \$1,353,000 4.500% 40 \$6,083	
Monthly Savings from Below Market Financing Present Value of Monthly Savings from Below Market Financing	\$3,860	\$698.942	Monthly Savings from Below Market Financing Present Value of Monthly Savings	\$1,389	\$251.489
Note Rate Monthly Payment at Note Rate	3.000% \$3,651				
Future Value of Balloon Payment	\$658,368				
Present Value of Balloon Payment		<u>\$136,756</u>			
Value of Interest Credit Subsidy		\$562,185	Value of Interest Credit Subsidy		\$251,489

LIHTC Value Opinion Value 6

An annual LIHTC of \$106,967 is anticipated to be granted for the acquisition and rehabilitation of the subject. This low income housing tax credit will be granted annually over a 10-year term. The overall net sum of the LIHTC to the ownership entity of the subject over the 10-year term is \$1,069,670. The tax credits reduce the owner's tax liability. Thus, they have value to the owner. The tax credits can be transferred if the seller guarantees that the transfer will still maintain the LIHTC requirements.

Current LIHTC Market

Not surprising, LIHTC pricing has not remained static. In this case, according to the seller's representative, the purchase of the tax credits will be at \$0.92 per gross credit. This is the best evidence of the appropriate value of the tax credits. Please note, though, that the pricing is subject to change.

Value of Tax Credits

The value of the tax credits is a fairly simple calculation. The value is developed by taking the total tax credits and multiplying them by the appropriate pricing - in this case, \$0.92 per tax credit. The value is shown below.

artments - Phase I Value 6
106,967 <u>10</u> 1,069,670
0.92 Credits 983,998
C

State Tax Credits

An annual state tax credit of \$106,967 is anticipated to be granted for the acquisition and rehabilitation of the subject. This state tax credit will be granted annually over a 10-year term. The overall net sum of the state tax credit to the ownership entity of the subject over the 10-year term is \$1,069,670. The tax credits reduce the owner's tax liability. Thus, they have value to the owner. The tax credits can be transferred.

In this case, according to the seller's representative, the purchase of the tax credits will be at \$0.45 per gross credit. This is the best evidence of the appropriate value of the tax credits. Please note, though, that the pricing is subject to change.

The value of the tax credits is a fairly simple calculation. The value is developed by taking the total tax credits and multiplying them by the appropriate pricing - in this case, \$0.45 per tax credit. The value is shown below.

State Tax Credit Analysis	Hilltop Terrace Apartments - Phase I Value 6
<u>Period</u> Annual Tax Credits Years Total Tax Credits	106,967 <u>10</u> 1,069,670
Total Pricing	0.45 Value of Tax Credits 481,303
Source: Crown Appraisal Group	

Insurable Value Opinion Value 7

The insurable value opinion is shown below. The insurable value opinion is based on <u>Marshall</u> <u>Valuation Service</u> figures. The reported cost is the opinion to replace the improvements described within this report with improvements of generally similar utility (physical condition, quality, and functionality), under the assumption that the improvements need to be completely replaced for insurance coverage purposes.

USDA Rural Development Insurable Value Calculation				Value 7
Property Name Street Address City, County, State, Zip			4059	p Terrace Apartments - Phase I Martin Luther King Boulevard mden County, Georgia 31548
Base Cost Main Structure/sf Sprinkler/sf Other/sf Adjustments and/or Multipliers Total Base Cost per square foot Building Area square footage Total Replacement Cost New	1.04 ct	urrent cost	0.86 local cost	84.55 0.00 0.00 0.89 75.62 47,669 3,604,802
Exclusions Excavations Foundations Site Work Site Improvements Architect's Fees Underground Piping Total Exclusions	per sf 0.00 2.65 0.00 0.00 0.00 0.00 0.00 2.65	percent 0.0% 3.5% 0.0% 0.0% 0.0% <u>0.0%</u> 3.5%		0 126,168 0 0 0 0 126,168
Inclusions Applicance Packages Patios/Balconies <i>Total Inclusions</i>	<u>per unit</u> 750 250	<u>units</u> 55 55		41,250 <u>13,750</u> 55,000
Concluded Insurable Value Total Replacement Cost New Less Total Exclusions Plus Total Inclusions Concluded Insurable Value Source: Marshall Valuation; Crown Appraisal O				3,604,802 126,168 <u>55,000</u> 3,533,634

Certification

Andrew J. Moye

The undersigned hereby certifies that, to the best of his knowledge and belief, or as otherwise noted in the report:

- the statements of fact contained in this report are true and correct.
- the reported analyses, opinions, and conclusions are limited only by the reported assumptions and limiting conditions, and are my personal, impartial, and unbiased professional analyses, opinions, and conclusions.
- I have no present or prospective interest in the property that is the subject of this report, and no personal interest or bias with respect to the parties involved.
- I have performed no services, as an appraiser or in any other capacity, regarding the property that is the subject of this report within the three-year period immediately preceding acceptance of this assignment.
- I have no bias with respect to the property that is the subject of this report or to the parties involved with this assignment.
- my engagement in this assignment was not contingent upon developing or reporting predetermined results.
- my compensation for completing this assignment is not contingent upon the development or reporting of a predetermined value or direction in
 value that favors the cause of the client, the amount of the value opinion, the attainment of the stipulated results, or the occurrence of a subsequent
 event directly related to the intended user of this appraisal.
- my analyses, opinions, and conclusions were developed, and this report has been prepared, in conformity with the Uniform Standards of Professional Appraisal Practice.
- The reported analyses, opinions and conclusions were developed, and this report has been prepared, in conformity with the requirements of the Code of Professional Ethics and Standards of Professional Appraisal Practice of the Appraisal Institute
- The use of this report is subject to the requirements of the Appraisal Institute relating to review by its duly authorized representatives.
- As of the date of this report, I have completed the continuing education program for Designated Members of the Appraisal Institute.
- I have made a personal inspection of the property that is the subject of this report.
- no one provided significant real property appraisal assistance to the person signing this certification.

Andrew J. Moye, MAI, AI-GRS

ADDENDUM





Side & Rear



Family Room



Bedroom



Kitchen



Bathroom

PROJECT WORKSHEET FOR CREDIT AND RENTAL ASSISTANCE

						(SERVICING OFFICE USE ONLY)
	PART	I		Γ	1. Date Received in the Servi	cing Office:	
2. Borrower N	lame:				3 . Case Number :	4. Project N	Number :
5. Location o	f Project:				6. Report for the month of :		
7. Kind of L	oan :		8. Plan of Opera	l			
	RRH		-	Full Pro	ofit		T
	RCH			Plan I		Plan I	1
					0.h	Plan I	I RA
	LH			Section	8*	Plan F	RA
	Direct RRH]	Plan II	(w/Sec. 8)		
9. Loan No.:	10. Loan Paymt.:	11. Overage/ Surcharge:	12. Total Due:		RI	ENTAL ASSISTA	NCE
				18. R	A Agreement Number(s):		19. No. of Units Receiving RA This Month:
		Late Fees :	13.	20.0	bligation Balance Brought Fo	rward:	
		Total Payment Due:	14.				
		Less #21:	15.	21 . R	ental Assistance Requested th	is month:	
		Net Payment Due:	16.]			
		Net Payment Remitted:	17.	22 . R	emaining Obligation Balance	:	
Use Only for Pr	·		Section 8 U	Jnits x	24.	= 25.	
with New Const Section 8 Units HUD rent excee	when 26		- Section 8 U	Jnits x	HUD Rent	= 28.	
rate rent .			ADDITIONAL PAYM	1ENT I	RHS Note Rate Rent	29.	

In accordance with Rural Housing Service formula and procedures, all rental units are occupied by households who have executed Form 1944-8, "Tenant Certification" and are farm workers if this is the Labor Housing Project or if this is the Rental Housing Project, have incomes within the limitations as set forth in Rural Development regulations or the Project has written permission from RHS to rent to ineligible occupants on a temporary basis.

I certify that the statements made above and in Part II are true to the best of my knowledge and belief and are made in good faith. WARNING: Section 1001 of Title 18, United States code providers; "Whoever, in any matter within the jurisdiction of any department or agency of the United States knowingly and willfully falsifies, conceals or covers up by any trick, scheme, or device a material fact, or makes false, fictitious or fraudulent statements or representation, or makes or uses any false writing or document knowing the same or contain any false, fictitious or fraudulent statement or entry, shall be fined under this title or imprisoned not more than 5 years, or both.

30	31
	Signature - Borrower or Borrower's Representativ
Date	Signature - Borrower of Borrower's Representativ
*Includes previous Plan I S 8.	

According to the Paperwork Reduction Act of 1995, no persons are required to respond to a collection of information unless it displays a valid OMB control number. The valid OMB control number for this collection is 0575-0033. The time required to complete this information collection is estimated to average 40 minutes per response, including the time for reviewing instructions, searching existing data sources, gathering and maintaining the data needed, and completing and reviewing the collection of information.

1. Apt. No.	2. Type	3. Nbr. In Unit	4. Initial Occu- pancy Date	5. Cert. Exp. Date	6. Leased To:	7. Basic Rent	8. Note Rate Rent	9. HUD Rent	10. GTC	11. Utility Allowance	12. NTC	13. Amt.Due Tenant to Cover Util	14. Rental Assistance Due Borrower	15. Overage and/or Sur- charge
				I	TOTALS	I					16.		17.	18.

1. Apt. No.	2. Type	3. Nbr. In Unit	4. Initial Occu- pancy Date	5. Cert. Exp. Date	6. Leased To:	7. Basic Rent	8. Note Rate Rent	9. HUD Rent	10. GTC	11. Utility Allowance	12. NTC	13. Amt.Due Tenant to Cover Util	14. Rental Assistance Due Borrower	15. Overage and/or Sur- charge
				I	TOTALS	l					16.		17.	18.

1. Apt. No.	2. Type	3. Nbr. In Unit	4. Initial Occu- pancy Date	5. Cert. Exp. Date	6. Leased To:	7. Basic Rent	8. Note Rate Rent	9. HUD Rent	10. GTC	11. Utility Allowance	12. NTC	13. Amt.Due Tenant to Cover Util	14. Rental Assistance Due Borrower	15. Overage and/or Sur- charge
				I	TOTALS	l					16.		17.	18.

1. Apt. No.	2. Type	3. Nbr. In Unit	4. Initial Occu- pancy Date	5. Cert. Exp. Date	6. Leased To:	7. Basic Rent	8. Note Rate Rent	9. HUD Rent	10. GTC	11. Utility Allowance	12. NTC	13. Amt.Due Tenant to Cover Util	14. Rental Assistance Due Borrower	15. Overage and/or Sur- charge
				I	TOTALS	l					16.		17.	18.

	HILLTOP TERRA	ce I: Histor	ICAL OPERA	TING EXPENS	SES		
	2012 Actual	2013A	2014 Actual	2015 Actual	2016 Actual	2016 Budget	Post Rehab Pro
Maintenance & Repairs					(YTD)		Forma
R & M Payroll	-	21,534.20	19,601.05	24,798.96	-	23,741.54	26,762.00
R & M Supply	-	4,102.51	5,433.42	6,022.87	-	6,913.33	3,012.00
R & M Contract	-	235.84	2,702.94	144.41	-	266.67	200.00
Decorating / TO Painting	-	1,009.01	1,588.10	1,618.09	-	1,800.00	809.00
Snow Removal	-	-	-	-	-	-	_
Elevator Maintenance	-	-	-	-	-	-	-
Grounds	-	379.40	1,155.91	421.57	-	1,200.00	1,450.00
Services / Extermination	-	7,696.53	5,944.87	5,124.43	-	6,540.00	6,255.00
Capital Improvements (Operations)	-	10,161.15	8,366.69	-	-	-	500.00
Other - R&M Expenses (DESCRIBE)	-	-	-	-	-	-	-
Subtotal	-	45,118.64	44,792.98	38,130.33	-	40,461.54	38,988.00
Utilities							
Electricity	-	7,603.09	6,710.40	5,931.68	-	6,960.00	6,960.00
Water	-	20,876.61	20,271.43	15,296.59	-	17,040.00	13,600.00
Sewer	-	20,876.66	20,271.40	15,296.54	-	17,040.00	13,600.00
Fuel	-	600.08	637.33	538.08	-	660.00	660.00
Trash Removal	-	4,303.68	4,303.68	3,686.40	-	4,560.00	4,560.00
Other - Utilities (DESCRIBE)	-	-	-	-	-	-	-
Subtotal	-	54,260.12	52,194.24	40,749.29	-	46,260.00	39,380.00
Administrative	_				_		
Site Management Payroll	-	13,503.18	14,377.79	14,279.51	-	14,535.42	16,261.00
Management Fee	-	28,213.00	28,124.00	29,118.00	-	29,892.00	31,164.00
Accounting	-	5,500.00	5,750.00	6,075.00	-	7,700.00	6,075.00
Audit	-	-	-	-	-	-	-
Legal	-	(144.00)	572.19	351.00	-	442.67	443.00
Advertising	-	34.95	49.61	86.85	-	420.00	200.00
Telephone	-	635.22	668.82	737.14	-	780.00	780.00
Office Supplies	-	1,374.19	1,542.77	2,790.08	-	1,486.67	2,790.00
Office Furniture & Equipment	-	-	-	-	-	-	-
Training	-	309.38	-	-	-	466.67	350.00
Health Insurance & Other Benefits	-	6,038.31	4,725.69	8,797.93	-	8,962.28	8,962.00
Payroll Taxes	-	2,952.32	2,844.13	3,474.51	-	3,662.45	3,850.00
Workman's Compensation	-	1,326.50	1,562.55	1,170.56	-	1,068.27	1,592.00
Other - Administrative (DESCRIBE)	-	1,058.25	758.34	1,019.10	-	1,013.33	830.00
Subtotal	-	60,801.30	60,975.89	67,899.68	-	70,429.75	73,297.00
Taxes & Insurance							
Real Estate Taxes	-	9,963.05	9,161.75	9,000.62	-	10,994.40	10,801.00
Special Assessments	-	2,606.89	2,453.63	417.00	-	533.33	450.00
Misc Taxes, Licenses & Permits	-	483.22	835.85	620.57	_	520.00	705.00
Property & Liability Insurance	-	18,378.00	20,938.00	22,009.80	-	24,380.40	40,662.00
Fidelity Coverage Insurance	-	-	-	-	-	-	-
Other - Insurance (DESCRIBE)	·	-	-	-	-	-	-
Subtotal		31,431.16	33,389.23	32,047.99	-	36,428.13	52,618.00
TOTAL OPERATING EXPENSES	-	191,611.22	191,352.34	178,827.29	-	193,579.42	204,283.00

	HILLTOP TERRAC	ce I: Histori	CAL OPERAT	TING STATEM	ENT	
	2012 Actual	2013A	2014 Actual	2015 Actual	2016 Actual (YTD)	2016 Budget
1. Rental Income	-	145,481.00	149,985.00	145,314.00	-	176,172.00
2. RHS Rental Assist. Received	-	128,668.00	121,017.00	122,265.00	-	96,000.00
3. Application Fees	-	180.00	270.00	225.00	-	-
4. Laundry and Vending Income	-	740.00	880.00	850.00	-	900.00
5. Interest Income	-	31.06	104.27	22.04	-	33.33
6. Tenant Charges	-	5,580.00	2,102.00	1,103.00	-	1,506.67
7. Other - Project Sources	-	188.00	811.60	855.20	-	250.67
8. Less (Vcncy @ Cntgncy Allw)	-	-	-	-	-	-
9. Less (Agncy Aprvd Incentv)	-	-	-	-	-	-
10. Sub-Ttl [(1 thru 7) - (8@9)]	-	280,868.06	275,169.87	270,634.24	-	274,862.67
11. Cash - Non Project	-	-	-	-	-	-
12. Authorized Loan (Non-RHS)	-	-	-	-	-	-
13. Transfer From Reserve	-	16,733.15	26,920.41	-	-	20,000.00
14. Sub-Total (11 thru 13)	-	16,733.15	26,920.41	-		20,000.00
15. Total Cash Sources (10+14)	-	297,601.21	302,090.28	270,634.24	-	294,862.67
16. Total O&M Exp (From Part II)	-	191,611.22	191,352.34	178,827.29	-	193,579.42
17. RHS Debt Payment	-	38,272.80	38,272.80	16,670.03	-	38,272.80
18. RHS Payment (Overage)	-	9,752.00	8,894.00	5,818.00	-	-
19. RHS Payment (Late Fee)	-	-	-	-	-	-
20. Reductn In Prior Yr Pybles	-	-	-	-	-	-
21. Tenant Utility Payments	-	2,475.00	2,102.00	3,167.00	-	-
22. Transfer to Reserve	-	37,224.35	28,635.49	-	-	-
23. RTN Owner / NP Asset Mgt Fee	-	6,312.00	-	-	-	8,416.00
24. Sub-Total (16 thru 23)	-	285,647.37	269,256.63	204,482.32	-	240,268.22
25. Authzd Debt Pymnt (NonRHS)	-	-	-	-	-	-
26. Capital Budget (III 4-6)	-	16,733.15	26,920.41	-	-	20,000.00
27. Miscellaneous	-	(22,169.04)	(13,621.00)	-	-	-
28. Sub-Total (25 thru 27)	-	(5,435.89)	13,299.41	-	-	20,000.00
29. Total Cash Uses (24+28)	-	280,211.48	282,556.04	204,482.32	-	260,268.22
30. Net (Deficit) (15-29)	-	17,389.73	19,534.24	66,151.92	-	34,594.45
31. Beginning Cash Balance	-	76,148.62	69,485.31	-	-	-
32. Accrual To Cash Adjustment	-	(24,053.04)	(12,931.80)	-	-	-
33. Ending Cash Balance	-	69,485.31	76,087.75	66,151.92	-	34,594.45



December 28, 2015

Mr. Martin H. Petersen Hallmark Management Inc. 3111 Paces Mill Rd., Suite A-250 Atlanta, GA 30339

RE: Colerain, Ltd. (Hilltop Terrace Apts.) 2016 Proposed Budget

The above document has been reviewed and approved by our office. This is effective January 1, 2016.

The following items are noted:

- 1. The reserve account is on track.
- 2 Property appears to be maintained.
- 3. Management Fee is approved at \$47.00 POU/MONTH.

Please call our office if you have any questions.

SANDRA R. BRYANT, Area Specialist For: Ricky P. Sweat, Area Manager USDA/Rural Development

Enclosures

Rural Development • Douglas Service Center 703 East Ward St., Douglas, GA 31533 sandra.bryant@ga.usda.gov, <u>http://www.rurdev.usda.gov/ga/</u> Voice (478) 934-6392, Ext 111 • TDD (770) <u>253-2555</u> • Fax (478) 934-2597

USDA is an equal opportunity provider and employer.

If you wish to file a Civil Rights program complaint of discrimination, complete the USDA Program Discrimination Complaint Form (PDF), found online at http://www.ascr.usda.gov/complaint_filing_cust.html, or at any USDA office, or call (866) 632-9992 to request the form. You may also write a letter containing all of the information requested in the form. Send your completed complaint form or letter to us by mail at U.S. Department of Agriculture, Director, Office of Adjudication, 1400 Independence Avenue, S.W., Washington, D.C. 20250-9410, by fax (202) 690-7442 or email at program.intake@usda.gov.



United States Department of Agriculture

December 28, 2015

Mr. Martin H. Petersen Hallmark Mgmt. Inc. 3111 Paces Mill Rd., Suite A-250 Atlanta, GA 30339

RE: RENT INCREASE and UTILITY ALLOWANCE CHANGE

You are hereby notified <u>COLERAIN, LTD; D/B/A HILLTOP TERRACE APTS.</u> project(s), and considered all justifications provided by project management [and comments provided by tenants]. The Rural Development has approved the following rent (occupancy charge) and/or utility allowance rates listed below. The changes for all units will become effective on <u>JANUARY 1, 2016</u> or later effective date in accordance with state or local laws.

The change is needed for the following reasons: Increase in Operating and Maintenance costs.

The approved changes are as follows:

Unit Size	Present Rent	Approv	ed Rent			
	(Occupancy Charge)	(Occupancy Charge)				
	Basic Note Rate	Basic	Note Rate			
1-Bedroom	\$393 \$553	\$408	\$568			
2-Bedroom	\$424 \$610	\$439	\$625			
3-Bedroom	\$446 \$662	\$461	\$677			

The approved utility allowance changes are as follows:

Unit Size	Present Utility		Approved Utility
	Allowance		Allowance
1-Bedroom	\$98	-	NO CHANGE
2-Bedroom	\$99		NO CHANGE
3-Bedroom	\$150		NO CHANGE

Should you have any questions or concerns, you may contact Rural Development. The Rural Development Servicing Office address is: 703 East Ward St., Douglas, GA 31533.

Rural Development • Douglas Service Center

703 East Ward St., Douglas, GA 31533

sandra.bryant@ga.usda.gov, <u>http://www.rurdev.usda.gov/ga/</u> Voice (478) 934-6392, Ext 111 • TDD (770) 253-2555 • Fax (478) 934-2597

USDA is an equal opportunity provider and employer.

If you wish to file a Civil Rights program complaint of discrimination, complete the USDA Program Discrimination Complaint Form (PDF), found online at http://www.ascr.usda.gov/complaint_filing_cust.html, or at any USDA office, or call (866) 632-9992 to request the form. You may also write a letter containing all of the information requested in the form. Send your completed complaint form or letter to us by mail at U.S. Department of Agriculture, Director, Office of Adjudication, 1400 Independence Avenue, S.W., Washington, D.C. 20250-9410, by fax (202) 690-7442 or email at program.intake@usda.gov.

You must notify the tenants (members) of Rural Development's approval of the rent (occupancy charge) and utility allowance changes by posting this letter in the same manner as the "NOTICE TO TENANTS (MEMBERS) OR PROPOSED RENT (OCCUPANCY CHARGE) AND UTILITY ALLOWANCE CHANGE." This notification must be posted in a conspicuous place and cannot be substituted for the usual written notice to each individual tenant (member).

This approval does not authorize you to violate the terms of any lease (occupancy agreement) you currently have with your tenants (members).

For those tenants (members) receiving rental assistance (RA), their costs for rent (occupancy charge) and utilities will continue to be based on the higher of 30 percent of their adjusted monthly income or 10 percent of gross monthly income or if the household is receiving payments for public assistance from a public agency, the portion of such payments which is specifically designated by that agency to meet the household's shelter cost. If tenants are receiving Housing and Urban Development (HUD) Section 8 subsidy assistance, their costs for rent and utilities will be determined by the current HUD formula.

You may file an appeal regarding the rate and utility allowance change as approved. An appeal must be received in the Regional Office no later than 30 calendar days after receipt of the adverse decision. The appeal should state what agency decision is being appealed and should include, if possible, a copy of the adverse decision and a brief statement of why the decision is wrong. A copy of the appeal request should be sent to the agency.

You must inform the tenants (members) of their right to request an explanation of the rate and utility allowance change approval decision within 45 days of the date of this notice by writing to (Ricky P. Sweat, A.D., USDA/RD, 703 East Ward St., Douglas, GA 31533). All tenants (members) are required to pay the changed amount of rent (occupancy charge) as indicated in the notice of approval.

Any tenant who does not wish to pay the Rural Development approved rent changes may give the owner a 30-day notice that they will vacate. The tenant will suffer no penalty as a result of this decision to vacate, and will not be required to pay the changed rent.

However, if the tenant later decides to remain in the unit, the tenant will be required to pay the changed rent from the effective date of the changed rent.

Sincerely,

Sandra P. Brugent

SANDRA R. BRYANT, Area Specialist For: Ricky P. Sweat, Area Director USDA/Rural Development

,


v

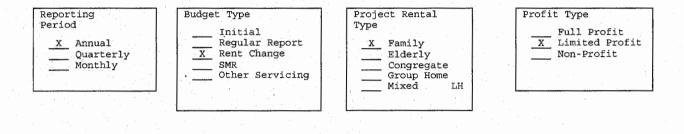
Multi-Family Information System (MFIS) Proposed Budget

12/15/201 Date: 1 of 9

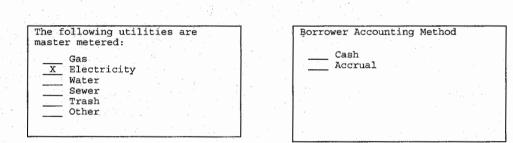
Page:

Project Name:	HILLTOP TERRACE
Borrower Name:	COLERAIN LTD
Borrower ID and Project No:	507786511 02-2
Date of Operation:	12/10/1982





I hereby request _____ units of RA. Current number of RA units 34



7

Multi-Family Information System (MFIS)

Proposed Budget

Date: 12/15/201

5 Page: 2 of 9

Borrower Name: COLERAIN LTD Classification: A Fiscal Ye	ar: 2016 Version	Borr ID: 5077 h: 01/01/2016 TRAN		2-2 Paid Code: Active y Project Analyzed: N
				r
Item	Current Budget	Actual	Proposed Budget	Comment
Effective Dates:	01/01/2015	01/01/2015	01/01/2016	
Ending Dates:	12/31/2015	12/31/2015	12/31/2016	
PART I - CASH FLOW STATEMENT	<u>and a state of the state of th</u>	· · · · · · · · · · · · · · · · · · ·		
Operational Cash Sources	270,432.00		279,972.00	T
1. Rental Income			219,912.00	
2. RHS Rental Assist. Received	in the second second			
3. Application Fee Received				
4. Laundry And Vending	900.00			
5. Interest Income	156.00		25.00	
6. Tenant Charges	3,015.00		1,665.00	
7. Other - Project Sources	282.00	The second second second		APP FEES
8. Less (Vcncy @ Cntgncy Allw)	-7,800.00		-7,800.00	······································
9. Less (Agncy Aprvd Incentv)	0.00		0.00	
10. Sub-Tt1 [(1 thru 7)-(8@9)]	266,985.00		275,044.00	
Non-Operational Cash Sources		<u> </u>		you who can and any other state
11. Cash - Non Project	0.00		0.00	· · · ·
12. Authorized Loan (Non-RHS)	0.00		0.00	
13. Transfer From Reserve	26,200.00		15,000.00	
14. Sub-Total (11 thru 13)	26,200.00		15,000.00	
15. Total Cash Sources (10+14)	293,185.00		290,044.00	
Operational Cash Uses				. •
16. Ttl O@M Exp (From Part II)	207,217.26		235,953.06	
17. RHS Debt Payment	38,272.80		38,272.80	
18. RHS Payment (Overage)				
19. RHS Payment (Late Fee)				
20. Reductn In Prior Yr Pybles				
21. Tenant Utility Payments	A Design of the second s			
22. Transfer to Reserve	14,991.00		14,991.00	
23. RTN Owner/NP Asset Mgt Fee	6,312.00		6,312.00	
24. Sub-Total (16 thru 23)	266,793.06		295,528.86	
Non-Operational Cash Uses	1	-		· · · · · · · · · · · · · · · · · · ·
25. Authzd Debt Pymnt (NonRHS)	0.00		0.00	
26. Capital Budget (III 4-6)	26,200.00		15,000.00	
27. Miscellaneous	0.00	See Pipe	0.00	
28. Sub-Total (25 thru 27)	26,200.00		15,000.00	
29. Total Cash Uses (24+28)	292,993.06		310,528.86	
30. Net (Deficit) (15-29)	191.94		-20,484.86	
Cash Balance			······································	L
31. Beginning Cash Balance	59,001.00		75,621.00	1
32. Accrual To Cash Adjustment				······································
33. Ending Cash Bal (30+31+32)	59,192.94		55,136.14	

Report: FIN1000

Multi-Family Information System (MFIS) Proposed Budget

Date: 12/15/201

Page: 3 of 9

Classification: A Fiscal Ye	ar: 2016 Version	n: 01/01/2016 TRANS	MITD Totals: B	y Project Analyzed: N
Item	Current	Actual	Proposed	Commont
Effective Dates:	Budget 01/01/2015	01/01/2015	Budget 01/01/2016	Comment
Ending Dates:	12/31/2015	12/31/2015	12/31/2016	
				tana an pana ana ana ana -
PART II - O@M EXPENSE SCHEDULE				
	terre and the second			Anna Aller, Aller 's Mar I dire Aller
1. Maint. @ Repairs Payroll	22,951.03		23,774.66	
2. Maint. @ Repairs Supply	6,040.00		6,300.00	
3. Maint. @ Repairs Contract	200.00		200.00	
4. Painting	1,650.00	Rect is included and a second s	1,800.00	······································
5. Snow Removal	0.00		0.00	
6. Elevator Maint./Contract	0.00		0.00	
7. Grounds	900.00		900.00	
8. Services	6,360.00		5,865.00	
9. Cptl Bgt(Part V operating)	12,640.00	Party Strange City and and	45,000.00	· · · · · · · · · · · · · · · · · · ·
10. Other Operating Expenses	0.00		0.00	
11. Sub-Ttl O@M (1 thru 10)	50,741.03		83,839.66	
12. Electricity	7,200.00		6,960.00	
13. Water	19,440.00		17,040.00	
14. Sewer	19,440.00		17,040.00	
15. Fuel (Oil/Coal/Gas)	756.00		660.00	
16. Garbage @ Trash Removal	4,500.00		4,560.00	the second s
17. Other Utilities	0.00		0.00	
18. Sub-Ttl Util. (12 thru 17)	51,336.00		46,260.00	
19. Site Management Payroll	14,550.35		14,664.05	
20. Management Fee	29,256.00		29,892.00	· · · · · · · · · · · · · · · · · · ·
21. Project Auditing Expense	5,775.00		5,775.00	and the second sec
22. Proj. Bookkeeping/Accuting	0.00		0.00	
23. Legal Expenses	1,366.00		332.00	
24. Advertising	410.00		410.00	
25. Phone @ Answering Service	780.00		780.00	
26. Office Supplies	1,930.00		1,560.00	
27. Office Furniture @ Equip.	0.00		0.00	
28. Training Expense	400.00		350.00	
29. Hlth Ins. @ Other Benefits	7,942.62		9,740.13	
30. Payroll Taxes	3,670.49	an a	3,571.88	
31. Workmans Compensation	1,196.78	and the second second	1,079.89	
32. Other Admin.Expenses	775.00	and a start of the second s	895.00	MILEAGE, BANK CHG, CREDIT CK
33. Sub-Ttl Admin (19 thru 32)	68,052.24	and the second secon	69,049.95	
34. Real Estate Taxes	11,955.66		10,994.40	
35. Special Assessments	500.00	1. Starten and the second	500.00	
36. Othr Taxes, Lonses, Permts	668.58	and a state of the	651.60	SOFTWARE BUSINESS LIC
37. Property @ Liability Ins.	23,963.75	And And And And	24,657.45	
38. Fidelity Coverage Ins.	0.00		0.00	
39. Other Insurance	0.00		0.00	
40. Sub-Ttl Tx/In (34 thru 39)	37,087.99		36,803.45	
1. Ttl O@M Exps (11+18+33+40)	207,217.26		235,953.06	

Multi-Family Information System (MFIS) Proposed Budget

Date: 12/15/201

5 Page: 4 of 9

Project Name: HILLTOP TERRACE				g Office: 606 County: 20				
Borrower Name: COLERAIN LTD		Borr ID: 5077						
Classification: A Fiscal Yea	r: 2016 Versio	n: 01/01/2016 TRAN	SMITD Totals: By	/ Project Analyzed: N				
Item	Current		Proposed					
ICEM	Budget	Actual	Budget	Comment				
Effective Dates:	01/01/2015	01/01/2015	01/01/2016	Commerce				
Ending Dates:	12/31/2015	12/31/2015	12/31/2016					
	na an ini na anna an a			L				
PART III - ACCT BUDGET/STATUS	<u></u>			· · · · · · · · · · · · · · · · · · ·				
Reserve Account	na ang <u>ang an</u> ang							
1.Beginning Balance	48,958.94		54,565.26					
2. Transfer to Reserve	14,991.00	Construction of the Construction of the	14,991.00					
Transfer From Reserve	••••••••••••••••••••••••••••••••••••••			.				
3. Operating Deficit	0.00	4 A A A A A A A A A A A A A A A A A A A	0.00					
4. Cptl Bgt (Part V reserve)	26,200.00		15,000.00					
5. Building @ Equip Repair	0.00		0.00	· · · · · · · · · · · · · · · · · · ·				
6. Othr Non-Operating Expenses	0.00		0.00					
7. Total (3 thru 6)	26,200.00	and the second sec	15,000.00					
8. Ending Balance [(1+2)-7)]	37,749.94		54,556.26	***************************************				
General Operating Account			·····	<u> </u>				
Beginning Balance	8 (<u>6</u>	1870	1997 (M. 1997)	and a second				
Ending Balance			upor de					
Real Estate Tax And Ins Escrow	· · · · ·							
Beginning Balance								
Ending Balance								
Tenant Security Deposit Acct								
Beginning Balance								
Ending Balance	Providence and the							
1 8	· · · · · · · · · · · · · · · · · · ·							
Number of Applicants on Waiting Li	st	0 Reserve Acct	. Req. Balance	-41,981.9				
Number of Applicants Needing RA		Amount Ahead	Amount Ahead/Behind					

Multi-Family Information System (MFIS) Proposed Budget

12/15/201 5 5 of 9 Date:

Page:

	wer	Name:	COLE	OP TERF RAIN LT Fi	D	:2016 Ve		Orr ID: 5 01/2016 T	077865	11 Pr	j Nbr:	02-2		County: 20 de: Active nalyzed: N	
ART I	VRE	NT SC	HEDIL					h							
			1	- <u>(</u>		LLOWANCE: 0	1 (01 (0015				1. 	<u> </u>			
A. CU	·	- 19 - 19 - 19 - 19 - 19 - 19 - 19 - 19	<u>1997</u>	5	OLTUTIX N			1							
	Unit Description						ental Rate	and the second	1.1				ach Rate	-	
Туре		e HC	Rev	Unit		Basic	Note	HUD		asic	Note		HUD	Allowance	
In the	2	A11			26	424	610		0 1	32,288	190	,320		0	. 9
1	3	A11			17	446	662		0	90,984	135	,048		0	150
1	1	A11			10	393	553		0	47,160	66	,360	ter ter ser ser ser ser ser ser ser ser ser s	0	98
							CURRENT R	ENT TOTAL	5 2	70,432	391	,728		0	
				<u>.</u>											
EFFEC					e de la companya de l	OWANCE: 01/					1.1.1			1	
				ption		Jtility Type									
Туре	Siz	e H	CR	ev	Unit	Elect	Gas	S	ewer	Tr	ash	Otl	ner	Total Allo	W
N	2	Al	1			9	9	0	C)	0		0		99
N	3	Al	L			15	0	0	, C)	0	· · ·	0		150
N	1	Al	L			9	8	0	C)	0	1	0		98
			2.200				07/07/007	-						· · · · · · · · · · · · · · · · · · ·	
В. РК					CS/UTLLIY	ALLOWANCE:			·					· · · · · · · · · · · · · · · · · · ·	
				ption		Re	ental Rates	5			Income	From E	ach Rate	Utility	
Туре	Size	∋ HC	Rev	Unit	Number	Basic	Note	HUD	Ba	asic	Note		HUD	Allowance	
r, it	2	A11			26	439	625		0 1	36,968	195	,000		0	99
ri.	3	All			17	461	677		0	94,044	138	,108		0	150
	1	A11			10	408	568		0	48,960	68	,160	1	0	98
					1		PROPOSED R	ENT TOTAL	2	79,972	401	268	******	0	
															· · ·
EFFEC	· .					OWANCE: 01/0		,							
	τ			ption	Ţ	Jtility Type	S			7				· 1	
Туре	Siz	е н	C R	ev	Unit	Elect	/ Gas	S	ewer	Tra	ash	Otl	ner	Total Allow	w
1	2	A1.				99	Э	0	0	1	0		0		99
1	3.	A1.				150	5	0	0		0		0		150
										1					

Multi-Family Information System (MFIS)

Date: 12/15/201 5

Proposed Budget

			Э
Page:	6	of	9

Item	Proposed Number	Proposed From	Actual From	Proposed From	Actual From	Actual Total	Total Actual
Effective Dates:	Units/Items 01/01/2015	Reserve 01/01/2016	Reserve 01/01/2015	Operating 01/01/2016	Operating 01/01/2015	Cost 01/01/2015	Units/Items 01/01/2015
Ending Dates:	12/31/2015	01/01/2010	12/31/2015	01/01/2018	12/31/2015	12/31/2015	12/31/2015
ANNUAL CAPITAL BUDGET		· · ·					
Appliances		<u> </u>					
Appliances - Range	2	0.00	0.00	1,000.00	0.00	0.00	0
Appliances - Refrigerator	3	0.00	0.00	1,950.00	0.00	0.00	0
Appliances - Range Hood	0	0.00	0.00	0.00	0.00	0.00	0
Appliances - Washers @	0	0.00	0.00	0.00	0.00	0.00	0
Drvers							
Appliances - Other	0	0.00	0.00	0.00	0.00	0.00	0
Carpet and Vinyl		1. S.			·		
Carpet @ Vinyl - 1 Br.	4	0.00	0.00	1,900.00	0.00	0.00	0
Carpet @ Vinyl - 2 Br.	5	0.00	0.00	3,000.00	0.00	0.00	0
Carpet @ Vinyl - 3 Br.	4	0.00	0.00	3,250.00	0.00	0.00	0
Carpet @ Vinyl - 4 Br.	0	0.00	0.00	0.00	0.00	0.00	0
Carpet @ Vinyl - Other	0	0.00	0.00	0.00	0.00	0.00	0
Cabinets							
Cabinets - Kitchens	0	0.00	0.00	0.00	0.00	0.00	0
Cabinets - Bathroom	0	0.00	0.00	0.00	0.00	0.00	0
Cabinets - Other	0	0.00	0.00	0.00	0.00	0.00	0
Doors						-	1
Doors - Exterior	0	0.00	0.00	0.00	0.00	0.00	0
Doors - Interior	0	0.00	0.00	0.00	0.00	0.00	0
Doors - Other	0	0.00	0.00	0.00	0.00	0.00	0
Window Coverings		0.00		0.00	0.00		L
Window Coverings - Detail	0	0.00	0.00	0.00	0.00	0.00	0
Window Coverings - Other	0	0.00	0.00	0.00	0.00	0.00	0
Heat and Air Conditioning	<u> </u>	0.00	0.00	0.00	0.00	0.00	
Heat @ Air - Heating	0	0.00	0.00	0.00	0.00	0.00	0
Heat @ Air - Air	6		0.00			0.00	0
Conditioning	0	0.00	0.00	9,000.00	0.00	0.00	0
Heat @ Air - Other	0	0.00	0.00	0.00	0.00	0.00	0
Plumbing		-					
Plumbing - Water Heater	3	0.00	0.00	900.00	0.00	0.00	. 0
Plumbing - Bath Sinks	0	0.00	0.00	0.00	0.00	0.00	0
Plumbing - Kitchen Sinks	0	.00.00	0.00	0.00	0.00	0.00	0
Plumbing - Faucets	0	0.00	0.00	0.00	0.00	0.00	0
Plumbing - Toilets	0	0.00	0.00	0.00	0.00	0.00	0
Plumbing - Other	0	0.00	0.00	0.00	0.00	0.00	0
Major Electrical			l <u> </u>				L
Major Electrical - Detail	0	0.00	0.00	0.00	0.00	0.00	0
Major Electrical - Other	0	0.00	0.00	0.00	0.00	0.00	0
Structures		0.00	0.00	0.00	0.00	0.00	
			0.00	0.00	0.00		1
Structures - Windows	0	0.00	0.00	0.00	0.00	0.00	0
Structures - Screens	0	0.00	0.00	0.00	0.00	0.00	0
Structures - Walls	0	0.00	0.00	0.00	0.00	0.00	C
Structures - Roofing	0	15,000.00	0.00	15,000.00	0.00	0.00	0
Structures - Siding	0	0.00	0.00	0.00	0.00	0.00	0
Structures - Exterior	0	0.00	0.00	0.00	0.00	0.00	0
Painting Structures - Other	0	0.00	0.00	0.00	0.00	0.00	0

Report: FIN1000

Multi-Family Information System (MFIS) Proposed Budget

Date: 12/15/201 5

Page: 7 of 9

Project Name: HILLTOP TERRACEState: 10Servicing Office: 606County: 20Borrower Name: COLERAIN LTDBorr ID: 507786511Prj Nbr: 02-2Paid Code: ActiveClassification: AFiscal Year: 2016Version: 01/01/2016TRANSMITDTotals: By ProjectAnalyzed: N

Item	Proposed Number Units/Items	Proposed From Reserve	Actual From Reserve	Proposed From Operating	Actual From Operating	Actual Total Cost	Total Actual Units/Items
Effective Dates:	01/01/2015	01/01/2016	01/01/2015	01/01/2016	01/01/2015	01/01/2015	01/01/2015
Ending Dates:	12/31/2015		12/31/2015		12/31/2015	12/31/2015	12/31/2015
Paving							
Paving - Asphalt	O	0.00	0.00	9,000.00	0.00	0.00	0
Paving - Concrete	0	0.00	0.00	0.00	0.00	0.00	. 0
Paving - Seal and Stripe	0	0.00	0.00	0.00	0.00	0.00	0
Paving - Other	0	0.00	0.00	0.00	0.00	0.00	0
Landscape and Grounds							
Lndscp@Grnds - Landscaping	0	0.00	0.00	0.00	0.00	0.00	0
Lndscp@Grnds - Lawn Equipment	0	0.00	0.00	0.00	0.00	0.00	0
Lndscp@Grnds - Fencin	0	0.00	0.00	0.00	0.00	0.00	0
Lndscp@Grnds - Recreation Area	0	0.00	0.00	0.00	0.00	0.00	0
Lndscp@Grnds - Signs	0	0.00	0.00	0.00	0.00	0.00	0
Lndscp@Grnds - Other	0	0.00	0.00	0.00	0.00	0.00	0
Accessibility Features							
Accessibility Features - Detail	0	0.00	0.00	0.00	0.00	0.00	0
Accessibility Features - Other	0	0.00	0.00	0.00	0.00	0.00	0
Automation Equipment					3		
Automation EquipSite Mngt.	0	0.00	0.00	0.00	0.00	0.00	0
Automation EquipCommon Area	0	0.00	0.00	0.00	0.00	0.00	0
Automation EquipOther	0	0.00	0.00	0.00	0.00	0.00	0
Other		1					
List: ?	0	0.00	0.00	0.00	0.00	0.00	· 0
List: ?	. 0	0.00	0.00	0.00	0.00	0.00	0
List: ?	0	0.00	0.00	0.00	0.00	0.00	0
Total Capital Expenses	0	15,000.00	0.00	45,000.00	0.00	0.00	0

Sensitive but Unclassified/Sensitive Security Information - Disseminate on a Need-To-Know Basis Only

Multi-Family Information System (MFIS) Proposed Budget

Date: 12/15/201

Page: 8 of 9

Project Name: HILLTOP TERRACE	State: 1	0 Servicing Office: 606 County: 20
Borrower Name: COLERAIN LTD		Prj Nbr: 02-2 Paid Code: Active
Classification: A Fiscal Year: 2016	Version: 01/01/2016 TRANSMITD	Totals: By Project Analyzed: N

Part VI - SIGNATURES, DATES AND COMMENTS

Warning

Section 1001 of Title 18, United States Code provides: "Whoever, in any matter within the jurisdiction of any department or agency of the United States knowingly and willfully falsifies, conceals or covers up by any trick, scheme, or device a material fact, or makes any false, fictitious or fraudulent statements or representation, or makes or uses any false writing or document knowing the same to contain any false, fictitious or fraudulent statement or entry, shall be fined under this title or imprisoned not more than five years, or both.

I HAVE READ THE ABOVE WARNING STATEMENT AND I HEREBY CERTIFY THAT THE FOREGOING INFORMATION IS COMPLETE AND ACCURATE TO THE BEST OF MY KNOWLEDGE.

(Date Submitted)

(Management Agency)

HALLMARK GROUP REAL ESTATE

MA202860 (MA#)

(Date)

(Signature of Borrower or Borrower's Representative)

:le ial):

Multi-Family Information System (MFIS) Proposed Budget

Date: 12/15/201

Page: 9 of 9

and the second se			and the second
Project Name: HILLTOP TERRACE	State: 10	Servicing Office:	606 County: 20
Borrower Name: COLERAIN LTD	Borr ID: 507786511 I	Prj Nbr: 02-2 Paid	Code: Active
Classification: A Fiscal Year: 2016	Version: 01/01/2016 TRANSMITD	Totals: By Project	Analyzed: N

SPVS Comment: Batched/ II 092515/ II 102615

Narrative:

BUDGET NARRATIVE PROJECT NAME Hilltop Terrace Apartments, Phase I BORROWERNAME Colerain Ltd. BORROWER ID AND PROJECT NO 10-20-507786511 02-2 |Colerain Ltd. Apartments is a fifty-five unit family community located in Kingsland, Georgia. In 2015, the property has maintained a 100% average occupancy. []The property remains in compliance and has no outstanding findings that have not been addressed by the management company. DAt this time, the property is financially sound and has not experienced any changes in project expenses that would contribute to any financial difficulties. OThe property has experienced changes in project expenses and cash sources that exceed the 10% tolerance threshold in the sub-category of Maintenance Repairs and Supplies due to more capital items paid from the Operating Account and using excess cash in the operating account in orderto build the Reserve Account to replace the remaining roofs. []Administrative Expenses exceed 23% of the gross rents due to expenses for Health Insurance and Other Employee Benefits, Payroll Taxes and Office Supplies. The costs are necessary to carry out administrative responsibilities associated with the property. Wefeel these expenses are in line with other complexes, are not inflated and reflect the actual amounts needed to operate. The property has experienced changes in Other Income that would exceed the 10 variance in interest Income do to a decrease in interest earned. DWe will continue to replace carpets, stoves, refrigerators, etc. on an as needed basis. It is expected the following will be replaced in The \$15,000 paid from the Reserve Account includes replacing oneroof replacement (building [LL]). The \$45,000 2016 paid from the Operating Account includes replacing 3 refrigerators, 2 stoves, 2 one bedroom carpet, 2 two bedroomcarpet, 2 three bedroom carpet, 6 HVAC units, 3 water heater, 2 one bedroom, 3 two bedroom and 2 three bedroom vinyl floor replacements, 1 roof (Bldg. H) and patch

104

FORM RD 3560-13 (Rev. 03-11)

MULTI-FAMILY PROJECT BORROWER'S/MANAGEMENT AGENT'S MANAGEMENT CERTIFICATION

Borrowers of multifamily housing loans are required by 7 C.F.R. §3560.102 (j) to submit certain data for review by the Servicing Official for approval of a new management agent. These requirements apply to all multifamily projects.

 Effective Date (xx-xx-20xx):
 01-01-2016

 Project Name:
 Colerain Ltd. L.P.

 Borrower Case# /Project ID:
 10-020-507786511

 City/State:
 Kingsland, GA

 Acting on behalf of
 Colerain Ltd. L.P.

 Hallmark Management, Inc.
 , the management agent (Agent), make the following certifications and agreements to the United States Department of Agriculture regarding management of the above project.

1. We certify that:

- a. We will comply with Rural Development requirements and contract obligations, and agree that no payments have been made to the Borrower in return for awarding the management contract to the Agent, and that no such payments will be made in the future.
- b. We have executed or will execute, within 30 days a management agreement (Agreement) for this project. The Agreement provides that the Agent will manage the project for the term and for the Per Unit Per Month (PUPM) management fee described below. Changes in the management fee will be implemented only in accordance with Rural Development's requirements.

(1) Term of Agreement (xx-xx-20xx through xx-xx-20xx):

01-01-2016 until nullified

(2) Fees:

- a) \square PUPM fee as specified in HB-2-3560, Attachment 3-F, as revised, for the term specified above (applied to revenue producing occupied units only).
- b) DPUPM fee is below the PUPM fee specified in HB-2-3560, Attachment 3-F, as revised, for the term specified above (applied to revenue producing occupied units only) Fee Amount: \$
- c) Add-On Fees as specified in HB-2-3560, Check all that apply. Include total add-on fees below. (applied to all revenue producing units regardless of occupancy)
 - ☐ Management of properties with 15 units or less.
 - One project that has buildings located on different noncontiguous parcels of land (i.e. across town or in another town).
 - Management of properties in a remote location.
 - Troubled properties with workout plans and new management only.
- c. We will disburse management fees from project income only after:
 - (1) We have submitted this certification to Rural Development:
 - (2) Rural Development has approved the Agent to manage this project
- d. We understand that no fees may be earned or paid after Rural Development has terminated the Agreement
- e. If Rural Development notifies me of a management fee above that listed in HB-2-3560; Attachment 3-F the Agent will within 30 days of the notice either:
 - (1) Reduce the compensation to an amount Rural Development determines to be reasonable and
 - (2) Require the Agent to refund to the project all excessive fees collected, or

(3) Appeal the decision and abide by the results of the appeal process, making any required reductions and refunds within

30 days after the date of the decision letter on the appeal.

2. We will select and admit tenants, compute tenant rents and assistance payments, recertify tenants and carry out other subsidy contract administrative responsibilities in accordance with HB-2-3560 and Rural Development regulations.

According to the Paperwork Reduction Act of 1995, an agency may not conduct or sponsor, and a person is not required to respond to, a collection of information unless it displays a valid OMB control number. The valid OMB control number for this information collection is 0575-0189. The time required to complete this information collection is estimated to average 30 minutes per response, including the time for reviewing instructions, searching existing data sources, gathering and maintaining the data needed, and completing and reviewing the collection of information.

105

- 3. We agree to:
 - a. Comply with this project's Mortgage and Promissory Note, and Loan Agreement/Resolution or Workout Agreement.
 - b. Comply with Rural Development Handbooks and other policy directives that relate to the management of the project.
 - c. Comply with Rural Development requirements regarding payment and reasonableness of the management fee and the project account.
 - d. Refrain from purchasing goods or services from entities that have identity of interest with us unless the requirements of 7C.F.R. §3560.102(g) are met.
 - 4. The Agent agrees to:
 - a. Ensure that all expenses of the project are reasonable and necessary.
 - b. Exert reasonable effort to maximize project income and to take advantage of discounts, rebates and similar money-saving techniques.
 - c. Obtain contracts, materials, supplies and services including the preparation of the annual financial reports on terms most advantageous to the project.
 - d. Credit the housing project with all discounts, rebates or commissions including any sales or property tax relief granted by the State or local government received.
 - e. Obtain the necessary verbal or written cost estimates and document reasons for accepting other than the lowest bid.
 - f. Maintain copies of the documentation and make such documentation available for inspection during normal business hours.
 - g. Invest project funds that Rural Development policies require to be invested and take reasonable effort to invest other project funds unless the Borrower specifically directs the Agent not to invest those funds.
 - 5. We certify that the types of insurance policies checked below are enforceable and will be maintained to the best of our ability at all times. Fidelity bonds and hazard insurance policies will name Rural Development as co-payee in the event of loss. Note: for any box not checked, Rural Development may require an explanation as to why a certain type of insurance was not obtained.
 - a. I Fidelity bond or employee dishonesty coverage for:
 - (1) all principals of the Agent and
 - (2) all persons who participate directly or indirectly in the management or maintenance of the project and its assets, accounts and records.
 - b. I Hazard insurance coverage required by 7 C.F.R. §3560.105.
 - c. D Public liability insurance required by 7 C.F.R. §3560.105.
 - d. D Other (specify) as may be required by 7 C.F.R. §3560.105.
 - 6. The Agent agrees to:
 - a. Furnish a written response to Rural Development's supervisory visit review reports, physical inspection reports, and written inquiries regarding the project's annual financial statements or monthly accounting reports within 30 days after receipt of the report or inquiry.
 - b. Establish and maintain the project's accounts, books and records in accordance with:
 - (1) Rural Development's administrative requirements; and
 - (2) Accounting principles under 7 C.F.R. §3560.302(b).
 - 7. We agree that:
 - a. All records related to the operation of the project, regardless of where they are housed, shall be considered the property of the project.
 - b. Rural Development, the Office of Inspector General (OIG), and those agencies' representatives may inspect:
 - (1) Any records which relate to the project's purchase of goods or services,
 - (2) The records of the Borrower and the Agent, and
 - (3) The records of companies having an identity-of-interest with the Borrower, Rural Development and the Agent.
 - c. The following clause will be included in any contract entered into with an identity-of-interest individual or business for the provision of goods or services to the project:

"Upon request by Rural Development, the Borrower or Agent, the contractor or the supplier will make available to Rural Development at a reasonable time and place, its records and records of identity-of-interest companies which relate to goods and services charged to the project. Records and information will be sufficient to permit Rural Development to determine the services performed, the dates the services were performed, the location at which the services were performed, the time consumed in providing the services, the charges made for materials, and the per unit and total charges levied for said services." The Borrower agrees to request from the contractor or supplier such records within seven (7) days of receipt of Rural Development's request.

8. We agree to include the following provisions in the Agreement and to be bound by them:

- a. Rural Development has the right to terminate the Agreement for failure to comply with the provisions of this Certification, or other good cause.
- b. If Rural Development exercises this right of termination, I, the Borrower, agree to promptly make arrangements for providing management to the property that is satisfactory to Rural Development.
- c. If there is a conflict between the Agreement and Rural Development's rights and requirements, Rural Development's rights and requirements will prevail.
- d. If the Agreement is terminated, I, the Agent, will give to the Borrower all of the project's cash, trust accounts, investments and records within 30 days of the date the Agreement is terminated.
- 9. I, the Borrower, agree to submit a new management certification to Rural Development before taking any of the following actions:
 - a. Authorizing the agent to collect a fee different from the fees specified in Paragraph 1 of this Certification.
 - b. Changing the expiration date of the Agreement;
 - c. Renewing the Agreement;
 - d. Permitting a new Agent to operate the project;
 - e. Permitting a new Agent to collect a fee;
 - f. Undertaking self-management of the project.
- 10. We agree to:
 - a. Comply with all Federal, State, or local laws prohibiting discrimination against any persons on grounds of race, color, creed, familial status, handicap, sex or national origin, including Title VI of the Civil Rights Act of 1964, Fair Housing Act, Executive Order 11063 and all regulations implementing those laws.
 - b. When the head of household or spouse is otherwise eligible, give families with children equal consideration for admission.
 - c. Give handicapped persons priority for subsidized units that were built and equipped specifically for the handicapped.
 - d. The project will comply with the provisions of Section 504 of the Rehabilitation Act of 1973, as amended, the Age Discrimination Act of 1975 and all regulations and administrative instructions implementing these laws. The Agent understands that these laws and regulations prohibit discrimination against applicants or tenants who are handicapped or of a certain age.
 - e. Furnish Rural Development any reports and information required to monitor the project's compliance with Rural Development's fair housing and affirmative marketing requirements.
 - f. Not discriminate against any employee, applicant for employment or contractor because of race, color, handicap, religion, sex or national origin.
 - g. Provide minorities, women, and socially and economically disadvantaged firms equal opportunity to participate in the
 - project's procurement and contracting activities.
- 11. We certify that we have read and understand Rural Development's definition of "identity-of-interest" as defined in 7 C.F.R §3560.11 and that the statement(s) checked and information entered below is true.

a. D No identity-of-interest exists among the Borrower, the Agent and any individuals or companies that regularly do business with the project, or

- b. 🗹 Only the individuals and companies listed on Form RD 3560-31 have an identity-of-interest with the Borrower or the Agent.
- 12. The items checked below are attached:
 - a. 🔲 Management Plan
 - b. 🗹 Identity-of-Interest (IOI) Disclosure Qualification Certificate or Certification of No Identity-of-Interest (IOI)
 - c. 🔲 Other (Specify):

Warnings:

There are fines and imprisonment for anyone who makes false, fictitious, or fraudulent statements or entries in any matter within the jurisdiction of the Federal Government (18 U.S.C. 1001).

There are fines and imprisonment for anyone who misuses rents and proceeds in violation of Rural Development regulations relative to this project. (Section 543 of the Housing Act of 1949).

Rural Development may seek a "double damages" civil money damages remedy for the use of assets or income in violation of any Loan Agreement/Resolution or any applicable Rural Development regulations.

Rural Development may seek additional civil money penalties to be paid by the mortgagor through personal funds pursuant to 7 C.F.R. §3560.461(b). The penalties could be as much as \$50,000 per violation (Section 543 (b) of the Housing Act of 1949).

By Project Borrower: Colerain Ltd. L.P.

Hallmark Group Services of Georgia, LLC.

Name/Title: By: Martin H. Petersen, Managing Member

Signature:

Mottal Between

By Management Agent:

Hallmark Management, Inc.

Name/Title:

Norme/Control Lewis, Vice President

Signature:

Provide President

By Servicing Official:

Name/Title:

11-4-15

Signature:



United States Department of Agriculture

VIA EMAIL ONLY

October 27, 2016

Mr. Martin H. Petersen Hallmark Mgmt. Inc. 3111 Paces Mill Rd., Suite A-250 Atlanta, GA 30339

RE: Colerain, LTD (Hilltop Terrace Apts.) 2017 Proposed Budget

The above document has been reviewed and approved by our office. This is effective January 1, 2017.

The following items are noted:

- 1. The reserve account is on track.
- 2 Property appears to be maintained.
- 3. Management Fee is approved at \$49.00 P\$U/MONTH.

Please call our office if you have any questions.

SANDRA R. BRYANT, Area Specialist For: Ricky P. Sweat, Area Manager USDA/Rural Development

Enclosures

Rural Development • Douglas Service Center 703 East Ward St., Douglas, GA 31533 sandra.bryant@ga.usda.gov, <u>http://www.rurdev.usda.gov/ga/</u> Voice (912)384-4811, Ext 127 • TDD (770) 253-2555 • Fax (855)5**46-2690**

USDA is an equal opportunity provider and employer.

If you wish to file a Civil Rights program complaint of discrimination, complete the USDA Program Discrimination Complaint Form (PDF), found online at http://www.ascr.usda.gov/complaint_filing_cust.html, of at any USDA office, or call (866) 632-9992 to request the form. You may also write a letter containing all of the information requested in the form. Send your completed complaint form or letter to us by mail at U.S. Department of Agriculture, Director, Office of Adjudication, 1400 Independence Avenue, S.W., Washington, D.C. 20250-9410, by fax (202) 690-7442 or email at program.Intake@usda.gov.

7

Multi-Family Information System (MFIS) Proposed Budget

Date:	10/3,	/20	16
Page :	38 0	ρĘ	90

ce: 606 County; 20 Paid Code: Active	e: 10 Servicing 511 Frj Nbr: 02-	507780	Borr T	Полік _{с П} оликичники ужала та сталити стали т	Project Name: WILLTOP TERRACE Borrower Name: COLERAIN LTD
	HTD Totals: By	17 TRANSM	11 01/01/20	r: 2017 Version	
	Proposad			Current	Item
Comment	Budget 01/01/2017		Actu 01/01/201	Budget 01/01/2016	Effective Dates:
	12/11/2017		12/31/201	12/31/2016	Ending Dates:
			TELOTIENT	18/34/2044	THEFT FREEDE
·····		(*************************************			PART I - CASH FLOW STATEMENT
					Operational Cash Sources
	279,972.00			279, 972.00	1. Rental Income
·				A STATE OF STATE	2. RBS Rental Assist. Received
					3. Application Fee Received
	900,00			900.00	4. Laundry And Vending
	a2.00			25.00	5. Interest Income
	1,665.00			1,665.00	6. Tenant Charges
'EE	0.00			282.00	7. Other - Project Sources
	-7,800.00			-7,800.00	8. Less (Vency @ Cntgney Allw)
	0.00			0.00	9. Less (Agney Aprvd Incentv)
	274,759.00			275,044.00	10. Bub-Ttl [(1 thru 7]-(809)]
an fan de fan					Non-Operational Cash Sources
Br _A yr	0.00			0.00	11. Cash - Non Project
·····	0.00			0.00	12. Authorized Losn (Non-RHS)
	41,130.00			15,000.00	13. Transfer From Reserve
	41,130.00			15,000.00	14. Sub-Total (11 thru 13)
	315,889.00			290,044.00	15. Total Cash Sources (10+14)
· · · · · · · · · · · · · · · · · · ·		And the second			Operational Cash Uses
	212,579.01			235,953.05	16. Ttl OSH Exp (From Part II)
	38,272.80			38, 272.30	17. RHS Dobt Payment
					18. RHS Payment (Overage)
					19. RHS Payment (Late Fee)
	n Chong and South and the		endadore d	Calendary and the second	20. Reductn in Prior Yr Pybles
100 472					21. Tenant Utility Payments
	14,991.00			14, 991.00	22. Transfer to Reserve
	6,312.00			6,312.00	23. RTN Owner/NP Asset Mgt Fee
······································	272,155.61			295,528.80	24. Sub-Total (16 thru 23)
• • • • • • • • • • • • • • • • • • •				L	Non-Operational Cash Uses
	0.00			0.00	25. Authad Debt Pymnt (NonRHS)
gar (geogram)	41,130.00			15,000.00	26. Capital Budget (III 4-6)
<u></u>	0.00			0.00	27. Miscellaneous
	41,130.00	1992 - 1993 - 1993 - 1993 - 1993 - 1993 - 1993 - 1993 - 1993 - 1993 - 1993 - 1993 - 1993 - 1993 - 1993 - 1993 -		15,000.00	28. Sub-Total (25 thru 27)
(#####################################	313,285.61			310,528.86	29. Total Cash Uses (24+28)
	2,603.39			-20,494.06	
<u></u>				J	Cash Balanco
	43,155.29		Allow Store and Allo	75,621.00	31. Beginning Cash Balance
and the first of the second	45,758.68			55,136.14	
	313,285.61 2,603.39			310,528.86 -20,484.86	29. Total Cash Uses (24+28) 30. Net (Doficit) (15-29) Cash Balance

Report: FIN1000	Multi-Famil	y Informat	ion Syste	em (MFIS)	Date: 10/3/2016
-		Proposed I	udget		Page: 39 of 90
Project Name: HILLTOP TERRACE Borrower Name: COLERAIN LTD Classification: C Fiscal Ye	ar: 2017 Version	Borr I n: 01/01/20	D: 50778	6511 Pri Nbr: 02	
Item	Current	Aotu		Proposed	Comment
Effective Dates:	Budget 01/01/2016	01/01/201		Budget 01/01/2017	commerie
Ending Dates:	12/31/2016	12/31/201	5	12/31/2017	
PART II - OOM EXPENSE SCHEDULE				······	
1. Maint. @ Repairs Payroll	23,774.66	1894-14/1/1/	1999/11/14	25,487.57	
2. Maint. @ Repairs Supply	6,300.00	1331/11/1/12		7,185.00	
3. Maint. @ Repairs Contract	200.00		24284114	200.00	
4. Painting	1,800.00	dilla and	0341111	1,800.00	
5, Snow Removal	0.00	11111538-500	414411tes	0.00	
6. Elevator Maint./Contract	0.00	11925 2011	10000	0.00	
7, Grounds	900.00	148 - SMU	1111951	1,450.00	
8. Services	5,865.00	2011/11/2	94444	4,571.00	
9. Cptl Bgt(Part V operating)	45,000.00	111119253	ann an the state of the state o	12,584.00	
10. Other Operating Expenses	0.00	(III) BIS B	1118-35-91	0.00	
11. Sub-Ttl O@M (1 thru 10)	83,839.66	SPACE STATES		53,277.57	
12. Electricity	6,960.00			6,960.00	
13. Water	17,040.00	the course		12,600.00	
14. Sewer	17,040.00	HE SHI	11115-51	12,600.00	
15. Fuel (Oil/Coal/Gas)	660.00	aessille.		600.00	
16, Garbage @ Trash Removal	4,560.00		in la sente	4,560.00	
17. Other Utilities	0.00	11118 38	11979145	0,00	
18. Sub-Ttl Util. (12 thru 17)	46,260.00	Cognillis	19997777	37,320.00	
19. Site Management Payroll	14,664.05	1.81	lifte the sec	15,486.90	×119
20. Management Fee	29,892.00.		HE SHI	31,164.00	-1091
21. Project Auditing Expense	5,775.00	11.5. 8410	804 S.M.	6,063.75	
22. Proj. Bookkeeping/Accuting	0.00	8.539444		0.00	
23. Legal Expenses	332.00	1111112	911113	332.00	
24. Advertising	410.00	al and the state of the state o	924 S.M.	315.00	·
25. Phone @ Answering Service	780.00	Ullari, Shiri	8MMH	780.00	
26. Office Supplies	1,560.00	SOUM	923314111Q	1,953.00	
27. Office Furniture @ Equip.	0.00	annae.	636 <u>7</u> 844	0.00	
28. Training Expense	350.00	01102933	<u> SSH111</u>	350.00	
29. Hith Ins. @ Other Benefits	9,740.13	1995 - 199 <u>8</u>	MAMA	6,647.94	· · · · · · · · · · · · · · · · · · ·
30. Payroll Taxes	3,571.88	as es hollet he	ale and	3,849.75	
31. Workmans Compensation	1,079.89	<u>Maria ka</u>	<u>UM280</u>	1,592.06	
32. Other Admin.Expenses	895.00		0234111	830.00	MILEAGE, BANK CHG, CREDIT CHECK
33. Sub-Ttl Admin (19 thru 32)	69,049.95	an sain	ann an the second s	69,364.40	
34. Real Estate Taxes	10,994.40	ale da	UUUA SI	10,800.74	
35. Special Assessments	500.00	Milling als	ES MAA	450.00	
36. Othr Taxes, Lenses, Permts	651.60	<u>BANNIN AND AND AND AND AND AND AND AND AND AN</u>	MAMA.	705.22	BUSINESS SOFTWARE LIC
37. Property @ Liability Ins.	24,657.45	WHAT AND	angan	40,661.88	
38. Fidelity Coverage Ins.	0,00	112 9 2 11		0.00	· · · · · · · · · · · · · · · · · · ·
39. Other Insurance	0.00	Mana and Andreas	AMAD	0.00	
40. Sub-Ttl Tx/In (34 thru 39)	36,803.45	<u>UUUBUSS</u>	that the	52,617.84	
41. Ttl OGM Exps (11+18+33+40)	235,953.06	11.13.00-8714	231211111	212,579.81	

Report: FIN1000	Multi-Fami)	ly Informat: Proposed B	Lion System (MFIS) Date: 1 Budget Page:						
Project Name: HILLTOP TERRACE Borrower Name: COLERAIN LTD Classification: C Fiscal Ye	ear: 2017 Version		D: 50778	6511 Prj Nbr: 02					
Item	Current Budget	Actu	al	Proposed Budget	Comment				
Effective Dates:	01/01/2016	01/01/201	5	01/01/2017					
Ending Dates:	12/31/2016	12/31/201	6	12/31/2017	·····				
PART III - ACCT BUDGET/STATUE					,,,,,				
Reserve Account				····					
1.Beginning Balance	54,565.26	111116552	AN AND	81,175.05					
2. Transfer to Reserve	14,991.00	145 51111		14,991.00					
Transfer From Reserve									
3. Operating Deficit	0.00	lis son the	11413.53	0.00					
4. Cptl Bgt (Part V reserve)	15,000.00	11/11/12/04/201	inna ai	41,130.00					
5. Building @ Equip Repair	0,00	113111120		0.00	· · · · · · · · · · · · · · · · · · ·				
6. Othr Non-Operating Expenses	0.00	Milline Les		0.00					
7. Total (3 thru 6)	15,000.00	111125 354	9:14/1/9	41,130.00					
8. Ending Balance [(1+2)-7)]	54,556.26	18.38/11	1236971	55,036.05					
General Operating Account		A CHARACTER STATE OF THE							
Beginning Balance		10/97/1/12	Will start of the	11: 41114341113934	······································				
Ending Balance		0//////////////////////////////////////	44.42 (11/1)						
Real Estate Tax And Ins Escrow					· · · · · · · · · · · · · · · · · · ·				
Beginning Balance			ann an the state of the state o	44////////////////////////////////////					
Ending Balance			USB U		· · · · · · · · · · · · · · · · · · ·				
Tenant Security Deposit Acct									
Beginning Balance	States and States	1111122.342	UG MAD						
Ending Balance	1. 1. 1. 1. 1. 1. 1. 1. 1. 1. 1. 1. 1. 1	N	8 X 3 286269999	Chester and the state of the second					

Number of Applicants on Waiting List	0 Reserve Acct. Req. Balance	-50,288.92
Number of Applicants Needing RA	Amount Ahead/Behind	127,644.13

.

							Propo	paed 1	Budget							Page: 4	1 of 90		
Proje Borro Class	wer N	ame:	COLEF	L MIAS		: 2017 V	ersion: 01,		tD: 507		. P1	Servic j Nbr: Fotals:	02-2		Code	County: 2 : Active lyzed: N	20		
A. CU		/		-	/DTILITY 2	LLOWANCE	01/01/2016												
				ption			Rental Rate	s		Pote	ential	Income	From	Each Rat	e	Utility	<u>.</u>		
Туре	Size	нс	Rev	Unit	Number	Basic	Note	1	สมห	Bas	ic	Note		HUD		Allowance			
N	2	All			26	439	625	1	0	13	6,968	195	,000		Ö		9		
N	3	A11			17	461	677	<u> </u>	0	9	4,044	138	,108		0		15		
N	1	A11			10	408	568	1	0	4	8,960	68	,160		0		9		
							CURRENT	RENT	TOTALS	27	9,972	401	,268		0				
EFFEC	TIVE	DATE	OF R	ENTS/U	TILITY ALI	LOWANCE: 01	/01/2016					<u></u>							
<u> </u>	U	nit De	escri	ption		Utility Typ	es							•					
Туре	Size	нс	R	ev	Unit	Elect	Gas	, ·	Sew	Sewer		Sewer T		Trash		Other		Total Al	low
N	2	A11					99	0		0		0		Q			9		
N	3	All				1	50	0		0		0		0			15		
N	1	A11					98	0		0		0		0	L		9		
B. PR	OPOSE	D CHA	NGE	OF REN	TS/UTILIT	ALLOWANCE	1 01/01/20	17		······		······							
	U	nit De	escri	ption		1	Rental Rate	28	Potential Income From Each Rate Util			Utility							
Туре	Size	HC	Rev	Unit	Number	Basic	Note	1	aun	Bas	ic	Not	e	HUD		Allowance			
N	2	A11) ———	26	439	625	1	0	13	6,968	195	,000		0		9		
N	3	Ali			17	461	677	1	0	9	4,044	138	,108		0		15		
N	1	A11			10	408	568		0	4	8,960	68	,160		0		9		
		·		·		· · · · · · · · · · · · · · · · · · ·	PROPOSED	RENT	TOTALS	27	9,972	401	,268	· · · · · · · · · · · · · · · · · · ·	0				
BFFEC	TIVE	DATE	OF R	ENTS/U	TILITY AL	LOWANCE: 01	/01/2017												
	U	nit D	escri	ption		Utility Typ	068		1										
Туре	Size	HC	R	ev	Unit	Elect	Gas	3	Sew	rer	T	rash	(Other	Γ	Total Al	low		
N	2	A11					99	0		0		0		0			9		
N	3	All	-			1	50	0	1	0		0		0			15		

Ó

98

Multi-Family Information System (MFIS)

0

0

0

÷

98

Date: 10/3/2016

A11

1

N

Multi-Family Information System (MFIS) Proposed Budget

.

Borrower Name: COLERAIN LTD Classification: C Fisca	al Year: 2017	B Version: 01/	orr ID: 50 01/2017 TR/		Nbr: 02-2 P als: By Projec	aid Code: Ac ct Analyze	
Item	Proposed Number	Proposed From	Actual From	Proposed From	Actual From	Actual Total	Total Actual
Effective Dates:	Units/Items 01/01/2016	Reserve	Reserve	Operating 01/01/2017	Operating 01/01/2016	Cost 01/01/2016	<u>Units/Items</u> 01/01/2016
Ending Dates:	12/31/2016	01/01/2017	12/31/2016		12/31/2016	12/31/2016	12/31/2016
ANNUAL CAPITAL BUDGET				<u>, l</u>			·
Appliances						. <u></u> ,	
Appliances - Range	3	880.00	0.	440.0	0.00	0,00	0
Appliances - Refrigerator		570.00	0,	1,140.0	0.00	0.00	0
Appliances - Range Hood	0	0.00	0,	0.0	0.00	0.00	0
Appliances - Washers @	2	1,390.00	0.	0.0	0,00	0.00	0
Dryers							
Appliances - Other	Ö	0.00	0.	0.0	0.00	0.00	0
Carpet and Vinyl			_				
Carpet @ Vinyl - 1 Br.	6	1,080.00	0,	·		0.00	0
Carpet @ Vinyl - 2 Br.	6	1,080.00	0.			0.00	0
Carpet @ Vinyl - 3 Br.	6	1,080.00	0,			0.00	0
Carpet @ Vinyl - 4 Br.	0	0.00	0,			0,00	0
Carpet @ Vinyl - Other	0	0.00	0.	0.0	0.00	0.00	0
Cabinets			· · · · · · · · · · · · · · · · · · ·				1
Cabinets - Kitchens	0	0.00	0,			0.00	0
Cabinets - Bathroom	0	0.00	0,			0.00	0
Cabinets - Other	0	0.00	0.	0.0	0,00	0,00	0
Doors							
Doors ~ Exterior	0	0.00	0.	0.0	0.00	0.00	0
Doors - Interior	0	0,00	0.	0.0		0.00	0
Doors - Other	0	0.00	0.	0.0	0,00	0.00	0
Window Coverings							
Window Coverings - Detail	0	0.00	0.	0.0	0.00	0.00	0
Window Coverings - Other	0	0.00	0.	0.0	0.00	0,00	0
Heat and Air Conditioning							
Heat @ Air - Heating	0	0.00	0.	0.0	0.00	0.00	0
Heat @ Air - Air	4	6,300.00	0.	2,100.0	0.00	0.00	0
Conditioning Heat @ Air - Other	0	0,00	0.	0.0	0.00	0.00	0
Plumbing		L					1
Plumbing - Water Heater	5	1,050.00	0.	700.0	0.00	0.00	0
Plumbing - Bath Sinks		0.00	0.			0.00	
Plumbing - Kitchen Sinks		0.00	0.			0.00	
Plumbing - Faucets	0	0.00	0.			0.00	
Plumbing - Toilets	0	0.00				0.00	
Plumbing - Other		0.00	0.			0.00	
Mator Electrical	L	1	L				1
Major Electrical - Detail	0	2,700.00	0.	675.0	0.00	0.00	0
Major Electrical - Detail Major Electrical - Other		0.00	0.			0.00	
Major Electrical - Other Structures	<u> </u>	1 0.00			<u>, , , , , , , , , , , , , , , , , , , </u>		
		0.00		0.0	0.00	0.00	1 0
Structures - Windows	0	0.00	l.	00 0.0		0.00	
Structures - Screens		0.00				0.00	
Structures ~ Walls	0	0.00		0.0			···
Structures - Roofing	0	15,000.00		0.0			
Structures - Siding	0	0.00		00 0.0		_	
Structures - Exterior Painting	0	0.00		0.			
Structures - Other	0	0.00	0.	00 0.0	00.00	0.00	0

Sensitive but Unclassified/Sensitive Security Information - Disseminate on a Need-To-Know Basis Only

Multi-Family Information System	(MFIS)
Proposed Budget	

.

• Report: FIN1000

Date:	10/3/2016
Page:	43 of 90

Project Name: HILLTOP TERRACE	E					vicing Offic		nty: 20
Borrower Name: COLERAIN LTD Classification: C Fisca	1 Year: 2017	B Version: 01/		: 507780 7 TRANSM		r: 02-2 Pa s: By Projec	aid Code: Act t Analyze	
Item	Proposed	Proposed		tual	Proposed	Actual	Actual	Total Actual
	Number Units/Items	From Reserve		rom serve	From Operating	From Operating	Total Cost	Units/Items
Effective Dates:	01/01/2016	01/01/2017	01/01/		01/01/2017	01/01/2016	01/01/2016	01/01/2016
Ending Dates:	12/31/2016		12/31/			12/31/2016	12/31/2016	12/31/2016
Paving			<u> </u>					
Paving - Asphalt	0	0.00	┎──┿╸	0.00	0.00	0.00	0.00	0
Paving - Concrete	0	0.00		0.00	0.00	0.00	0.00	0
Paving - Seal and Stripe	0	0.00	<u>├</u> ──	0.00	0.00	0.00	0.00	0
Paving - Other	. 0	0.00		0.00	0.00	0.00	0.00	0
Landscape and Grounds								
Lndscp@Grnds - Landscaping	0	0.00		0.00	0.00	0.00	0.00	0
Lndscp@Grnds - Lawn Equipment	0	0,00		0.00	0.00	0.00	0,00	0
Lndscp@Grnds - Fencin	0	0.00		0.00	0.00	0.00	0.00	0
Lndscp@Grnds - Recreation Area	0	0.00		0.00	0.00	0.00	0.00	0
Lndscp@Grnds - Signs	0	0.00		0.00	0,00	0.00	0.00	0
Lndscp@Grnds - Other	0	0.00		0,00	0.00	0.00	0.00	0
Accessibility Features					<u>.</u>			
Accessibility Features - Detail	0	10,000.00		0.00	0.00	0,00	0.00	0
Accessibility Features - Other	0	0.00		0.00	0.00	0.00	0.00	0
Automation Equipment					•			
Automation Equip, -Site Mngt.	0	0.00		0,00	0,00	0.00	0.00	0
Automation EquipCommon Area	. 0	0.00		0.00	3,200.00	0,00	0.00	0
Automation EquipOther	0	0.00		0,00	0.00	0,00	0.00	0
Other								
List: ?	Ó	0.00		0.00	0.00	0.00	0.00	0
List: ?	0	0.00		0.00	0.00	0.00	0.00	0
List: ?	0	0.00		0.00	0.00	0.00	0.00	0
Total Capital Expenses	0	41,130.00		0.00	12,584.00	0.00	0.00	0

Multi-Family Information System (MFIS) Proposed Eudget Date: 10/3/2016 Page: 44 of 90

Project Name: HILLTOP TERRACE	State: 10 Servicing Office: 606 County: 20
Borrower Name; COLERAIN LTD Borr Classification: C Fiscal Year; 2017 Version: 01/01/2	D: 507786511 Prj Nbr: 02-2 Paid Code: Active p17 TRANSMITD Totals: By Project Analyzed: N
Part VI - SIGNATURES,	DATES AND COMMENTS
jurisdiction of any department or agency of falsifies, conceals or covers up by any tr false, fictitious or fraudulent statements	de provides: "Whoever, in any matter within the f the United States knowingly and willfully ick, scheme, or device a material fact, or makes any or representation, or makes or uses any false writing or alse, fictitious or fraudulent statement or entry, shall t more than five years, or both.
I HAVE READ THE ABOVE WARNING STATEMENT AND I HEREBY CERTIFY TO THE BEST OF MY KNOWLEDGE.	THAT THE FOREGOING INFORMATION IS COMPLETE AND ACCURATE
(Date Submitted) (Management Agency)	
(Date) (Signature of Borrower or Borrowe	's Representative)
Agency Approval (Rural Development Approval Official): Adda Specialist	10-27-16 (Date)

Multi-Family Information System (MFIS) Proposed Budget Date: 10/3/2016 Page: 45 of 90

Project Name: HILLTOP TERRACE	State: 10 Servicing Office: 606 County: 20
Borrower Name: COLERAIN LTD Borr	D: 507786511 Prj Nbr: 02-2 Paid Code: Active
Classification: C Fiscal Year: 2017 Version: 01/01/2	017 TRANSMITD Totals: By Project Analyzed: N

SPVS Comment: Batched/ II 091316

Narrative:

BUDGET NARRATIVE PROJECT NAME Hilltop Terrace Apartments, Phase I BORROWERNAME Colerain Ltd. BORROWER ID AND PROJECT NO 10-20-507786511 02-2 [Colerain Ltd. Apartments is a fifty-five unit family community located in Kingsland, Georgia. In 2016, the property has maintained a 100% average occupancy. The property remains in compliance and has no outstanding findings that have not been addressed by the management company. At this time, the property is financiallysound and has not experienced any changes in project expenses that would contribute to any financial difficulties. The property has experienced changes in project expenses and cash sources that exceed the ol% tolerance threshold in the sub-category of Maintenance Repairs and Supplies due to less being spent for reserve eligible items, Utilities exceeds 10% due to water leaks detected and Taxes atmsurance exceeds 10% due to inflated insurance caused by the 2014 fire. Endwindstrative Expenses acceed 23% of the gross rents due to expenses for Health Insurance and Other Employee Benefits, Payroll Taxes and Office Supplies. The costsare necessary to carry out administrative responsibilities associated with therproperty. We feel these expenses are in line with other complexes, are not inflated and reflect the actual amounts needed to operate. The will continue to replace carpets, stoves, refrigerators, etc. on an as needed basis. It is expected the following will be replaced in 2017 The \$41,130 paid from the Reserve Account includes replacing 1 refrigerator, 2 stoves, 2 washers for laundry facility, 3 HVAC units, 3 water heater, 3 one bedroom, 3 two bedroom and 3 three bedroom vinyl floor replacements, and 4 electrical lug replacements. The \$15,000 paidfrom the Reserve Account includes the bedroom vinyl floor replacement (building CD). The \$10,000 paid from the Reserve Account also includes the cost paid from the Operating Account includes replac FORM RD 3560-13 (Rev. 03-11)



MULTI-FAMILY PROJECT BORROWER'S/MANAGEMENT AGENT'S OCT 0 5 2016 MANAGEMENT CERTIFICATION

USDA/RURAL DEVELOPMENT

Borrowers of multifamily housing loans are required by 7 C.F.R. \$3560.102 (j) to submit certain data for review by the Servicing GA Official for approval of a new management agent. These requirements apply to all multifamily projects.

Effective Date (xx-xx-20xx): 01-01-2017	
Project Name: <u>Colerain Ltd. L.P.</u>	Borrower Case# /Project ID: <u>10-020-507786511</u>
City/State: Kingsland, GA	
Acting on behalf of <u>Colerain Ltd. L.P.</u>	, the project borrower (Borrower), and
	nt (Agent), make the following certifications and agreements to the
United States Department of Agriculture regarding management o	ine above project.
	contract obligations, and agree that no payments have been made tract to the Agent, and that no such payments will be made in the ment agreement (Agreement) for this project. The Agreement and for the Per Unit Per Month (PUPM) management fee
described below. Changes in the management fee will be in requirements.	plemented only in accordance with Rural Development's
(1) Term of Agreement (xx-xx-20xx through xx-xx-20xx(2) Fees:): 01-01-2017 until nullified
	Attachment 3-F, as revised, for the term specified above d units only).
b) DPUPM fee is below the PUPM fee spec specified above (applied to revenue pr Fee Amount: \$	ified in HB-2-3560, Attachment 3-F, as revised, for the term ducing occupied units only)
c) Add-On Fees as specified in HB-2-356 (applied to all revenue producing units	0, Check all that apply. Include total add-on fees below. regardless of occupancy)
☐ Management of prop	rties with 15 units or less.
One project that has to be address of the second	uildings located on different noncontiguous parcels of
land (i.e. across town	erties in a remote location.
	with workout plans and new management only.
c. We will disburse management fees from project income on	y after:
(1) We have submitted this certification to Rural Develop	
(2) Rural Development has approved the Agent to managed. We understand that no fees may be earned or paid after Rural	e this project al Development has terminated the Agreement
 e. If Rural Development notifies me of a management fee abo within 30 days of the notice either: 	ve that listed in HB-2-3560; Attachment 3-F the Agent will
 (1) Reduce the compensation to an amount Rural Develo (2) Require the Agent to refund to the project all excession (3) Appeal the decision and abide by the results of the an 	pment determines to be reasonable and e fees collected, or peal process, making any required reductions and refunds within
30 days after the date of the decision letter on the appeal.	
2. We will select and admit tenants, compute tenant rents and ass contract administrative responsibilities in accordance with HB-2-	stance payments, recertify tenants and carry out other subsidy 8560 and Rural Development regulations.
· · · · · · · · · · · · · · · · · · ·	
According to the Paperwork Reduction Act of 1995, an agency may not conduct or sp unless it displays a valid OMB control number. The valid OMB control number for th information collection is estimated to average 30 minutes per response, including the maintaining the data needed, and completing and reviewing the collection of informa	ls information collection is 0575-0189. The time required to complete this time for reviewing instructions, searching existing data sources, gathering and

- 3. We agree to:
 - a. Comply with this project's Mortgage and Promissory Note, and Loan Agreement/Resolution or Workout Agreement.
 - b. Comply with Rural Development Handbooks and other policy directives that relate to the management of the project.
 - c. Comply with Rural Development requirements regarding payment and reasonableness of the management fee and the project account.
 - d. Refrain from purchasing goods or services from entities that have identity of interest with us unless the requirements of 7C.F.R. §3560.102(g) are met.
 - 4. The Agent agrees to:
 - a. Ensure that all expenses of the project are reasonable and necessary.
 - b. Exert reasonable effort to maximize project income and to take advantage of discounts, rebates and similar money-saving techniques.
 - c. Obtain contracts, materials, supplies and services including the preparation of the annual financial reports on terms most advantageous to the project.
 - d. Credit the housing project with all discounts, rebates or commissions including any sales or property tax relief granted by the State or local government received.
 - e. Obtain the necessary verbal or written cost estimates and document reasons for accepting other than the lowest bid.
 - f. Maintain copies of the documentation and make such documentation available for inspection during normal business hours.
 - g. Invest project funds that Rural Development policies require to be invested and take reasonable effort to invest other project funds unless the Borrower specifically directs the Agent not to invest those funds.
 - 5. We certify that the types of insurance policies checked below are enforceable and will be maintained to the best of our ability at all times. Fidelity bonds and hazard insurance policies will name Rural Development as co-payee in the event of loss. Note: for any box not checked, Rural Development may require an explanation as to why a certain type of insurance was not obtained.
 - a. I Fidelity bond or employee dishonesty coverage for
 - (1) all principals of the Agent and
 - (2) all persons who participate directly or indirectly in the management or maintenance of the project and its assets, accounts and records.
 - b. I Hazard insurance coverage required by 7 C.F.R. §3560.105.

 - d. D Other (specify) as may be required by 7 C.F.R. §3560.105.
 - 6. The Agent agrees to:
 - a. Furnish a written response to Rural Development's supervisory visit review reports, physical inspection reports, and written inquiries regarding the project's annual financial statements or monthly accounting reports within 30 days after receipt of the report or inquiry.
 - b. Establish and maintain the project's accounts, books and records in accordance with:
 - (1) Rural Development's administrative requirements; and
 - (2) Accounting principles under 7 C.F.R. §3560.302(b).
 - 7. We agree that:
 - a. All records related to the operation of the project, regardless of where they are housed, shall be considered the property of the project.
 - b. Rural Development, the Office of Inspector General (\$\$\phiIG\$), and those agencies' representatives may inspect:
 - (1) Any records which relate to the project's purchase of goods or services,
 - (2) The records of the Borrower and the Agent, and
 - (3) The records of companies having an identity-of-interest with the Borrower, Rural Development and the Agent.
 - c. The following clause will be included in any contract entered into with an identity-of-interest individual or business for the provision of goods or services to the project:

"Upon request by Rural Development, the Borrower or Agent, the contractor or the supplier will make available to Rural Development at a reasonable time and place, its records and records of identity-of-interest companies which relate to goods and services charged to the project. Records and information will be sufficient to permit Rural Development to determine the services performed, the dates the services were performed, the location at which the services were performed, the time consumed in providing the services, the charges made for materials, and the per unit and total charges levied for said services." The Borrower agrees to request from the contractor or supplier such records within seven (7) days of receipt of Rural Development's request.

8. We agree to include the following provisions in the Agreement and to be bound by them:

- a. Rural Development has the right to terminate the Agreement for failure to comply with the provisions of this Certification, or other good cause.
- b. If Rural Development exercises this right of termination, I, the Borrower, agree to promptly make arrangements for providing management to the property that is satisfactory to Rural Development.
- c. If there is a conflict between the Agreement and Rural Development's rights and requirements, Rural Development's rights and requirements will prevail.
- d. If the Agreement is terminated, I, the Agent, will give to the Borrower all of the project's cash, trust accounts, investments and records within 30 days of the date the Agreement is terminated.
- 9. I, the Borrower, agree to submit a new management certification to Rural Development before taking any of the following actions:
 - a. Authorizing the agent to collect a fee different from the fees specified in Paragraph 1 of this Certification.
 - b. Changing the expiration date of the Agreement;
 - c. Renewing the Agreement;
 - d. Permitting a new Agent to operate the project;
 - e. Permitting a new Agent to collect a fee;
 - f. Undertaking self-management of the project.
- 10. We agree to:
 - a. Comply with all Federal, State, or local laws prohibiting discrimination against any persons on grounds of race, color, creed, familial status, handicap, sex or national origin, including Title VI of the Civil Rights Act of 1964, Fair Housing Act, Executive Order 11063 and all regulations implementing those laws.
 - b. When the head of household or spouse is otherwise eligible, give families with children equal consideration for admission.
 - c. Give handicapped persons priority for subsidized units that were built and equipped specifically for the handicapped.
 - d. The project will comply with the provisions of Section 504 of the Rehabilitation Act of 1973, as amended, the Age Discrimination Act of 1975 and all regulations and administrative instructions implementing these laws. The Agent understands that these laws and regulations prohibit discrimination against applicants or tenants who are handicapped or of a certain age.
 - e. Furnish Rural Development any reports and information required to monitor the project's compliance with Rural Development's fair housing and affirmative marketing requirements.
 - f. Not discriminate against any employee, applicant for employment or contractor because of race, color, handicap, religion, sex or national origin.
 - g. Provide minorities, women, and socially and economically disadvantaged firms equal opportunity to participate in the project's procurement and contracting activities.
- 11. We certify that we have read and understand Rural Development's definition of "identity-of-interest" as defined in 7 C.F.R §3560.11 and that the statement(s) checked and information entered below is true.
 - a. No identity-of-interest exists among the Borrower, the Agent and any individuals or companies that regularly do business with the project, or
 - b. 🗹 Only the individuals and companies listed on Form RD 3560-31 have an identity-of-interest with the Borrower or the Agent.
- 12. The items checked below are attached:
 - a. 🔲 Management Plan
 - b. 🗹 Identity-of-Interest (IOI) Disclosure Qualification Certificate or Certification of No Identity-of-Interest (IOI)
 - c. Other (Specify):

Warnings:

There are fines and imprisonment for anyone who makes false, fictitious, or fraudulent statements or entries in any matter within the jurisdiction of the Federal Government (18 U.S.C. 1001).

There are fines and imprisonment for anyone who misuses rents and proceeds in violation of Rural Development regulations relative to this project. (Section 543 of the Housing Act of 1949).

Rural Development may seek a "double damages" civil money damages remedy for the use of assets or income in violation of any Loan Agreement/Resolution or any applicable Rural Development regulations.

Rural Development may seek additional civil money penalties to be paid by the mortgagor through personal funds pursuant to 7 C.F.R. §3560.461(b). The penalties could be as much as \$50,000 per violation (Section 543 (b) of the Housing Act of 1949).

By Project Borrower: Colerain Ltd. L.P. Hallmark Group Services of Georgia, LLC. Name/Title: By: Martin H. Petersen, Managing Member Martin Ultetusen Signature: Date: 9/26/2016 By Management Agent: Hallmark Management, Inc. Name/Title: Norine Lewis, Vice President Date: 9/26/2016 Signature: By Servicing Official; Name/Title: 10-27-16 Signature?

ESTIMATE AND CERTIFICATE OF ACTUAL COST

This form is to be used by the contractor and borrower to estimate the cost construction and total PROJECT NUMBER (Borrower ID Number) development co certify the actual cost of project construction and development.	
BORROWER/OWNER-BUILDER	CONTRACTOR
NAME OF PROJECT	LOCATION

This certificate is made pursuant to existing regulations of the United States of America acting through the Rural Development in order to induce the Government to provide or extend assistance. As part of that inducement, the following certifications are made:

Check and Complete Applicable Box:

A. ESTIMATE

B. ACTUAL COST

I certify that the actual cost of labor, materials, and necessary services for the construction of the physical improvements in connection with the project described above, after deduction of all rebates, adjustments, or discounts made or to be made to the undersigned borrower or general contractor, or any corporation, trust partnership, joint venture, or other legal or business entity in which the undersigned borrower or general contractor, or any of their members, stockholders, officers, directors, beneficiaries, or partners hold any interest, is as represented herein. The deduction of such rebates, adjustments, or discounts from actual hard costs will not be used to increase builder's profit over and above the final estimated amount. I further certify that all soft costs associated with construction of the project as set forth on lines 45 through 57 are correct as represented herein.

According to the Paperwork Reduction Act of] 995, an agency may not conductor sponsor, and a person is not required to respond to a collection of information unless it displays a valid OMB control number The valid OMB control number for this information collection is 0575-0042. The time required to complete this information collection is estimated to average 2 hours per response, including the time for reviewing instructions, searching existing data sources, gathering and maintaining the data needed, and completing and reviewing the collection of information.

% Diff. Est. Actual	Exceed 15%	Justification Attached?

Line	Div	Trade Item	Estimated Cost	Paid	Actual Cost To Be Paid	Total	Name of Subcontractor or Payee	101 *
1	• 3	Concrete						
2	4	Masonry						
3		Metals						
4	6	Rough Carpentry						
5	6	Finish Carpentry						
6	7	Waterproofing						
7	7	Insulation						
8	7	Roofing						
9	7	Sheet Metal						
10	8	Doors						
11	8	Windows						
12	8	Glass						
13	9	Drywall						
14	9	Tile Work						
14	9	Acoustical						
16	9							
	9	Resilient Flooring Painting and Decorating						
17	10							
18		Specialties						
19	11	Special Equipment						
20	11	Cabinets						
21	11	Appliances						
22	12	Blinds and Shades, Artwork						
23	12	Carpets						
24	13	Special Construction						
25	14	Elevators						
26	15	Plumbing and Hot Water						
27	15	Heat and Ventilation						
28	15	Air Conditioning						
29	16	Electrical			_			
30	2	Earth Work						
31	2	On-Site Utilities						
32	2	Roads and Walks						
33	2	On-Site Improvements						
34		Lawns and Planting						
35	2	Unusual On-Site Conditions						
36	2	Off-Site Development						
37		Miscellaneous (Labor and Materials)						
38		Total Hard Costs						
39	1	General Requirements *						
40		* General Overhead						
41		* Other Fees Paid By Contractor						
42		Total Costs						
			1	1		1		

 42
 Total Costs

 NOTE: (If additional space is required for these other items, append Rider thereto, with references and initial. When more than one subcontractor is performing a trade item, the attached work sheet must be completed giving the information indicated.) Form RD 1924-13 (Rev. 12-98)

 124

Page	e 3

	CONTRAC	TOR'S AND BORROWER'S E	STIMATE AND CE	RTIFICATE OF ACT	TUAL COST	5
Line	Trade Item	Estimated Cost	Paid	Actual Cost To Be Paid	Total	Name of Subcontractor or Payee
	Balance Brwt. Forward (line 42)					
43	Builder's Profit					
44	Total Construction Cost					
45	Architectural Fees					
46	Survey and Engineering					
47	Financing Costs Loan Fees					
48	Interest During Construction					
49	Closing Costs & Legal Fees					
50	Land Cost or Value					
51	Nonprofit O&M Capital					
52	Tap and or Impact Fees					
53	Tax Credit Fees					
54	Environmental Fees					
55	Market Study Cost					
56						
57						
58	Total Development Cost					

"Whoever, in any matter, with the jurisdiction of any department or agency of the United States knowingly and willfully falsifies, conceals or covers up by trick, scheme, or device a material fact, or makes any false, fictitious or fraudulent statements or representations; or makes or uses any false writing or statement or entry, shall be fined under this title or imprisoned not more than five years, or both."

WARNING: Section 1001 of Title 18, United States Code provides: Furthermore, submission of false information relating to the content of this Estimate and Certificate of Actual Cost will subject the submitter to any and all administrative remedies available to USDA. Such remedies may include suspension and debarment from participating in any Rural Development or other Federal program.

					Pa
		ITEMIZED BREAKDOWN - ES	TIMATED COSTS		
CONTRACTOR'S GENERAL REC	QUIREMENTS	CONTRACTOR'S GENER	RAL OVERHEAD	OTHER FEES - PAID B	Y CONTRACTOR
(Job Overhead)					
ITEM	TOTAL	ITEM	TOTAL	ITEM	TOTAL
	\$		\$		\$
					Ŧ
	\$		^	_	•
	\$		\$		
	\$		\$		
	\$		\$		
	\$		\$		
	\$\$		\$		
			\$		
			\$	-	
		-	Φ	-	
TOTAL (Line 39)	\$	_ TOTAL (Lir	ne 40) \$	_ TOTAL	. (Line 41) \$
	·				
		ITEMIZED BREAKDOWN -	ACTUAL COST		
CONTRACTOR'S GENERAL REC	QUIREMENTS	CONTRACTOR'S GENER	KAL OVERHEAD	OTHER FEEDS - PAID	BY CONTRACTOR
(Job Overhead)					
ITEM	TOTAL	ITEM	TOTAL	ITEM	TOTAL
	^		\$		•
	\$	-	·		\$ \$
	_ \$	-	·		ψ
	_ \$	-	¢		
	\$		÷		
	\$		\$	-	
	\$	_	\$		
	\$	_	\$	-	
		-	\$		
			\$		
		-	\$		
	•				
TOTAL (Line 39)	\$	- TOTAL (Lin	e 40) \$. (Line 41) \$
				1	Form RD 1924-13 (Rev. 12-9
		1			

The undersigned hereby certifies that: (check as appropriate)

There has not been and is not now any identity of interest between or among the borrower and/or general contractor on the one hand and any subcontractor, material supplier, equipment lessor, or payee on the other (including any of their members, officers, directors, beneficiaries, or partners).

Attached to and made part of this certificate is a signed statement fully describing any rebates, adjustments, discounts, or any other devices which may have or have had the effect of reducing cost, and all amounts shown above as "to be paid in cash" will be so paid within forty-five (45) days.

ESTIMATES:

Date		Date	
Lines I through 44 (Name of Contractor)		Lines 44 through 58 (Name of Mortgagor)	
Ву:	(Signature)	By:	(Signature)
Title:		Title:	
ACTUAL			
Date		Date	
Lines I through 44 (Name of Contractor)		Lines 44 through 58 (Name of Mortgagor)	
Ву:	(Signature)	By:	(Signature)
Title:		Title:	

	INGSLAND, PROJECT INFORMATION SITE DATA	
SITE SIZE	G (81) TYPICAL + (3) ACC. + (2) VAN ACC.= (86) TOTAL	
BY BUILDING	BUILDING DATASBLDG. A = (1) 2-BR-MGR UNIT (MANAGER'S);G:BLDG. B = (4) TYP. 1-BR UNIT5, (2) UFAS 1-BR UNIT5;BLDG. C = (2) TYP. 2-BR UNIT5, (1) UFAS 2-BR UNIT, (1) AUDIO/VISUAL 2-BR UNIT;BLDG. D = (2) TYP. 3-BR UNIT5;BLDG. E = (3) TYP. 3-BR UNIT5; (1) AUDIO/VISUAL 3-BR UNIT;BLDG. F = (4) TYP. 3-BR UNIT5;BLDG. H = (6) TYP. 2-BR UNIT5;BLDG. I = (4) TYP. 2-BR UNIT5;BLDG. J = (4) TYP. 3-BR UNIT5;BLDG. J = (4) TYP. 2-BR UNIT5;BLDG. J = (4) TYP. 2-BR UNIT5;BLDG. J = (6) TYP. 2-BR UNIT5;BLDG. L = (6) TYP. 2-BR UNIT5;BLDG. M = (4) TYP. 1-BR UNIT5;	
BY TYPE	(8) TYP. 1-BR UNITS; E: (2) UFAS 1-BR UNIT; (24) TYP. 2-BR UNITS; (1) UFAS 2-BR UNIT; (1) AUDIO/VISUAL 2-BR UNIT; (1) AUDIO/VISUAL 2-BR UNIT; (17) TYP. 3-BR UNITS; (1) AUDIO/VISUAL 3-BR UNIT; (1) AUDIO/VISUAL 3-BR UNIT; (1) TYP. 2-BR-MGR UNIT (MANAGER'S)	
UNITS	L (55) TOTAL UNITS S: F (10) 1-BR UNITS; S: (26) 2-BR UNITS; (18) 3-BR UNITS (19) 2-BR-MGR (MANAGER'S)	
AREA	T (8) TYP. 1-BR UNITS @ 667 SF = 5,336 SF; (2) UFAS 1-BR UNIT @ 667 SF = 1,334 SF; (24) TYP. 2-BR UNITS @ 820 SF = 19,680 SF; (1) UFAS 2-BR UNIT @ 820 SF = 820 SF; (1) AUDIO/VISUAL 2-BR UNIT @ 820 SF = 820 SF; (17) TYP. 3-BR UNITS @ 1,001 SF = 17,017 SF; (1) AUDIO/VISUAL 3-BR UNIT @ 1,001 SF = 1,001 SF; (1) 2-BR-MGR UNIT @ 848 SF = 848 SF; 46,856 TOTAL SF DWELLING AREA	
UNIT AREA DTAL BUILDING AREA	G 47,669 SF (GR055)	
	A: $BLDG. B = 4,002 \text{ SF};$ BLDG. C = 3,280 SF; BLDG. D = 2,002 SF; BLDG. E = 4,004 SF; BLDG. F = 4,004 SF; BLDG. H = 4,920 SF; BLDG. I = 3,280 SF; BLDG. J = 4,004 SF; BLDG. J = 4,004 SF; BLDG. L = 4,920 SF;	

INDEX TO DRAWINGS

- COVER SHEET
- 1.0 ARCHITECTURAL SITE PLAN BUILDING PLANS
- BUILDING PLANS
- 1-BR, 1-BR UFAS, 2-BR AND 2-BR UFAS DEMO & RENO PLANS
- 3-BR AND OFFICE/LAUNDRY/MAINT. DEMO & RENO PLANS
- EXTERIOR ELEVATIONS EXTERIOR ELEVATIONS
- EXTERIOR ELEVATIONS

BY:

BY:

BY:

BY:

PM: ZW

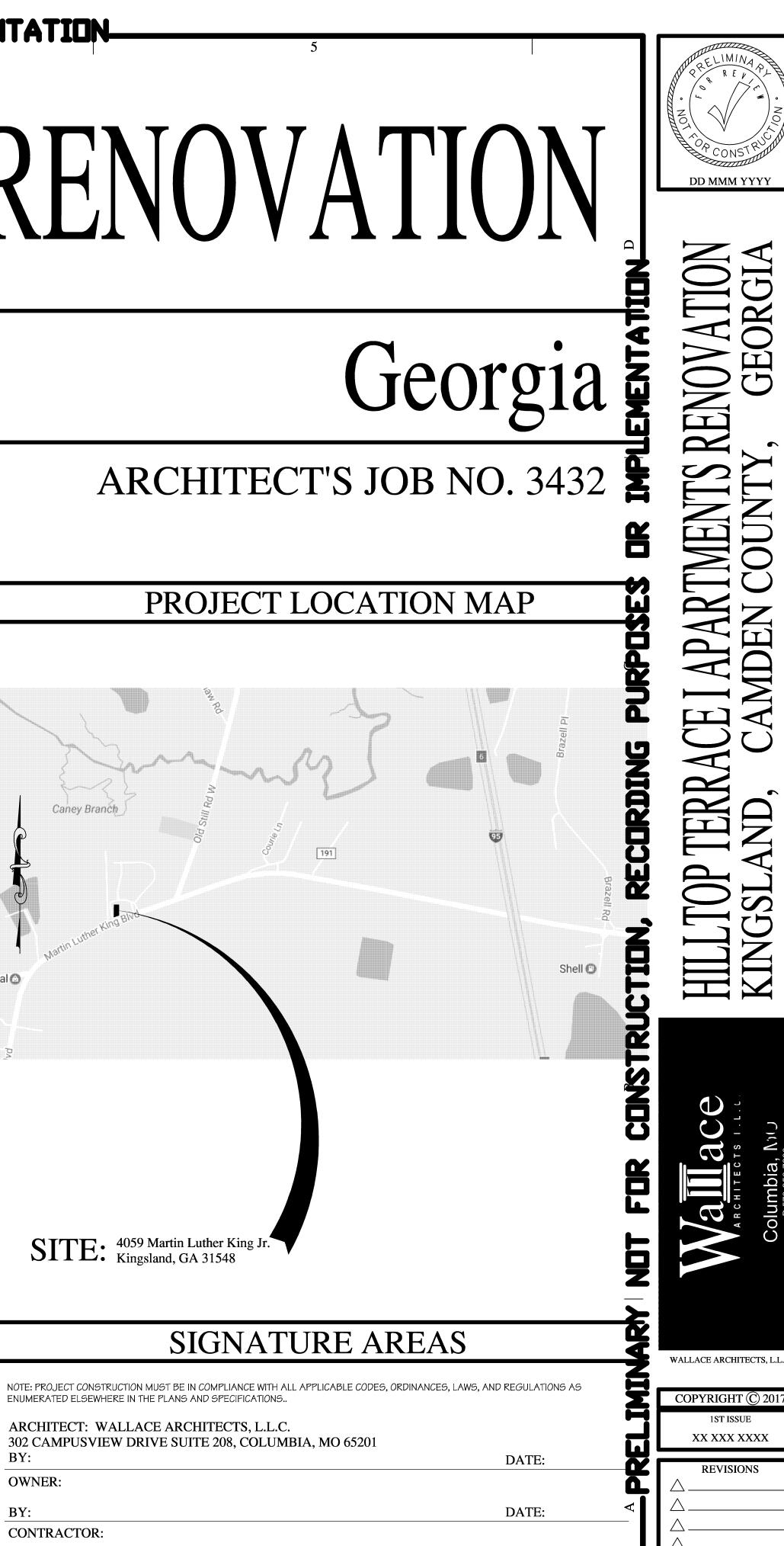
PLAN SET NO.

PC: JL

MATERIAL SQ. FT. DISCLAIMER:

SQUARE FOOTAGE CALCULATION OF FINISH MATERIALS ARE BASED ON EXISTING LAYOUTS & INFORMATION IN PART AS PROVIDED BY OTHERS. THESE NUMBERS ARE NOT TO BE UTILIZED FOR BIDDING PURPOSES. WHILE THIS INFORMATION IS BELIEVED TO BE RELIABLE THE ARCHITECT ASSUMES NO RESPONSIBILITY FOR THE ACCURACY. CONTRACTORS SHALL PERFORM INDEPENDENT FIELD VERIFICATION FOR SITUATIONAL DEPENDANT ACCURACY.

FOR CONSTRUCTION, RECORDING PURPOSES OR IMPLEMENTATION





NA RENOVAL GEOR ERR

Columbia, N1J		
Авснитестя и. L. С. Columbia, NU P 573-256-7200	Walla	G
Columbia, N¹U	V ARCHITECTS	. L . C
	Columbia, N ³	

WALLACE ARCHITECTS, L	.L.C.

COPTRIGHT () 2017
1ST ISSUE
XX XXX XXXX
REVISIONS
\bigtriangleup
\wedge
\wedge
\land
\bigtriangleup
SUPET NO
SHEET NO.
0.0
SHEET NO. OOOOOOOOOOOOOOOOOOOOOOOOOOOOOOOOOOO

DATE:

DATE:

REVIEW SET





NOTE: INSTALL NEW HANDRAILS AS NOTED AND ON ACCESSIBLE ROUTES EXCEDDING 5% BUT LESS THAN 8.33% SLOPE. 5'-O" LANDING REQUIRED AT TOP AND BOTTOM OF RAMPS.

NOTE: APARTMENT NUMBERS ARE TO BE FIELD VERIFIED BY GENERAL CONTRACTOR. ARCHITECT TO BE NOTIFIED OF ANY DISCREPANCY PRIOR TO FINAL PRODUCTION / INSTALLATION

ACCESSIBILITY NOTES

. SIDEWALK SHALL NOT EXCEED 5% (I'-O" IN 20'-O") SLOPE WITH A 2% (I'-O"IN 50'-O") CROSS-SLOPE AND SHALL BE 4' WIDE EXCEPT AS NOTED ON SITE PLAN. PROVIDE STAIRS, RAMPS, CURBS, ETC., AS NOTED AND DETAILED.

2. PARKING AREAS AND ACCESSIBLE SPACES AND ACCESS AISLES SHALL NOT EXCEED A 2% (I'-O" IN 50'-O") SLOPE IN ANY DIRECTION. OTHER PORTIONS OF THE ACCESSIBLE ROUTE SHALL NOT EXCEED A 5% (I'-O" IN 20'-O") LONGITUDINAL SLOPE NOR A 2% (I'-O" IN 50'-O") CROSS-SLOPE.

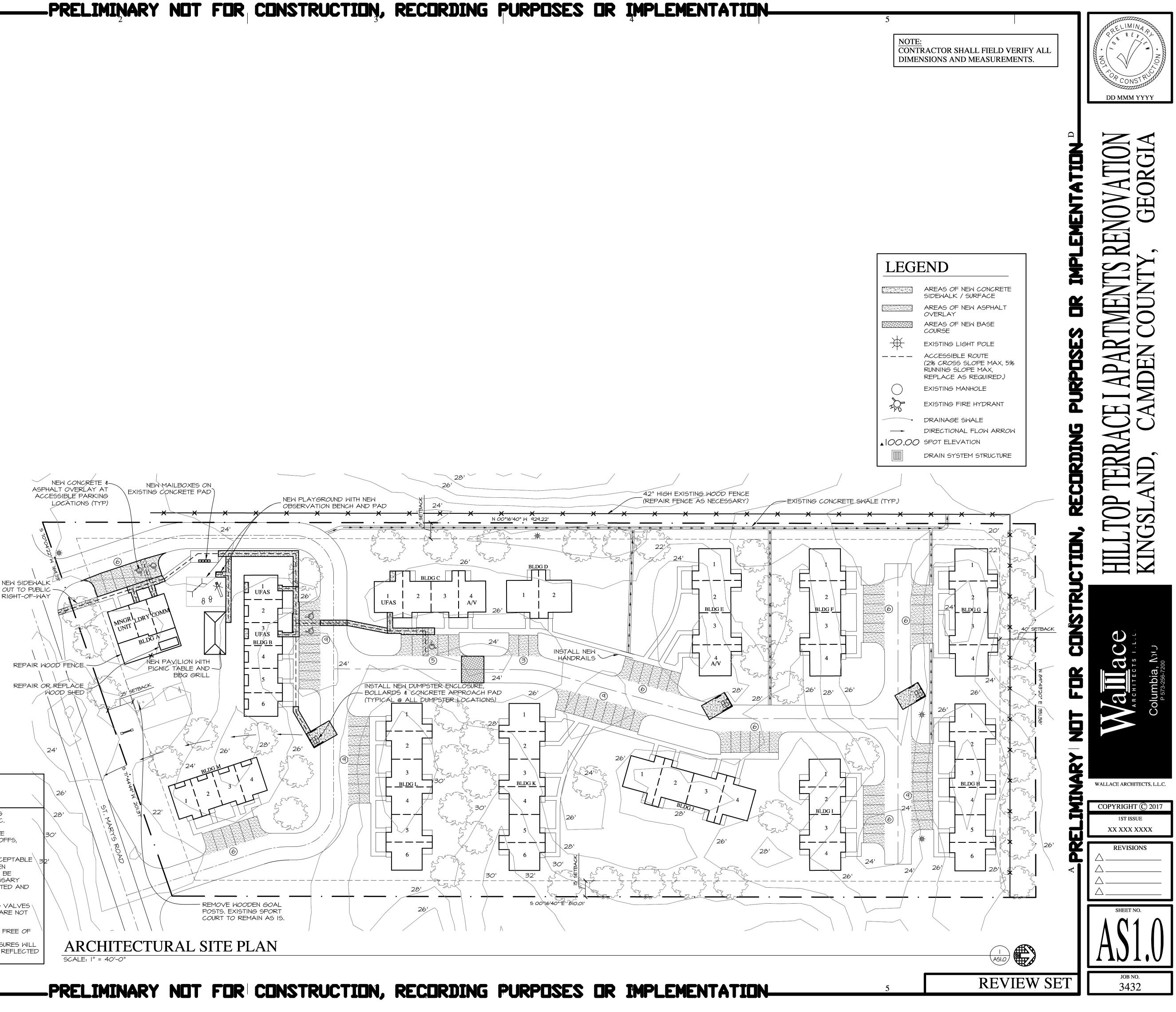
POLLUTION / EROSION **CONTROL NOTES:**

DUST ON SITE SHALL BE CONTROLLED. THE USE OF MOTOR OILS AND OTHER PETROLEUM BASED OR TOXIC LIQUIDS FOR DUST SUPPRESSION OPERATIONS IS PROHIBITED.

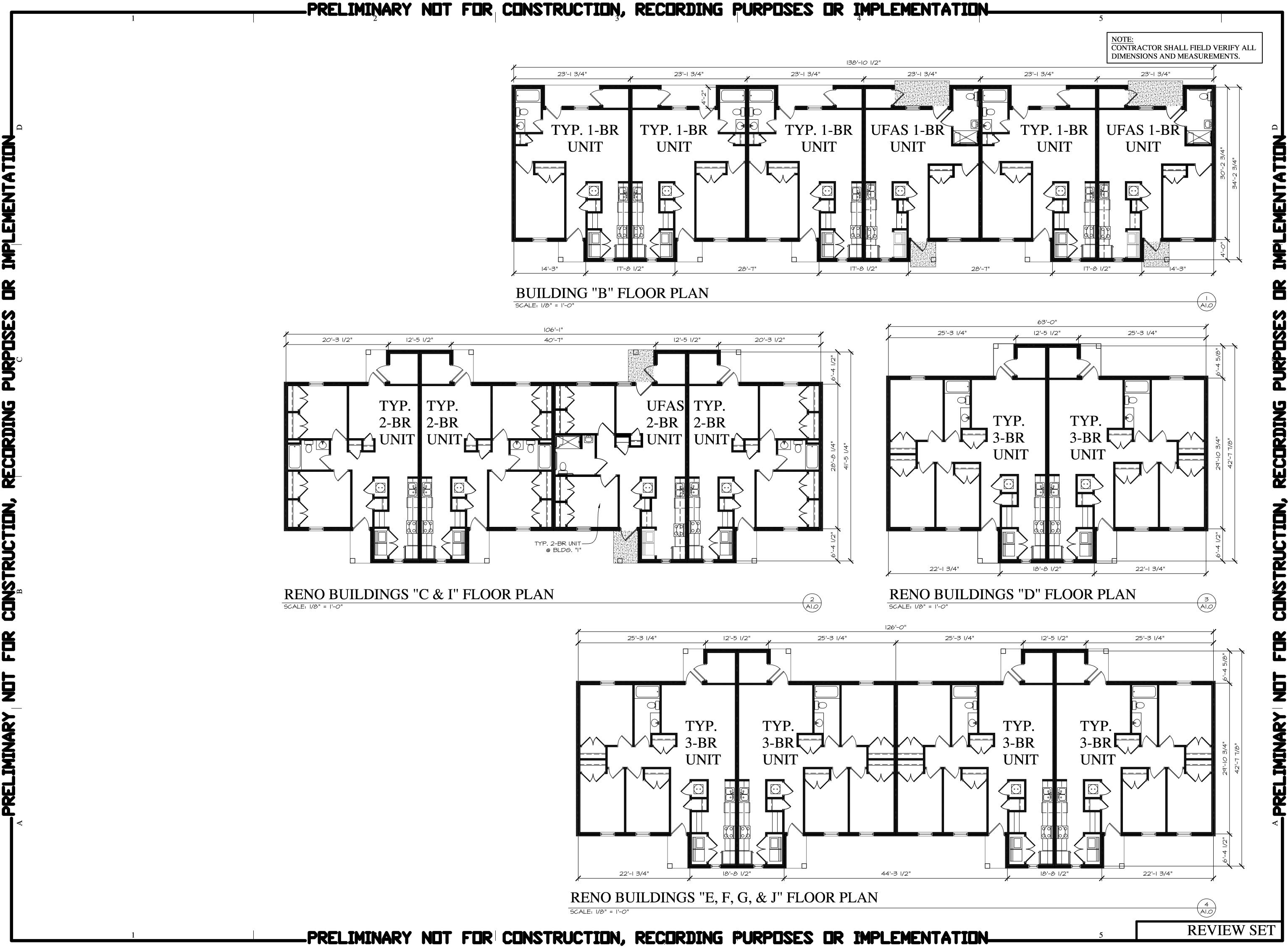
- SUFFICIENT OIL AND GREASE ABSORBING MATERIALS AND FLOATATION BOOMS SHALL BE MAINTAINED ON SITE OR READILY AVAILABLE TO CONTAIN AND CLEAN-UP FUEL OR CHEMICAL SPILLS AND LEAKS.
- ACTIVE UNDERGROUND PIPES, CONDUITS, OR OTHER UTILITIES OF ANY TYPE, WHETHER INDICATED ON THE DOCUMENTS OR NOT, MUST BE PROTECTED BY THE CONTRACTOR DURING THE COURSE OF THE WORK AND REMAIN ACTIVE, UNLESS OTHERWISE NOTED
- CONTRACTOR SHALL PROTECT ALL EXISTING ON-SITE STORMWATER INLET STRUCTURES AND SWALES A THROUGHOUT THE CONSTRUCTION PHASE WITH TEMPORARY STORMWATER SEDIMENT COLLECTION BAGS ON ALL INLET SIDES OR SEDIMENT BARRICADE AT PROPERTY LINE WHERE SWALES CONNECT TO EXISTING CITY DRAINAGE. STORM WATER PROTECTION SHALL REMAIN IN PLACE AND BE MONITORED TO MAINTAIN QUALITY OF PROTECTION MEASURES THROUGHOUT THE CONSTRUCTION PHASE.
- ALL MATERIALS SPILLED, DROPPED, WASHED, OR TRACKED FROM VEHICLES ONTO ROADWAYS OR INTO STORM DRAINS MUST BE REMOVED IMMEDIATELY. CONTRACTORS OR SUBCONTRACTORS WILL BE RESPONSIBLE FOR REMOVING SEDIMENT THAT MAY HAVE COLLECTED IN ANY STORM SEWER DRAINAGE SYSTEM IN CONJUNCTION WITH THE STABILIZATION OF THE SITE.
- ALL CONSTRUCTION SHALL BE STABILIZED AT THE END OF EACH WORKING DAY. THIS INCLUDES BACKFILLING OF TRENCHES FOR UTILITY CONSTRUCTION AND PLACEMENT OF GRAVEL OF BITUMINOUS PAVING FOR ROADS.
- CONTRACTOR SHALL IMPLEMENT BEST MANAGEMENT PRACTICES AND SHALL CONFORM TO THE FEDERAL, STATE AND LOCAL REQUIREMENTS AND MANUALS OF PRACTICE. AS APPLICABLE CONTRACTOR SHALL IMPLEMENT ADDITIONAL CONTROLS AS DIRECTED BY PERMITTING AGENCY OR OWNER
- CONFLICTING AND / OR UNFORESEEN FIELD CONDITIONS SHALL BE BROUGHT TO THE ATTENTION OF THE GENERAL CONTRACTOR - WHO SHALL NOTIFY THE ARCHITECT IMMEDIATELY FOR RESOLUTION PRIOR TO PROCEEDING


SITE UTILITY NOTES

- ALL EXISTING SITE UTILITIES ARE PRESUMED TO BE FUNCTIONING PROPERLY AND ARE FREE OF LEAKS, BLOCKAGES, DEBRIS, ETC.
- ALL EXISTING UNITS AND/OR BUILDINGS ARE PRESUMED TO HAVE PROPERLY SEALED, CONNECTED, AND WORKING VALVES, SHUT-OFFS, MANIFOLDS, ETC.
- THE EXISTING WATER PRESSURE IS PRESUMED TO BE AT AN ACCEPTABLE LEVEL AND/OR PRESSURE REDUCING VALVES (PRV'S) HAVE BEEN PREVIOUSLY INSTALLED WHERE NECESSARY. THESE ITEMS WILL BE INSPECTED DURING THE COURSE OF THE REHAB AND ANY NECESSARY REPAIRS, REPLACEMENTS, AND/OR ADDITIONS WILL BE COMPLETED AND REFLECTED ON A CHANGE ORDER.
- BACKFLOW PREVENTION DEVICES AND/OR PRESSURE REDUCING VALVES ARE PRESUMED TO BE EXISTING, FUNCTIONING PROPERLY, AND ARE NOT INCLUDED IN THIS SCOPE OF WORK.
- SANITARY SEWER MAINS AND LATERALS ARE PRESUMED TO BE FREE OF OBSTRUCTIONS AND CURRENTLY FUNCTIONING PROPERLY. ANY DISCOVERED ISSUES SHALL BE INSPECTED AND REQUIRED MEASURES WILL BE PERFORMED TO RESTORE PROPER DRAINAGE AND WILL BE REFLECTED ON A CHANGE ORDER.







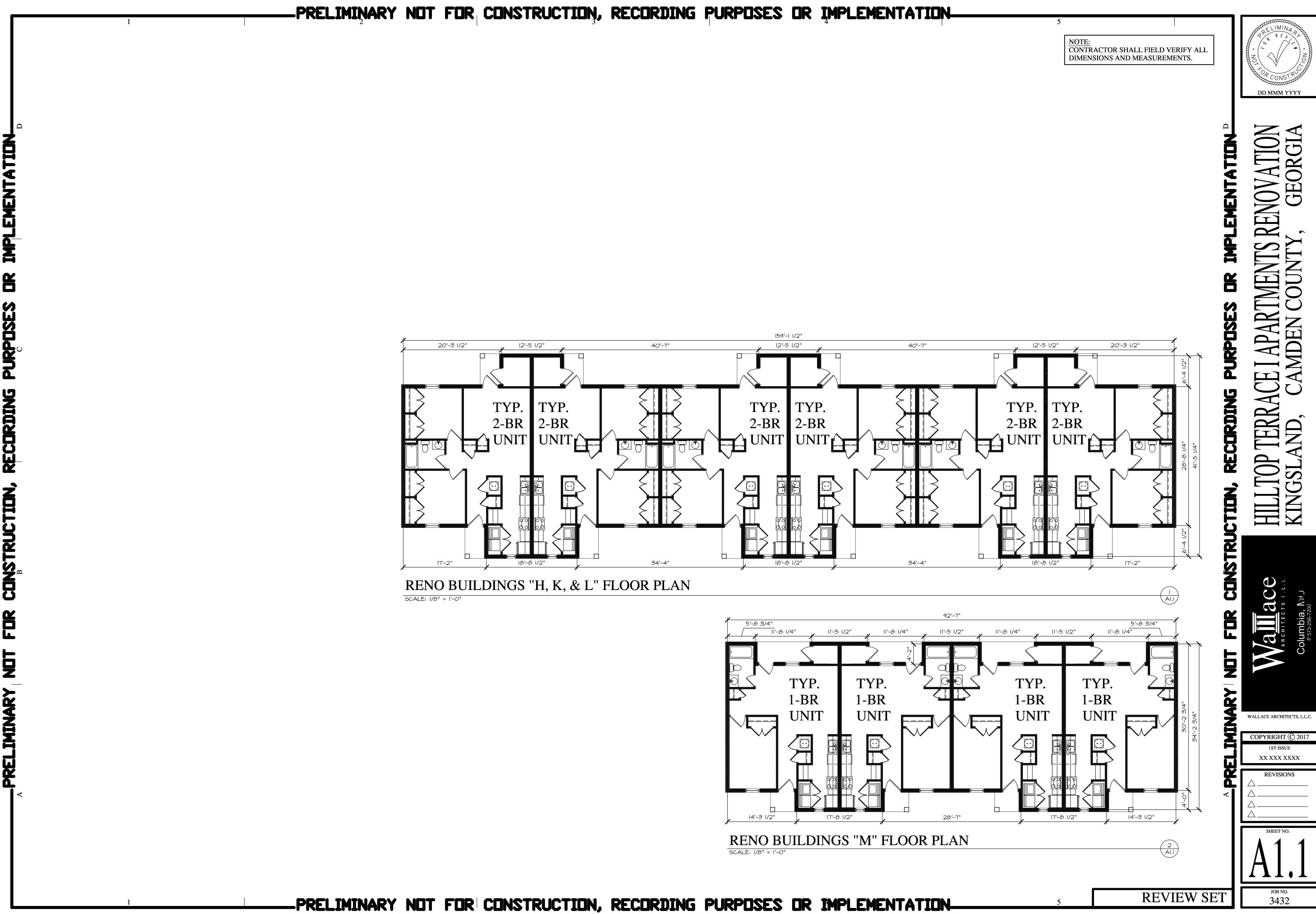


 $\mathbf{ }$ RENOV AR d T RECORDIN ERR d S $(\Box$ **NSTRU** WALLACE ARCHITECTS, L.L.C. COPYRIGHT (C) 2017 **1ST ISSUE** XX XXX XXXX REVISIONS

JOB NO.

3432

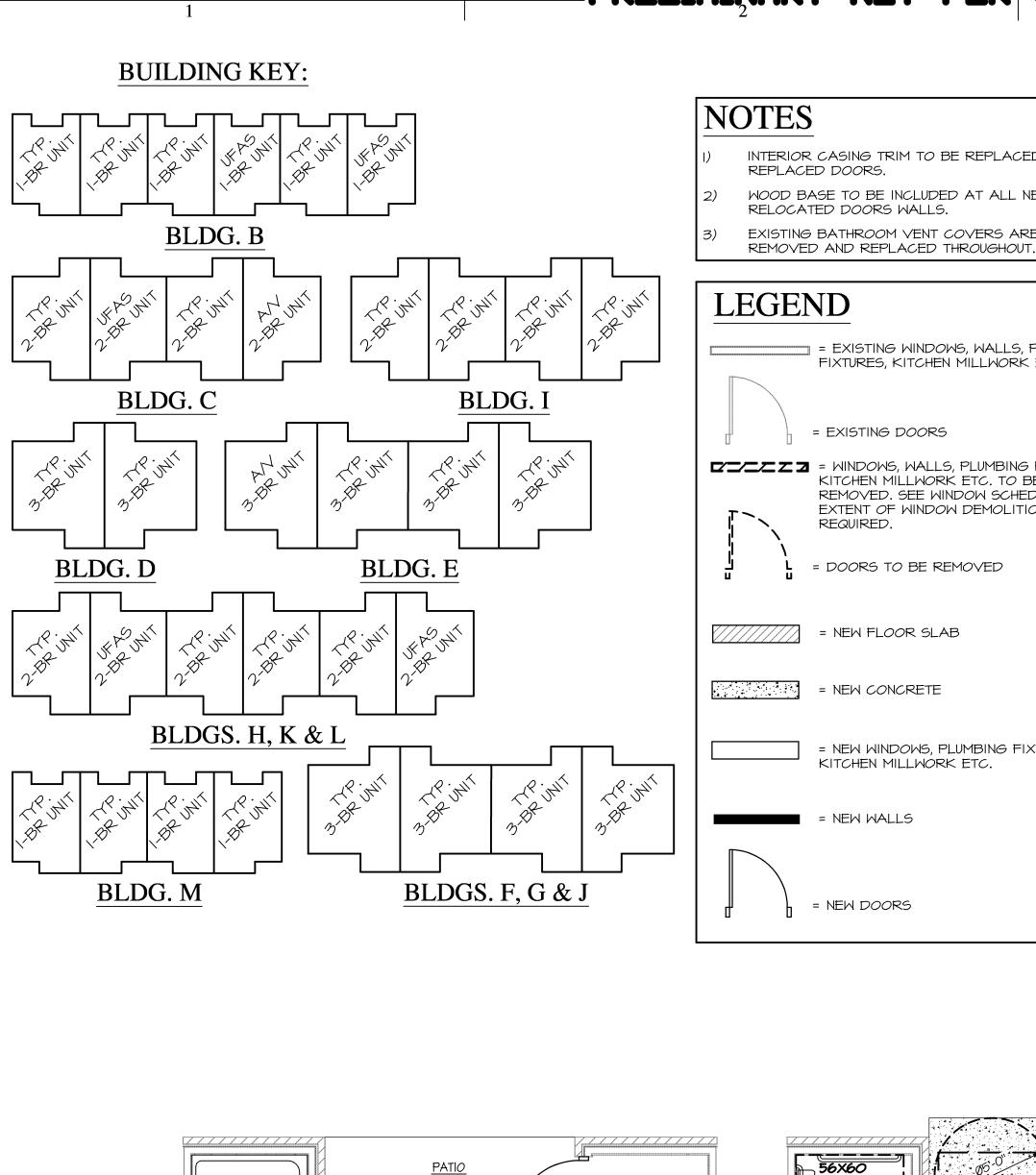
L

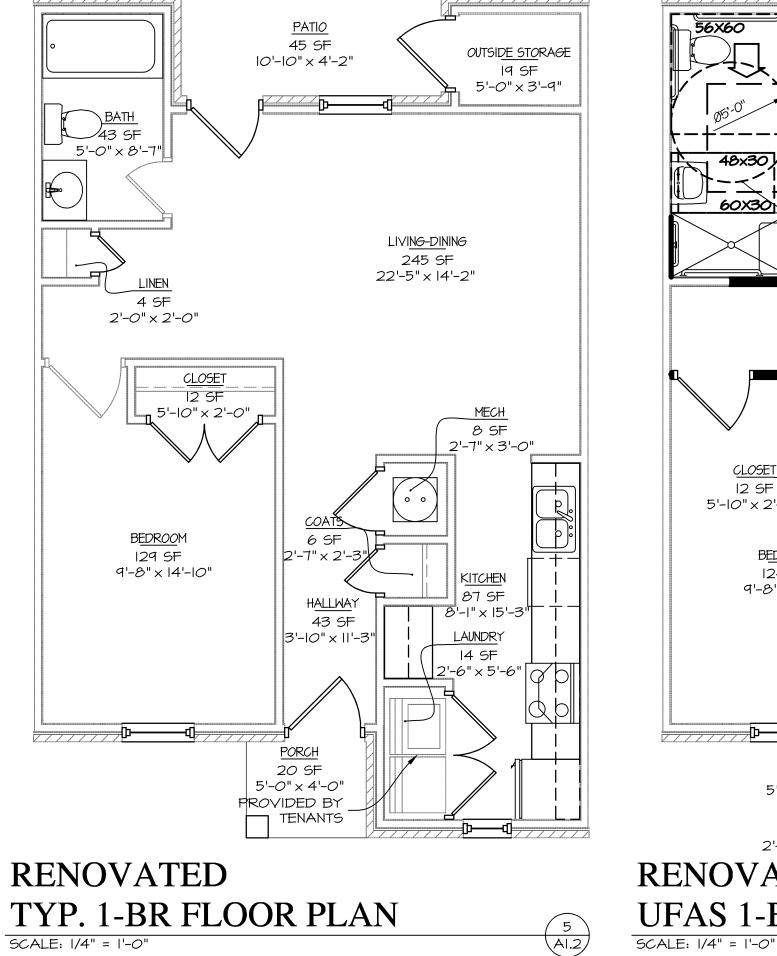












PRELIMINARY NOT FOR CONSTRUCTION, RECORDING PURPOSES OR IMPLEMENTATION

INTERIOR CASING TRIM TO BE REPLACED @ ALL

WOOD BASE TO BE INCLUDED AT ALL NEW AND/OR

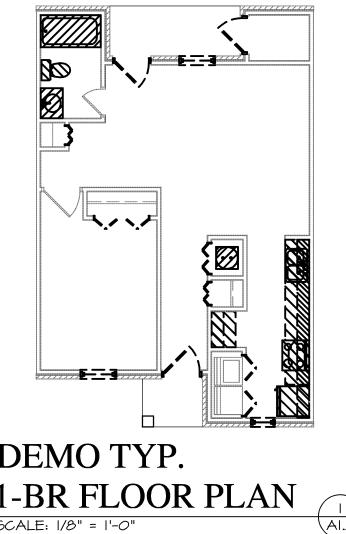
= EXISTING WINDOWS, WALLS, PLUMBING FIXTURES, KITCHEN MILLWORK ETC.

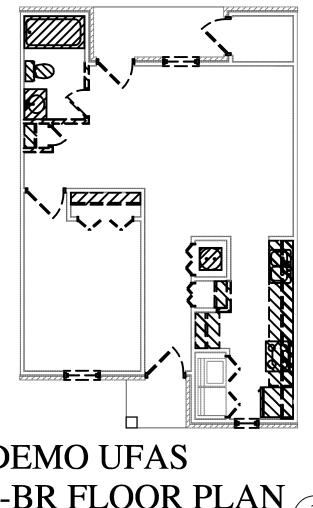
KITCHEN MILLWORK ETC. TO BE REMOVED. SEE WINDOW SCHEDULE FOR EXTENT OF WINDOW DEMOLITION

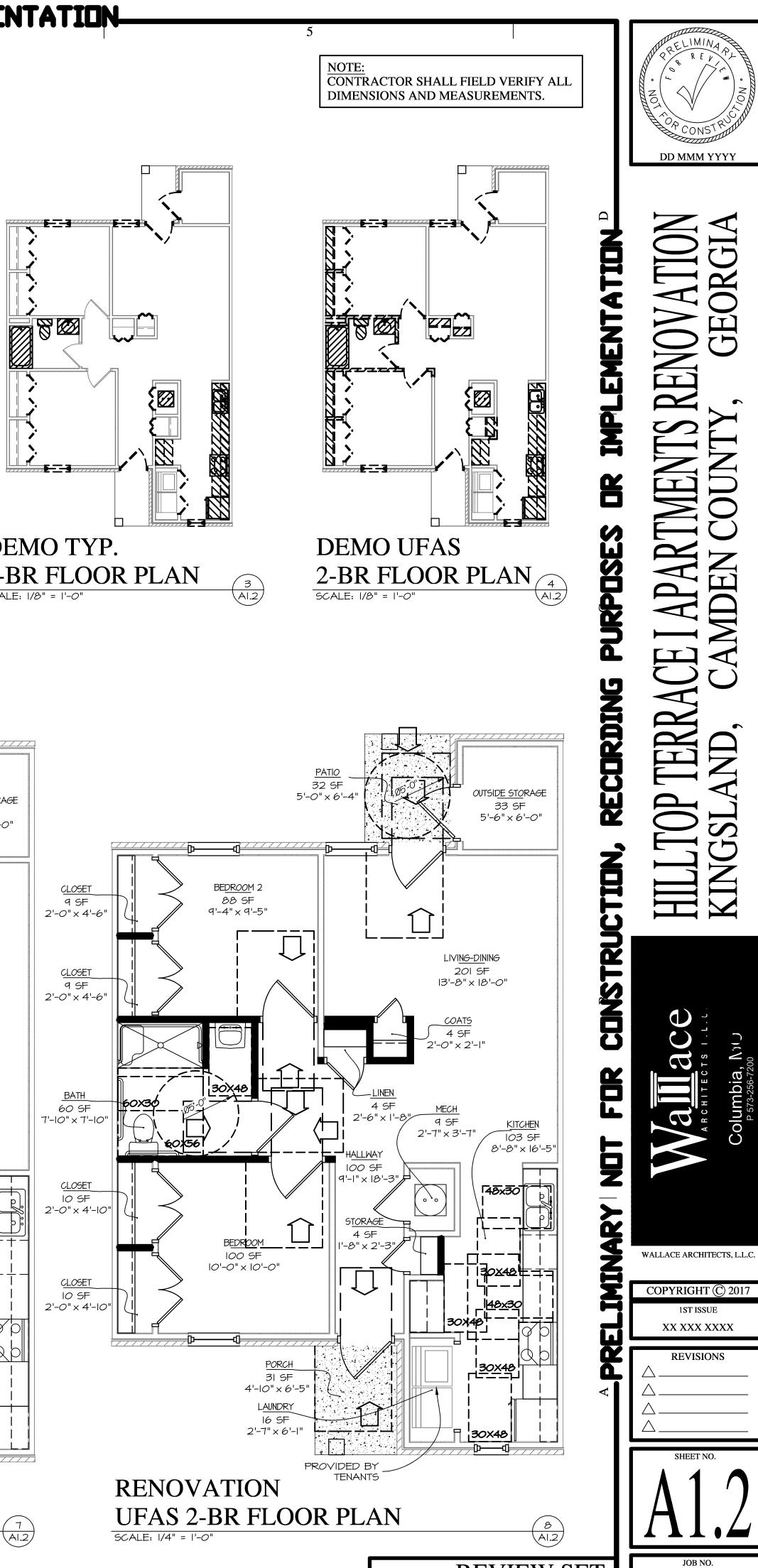
= NEW WINDOWS, PLUMBING FIXTURES

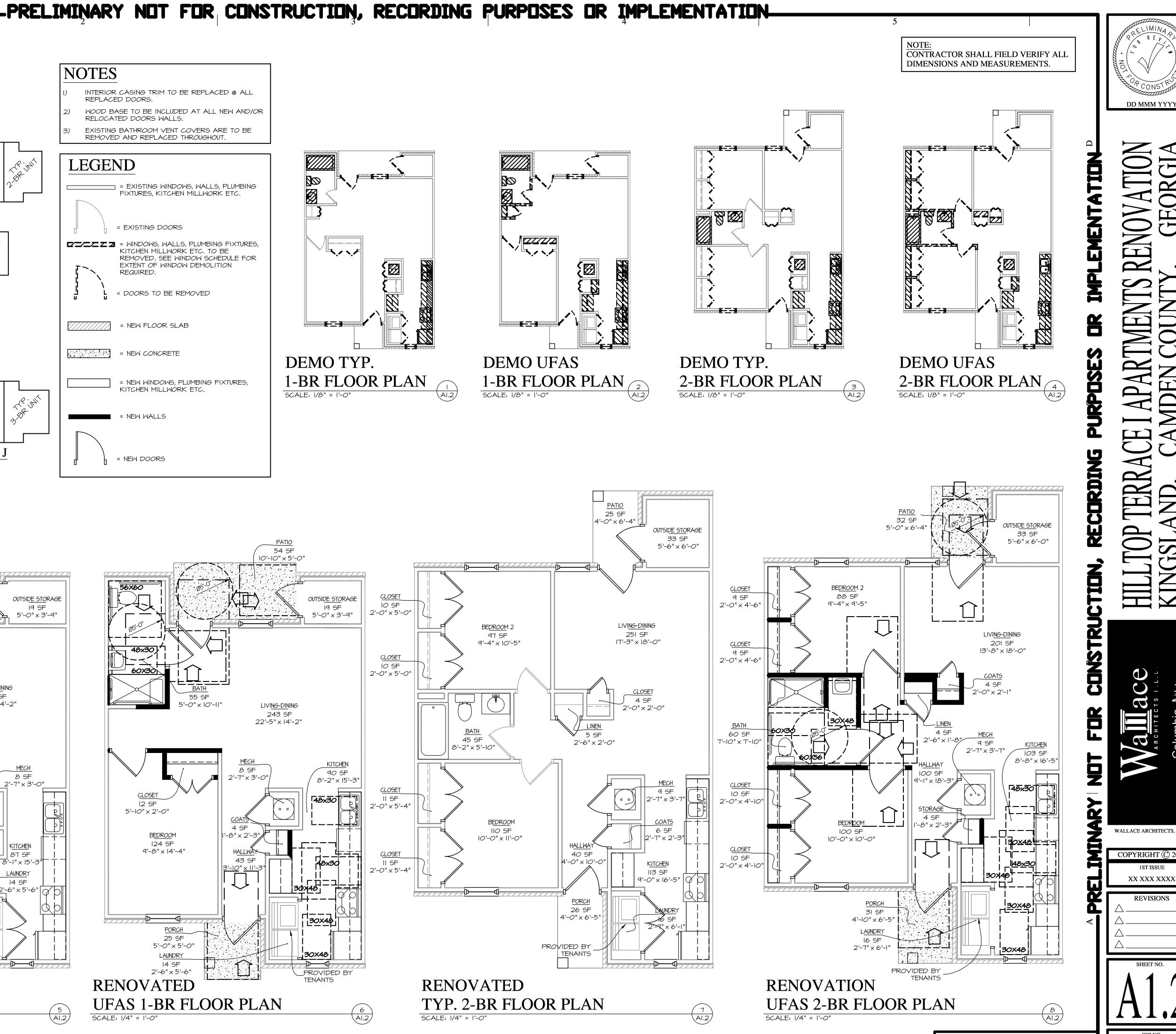
<u>CLOSET</u>

12 SF



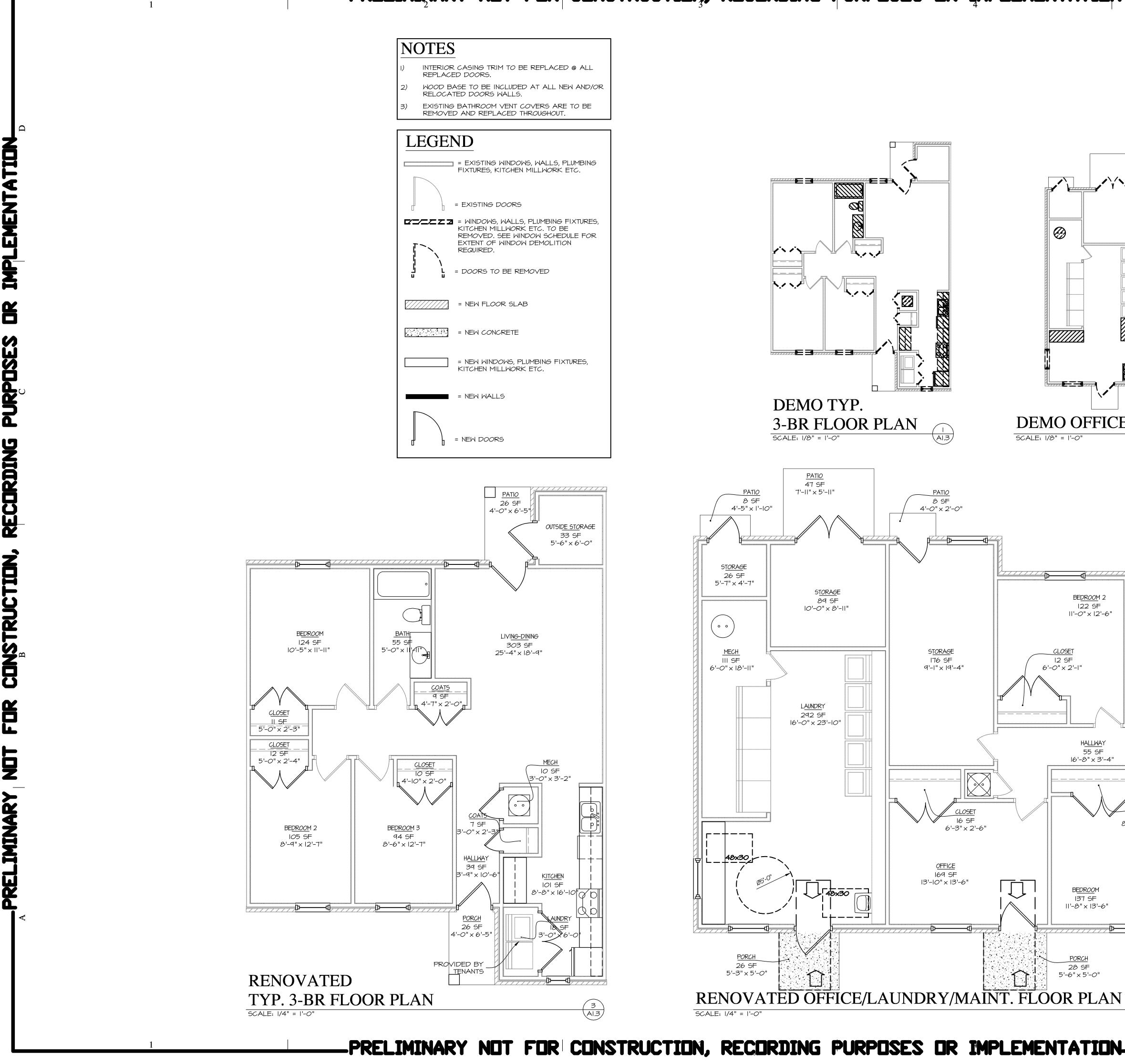






REVIEW SET

3432



-PRELIMINARY NOT FOR CONSTRUCTION, RECORDING PURPOSES OR IMPLEMENTATION

(AI.3)

PATIO

8 SF

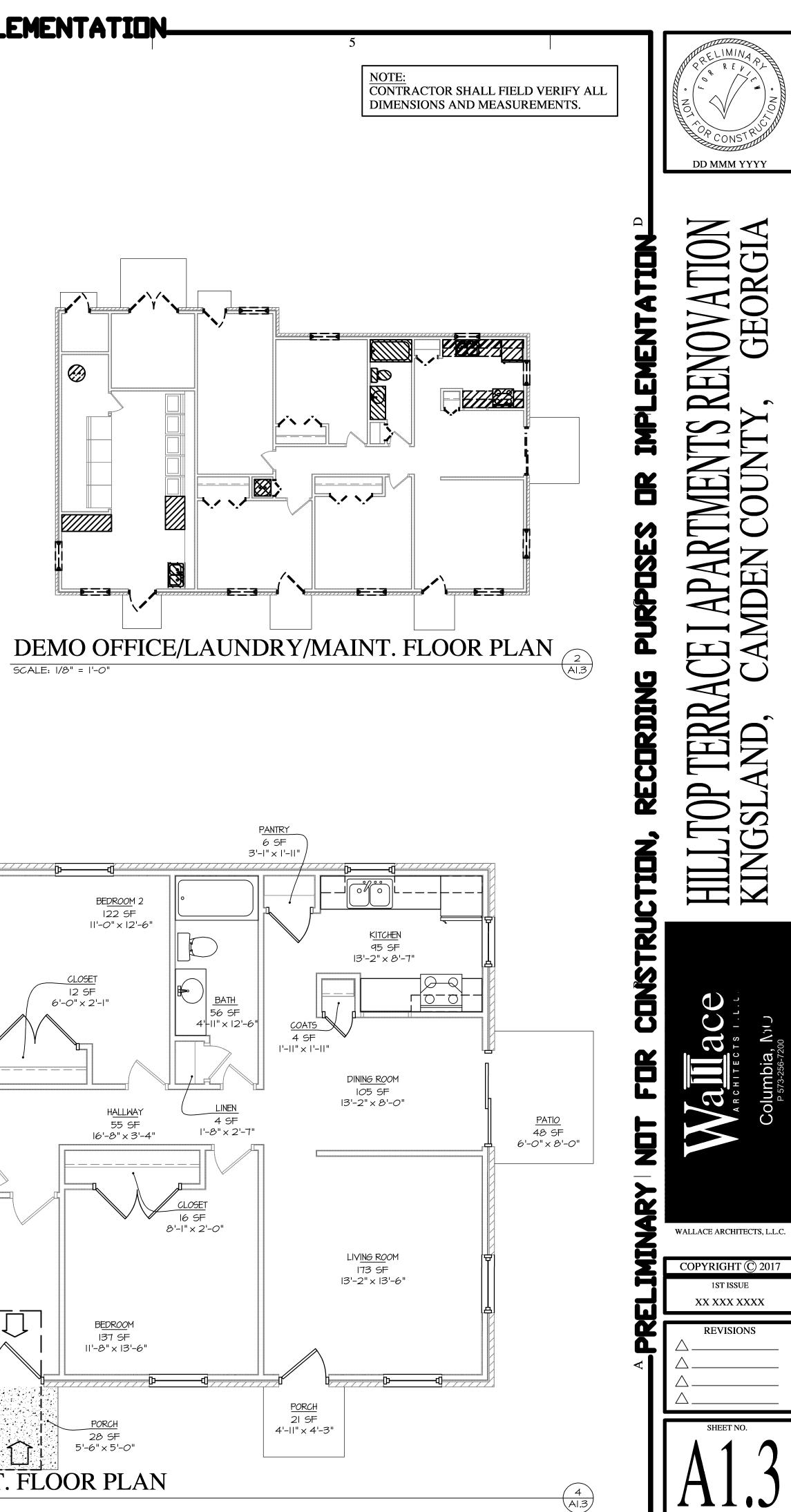
4'-0" x 2'-0"

S<u>TORAG</u>E 176 SF 9'-1" x 19'-4"

16 SF 6'-3" x 2'-6"

 $\overline{\int}$

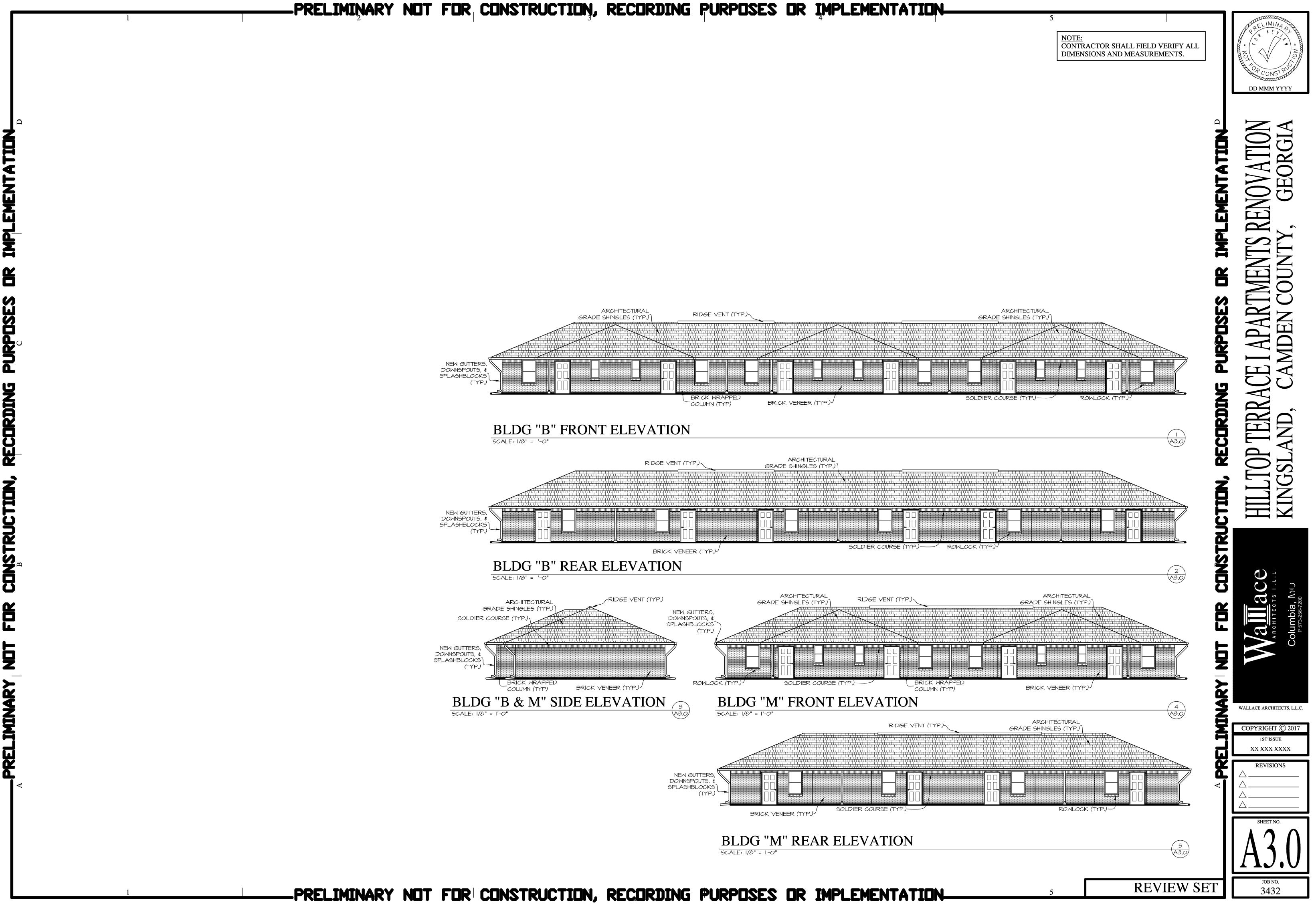
<u>OFFICE</u> 169 SF 13'-10" x 13'-6"

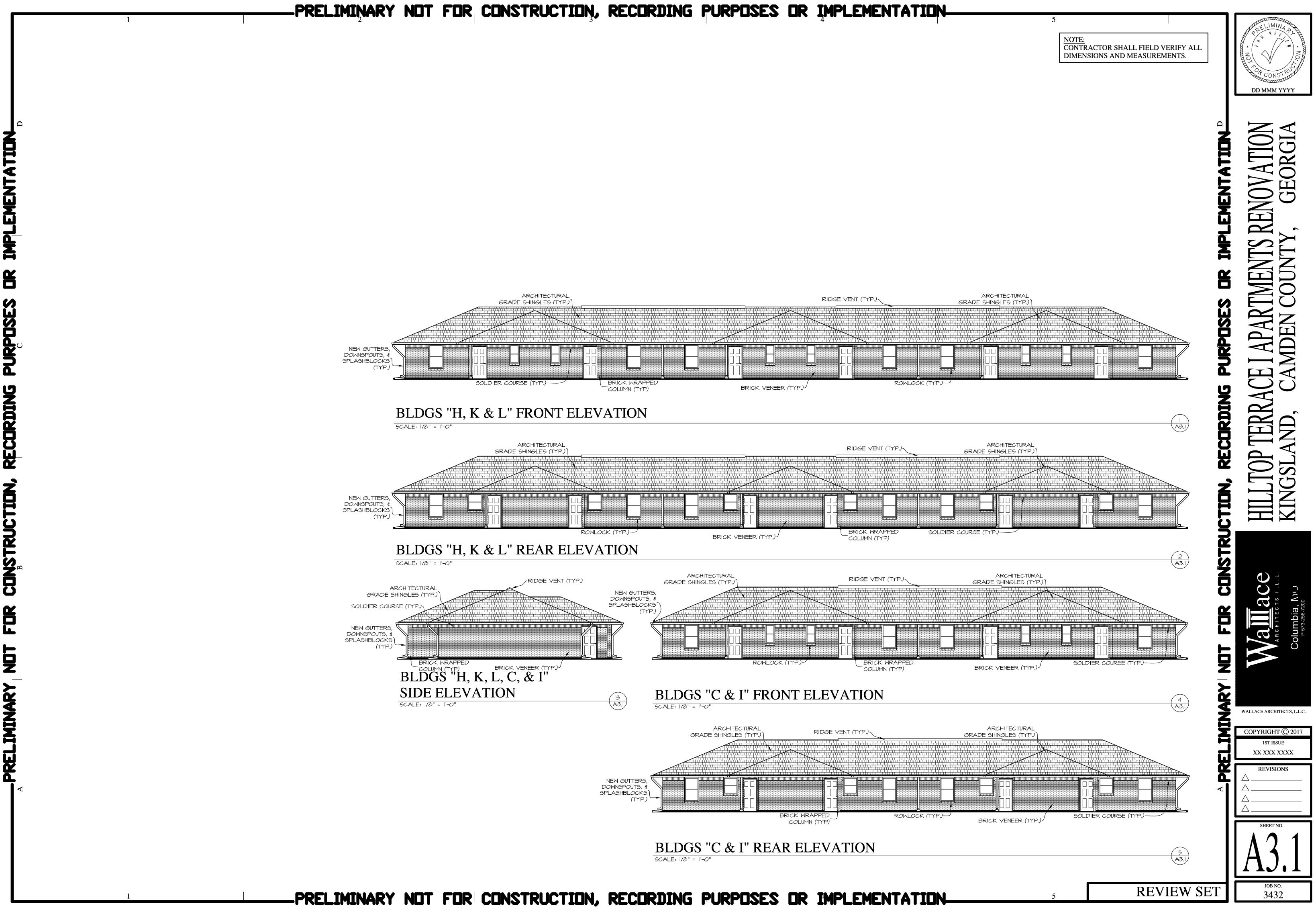



REVIEW SET

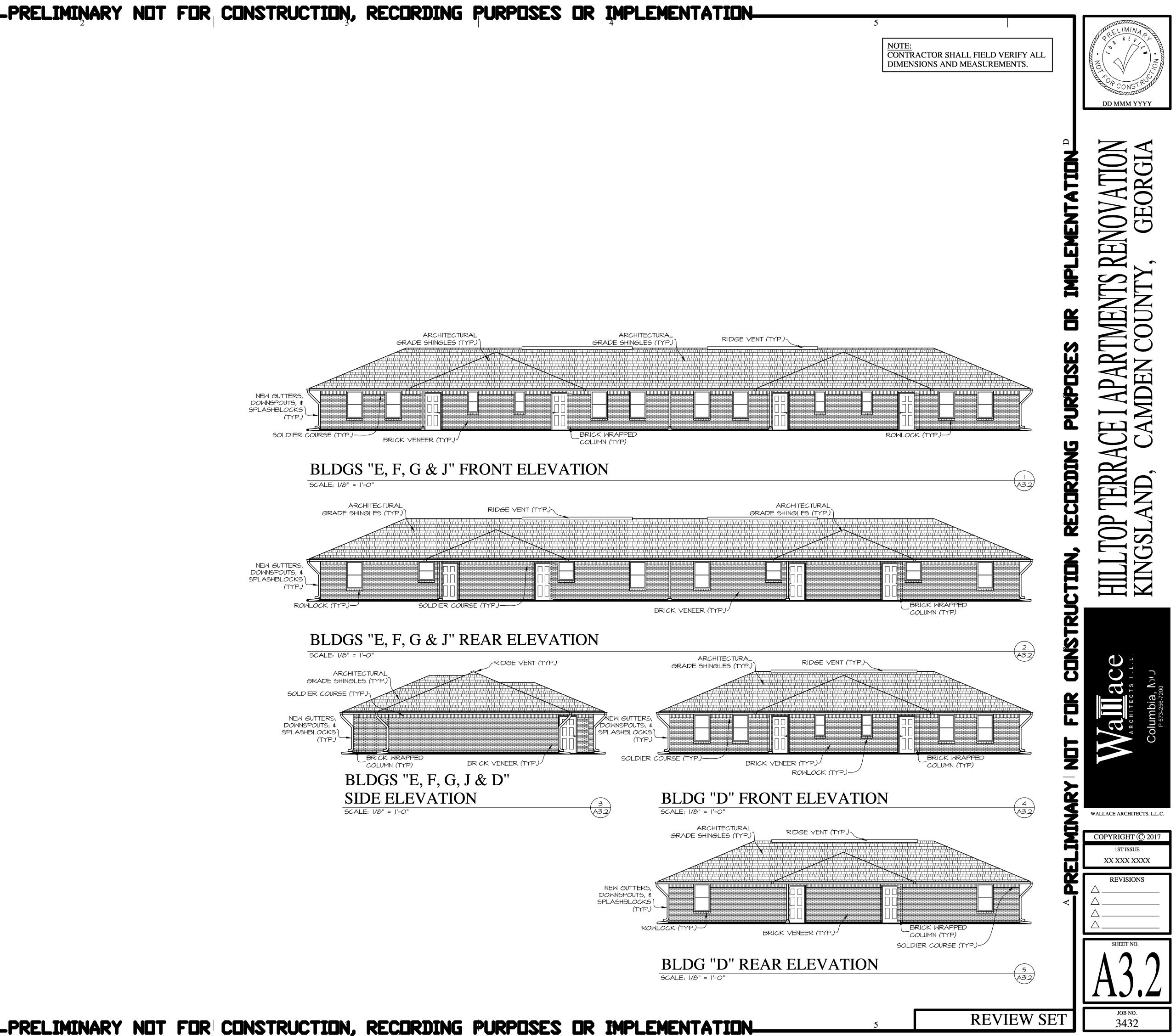
JOB NO.

3432

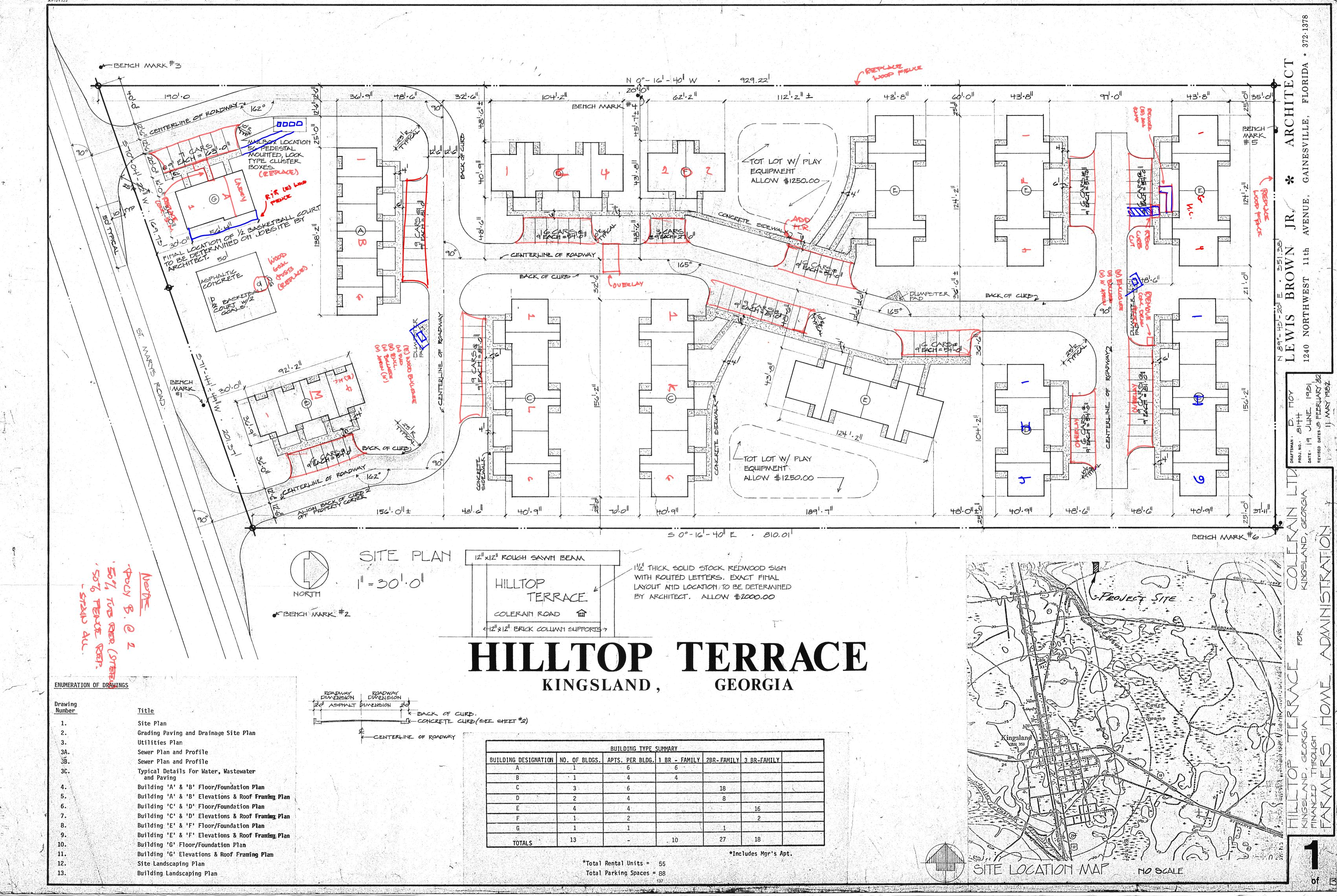




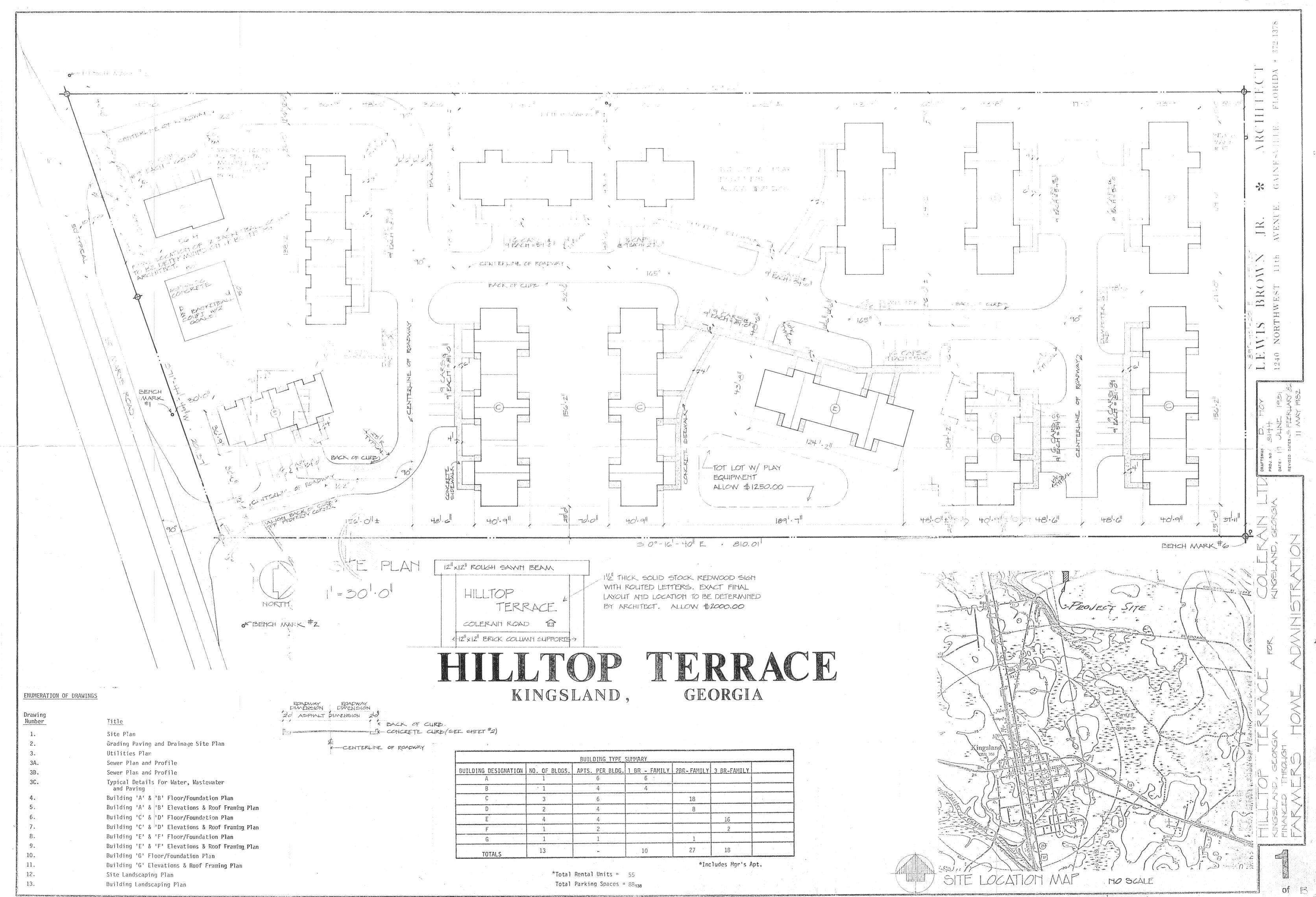




-PRELIMINARY NOT FOR CONSTRUCTION, RECORDING PURPOSES OR IMPLEMENTATION-



BUILDING TYPE SUMMARY							
BUILDING DESIGNATION	NO. OF BLDGS.	APTS. PER BLDG.	1 BR - FAMILY	2BR-FAMILY	3 BR-FAMILY		
Α	1	6	6				
B	1	4	4				
C	3	6		18			
D	2	4		8			
E	4	4			16		
F		2			2		
G	1	1					
TOTALS	13		. 10	27	18		



Number	Title
1.	Site Plan
2.	Grading Paving and Drainage Site Plan
3.	Utilities Plan
зА.	Sewer Plan and Profile
3B.	Sewer Plan and Profile
3C.	Typical Details For Water, Wastewater and Paving
4	Building 'A' & 'B' Floor/Foundation Plan
5.	Building 'A' & 'B' Elevations & Roof Framing Plan
6.	Building 'C' & 'D' Floor/Foundation Plan
7.	Building 'C' & 'D' Elevations & Roof Framing Plan
8.	Building 'E' & 'F' Floor/Foundation Plan
9.	Building 'E' & 'F' Elevations & Roof Framing Plan
10.	Building 'G' Floor/Foundation Plan
11.	Building 'G' Elevations & Roof Framing Plan
12.	Site Landscaping Plan
13.	Building Landscaping Plan

مرور بیکور مریک میکنور

34

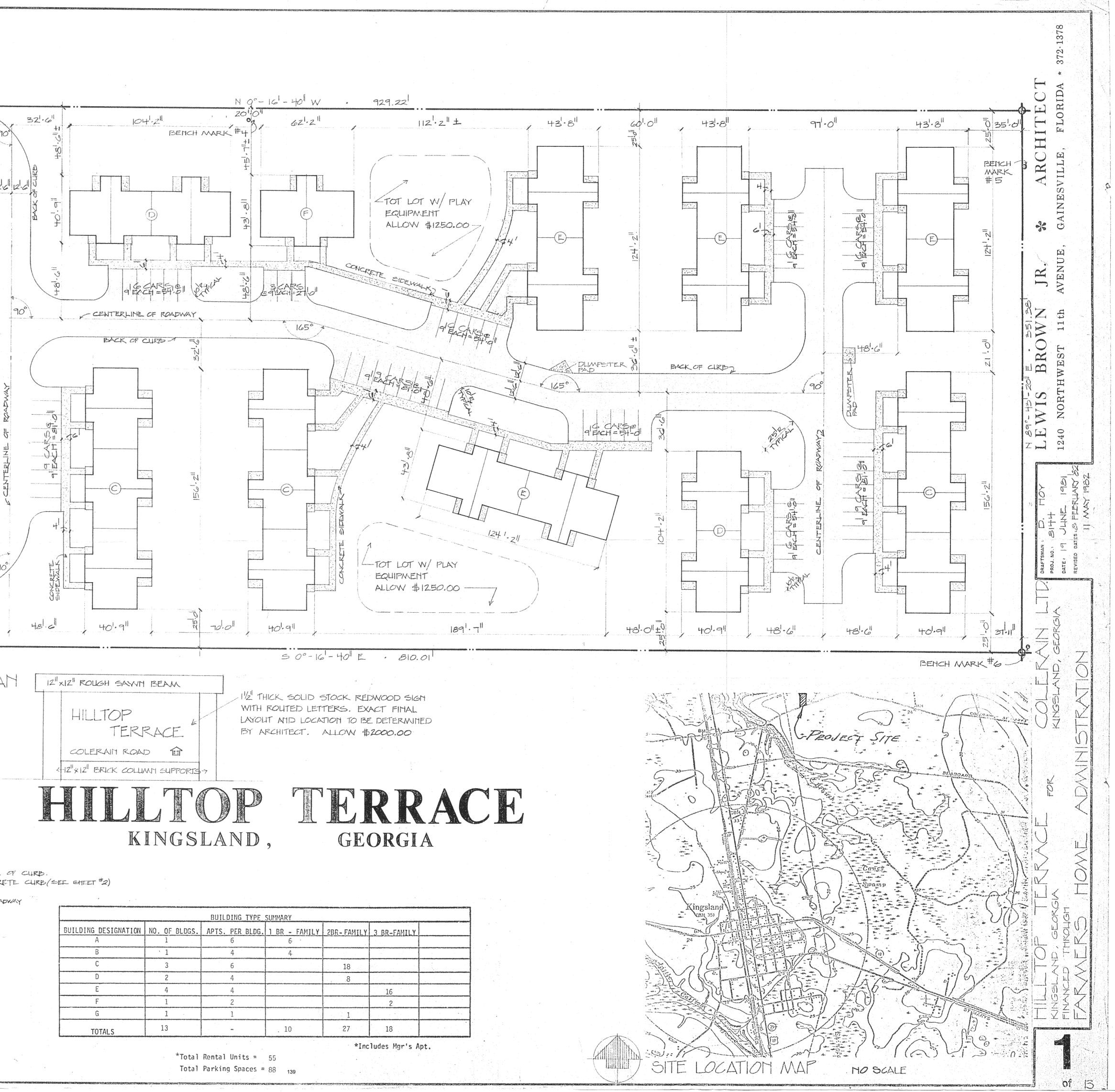
inter a la companya da la comp

# An explore any one particle of a comparison of the Addition of the Addition of the Company one control and additional		antaria ana amin'ny fisiana amin'ny fisiana dia kaodim-dia amin'ny fisiana dia kaodim-dia amin'ny fisiana dia k		anger and the state sources showing the	֎֎ՠֈֈ֎ՠֈՠֈՠՠՠՠՠՠՠՠՠՠՠՠՠՠՠՠՠՠՠՠՠՠՠՠՠՠՠՠՠ	
<u></u>	مەربىلىكى ئىكىنى ئىگ	BUILDING TYPE	SUMMARY	riggsmödentur; gannspromstekenstekenst	langalangi parangi kanakangi kanagi kanagi kana	yaana magaa magaa yaa ahaa ka k
BUILDING DESIGNATION	NO. OF BLDGS.	APTS. PER BLDG.	1 BR - FAMILY	2BR-FAMILY	3 BR-FAMILY	დადიგიული დიანდაბულ მადნადარია ბიიძლისით ინინი
A	. 1	6	6			~~~~~~~~~~~~~~~~~~~~~~~~~~~~~~~~~~~~~~
	<u>· 1</u>	4	4			
С	3	6		18	· •	
	2	4		8		en andre general en signer an offense signer sig
na energeneza anazzete (na general en de la composition en anter en an En anter en a En anter en a	4	4			16	eren som og state i men som för state state i men som för state
ng napudi aga sa kana kana kana kana kana kana kana	1	2	-		2	
G	1	1		1		
TOTALS	13	.	10	27	18	

A-BENCH MARK #3 361.91 32.6 190'.0 48-6 OF ROADWAY 162° ·LIME . 20 Allow MILBOX LOCATION N 56 PEDESTAL MOUNTED, LOCK TYPE CLUSTER BOXES. 1900 \bigcirc T 900 BENCH MARK #1 20 A CON BACK OF CURES 156 · 01 ± SITE PLAN ||=30.0|NORTH OF BENCH WARK #2 ENUMERATION OF DRAWINGS ROADWAY ROADWAY

AF 21322

Drawing Number		Title		DIMENSION 201 ASPHULT	DIMENSION 26	n -
in a second		Site Plan			K-	BACK C
2.			l Drainage Site Plan	•	¢	
3.		Utilities Plan	••••••••••••••••••••••••••••••••••••••		CENTERLINE	of Roadw
ЗА.		Sewer Plan and Pro	ofile			
3B.		Sewer Plan and Pro	ofile			
3C.		Typical Details Fo and Paving	r Water, Wastewater			" Nerry "
4.		Building 'A' & 'B'	Floor/Foundation Plan			
5.		Building 'A' & 'B'	Elevations & Roof Framing Plan			
6.		Building 'C' & 'D'	Floor/Foundation Plan			
7.		Building 'C' & 'D'	Elevations & Roof Framing Plan			
8.		Building 'E' & 'F'	Floor/Foundation Plan			
9.		Building 'E' & 'F'	Elevations & Roof Framing Plan	•		
10.		Building 'G' Floor	/Foundation Plan			
11.		Building 'G' Eleva	tions & Roof Framing Plan			
12.	•	Site Landscaping P	lan			
13.		Building Landscapi	ng Plan			



ARTICLE VI. - USE REQUIREMENTS BY ZONING DISTRICTS

Sec. 60. - Residential districts.

60.1. R-1, Single-Family Residential Districts.

60.1.1. *Intent of District.* This district is intended to be used for single-family residential areas with low population density. Additional permitted uses, by special exception, include related noncommercial, recreational, religious, and educational facilities normally required to provide the basic elements of a balanced and attractive residential area. These areas are intended to be defined and protected from encroachment of uses not performing a function necessary to the residential environment.

60.1.2. Within R-1 Single-Family Residential Districts, the following uses are permitted:

(1) Single-family dwelling.

(2) Accessory building and uses when located on the same lot or parcel of land as the main structure and customarily incidental thereto and provided the requirements in <u>Section 82</u> are met.

(3) Fall-out shelters provided the requirements in <u>Section 83</u> are met.

(4) Home swimming pool provided the location is not closer than ten (10) feet to any property line and the pool is enclosed by a wall or fence of at least four (4) feet in height and provided approval from the Camden County Health Department has been obtained.

(5) Public utility structures and building provided that the installation is properly screened. No office shall be permitted and no equipment shall be stored on the site.

(6) Dogs, cats and other common pets provided the requirements in <u>Section 107</u> are met.

60.1.3. The following uses may be permitted as special exceptions by the City Council in accordance with Section 60.1:

(1) Churches and related accessory building, provided they are located on a lot fronting on an arterial or collector street and are placed not less than 50 feet from any property line.

(2) Home occupations provided the requirements in Article XI are met.

(3) Kindergarten, playschools and day care centers and homes.

(4) Public and private schools, libraries, excluding business and trade schools.

(5) Golf, swimming, tennis, or country clubs, privately owned and operated community clubs or associations, athletic fields, parks, and recreation areas, provided that no building for such purposes is located within 100 feet of any property line.

(6) Horses, ponies, and fowl provided the requirements in Section 107.1 are met.

(7) Agriculture, forestry, livestock and poultry production, provided that the area available for said operation is not less than ten (10) acres, and that no structure containing poultry or livestock and no storage of manure or odor or dust producing substance or use shall be located within 200 feet of a property line, provided any such structure existing at the time of passage of this Ordinance shall be allowed to extend to existing building line but no nearer the property line than any existing portion of such structure. All animals (except domestic animals, i.e. dog, cat) shall be kept in a structure or corral.

(8) Satellite Dish Antennas provided the requirements in <u>Section 130.2</u> are met.

(9) Bed and Breakfast Inns provided the requirements of Section 130.3 are met.

60.1.4. Prohibited Uses

(1) Manufactured Housing

60.2. *R-2, Low Density Residential Districts.*

60.2.1 *Intent of District.* This is a residential district to provide for a medium population district. The district permits a mixture of dwelling types; and to situate these uses where they are well served by public and commercial services.

60.2.2. Within the R-2 Low Density Residential Districts, the following uses are permitted:

- (1) Any use permitted in an R-1 District.
- (2) Two-family dwelling (duplex).
- (3) Townhouses, provided the requirements in <u>Section 81</u> are met.
- (4) Three family dwelling (triplex).

60.2.3. The following uses may be permitted as special exceptions by the City Council in accordance with the provisions of Article XXIV:

(1) Any use permitted by special exception in an R-1 District.

(2) Family personal care homes subject to the rules of the Georgia Department of Human Resources governing personal care comes.

60.2.4. Prohibited Uses

(1) Manufactured Housing

60.3. *R-3, Medium & High Residential District.*

60.3.1. *Intent of District.* This is a residential district to provide for high population density. The principal use of land may range from four family dwelling units to high density multiple family apartment uses. Certain uses which are more compatible functionally with intensive residential uses than with commercial uses are permitted.

60.3.2. Within the R-3 Medium-High Density Residential District, the following uses are permitted:

(1) Any use permitted in R-2 except Single-Family Residences.

(2) Multi-family dwellings including townhouses and apartments

(3) Office buildings exclusively used for professional occupancy and of such character and nature that such use will not adversely affect adjacent and nearby residential properties.

(4) Accessory uses and structures

60.3.3. The following uses may be permitted as special exceptions by the City Council in accordance with the provisions of Article XXIV:

(1) Home Occupations provided the requirements in <u>Section 110</u> are met.

(2) Hospitals, sanitariums, clinics, convalescent or nursing homes, including assisted living facilities.

(3) Clubs and lodges, provided that food service facilities are limited to their members and guests.

(4) Churches and related accessory buildings, provided they are located on a lot fronting an arterial or collector street and are placed not less than 50 feet from any property line.

(5) Kindergartens, playschools, and day care centers and homes.

(6) Golf, swimming, tennis, or country clubs, privately owned and operated community clubs or associations, athletic fields, parks and recreation areas, provided that no building for such purpose is located within 100 feet of any property line.

(7) Public and private schools and libraries.

(8) Family personal care homes subject to the rules of the Georgia Department of Human Resources governing personal care homes.

(9) Group personal care homes subject to the rules of the Georgia Department of Human Resources governing personal care homes.

(10) Agriculture, forestry, livestock and poultry production, provided that the area available for said operation is not less than ten (10) acres, and that no structure containing poultry or livestock and no storage of manure or odor or dust producing substance or use shall be located within 200 feet of a property line, provided any such structure existing at the time of passage of this Ordinance shall be allowed to extend to existing portion of such structure. All animals (except domestic animals, i.e. dog, cat) shall be kept in a structure or corral.

(11) Bed and Breakfast Inns provided the requirements in Section 130.3 are met.

60.3.4. Prohibited Uses

(1) Manufactured Housing

60.4. *R-4, Single Family - Mobile Home.*

60.4.1 *Intent of District.* The intent of this district is to provide permanent areas in the City exclusively for single-family residential mobile homes.

60.4.2 *Uses Permitted.* Property and buildings in R-4, Single-Family Mobile Home Districts, shall be used for the following purposes:

- (1) Conventional single-family homes.
- (2) Single-family mobile homes on individual lots.
- (3) Parks and playgrounds.
- (4) General purpose farm or garden, but not the keeping of poultry or non-domestic animals.

(5) Accessory uses and structures.

60.4.3 *Special Permit Uses.* The following uses may be permitted in accordance with provisions contained in Article XXIV and if additional conditions which may be required are met:

(1) Any special use permitted in the R-1, Single-Family Residential District.

60.5. *R-5, Mobile Home Park.*

60.5.1 *District Intent.* The intent of this district is to provide sound and healthy residential areas to meet the unique needs of mobile home residents; to encourage the consolidation of mobile homes into parks; to protect mobile home residential areas from encroachment by incompatible uses; and to enhance property values in the community by providing distinctive areas for mobile homes in parks.

60.5.2 Uses Permitted

(1) Mobile Home Parks

143

(2) Accessory uses and structures, including community centers and club house facilities, swimming pools, tennis courts, picnic areas, bike paths and other recreational facilities used to meet the needs of park residents.

60.5.3 *Special Permit Uses.* The following uses may be permitted in accordance with the provisions contained in Article VIII and Article XXIV, and if additional conditions which may be required are met.

(1) Uses in keeping with the intent of district and which serve exclusively the residents of a particular mobile home park.

60.6 R-6, Single-Family Large Tract Residential.

60.6.1 *Intent of District.* It is the intent of this section that the R-6 large tract residential be developed for low density population. The regulations which apply within this district are designed to encourage the formation and continuance of a quiet, compatible and un-congested environment. Commercial, industrial and small lot residential uses are prohibited in order to protect the natural amenities of the area, as well as suppress urban sprawl. It is the purpose of this R-6 district to promote a compatibility between uses and to encourage and provide an orderly transition from agricultural to urban uses.

60.6.2. Within R-6 Single-Family Large Tract Residential District, the following uses are permitted:

(1) Single-family dwelling.

(2) Accessory building and uses when located on the same lot or parcel of land as the main structure and customarily incidental thereto and provided the requirements in <u>Section 82</u> are met.

(3) Fall-out shelters provided the requirements in <u>Section 83</u> are met.

(4) Home swimming pool provided the location is not closer than ten (10) feet to any property line and the pool is enclosed by a wall or fence of at least four (4) feet in height and provided approval from the Camden County Health Department has been obtained.

(5) Public utility structures and building provided that the installation is properly screened. No office shall be permitted and no equipment shall be stored on the site.

(6) Dogs and cats provided the requirements in <u>Section 107</u> are met.

(7) Horses, ponies, and fowl provided the requirements in Section 107.1 are met.

(8) Agriculture, forestry, livestock and poultry production, provided that the area available for said operation is not less than ten (10) acres, and that no structure containing poultry or livestock and no storage of manure or odor or dust producing substance or use shall be

located within 200 feet of a property line, provided any such structure existing at the time of passage of this Ordinance shall be allowed to extend to existing building line but no nearer the property line than any existing portion of such structure. All animals (except domestic animals, i.e. dog, cat) shall be kept in a structure or corral.

60.6.3. The following uses may be permitted as special exceptions by the City Council in accordance with Section 60.1:

(1) Churches and related accessory building, provided they are located on a lot fronting on an arterial or collector street and are placed not less than 50 feet from any property line.

(2) Home occupations provided the requirements in Article XI are met.

(3) Kindergarten, playschools and day care centers and homes.

(4) Public and private schools, libraries, excluding business and trade schools.

(5) Golf, swimming, tennis, or country clubs, privately owned and operated community clubs or associations, athletic fields, parks, and recreation areas, provided that no building for such purposes is located within 100 feet of any property line.

(6) Satellite Dish Antennas provided the requirements in <u>Section 130.2</u> are met.

(7) Bed and Breakfast Inns provided the requirements of Section 130.3 are met.

(8) All other uses may be permitted as a special use approved by the City Council in accordance with the provisions of Article XXVI.

60.6.4 Prohibited Uses.

(1) Manufactured Housing.

60.6.5 *Conditional Uses.* The following use may be permitted on a conditional basis in any R-6 Zoning District with approval by City Council. The applicant for R-6 zoning when requesting conditional uses shall submit a written report which shall explain the type, nature, intent and characteristics of the proposed development, and shall include, where applicable:

- (1) A general description of the proposal.
- (2) A legal description of the site.
- (3) Proposed standards for development, including:
 - (a) Restrictions on the use of property.
 - (b) Density, yard, and height requirement.

(c) Restrictive covenants.

(4) Proposed dedication or reservation of land for public use, including streets, easements, parks and school sites.

(5) Exceptions or variations from the requirements of the Zoning and Land Development Ordinance if any are being requested.

(6) Plans for the provision of utilities, including water, sewer, and storm drainage facilities.

(7) Descriptions of percentage of land within the development to be provided for various uses:

- a) Residential
- b) Commercial
- c) Industrial
- d) Open space
- e) Utilities
- f) Parking and storage
- g) Others

60.6.6 Other requests: If any of the following three (3) exemptions are requested a written report must be submitted with reasoning for these exemptions:

1) Exemption from connecting to sewer provided extenuating circumstances are existing.

2) Exemption from paving of roads provided extenuating circumstances exist and provided the following conditions are met:

- a. Swales must be engineered.
- b. Right-of-Way shall be a minimum of 60 feet
- c. Road width shall be no less than 20'

d. Canopy height shall be a minimum of 15 feet high.

e. Notes in the preliminary plat and final plat absolve the City of Kingsland from any maintenance of the roadways, ditches and/or swales and that they shall be maintained by the Home Owner's Association.

f. Convenants and Restrictions are submitted with the plat and are reviewed but not adopted by Kingsland.

3) Other conditions as the developer or Kingsland City Council deem relevant.

60.7. R-7, Townhouse Residential District.

60.7.1. *Intent of District.* This is a residential district to provide for high population density. The principal use of land may range from four family dwelling units to high density multiple family townhouses uses. Certain uses which are more compatible functionally with intensive residential uses than with commercial uses are permitted.

60.7.2. Within the R-7 Townhouse Residential District, the following uses are permitted:

- (1) Condominiums.
- (2) Townhouses.

(3) Office buildings exclusively used for professional occupancy and of such character and nature that such use will not adversely affect adjacent and nearby residential properties.

60.7.3. The following uses may be permitted as special exceptions by the City Council in accordance with the provisions of Article XXIV:

(1) Home Occupations provided the requirements in <u>Section 110</u> are met.

(2) Golf, swimming, tennis, or country clubs, privately owned and operated community clubs or associations, athletic fields, parks and recreation areas, provided that no building for such purpose is located within 100 feet of any property line.

60.7.4. Prohibited Uses

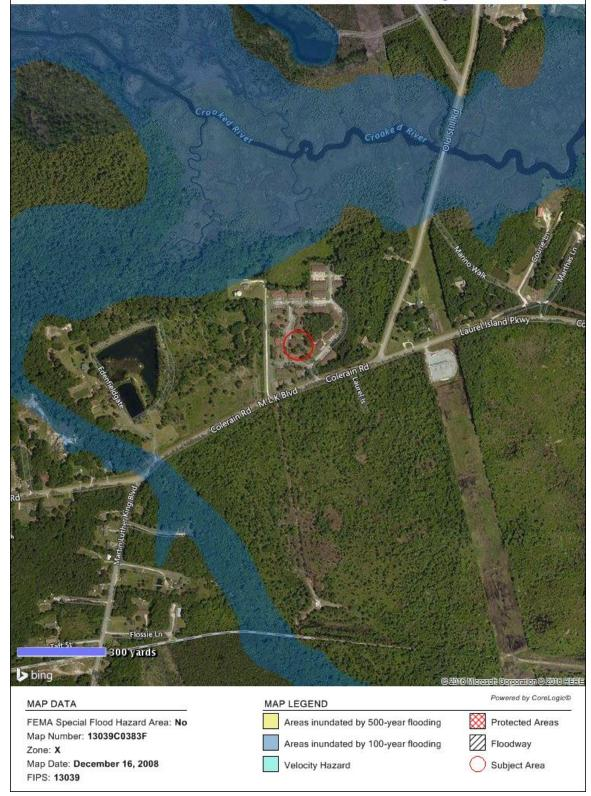
(1) Manufactured Housing

(Amend. of 7-23-2007; Ord. No. 2008-28, 12-12-2008; Ord. No. 2009-09, 9-28-2009)

147



Prepared for: Crown Appraisal Group 4059 Martin Luther King Jr Blvd Kingsland, GA 31548-5922





CAT, NO. NN00315 TO 1405.1 (1-83)		
• • •	Schedule A (Conti	
No. 0 122853	5336	<u> </u>

All that lot, tract, or parcel of land lying and being in the 1606th G. M. District, Camden County, Georgia, more particularly described as follows:

TO ARRIVE AT A POINT OF BEGINNING, from a concrete monument at the point where the westerly right-of-way line of the Harriett's Bluff Road (an 80-foot rightof-way) intersects the northerly right-of-way line of the Coleraine-to-St. Marys Road (an 80-foot right-ofway), extend South 71° 44' 49" West along the northerly right-of-way line of the Coleraine-to-St. Marys Road 75.97 feet to an iron pin which is the point of beginning; AND FROM SAID POINT OF BEGINNING, running South 71° 44' 49" West along said northerly right-of-way line 400 feet to an iron pin; thence, running North 0° 16' 40" West along the easterly line of lands of Colerain Ltd. 810.01 feet to an iron pin; thence, running North 89° 43' 20" East 439.37 feet to an iron pin; thence, running South 4° 37' 30" West 689.08 feet to an iron pin which is the point of beginning.

Together with an easement for drainage over, across, and through a parcel of land 40 feet in width extending from the northwesterly corner of the above-described property in a northerly direction to the low water mark of the nearest tributary of the Crooked River.

150

<u>SURVEY</u>

A survey is not currently available. A site plan has been included in the addendum. Due to the size of this portfolio transaction, and as surveys expire prior to closing, the ALTA Survey will be completed, submitted to the Agency, and approved closer to closing.



6797 N. High Street Suite 325 Columbus, OH 43085 tel 614.431.3332 fax 614.431.3376 www.crownappraisal.com

October 19, 2016

Caitlin Waldie Development Coordinator Greystone Affordable Housing Initiatives, LLC 4025 Lake Boone Trail, Suite 209 Raleigh, NC 27607-2986

RE: Georgia Portfolio

Dear Amie:

Thank you for considering Crown Appraisal Group ("Crown") for the appraisal of the referenced property portfolio ("portfolio"). The following details my understanding of your needs and presents our proposal.

Assignment

Crown Appraisal Group will prepare and deliver (scope of analysis as noted in Attachment 7-D to HB-1-3560) individual appraisal reports that provide the specific and separate value types as required. The reports will certify a number of entities – the lender, housing agency, USDA/RD, and the LIHTC syndicator – may rely upon our findings. The reports will also be prepared in compliance with USPAP standards and requirements.

As part of the assignment, we will identify the CRCU (Competitive Rents for Comparable Units) on the Executive Summary page for ease of location. The reports will be prepared in a manner similar to previous work product prepared by Crown for Greystone on other assignments.

Values that will be developed and reported (not all values will be developed and reported) are identified are below.

Value	USDA/RD Value	Comments
1	Market within 7 CFR Part 3560.752(b)(1)(ii) (all properties)	As is market value
2	Market value within 7 CFR Part 3560.752(b)(1)(ii), premised upon a hypothetical condition as-if unsubsidized conventional housing in compliance with 7 CFR Part 3560.656(c)(1)(i) (if applicable)	Prospective market value using market rents at stabilized occupancy
3	Prospective market value within 7 CFR Part 3560.752(b)(1)(ii), premised upon a hypothetical condition as-if-conventional housing	Prospective market value at stabilized occupancy, as by the restricted rents (combined with the market rents, if mixed), incorporating a market cap rate
4	Prospective market value, subject to restricted rents within 7 CFR Part 3560.752(b)(1)(i)	Prospective market value at stabilized occupancy, as by the restricted rents (combined with the market rents, if mixed), assuming existing (or proposed) bond financing, and incorporating below-market capitalization rate (band of investment method). (If applicable)
5	Market value of underlying land (if applicable)	As is land only value
6	Market value of the interest credit subsidy from assumed 514/515 loan (with new terms)	
7	Market value of the tax credits (if applicable)	
8	Prospective insurable value	

The reports will be addressed and delivered to you at the address noted above. You will be the initial contact for getting information about the properties. You can be reached at the above address, and at 919.882.2384 (o), 919.902.0938 (c), or <u>caitlin.waldie@greyco.com</u>.

Timing and Fee

We anticipate that the first report(s) will be delivered within three weeks of receipt of the requested information (we recognize that not all requested information will be available). We anticipate that all reports will be sent within 60 days. Should any revisions be required, these will be made as expediently as possible. Subsequent draft reports will be delivered as completed. The final report can be delivered within five business days of approval of the draft copy.

The fee for the multi-property assignment is \$166,050.00. This assumes electronic (PDF) reports, not hard copies. If hard copies are needed, an additional fee of \$400 per report per property will be billed. The property listing at the end of letter breaks down the fee on a property by property basis. The fee is on a gross basis, with all expenses incurred by Crown. Invoices will be delivered concurrent with delivery of the individual draft reports. Payment of the fee is as follows: 10% as an initial deposit and 90% upon delivery of the initial draft reports. As in prior assignments, Crown recognizes that report revisions might be required, and Crown will make those revisions. Of course, should "updates" due to the age of the reports be required, additional compensation arrangements will be made.

Should the assignment be cancelled during any phase, the fee will be pro-rated based upon the time and cost incurred.

As part of the terms and conditions of the assignment, the signatory and any users agree that Crown's services are and will be subject to the standard statements, limiting conditions, and other terms set forth in the appraisal report(s). The standard statements and limiting conditions include, but are not limited to, recognition of financial liability limitations as well as limitations as to parties that may rely upon the appraisal report. It is also recognized and acknowledged that during the course of the assignment, Crown may determine additional conditions and terms affecting the appraisal assignment which may by identified in the appraisal report(s). A copy of the standard statements and limiting conditions are at the end of this engagement proposal.

Crown Appraisal Group adds 1.0% per month for delinquent accounts and charges an additional administrative fee of \$500.00 for accounts that are more than three months delinquent. All costs, including legal fees incurred in the recovery of accounts that are delinquent, are also payable by the client. The terms of the agreement shall be governed by and construed under the laws of the state of Ohio.

Authorization to Proceed

This proposal can serve as our agreement and understanding of the assignment. The signature at the bottom of this letter and receipt of the 10% initial deposit serves as our authorization to proceed. After signing, please return one copy to me. You may mail the copy, email it to me (amoye@crownappraisal.com, or edegood@crownappraisal.com). By signing, the signatory is acknowledging that they have the authority to authorize engagement of our services.

Again, thank you for selecting Crown Appraisal Group for this assignment. If you have any questions, please do not hesitate to call me at 614-431-3332.

Sincerely,

CROWN APPRAISAL GROUP

Andrew J. Moye, MAI, AI-GRS Principal

AJM/ed

AGREED TO AND AUTHORIZED BY:

us President

Signature, Callin Waldie

10/25/14

Date

Property Identification

						Fee before		
	Name	Address	City	County	Units	Discount	Discount	Net Fee
	Academy Village	203 Hillsboro Street	Monticello	Jasper	10	\$6,100.00	10.0%	\$5,490,00
	Arrowhead	369 Broad Street	Hawkinsville	Pulaski	51	\$6,100.00	10.0%	\$5,490,00
	Chester	400 Wynne Avenue	Chester	Dodge	24	\$6,100.00	10.0%	\$5,490.00
	Chickasaw	18158 Morgan Road NE	Arlington	Calhoun	18	\$6,100.00	10.0%	\$5,490.00
	Colonial Homes	319 Keller Street	Blackshear	Pierce	20	\$6,100.00	10.0%	\$5,490.00
	Country Manor	310 Pomeroy Street	Blackshear	Pierce	55	\$6,100.00	10.0%	\$5,490.00
	Cumberland Village	116 Martha Drive	St Marys	Camden	65	\$6,100.00	10.0%	\$5,490.00
	Gray Gardens	200 Eatonton Highway	Gray	Jones	55	\$6,100.00	10.0%	\$5,490.00
	Heritage Villas of Alma	234 Floyd Street	Alma	Васол	24	\$6,100.00	10.0%	\$5,490.00
0	Hilltop Terrace I	4059 Martin Luther King Jr Blvd	Kingsland	Camden	55	\$6,100.00	10.0%	\$5,490.00
1	Hilltop Terrace II	4059 Martin Luther King Jr Blvd	Kingsland	Camden	55	\$3,800.00	10.0%	\$3,420.00
2	Hunters Run	701 Lupo Lane	Douglas	Coffee	51	\$6,100.00	10.0%	\$5,490.00
3	Meadow Crossing	408 Spinks Drive	Omega	Tift	37	\$6,100.00	10.0%	\$5,490.00
4	Piedmont Hills	1001 West Main Street	Forsyth	Monroe	50	\$6_100.00	10.0%	\$5,490.00
5	Plantation I, Plantation II, Plantation III	201 Casey Drive	Richmond Hill	Bryan	165	\$10,000.00	10.0%	\$9,000.00
6	Quail Hollow I	888 Carswell Street	Homerville	Clinch	55	\$6,100.00	10.0%	\$5,490.00
7	Quail Hollow II	962 Carswell Street	Homerville	Clinch	41	\$3,800,00	10.0%	\$3,420.00
8	Quail Village	199 Memorial Drive	Reidsville	Tattnall	30	\$6,100.00	10.0%	\$5,490.00
9	Sandalwood Terrace	23 Fourth Street Northwest	Ludowici	Long	31	\$6,100.00	10.0%	\$5,490.00
0	Satilla Villas	1100 Mcdonald Avenue	Woodbine	Camden	59	\$6,100.00	10.0%	\$5,490,00
1	Sawgrass Cove	534 Mcintosh Road	Darien	McIntosh	51	\$6,100.00	10.0%	\$5,490.00
2	Spring Hollow	800 Ash Street Extension	Springfield	Effineham	53	\$6,100.00	10.0%	\$5,490.00
3	The Forest I & The Forest II	582 26th Avenue SE	Moultrie	Colquitt	119	\$6,100,00	10.0%	\$5,490.00
4	The Forest III	2701 5th Street S E	Moultrie	Colquitt	53	\$3,600.00	10.0%	\$3,240.00
5	The Grove	303 Jerriel Street	Vidalia	Toombs	55	\$6,100.00	10.0%	\$5,490.00
6	Wildwood Villas I	50 Wildwood Circle	Statesboro	Bulloch	53	\$6,100.00	10.0%	\$5,490.00
7	Wildwood Villas II	54 Wildwood Circle	Statesboro	Bulloch	58	\$3,800,00	10.0%	\$3,420,00
8	Yester Oaks	51 Yester Oaks Drive	Lafayette	Walker	44	\$7,000.00	10.0%	\$6,300.00
9	Charlton Court	38 Charlton Court	Folkston	Charlton	41	\$6,100.00	10.0%	\$5,490,00
0	Hillcrest	1503 John Collins Road NE	Pelham	Mitchell	49	\$6,100.00	10.0%	\$5,490.00
1	Hillmont	7069 Lakes Boulevard	Lake Park	Lowndes	43	\$6,100.00	10.0%	\$5,490.00
	Plantation I, II, III will be consolidated and presented in a single report - individual market values, consolidated prospective values The Forest I and II will be consolidated and presented in a single report - individual market values, consolidated prospective values							
					Total	\$184,500.00		\$166,050,00

Caitlin Waldie, Greystone Affordable Housing Initiatives, LLC October 19, 2016 Page 5

INITIAL DATA REQUEST

(for each Property)

This list details the items we will need to commence the appraisal report:

- □ Property contact name and telephone number.
- □ Current rent roll.
- Current rental subsidy contract
- □ Property Operating Statements for 2013, 2014, 2015, 2016 ytd.
- Completed market studies (it is Crown's understanding that there are no current market studies)
- Details regarding expected tax credits
- Details regarding expected financing (dollar amount, term, interest rate)
- Unit Floor Plans
- Detail re: improvements
 - > Units sizes (square feet and bedrooms), current rental rates, proposed rental rates etc.
 - > Amenities—pool, exercise facilities, club house, etc.
- □ Site plan.
- □ Legal description and survey.
- □ Most recent real estate tax bills for the parcels that comprise the subject site.
- Details regarding the capital expenditures (dollar amount, scope of renovations) that are planned to be completed to the property.

Thank you,

Crown Appraisal Group 6797 N. High Street, Suite 325 Columbus, OH 43085 Phone: 614-431-3332 Fax: 614-431-3376

Financial Acknowledgement

The liability of Crown Appraisal Group, Inc. and its employees is limited to the fee collected for the preparation of the appraisal report. There is no accountability or liability to anyone not specifically identified as an intended user.

Assumptions and Limiting Conditions

- The information furnished by others is believed to be reliable. No warranty is given for its accuracy, though.
- No responsibility is assumed for the legal description or for matters including legal or title considerations. Title to the property is assumed to be good and marketable unless otherwise stated.
- The property is appraised free and clear of any or all liens or encumbrances unless otherwise stated in the report.
- It is assumed that there is full compliance with all applicable federal, state, and local environmental regulations, laws, and license requirements unless otherwise stated in the report.
- The distribution, if any, of the total valuation in this report between land and improvements applies only under the stated program of utilization. The separate valuations for land and improvements must not be used in conjunction with any other appraisal and are invalid if so used.
- The value opinions, and the costs used, are as of the date of the value opinion.
- All engineering is assumed to be correct. The plot plans and other illustrative material in this report are included only to assist the reader in visualizing the property.
- The proposed improvements, if any, on or off-site, as well as any repairs required, are considered, for purposes of the appraisal, to be completed in a good and workmanlike manner according to information submitted and/or considered by the appraiser.
- Responsible ownership and competent property management are assumed.
- It is assumed that there are no hidden or unapparent conditions of the property, subsoil, or structures that make it more or less valuable. No responsibility is assumed for such conditions or for arranging for engineering or environmental studies that may be required to discover them.
- Unless otherwise stated in this report, the existence of hazardous material, which may or may not be present on or in the property, was not observed by the appraiser. The appraiser has no knowledge of the existence of such materials on or in the property. The appraiser, however, is not qualified to detect such substances. The presence of such substances may affect the value of the property. The value opinion is predicated on the assumption that there is no such material on or in the property that would cause a loss in value. No responsibility is assumed for any such conditions, or for any expertise or engineering knowledge required to discover them. The client is urged to retain an expert in this field, if desired.
- It is assumed that the utilization of the land and improvements is within the boundaries or property lines of the property described and that there is no encroachment or trespass unless noted in the report.
- All mechanical components are assumed to be in good, operable condition unless otherwise noted.

- The appraiser is not required to give further consultation, testimony, or be in attendance in court with reference to the property in question unless arrangements have been previously made.
- Our opinion of value does not consider the effect (if any) of possible noncompliance with the requirements of the ADA.
- This appraisal is to be used only in its entirety. Possession of the report or any copy does not carry with it the right of publication. The report may not be used for any purpose by any person or corporation other than the client or the party to whom it is addressed or copied without the written consent of the signing appraiser(s).
- Crown Appraisal Group, Inc. and its employees accept no responsibility for changes in market conditions or the inability of the client, intended user, or any other party to achieve desired outcomes.
- Projections or estimates of desired outcomes by the client, intended user, or any other party may be affected by future events. The client, intended user, or any other party using this report acknowledges and accepts that Crown Appraisal Group, Inc. and its employees have no liability arising from these events.
- Unless specifically set forth, nothing contained herein shall be construed to represent any direct or indirect recommendation of Crown Appraisal Group, Inc., its officers or employees to purchase, sell, or retain the property at the value(s) stated.
- Unless specifically set forth, nothing contained herein shall be construed to represent any direct or indirect recommendation of Crown Appraisal Group, Inc., its officers or employees to provide financing (mortgage, equity, or other) for the property at the value(s) stated.
- Greystone Affordable Housing Initiatives, LLC, or its representative(s), agrees to indemnify and hold Crown Appraisal Group, Inc., its officers and employees, harmless from and against any loss, damages, claims, and expenses (including costs and reasonable attorney fees) sustained as a result of negligence or intentional acts or omissions by Greystone Affordable Housing Initiatives, LLC, or its representative(s) arising from or in any way connected with the use of or purported reliance upon, the appraisal report or any part of the appraisal report.
- The contents of the appraisal report, and all attachments and information that will be contained within the report, is proprietary and confidential. Greystone Affordable Housing Initiatives, LLC, or its representative(s) will not release or provide the report, in any form, in whole or in part, to any third party, including any borrower, potential borrower, buyer or potential buyer, without the signing appraiser's express written authorization.

ACCEPTANCE OF, AND/OR USE OF, THIS APPRAISAL REPORT CONSTITUTES ACCEPTANCE OF THE ABOVE CONDITIONS.

PROFESSIONAL QUALIFICATIONS ANDREW J. MOYE, MAI, AI-GRS

Business Experience

Crown Appraisal Group, Columbus, Ohio.

Principal Real estate consulting, including appraisal, appraisal review, business valuation, and market study assignments for commercial and residential real estate.

Vista Capital/Chemical Mortgage Company, Columbus, Ohio.

Vice President. Appraisal assignments and market studies of commercial real property.

Landauer Associates, Inc., West Palm Beach, Florida.

Assistant Vice President.

Valuation and evaluation of real property, and development of land use studies for large commercial and residential PUDs.

Education

Masters of Business Administration (Finance), The Ohio State University, Columbus, Ohio.

Bachelor of Science in Business Administration (Real Estate), The Ohio State University, Columbus, Ohio.

Professional Education (partial list)

Basic Valuation Procedures Residential Valuation Capitalization Theory, Part 1 **Standards of Professional Practice** Capitalization Theory, Part 2 Case Studies in Real Estate Valuation Capitalization Theory and Techniques, Part B Valuation Analysis and Report Writing Advanced Sales Comparison & Cost Approaches Advanced Applications **Basic Income Capitalization** Litigation Appraising: Specialized Topics and Applications Advanced Income Capitalization General Appraiser Market Analysis and Highest & Best Use The Appraiser as Expert Witness: Preparation and Expert Testimony Market Analysis Review Theory – General Condemnation Appraising: Principles and Applications

Professional Qualifications, testimony venues

MAI designation offered by Appraisal Institute AI-GRS designation offered by Appraisal Institute Young Advisory Council attendee, moderator, Appraisal Institute Certified General Appraiser (permanent certification): AL, AZ, CO, FL, GA, IL, IN, KY, MI, NC, NY, OH, SC, VA, WV Expert witness in Federal Bankruptcy Court, Common Pleas Courts throughout Ohio, various Boards of Revision, State Board of Tax Appeal

STATE OF GEORGIA REAL ESTATE APPRAISERS BOARD

ANDREW JOHN MOYE

5464

IS AUTHORIZED TO TRANSACT BUSINESS IN THE STATE OF GEORGIA IN THE CAPACITY AS

CERTIFIED GENERAL REAL PROPERTY APPRAISER

THE PRIVILEGE AND RESPONSIBILITIES HEREWITH ARE CONTINGENT UPON THE REQUISITE FEES AND ALL OTHER REQUIREMENTS OF THE OFFICIAL CODE OF GEORGIA ANNOTATED, CHAPTER 43-39A. THE APPRAISER IS SOLELY RESPONSIBLE FOR THE PAYMENT OF ALL FEES ON A TIMELY BASIS.

000000000

D. SCOTT MURPHY

Chairperson

RONALD M. HECKMAN JEANMARIE HOLMES KEITH STONE

JEFF A. LAWSON

Vice Chairperson

4653550